



# THE LIBRARY OF THE UNIVERSITY OF CALIFORNIA LOS ANGELES



Digitized by the Internet Archive in 2007 with funding from Microsoft Corporation



#### LOCKIE'S

#### TOPOGRAPHY

O F

## London,

GIVING

A CONCISE LOCAL DESCRIPTION OF AND ACCURATE DIRECTION TO EVERY

SQUARE, STREET, LANE, COURT,

DOCK, WHARF, INN, PUBLIC-OFFICE, &c.

IN THE

#### Metropolis

AND ITS

#### ENVIRONS,

INCLUDING THE NEW BUILDINGS TO THE PRESENT TIME, UPON A PLAN NEVER HITHERTO ATTEMPTED.

The Whole ALPHABETICALLY arranged, and comprising the Description of more than Three Thousand Places, the Names of which are not to be found upon any of the Maps of the present Year.

TAKEN FROM ACTUAL SURVEY BY

#### JOHN LOCKIE,

Inspector of Buildings to the Phænix Fire-Office.

### London:

Sold by G. and W. Nicol, Pall-Mall; W. Miller, Albemarle-Street;
J. HATCHARD, Piccadilly; J. White and Co. Fleet-Street;
J. MAWMAN, Poultry; J. M. Richardson, Cornhill;
and Darton and Harvey, Gracechurch-Street.

1810. \[ \begin{aligned} \text{8s. Boards.} \]

Entered at Stationers-Hall.

Printed by S. Couchman, Throgmorton-Street, London.

DA 683 \_%( t

TO THE

#### BOARD OF DIRECTORS

OF THE

# Phoenix Fire-Office,

THIS

#### WORK

IS MOST RESPECTFULLY DEDICATED,


BY THEIR

MOST OBLIGED AND OBEDIENT

HUMBLE SERVANT,

J. LOCKIE.

London, Jan. 1810.



#### PREFACE.

· correct Contraction

THE Author of the following Work, in the Discharge of his widely-extended Duties, having frequently experienced the Inaccuracy of all the existing Registers of the Streets, &c. of the Metropolis, and their total Inadequacy as a Means of ascertaining their Locality and Bearings, was induced to form one upon a more correct and explanatory System; and it was not until he had experienced the great Utility and Convenience of such a Book of Reference, that he determined to undertake the arduous Task of forming a complete Analysis of the Town, and to offer it to the Public in its present Form.

The Want of a Publication of this Description has long been felt by all Classes of the Community; particularly by the BANKER, the MERCHANT, the MANUFACTURER, and the TRADER; and when the present almost unbounded Extension of the Capital is considered, the Author presumes that its general Utility and Convenience will be its best Recommendation to public Favour.

The Plan of the Work will be found to be perfectly novel and original, and the Author has the Satisfaction to say, that it has received the very flattering Approbation and Encouragement of several of the Government and other Public Offices.

#### PREFACE.

With the fullest Confidence, therefore, that the Result of Seven Years Assiduity and patient Labour for the public Convenience, will be considered as entitling him to some Share of public Patronage, the Author has only to add, that the whole Work having been accomplished by his own personal Exertions, he is enabled to offer the fullest Assurances of the Accuracy of its Execution.

PHŒNIX FIRE-OFFICE, Lombard-Street, London, January 1810.


#### ADVERTISEMENT.

# LOCKIE'S NEW MAP OF LONDON.

THE PUBLIC are respectfully informed, that a New and Accurate PLAN of LONDON, comprehending all the recent Improvements to the present Time, and reduced to the convenient Size of 4 Feet by 2, has just been completed by the Author of the following Work, and will be published by Subscription, Price 14s.

Of the Accuracy with which the Plan is executed, the Author humbly conceives it unnecessary for him to speak; he begs however respectfully to refer to his present Work for a Specimen of his general Correctness.—Of its Copiousness he presumes confidently to assert, that it far exceeds that of any other Plan of London now extant, containing upwards of Two Thousand Places, the Names of which are not to be found in the large Map of Thirty-Two Sheets, by Horwood.

<sup>\*\*\*</sup> Subscriptions for the above Plan are received by the Author, at the PHENIX FIRE-OFFICE, Lombard-Street.



#### LOCKIE'S,

#### TOPOGRAPHY OF LONDON.

#### A

BBEY-PLACE, Tavisfock-Mews, Russell-Square,—the first on the L. in Little Coram-st. from 54, Great Coram-street.

Abbey-Place, Bethnal-Green-Road,the N. continuation of Mary's-row, from the N. E. corner of Wilmot-

square.

Abbey-Place North, Bethnal Green-Road,—at the N. end of the last above described.

Abbey-Place South, Bethnal-Green-Road,—at the S. end of Abbey-

place aforesaid.

Abbey-Street, Bethnal-Green-Road, at 92, the first on the R. below the turnpike, about ½ a mile from 65, Shoreditch.

Abchurch-Lane, Lombard-Street, at 18, between the General Postoffice and Phœnix fire-office, leading

to 67, Cannon-street.

Abchurch-Yard, Abchurch-Lane, the open space at the S. end by

67, Cannon-street.

Abel's or White's-Buildings, Rosemary-Lane,—at 94, the E. end leading to Chamber-street, Goodman's-fields.

Abingdon - Buildings, Abingdon-Street, Westminster,—at 17, near Millbank-street, leading to the

Thames.

Abingdon-Place, Abingdon-Street, Westminster,—3 doors on the L. from Old Palace-yard, leading to the stone wharf

#### A

Abingdon-Street, Westminster, the first W. parallel to the Thames, extending from Old Palace-yard to Millbank-street.

Abingdon-Street (Little)— at 10, Abingdon-street, is that number of doors on the L. from Old Palaceyard, leading to the Thames.

Academy-Court, Chancery-Lane, at 93, near Cary-st. and opposite

Symonds inn.

Acorn-Alley, Bishopsgate-without, at 125, about a ½ of a mile on the L. north from the church, leading to Skinner-street.

Acorn-Court, Rolls-Buildings,—the first on the R. from 117, Fetter-lane, is continued by White's-alley and Bream's buildings, to 30, the middle of Chancery-lane.

Acton-Place, Lock's - Fields, Walworth,—extends from the end of York-st. and is the continuation of it to Camden-street leading to

East-lane.

Acton-Street, Gray's-Inn-Lane,—is about \( \frac{1}{2} \) of a mile N. from Guilford-st. Foundling-hospital, on the R. and the same distance S. from Battle-bridge on the L..

Adamand Eve-Court, Oxford-Street, at 67, the N. side, nearly op. the Pantheon, leading to 61, Castle-st.

Adam and Eve-Court, White-Cross-Street, St. Luke's,—at 106, about the middle of the E. side, nearly op. Playhouse-yard.

B Adam

Adam&Eve-Court,Old Broad-Street, Adam-Street, Adelphi,-at 73, in at 11, op. Throgmorton-st. 11 doors on the R. from Threadneedle-

Adam and Eve-Court, Angel-Alley, Bishopsgate-Without, - a few yards in ditto from 137, Bishopsgate, towards Angel-passage, and 43, Skinner-street.

Adam & Eve-Court, Duke's-Place,the first on the L. in Mitre-court from 29, Aldgate, is continued by New-court to King-street and Bury-street.

Adam-a Digging-Yard, Great Peter-Street. Westminster,-about the middle of the S. side, nearly op.

Little St. Ann's-lane.

Adam's-Gardens, Adam-Street, Rotherhithe,—the first N. parallel, which extends from Adam's-place to New-court.

Adam's-Mews, Adam-Street, Portman-Square, ---- at 20, about 6 doors on the L. from 26, Upper Seymour-street, leading to Upper Berkeley-street.

Adam's-Mews, South Audley-Street,at 35, leading to 10, Charles-sr. being the first S. E. parallel to

Grosvenor-square.

Adam's. Place, High-Street, Borough, at 187, about 22 doors on the R. South from Union-street, leading to 52, Red-cross-street.

Adam's-Place, Adam-Street, Rotherhithe, is near the W. end, being the first on the L. from Neptune-

street.

Adam's-Row, Hampstead-Road,the N. continuation of Tottenhamcourt-road on the L. extending from the New-road to Henry-st.

Adam-Street, Portman-Square,—at 8, Baker-st. leading to 56, Manchester-st. two doors from the sq.

Adam-StreetWest, Portman-Square,the first N. E. parallel to Edgwareroad, extends from 30, Up. Seymour-st. to Up. Berkeley-st.

the Strand, 73 doors on the R. from Charing-Cross, and about  $\frac{1}{2}$  a mile on the L. from Temple-Bar, on the op. direction, it extends to the Thames.

Adam-Street, Rotherhithe,—is the second S. parallel to the Thames, about 1/8 of a mile from it, commences at Neptune-street, where there are 1 & 94, it extends to Swan-Lane, and is about  $\frac{1}{6}$  of a mile in length.

Addle-Hill, Upper Thames-Street,at 231, the first on the L. from Earl-st. leading to 4, Gt. Carter-

lane, Doctors-Commons.

Addle-Street, Wood-Street, Cheapside,—at 43, the third on the R. and about 3 of a mile from 122, Cheapside, extending to 58, Aldermanbury.

Adelphi, Strand. See Adam-Street. Adelphi-Terrace,-facing the Thames, the second on the R. in Adam-st.

from 73, Strand.

Adelphi-Wharfs, under the Terrace,-, the principal entrance at Durhamst. 65, Strand, besides warehouses here are coal-wharfs occupied by Saints, Perkins, and Smithers, whose names they bear.

Adjutant-General's Office, Whitehall, is the door on the L. under the arch in the Horse-Guards, from Whitehall towards the park.

Admiralty, Whitehall,—a few doors on the R. from Charing-Cross, op.

Great Scotland-yard.

Admiralty - Office, Doctors - Commons, is the second door on the L. from 7, Gt. Knight-Rider-st.

Affidavit-Office, Symonds-Inn, -- the first on the R. from 23, Chancerylane.

African-Company's Office, 3, Suffolk-lane, Cannon-st. a few doors on the L. from 151, Up. Thames-

African and Senegal Coffee-House, Cornhill, Cornhill,—about the middle of the Albany-House, Piccadilly (late York-S. side, between 41 & 42. House)—by 52, about \( \frac{1}{2} \) of a mile

Aggat's - Passage, Cutler - Street, Houndsditch,—the first on the L. in Cutler-st. from 114, Houndsditch, leading to Devonshire-sq. and Bishopsgate.

St. Agnes-le-Clair, Old-Street-Road, between the end of Paul-st. Fins-

bury, and Pump-row.

St. Agnes-Crescent, Old-Street-Road, is part of the S. side of it, extending from the end of Paul-st. to Woodstreet.

St, Agnes-Place, Old-Street-Road, a few houses which connect Old-

street-road with Paul-st.

St. Agnes-Street, Old-Street-Road,is the first S. parallel to part of Old-street-road, extending from Paul-st. to Wood-st.

St. Agnes-Terrace, Tabernacle-Walk, Finsbury,—is the N. continuation

of it to Paul-street.

Agriculture, Board of, Sackville-Street,—at 32, 12 doors on the L.

from 49, Piccadilly.

Air-Street, Piccadilly,—at 27, the first on the R. and 27 doors from the Haymarket, it leads to Brewerst. and Golden-fq.

Air's Alms-Houses, White's-Alley, Coleman - Street,—the second on the L. from 61, Coleman-st.

St. Alban's-Court, Wood-Street, Cheapside,—at 91, about the middle of the W. side, leading to Oat-lane and Noble-street.

St. Alban's Church, Wood-Street, Cheapside,—is op. 91, and about † of a mile on the R. from 122,

Cheapside.

St. Alban's-Street, St. James's,—at 13, Pall-Mall, the second on the R. from the Haymarket, it extends

to St. James's Market.

Albany-Chambers, Burlington-Gardens,—the first W. parallel to Sackville-st. extending from Vigolane to Albany-house, and 52, Piccadilly.

Albany-House, Piccadilly (late York-House)—by 52, about \( \frac{1}{2} \) of a mile on the R. from the Haymarket, it leads to Albany-chambers.

Albemarle-Street, Piccadilly,—at 62, op. St. James's, the fifth on the R. and \(\frac{1}{3}\) of a mile from the Haymarket, leading to Grafton-st.

and New Bond-street.

Albemarle-Street, Clerkenwell,—at 13, St. John's-sq. leading to 23, St. John's-st. about the middle of the W. side.

AlbionBrewery, Whitechapel-Road, - at 170, a few doors N. from Mile-

End turnpike.

Albion - Buildings, Bartholomew-Close, - at the end of Westmorelandbldgs. from 159, Aldersgate-st.

Albion - Court, Albion - Place, St. George's in the East,—leads to Mary-st. and Chapel-street. See

Albion-Place.

Albion Fire and Life-Office,—the corner of Bridge-st. and Ludgate-hill, facing the end of Fleetmarket.

Albion Information-Office,—at 22, Earl-st. Black-Friars, a few doors on the R. from the bridge towards

Thames-street.

Albion - Mews, Stamford - Street, Black-Friars-Road,—at 33, a few doors on the R. from the said road.

Albion News-Paper-Office,—at 1, Paternoster row, the first house on

the R. from Cheapside.

Albion-Place, Walworth or Newington-Butts,—the second on the Labout \(\frac{1}{4}\) of a mile from the Elephant and Castle, on the road towards Camberwell.

Albion-Place, East-lane, Walworth, is part of the E. side, a few yards on the L. from the Kent-road, towards Walworth high-st.or road.

Albion-Place, Black-Friars-Road, the wide part of the road which adjoins the bridge, on the E. side of which stood the Albion-mill.

Albion-

Albion - Place, Lower Chapman-Street, St. George's in the East, is on the S. side between Mary-st. and Duke-street.

Albion-Street, St. George's in the East,—the fourth on the R. in the Commercial-road, E. from Cannon-st. road, leading to Lower

Chapman-street.

Albion-Street, Black-Friars-Road, the S. continuation of Albion-place by the bridge, in length about 16 houses which extend to Stamfordstreet.

Albion-Street, Rotherhithe,—the E. continuation of Paradise-row, from Deptford lower road, extending across Neptune-street.

Albion Timber-Wharf, Black-Friars,is a few yards E. of the bridge,

entrance at Earl-street.

Aldermanbury,—the N. continuation of Milk-st. Cheapside, commencing at Lad-lane, where there are Nos. 1 & 76, extends to Londonwall.

Aldermanbury-Postern,—the N. continuation of Aldermanbury, extending from London-Wall to

32, Fore-street.

Alderman's - Walk, Bishopsgate-Without,—at 201, on the N. side the church, about \( \frac{1}{4} \) of a mile on the L. from Cornhill.

Aldermary-Church-Yard,—at 38, Watling-st. leading to 37, Bowlane, about 18 or 19 doors on the

L. from 59, Cheapside.

Aldersgate - Buildings, Aldersgate-Street,—at 91, about 3 of a mile on the R. from 66, Newgate-st. nearly op. Charter-house-sq.

Aldersgate - Chapel, Glass-House-Street,—the middle of the W. side entrance at 108, Goswell-st.

Aldersgate-School,—is behind 77, Little-Britain, a few doors on the L. from Aldersgate-street.

Aldersgate-Street,—the N. contin. of St. Martin's-Le-Grand, from

66, Newgate-st. Nos. 1 & 180 are at St. Martin's-le-Grand, it is about \( \frac{1}{4} \) of a mile in length.

Aldersgate-Workhouse,—at 129, Aldersgate-st. the S. E. end of

New-street, Cloth-fair.

Aldgate High-Street,—the E. continuation of Leadenhall-st. and Fenchurch-st. extending from the pump to Somerset-st. and Petticoatlane.

Aldolis-Court, John-Street, Leonard-Street, Shoreditch,—is on the W. side, nearly facing Charles-st. from

the Curtain-road.

Alexander - Buildings, Three - Oak-Lane, Horselydown,—is the E. continuation of Free-school-street,

Tooley-street.

Alfred - Buildings, Castle - Lane, Westminster,—the second on the R. from James-st. or the W. end of York-st. by the park, or third on the L. from the Stag brewery, Pimlico, on the op. direction.

Alfred's-Buildings, Windmill-Street, Finsbury-sq. is a few yards on the R. from the N. W. corner of Finsbury-sq. 2 doors from Provi-

dence-row.

Alfred - Court, Paul's - Alley, Red-Cross-Street, Cripplegate,—the first on the L. in Paul's-Alley, from 17, Red-cross-st, leading to 62, Aldersgate-street.

Alfred - Mews, Tottenham - Court-Road,—at 109, nearly op. Chapelst. and about <sup>1</sup>/<sub>3</sub> of a mile on the R.

from Oxford-street.

Alfred-Place, Goswell-Street-Road, part of the W. side, commencing at the end of Rawstone-street, op. Sidney-st. is continued by Owen's-place, Gwin's-buildings, to the City-road.

Alfred-Place, Kent-Road,—is part of the S. side, about \( \frac{1}{4} \) of a mile on the R. below the Bricklayersarms, the corner of East-lane.

Alfred-Place, Bedford-Square,—the

first on the L. in Store-st. from Tottenham-court-road, extending to Chenies-street.

Alfred-Place, Black-Friars-Road,the first E. parallel to Great Surreyst. entrance at 18, nearly opposite Christ-church, about 1 of a mile on the L. from Black-Friars, bdge.

Alfred - Place, Newington High-Road, -- is part of the W. side, the first row on the L. from the Elephant and Castle towards

London.

Alfred-Row, Charle -Street, Bethnal-Green-Road,—the second on the L. from the road, op. Wilmot-sq. is about  $\frac{3}{4}$  of a mile on the R.from 65, Shereditch.

Alien Office,—18, Crown-Street, Westminster, a few doors on the

R. from King-st.

Alienation - Office, King's - Bench-Walk, Temple, - on the E. side, a few yards on the L. from the S. end of Mitre-court, leading from 44, Fleet-street.

Alligator-Auction-Rooms,-at the S. E. corner of the King's-road,

op. 66, Gray's-inn-lane.

Allen's or Allan's - Alms - Houses, Lamb-Alley, Bishopsg. Without,a few doors on the R. from 111, in the said street on the N. side of Sun-street.

Allen's-Buildings, Bowling-Green-Lane, Clerkenwell,—the first on the L. from op. the Workhouse,

Coppice-row.

Allen's-Buildings, Vine-Yard, Olave's,—the second on the L. from 110, the E. end of Tooleystreet, about \( \frac{3}{8} \) of a mile on the L. from London-bridge.

Allen's-Court, Oxford-Street, -- at 388, between Wardour-street and Chapel-st. about \( \frac{1}{2} \) of a mile on

the L. from St. Giles's.

Allen's-Court or Rents, Harrow-Alley, Gravel-Lane, Hounsditch,the second on the R. from Gravellane, towards the middle of Petticoat-lane.

Allen-Street, Clerkenwell,—commences at 113, on the W. side of Goswell-st. and by a narrow passage leads to Compton-st.

Alley's Alms - Houses, Great St. Anne's Lane, Westminster, -about ten doors on the R. from Great Peter-st. at the back of the Woolstaplers Alms-houses.

Allhailows-Church, Bread - Street, Cheapside,—is between 50 and 51, the corner of Watling st.

Allhallows-Church, London-Wall,is a few yards E. on the L. from Moorfields, op. little Winchesterstreet, near Wormwood-street, Bishopsgate.

Allhallows-Church, — behind 48, Lombard-st. a few doors on the

R. from Gracechurch-st.

Allhallows - Barking-Church, --- 54, great Tower-street, the corner of Seething-lane, by Tower-hill.

Allhallows-Church, Upper Thames-Street,—at 88, the corner of

Allhallows-lane.

Alihallows-Staining-Church, Mark-Lane,—is four doors on the R. from 55, Fenchurch-street.

Allhallows-Lane, Upper Thames-Street,—at 88, op. Bush-la Cannon-street, about 1 of a mile on the L. from Landon-Bridge, leading to the Thames.

Allhallows - Passage, Gracechurch-Street,—at 18, about half a dozen doors N. from Lombard-st.

Allhallows-Stairs,—the bottom of Allhailows-lane, from 88, Upper Thames-street. See ditto.

Almack's Rooms, King-Street, St. James's. See Willis's.

Almonry (Great), Westminster,-the first S. parallel to Tothill-st. and communicates with it by Wright's passage. See the next.

Almonry (Little),-the E. continuation of great ditto, crossing Dean-

street.

street, and leading to Dean's-yard | America Place,

by the Abbey.

Alpha-House, Lucas-Place, Commercial-Road,—is a few yards E. on the R. from the half-way ho.

Alphabet-Court, Brown's-Buildings, Clare-Market,—at 30, Stanhope-St. leading to Nag's-head-court

and 119, Drury-lane.

St. Alphage's Church, London-Wall,at 13, four doors W. from Alder-

manbury.

Alport's Garden, Hackney-Road, about 1/3 of a mile on the L. from Shoreditch-Church, nearly opposite Middlesex-Chapel.

Alsop's-Buildings, New-Rd. Mary-Ie-Bone, -is part of the N. side, the N. end of Baker-st. Portman-

square.

Alsop's-Farm, New-Road, Mary-le-Bone,—at the back of the E. end

of Alsop's-buildings.

Alsop's-Mews, New-Road, Maryle-Bone, the first N. parallel to part of Alsop's-Buildings, extending from Baker-st. N. to Upper Gloucester-st.

Alsop's-Place, New-Road, Mary-le-Bone,—is situate on the N. side of Alsop's-buildings, extending from Pleasant-row to Baker-st. N.

Alscot-Place, Grange-Road, mondsey, -is part of the S. side, about & of a mile on the R. from Bermondsey new-road, and a few yards E. from Page's-walk.

Amelia-Row, Borough-Road, George's-Fields,—is on the S. side of it facing the King's-bench, is continued by Earl-st. to the London rd. op. the Philanthropic.

Walworth, -about Amelia-Street, of a mile on the R. from the Elephant and Castle on the road to Camberwell, the S. end of it is now called Penton st.

Amen-Corner, Ave-Maria-Lane, the first on the L. from 29, Ludgate-st. leading to Stationers-alley.

Southwark,—the first E. parallel to part of Great Guilford-st. there is an entrance to it at 21, Queen-street, it leads to Orion's-buildings and Castle-st.

America Square, Minories,—at 121, the middle of the W. side, the fourth on the R. down Crutched-Friars from 65, Mark-Lane.

America-Street, Gt. Guilford-Street, Southwark,—the first on the R. and five or six doors from 35, Queen-st. leading to America-pl,

Amias Alms-Houses,—George-yd. at 108, Old-st. St. Luke's, near

Brick-lane.

Amicable Assurance-Office, Sergent's-Inn,—the sixth house on the L. from 50, Fleet-st.

Amphitheatre (Astley's) Surrey side of Westminster-Bridge,-fourteen doors on the R. from the Bridge-

Amphitheatre-Row, Westminster-Bridge-Road, -extends from Astley's Theatre to Stangate.

Anchor-Alley, Old-Street, St. Luke'sat 99, N. side, the first W. from the Church, formerly called Horseshoe-altey.

Anchor - Brewery, Old-Street, St. Luke's, -on the S. side, opposite No. 100, is situate between Whitecross-st. and Golden-lane.

Anchor - Brewery, (Charrington's) Mile-End-Road,—a little above  $\frac{1}{4}$ of a mile on the L. E. from the turnpike op. Stepney-Green.

Anchor and Hope-Alley, St. George's in the East,—the contin. of Red-Lion-street, from 120, Wapping, a little below the church on the L.

Anchor-Street, Shoreditch or Bethnal-Green,—extends from the back of the Swan, 54, Shoreditch, to Clubrow, is continued by Slaughter or Sclater-st. to 154, Brick-lane.

Anchor - Street (Little), Bethnal-Green,—parallel to and between Anchor-st. and Church-st.

Anchor-

Anchor-Street, Mile-End, - on the W. side of Charrington's Brewery, about 4 of a mile on the L. east from the turnpike, op. Stepney-Green.

Anderson's-Buildings, City-Road,-part of the N. side by the turnpike, a little more than 3 of a mile on the R. from Finsbury-square, and near 4 of a mile from the Angel, Islington, on the op. direction.

Anderson's-Buildings, Grange-Road, Bermondsey,—part of the N. side, about  $\frac{1}{8}$  of a mile on the L. from Bermondsey new-road, nearly op. Page's-walk, (by some called the Terrace).

Anderson's - Court, Queen - Street, Borough,-at 15, near Union-st. and opposite White-Cross-st.

Anderson's-Walk, Vauxhall-Walk,the first on the R. from Lambeth-Butts towards Vauxhall-Gardens, it leads into Princes st. by the side of the Thames.

Anderson's-Coal-Wharf. See Horse-Shoe ditto.

Anderson's-Yard, Chelsea,—a narrow passage leading from Royal Hospital-row to Turk's-row, is situate between James's-yard and Castle-yard.

St. Andrew's-Church, Holborn-Hill, is a few yard; on the L. west from Fleet-market.

St. Andrew's-Undershaft-Church, St. Mary-Axe,-the E. corner by 116, Leadenhall-street.

St. Andrew's-Court, Holborn-Hill, at 58, about twenty doors on the L. from Fleet-market, and five houses W. from the church.

St. Andrew's-Court, White-Friars,is part of A.hentree-court, Temple-

street. See ditto.

St. Andrew's-Hill, Black-Friars,extends from the E. end of Earlst. or W. end of Up. Thames-st. to Great Carter-lane.

St. Andrew's Charity-School, Hat.

ton-Garden, Holborn, -at 43, the corner of Cross-st. 80 Bovs and 71 Girls are educated here.

St. Andrew's-Street, Seven Dials,the first coach-turning on the L. in Broad-street, St. Giles's, from Drury-lane, leading to the Seven Dials.

St. Andrew's-Street (Little) --- the continuation of St. Andrew's-st. from the Seven Dials to St. Martin'slane or W. end of Long-Acre.

Andrew's-Wharf, Earl-Street. Black-Friars, at 13, the fifth Wharfon the R.from Black-friars-

St. Andrew's-Workhouse,-41, Shoelane, a few yards on the L. from 65, Holborn-hill, there is another entrance at 61, Fleet-market.

St. Andrew's-Workhouse,—the N. end of Saffron-hill, by Ray-street,

Clerkenwell.

St. Andrew's, Holborn and St. George the Martyr's Workhouse, --- is on the L. in Little Gray's-inn-lane, towardsMount-pleasant and Coldbath-fields, is at the back of 79, Gray's-inn-lane, 4 of a mile from Holborn.

Angel-Alley, Long-Acre,-at 10, W. end leading into Rose-ct. and to King-st. and Covent-Garden.

Angel-Alley, Aldersgate-Street,--at 42, the first S. from Jewinst. and about  $\frac{1}{4}$  of a mile on the R. from 65, Newgate-st. along St. Martin's-le-Grand.

Angel-Alley, Angel-Square, Bishopsgate-Without, -- at 138, about six doors N. of Sun-st. leading to Long-alley, and by Angel-passage to 12, Skinner-street.

Angel-Alley, Little Moorfields,at 20, the third on the L. from 61, Fore-st. leading to Hartshorn-alley and Moor-lane.

Angel-Alley, Ratcliffe-highway, -at 61, op. St. George's church, leading to 141, Pennington-street.

Angel-

Angel-Alley, Nightingale-Lane,at 22, the third on the R. from 110, Up. E. Smithfield, leading into Sun-yard.

Angel-Alley, Whitechapel,—at 84, near the church, the first W. parallel to Osborn-st. leading into

Wentworth-street.

Angel-Alley, High-Street, Borough,at 146, near St. George's church, being the continuation of Angelcourt, leading to Collin's rents and 23, White-st.

Angel-Court, Prince's-Street, Westminster,—at 5, by St. James's park, leading into Bow-st.

Angel-Court, King-Street, St. James's Square,—at 20, the second on the R. from 11, St. James's-st.

Angel-Court, Strand,-at 335, op. Somerset-house, is continued by Eagle-court, to White-hart-yard, Drury-lane.

Angel-Court, Strand,-at 173, by Surrey-st. about  $\frac{1}{5}$  of a mile on the

L. from Temple-bar.

Angel-Court, Charing-Cross,—six doors on the L. from the Strand towards Westminster-bridge, late Johnson's-court.

Angel-Court, GreatWindmill-Street, Haymarket,—at 50, the first on

the L. from Piccadilly.

Angel-Court, Angel-Street, Martin's-le-Grand,—the first on the L. in Angel-st. from 15, St. Martin's-le-Grand.

Angel-Court, Golden-Lane, Cripplegate,—the first on the R. north from Brackley-st. about 6 doors

from Vine-st. Angel-Court, Grub-Street,-about the middle of the E. side, nearly

opposite Star-court.

Angel-Court, Friday-Street,-at 8, the second on the R. and 6 doors

from 35, Cheapside.

Angel-Court, Snow-Hill,—the first on the L. from Newgate towards Fleet-market, and is opposite

St. Sepulchre's church.

Angel-Court, Throgmorton-Street,at 35, three doors on the L. from Bartholomew-lane, by the Bank, it leads to Bell-alley and Moorfields.

Angel-Court, Red-Lion-Street, Spitalfields,—is on the W. side of Spitalfields-church, nearly opposite . Dorset-st.

Angel-Court, Leadenhall-Street,at 64, about 10 doors on the L. from Aldgate

Angel-Court, White's-Yard, Rofe-

mary-Lane, -about six doors on the R. from 58, Rosemary-lane. Angel-Court, Back-Lane, Shad-

well,-four doors E. on the R. from Blue - gate - fields, by the

Angel public-house.

Angel-Court, Shadwell High-Street,at 235, nine doors E. from Bluegate-fields, and seven doors W. from Union-street on the opposite direction.

Angel - Court, Nightingale - Lane, Upper East-Smithfield,-the continuation of Angel-alley, from 22, Nightingale-lane, leading to Sun-yard.

Angel-Court, Stoney-Lane, Gravel-Lane, Houndsditch,—the second on the L. from Gravel-lane, from

148, Houndsditch.

Angel-Court, High-Street, Borough,at 247, by St. Margaret's hill, leading to 82, Red-cross-street.— Note. The end next the Borough is a stable-yard and sometimes

Angel-Court, High-Street, Borough,at 146, near St. George's church, is continued by Angel-alley, and leads to Collins's rents and 23,

White-street.

Angel-Court, Borough-Market,the second on the R. in Yorkstreet from 276, High-st. about of a mile on the R. from London-bridge.

Angel-

Angel-Court, Walworth,—about <sup>1</sup>/<sub>3</sub> of a mile on the R. from the Elephant and Castle, on the Road to Camberwell, the first W. from Amelia-street, and E. end of the Terrace.

Angel-Gardens, Back-Lane, Shad-well,—eight doors E. on the R. from Bluegate-fields, by the Angel public-house, about ½ of a mile E. from Cannon-street-turnpike.

Angel-Inn, St. Clement's, Strand, on the N. side the church, a few doors on the R. from Temple-

bar.

Angel-Inn, Broad-Street, St. Giles's, adjoining the church, on the E. side, four doors W. from Comptonstreet.

Angel-Inn, Angel-Street, St. Martin'sle-Grand,—at 13, Butcher-halllane, and is that number of doors on the R. from 82, Newgatestreet.

Angel-Inn, Fleet-Market, at 53, W. side, about eight or nine doors on the R. from Holborn-bridge.

Angel-Inn, Islington,—at the point where the City-road, Pentonville, High-st.and St. John's-street-road, all meet.

Angel-Inn, Blackman-St. Borough, at 80, about seventeen doors on the L. from the King's-bench

Angel-Livery - Stables, Earl-Street, Blackfriars,—three doors on the

L. from Bridge-st.

Angel - Passage, Upper Thames-Street,—at 95, op. Ducks-footlane, about twenty-four doors on the L. from London-bridge, leading to Dyers-hall-wharf.

Angel-Passage, Skinner-Street, Bishopsgate, at 42, the second on the L. from 120, Bishopsgate-without, leading to Long-alley, Moor-

fields.

Angel-Place, Broad-Wall, Christ's-Church,—the middle of the E. side, near Hatfield-st. and about ‡ of a mile on the R. from the New cut, or Lambeth-marsh.

Angel Row, Islington,—from the Angel-inn towards Pentonville and Sommers-town.

Angel-Square, Bishopsgate-Without,—at 137, the second on the L. and five doors N. from Sun-stit leads into Angel-alley and Longalley, Moorfields.

Angel-Street, St. Martin's-le-Grand,at 15, the first on the L. from 66, Newgate-st. leading to the Angel-

inn and Butcher-hall-lane.

Angel-Street, Broad-Wall, Christ-Church,—is part of the S. end of it, the second on the R. in Lambethmarsh, from Surrey-chapel, towards Westminster-bridge.

Angel and Sun-Inn, Strand,—at 184, op. Norfolk-st. about † of a mile on the R. from Temple-

bar.

Angel-Yard, Piccadilly,—at 34, and is that number of doors on the R. from the Hay-market.

St. Ann's Church, Blackfriars, is a few yards on the R. on St. Andrew's-hill, from Earl-st. and W. end of Upper Thames-st.

St. Ann's Church, Soho,—at the bottom of Dean-street, from 400, Oxford-st. also the S. W. end of Compton-st. from St. Giles's.

St. Ann's Church, St. Ann's-Lane, is about the middle of the N. side, and behind 41, Noble-st. Foster-

lane, Cheapside.

St. Ann's Church, Limehouse,—is on the S. side of the Commercial-road, about \( \frac{7}{8} \) of a mile E. from Shadwell-church, near \( \frac{1}{2} \) a mile N. from the Thames, and about \( 2\frac{1}{2} \) from the Royal-Exchange.

St. Ann's-Court, St. Ann's-Street, Westminster,—is the first on the R. and a few doors from Great

Peter-street.

St. Ann's-Court, Wardour-Street, Soho,—at 31, about the middle of the E. side, leading to 63, St. Dean-st. near Soho-square.

St. Ann's-Court, Upper Well-Alley, Wapping,—the fecond on the L. from 110, Wapping-street, or five doors on the R. from Green-bank near Wapping-church.

St. Ann's-Court, Mary-Street, St. George's in the Eaft,—is situate between Chapel-street and Lower

Chapman-street.

St. Ann's-Lane, Westminster,—at 33, Orchard-st. about six doors on the L. from Dean-st. leading to Great Peter-street.

St. Ann's-Lane, (Little),—is the first W. to Great ditto, leading from 39, Old Pye-street to Great Peter-street.

St. Ann's-Lane, Foster-Lane, Cheapside,—at 17, leading to 58, St. Martin's-le-grand.

St. Ann's-Paffage, Noble-Street, Foster-Lane,—at 41, three doors

N. from St. Ann's-lane.

St. Ann's-Place, Commercial-Road, Limehouse,—is part of the N. side, commencing at the Britannia by the bridge and extending to op. the church.

St. Ann's-Place, East, Commercial-Road, Limehouse,—is part of the S. side, a few houses on the E. side of the church adjoining Commercial-terrace.

St. Ann's-Place, North, Limehouse, is part of the E. side of Salmonlane, near the Commercial-road, leading towards Stepney, opposite Wilson's-place.

Ann's Place, St. George's-Fields, the first W. parallel to Webber-st. extending from Webber-tow to

Barons-buildings.

Ann's-Place, Stepney, is facing the S. W. corner of the church by

the ship.

St. Ann's-Row, Limehouse,—the first on the R. in St. Ann's-street, facing the church.

St. Ann's-School, Rose - Street, Soho,—at 3, the first on the L. and three or four doors from Crown-street.

St. Ann's-School, St. Ann's-Lane, is the fourth house on the R. from 17, Foster-lane, Cheapside.

Ann-Street, Pentonville,—is the fecond E. from the chapel, extending from 11, King's-row, to Henry-street, about \(\frac{1}{4}\) of a mile from Islington.

Ann-Street, Bethnal-Green-Road,—
the N. W. corner of Wilmot-sq.
leading to Pollard-row, about  $\frac{2}{3}$ of a mile from 65, Shoreditch.

Ann-Street, Bethnal-Green-Road, on the E. side of Wilmot-square, leading from the road to Mary'srow and Wilmot's-folly.

Ann - Street, St. George's in the East,—the third E. parallel to Cannon-st. New-road, extending from Upper Chapman-street to Lower Chapman-street.

-Ann's-Street, (Little), Lower Chapman-Street St. George's in the East,—is the fourth on the L. from Cannon-street New-road, a few doors E. of Catherine-st.

St. Ann's-Street, Limehouse,—the first on the L. east from the Britannia, in the Commercial-road, nearly opposite the church, extending from Ann's-place to the barge river.

St. Ann's-Workhouse, Soho,—is the first house on the L. in Rose-st.

from 6, Greek-st.

Annuity-Bank, Knightsbridge,—
the first house on the R. about  $\frac{1}{2}$ of a mile from the turnpike,
Hyde-park-corner.

Ansel's-Rents, Three-Colt-Street, Limehouse,—at the back of 34, in the said street, nearly opposite

Ropemakers-fields.

Anthony-Street, St. George's in the East,—the second E. parallel to Cannon-st. New-road, extending

tron

from Lower Chapman-street to Back-lane.

Antigallican-Passage, Temple-Bar,is on the N. side of Fleet-street by Temple-har and Great Shirelane.

St. Antholin's-Church, Size-lane. is op. 50, Watling-st. the corner

of Budge-row.

Apollo - Buildings, St. George's Fields,—the first on the L. in Tower-st. from the Asylum, West-

minfter-bridge-road.

Apollo-Buildings, East-Lane, Walworth,—is about the middle of it, on both sides, about 1 of a mile from the Kent-road, and a little more from Walworth Highroad, on the op. direction.

Apollo-Court, Fleet-Street,-at 202, N. side by Temple-bar,

leading to 7, Bell-yard.

Apothecary's-Hall, Blackfriars,the E. end of Union-st. from 36, the middle of the E. side of Bridge-street.

Apple - Tree - Court, Bermond ey-Street,—at 184, near the church, and about  $\frac{4}{10}$  of a mile on the R.

from Tooley-st.

Apple-Tree-Yard, York-Street, St. James's,—is behind 105, Jermynst. between St. James's-church and St. James's-square.

Arabella-Gardens, Chelsea,—at the W. side of Grosvenor-row, by the one mile stone from Buckingham-

gate.

Arabella-row, Pimlico,—is the first on the R. and about to of a mile from Buckingham-gate, is continued by Grosvenor-place to Hydepark-corner.

Archer - Street, Great Windmill -Street,—at 19, the first on the R. from the Hay-market, there is a thoroughfare from it by a dirty narrow passage to Rupert-st.

Archer-Yard, Christopher's-Alley, Finsbury,—is the first on the L.

and a few doors from Wilson-st. N. side Moorfields.

Archibald-Place, Wallburge-Street, St. George's in the East,—the first on the R. from Back-lane, towards Chapman-st.

Argyll or Argyle-Street, Oxford-Street,—at 331, about 🖫 of a mile from St. Giles's on the L. leading to Great Marlboroughstreet.

Argyll-Street (Little),—the first on the R. in Argyll-street, from 331, Oxford-st. leading into Swallow-

street.

Aris - Buildings, Bowling - Green -Lane, Clerkenwell,—the first on the R. from Rosamond-st. towards Coppice-row, or the second on the L. from Coppice-row, on the op. direction.

Arlington - Street, Piccadilly, - at 160, about  $\frac{1}{3}$  of a mile on the L. from the Hay-market, the first S. W. parallel to St. James's-st.

Armourers & Braziers Alms-Houses, Swan-Yard, Bishopsgate,—at 2, a few yards from 186, Bishopsgatewithout.

Army-Medical-Office, Berkeley-st. Berkeley-square,-at 5, feven doors on the R. from Piccadilly.

Army-Pay-Office, Horse-Guards, the entrance is a few yards on the I. (under the arch) from Whitehall.

Army-Victualling-Office. See Vic-

tualling-Office.

Arnold's-Place, Walworth, -is the first W. parallel to the terrace, on the main road, extending from Hanover-st. to Amelia-st.

Arnold's-Paragon, Walworth, -behind the middle of the W. side of

Arnold's-place.

Arthur-Place, St. Luke's,—the first N. parallel to Great Arthur-street, and a part of Bell-alley, leading from 13, Goswell-st. to Turk'scourt and 121, Golden-lane.

Arthur-

Arthur-Street(Great)Goswell-Street, [Artillery-Place, Westminster, -- on St. Luke's,—communicates with No.10, Goswell-st. by New-court, and is continued by Ball-yard, to Golden-lane.

Arthur - Street (Little), Goswell -Street, St. Luke's, -- the first S. parallel to the last described and communicates with it. See Ditto.

Artichoke - Court, White - Cross -Street, Cripplegate,-at 10, about seven doors on the R. from Beechlane, Barbican, towards Wood-st.

Artichoke-Court, Cannon-Street,at 32, about the middle of the S. side, and is op. Abchurch-lane from the General Post - office. Lombard-street.

Artichoke-Hill, Ratcliffe-Highway,at 19, op. Princes-sq. leading to Pennington-st. and the Londondocks.

Artichoke-Row, Mile-End,—is part of the S. side of the road op. the Bell and Mackarel, about 1 1 of a mile on the R. from Aldgatepump.

Artichoke-Yard, Lambeth-Marsh,the second on the L. from Westminster - bridge - road, towards Blackfriars-road.

Artillery-Court, Chiswell-Street, at 53, the first on the R. from Finsbury-sq. leading to the Artillery-ground.

Artillery-Ground,—is situate on the W. of Finsbury-square, has three entrances, viz. at 53, Chiswellstreet, 29, Bunhill-row, and 18, Artillery-place.

Artillery-Ground (Old), --- part of Union - street, Bishopsgate, and Artillery-lane, the whole of Dukest. Gun-street, Steward-street, and Fort-street.

Artillery-Lane, Bishopsgate,—op. 161, about 40 of a mile on the R. from Cornhill, it is continued by Artillery-street, and Smock-alley, to Crispin-street.

the S. side of St. Margaret'schurch, leading from Brewersgreen to Strutton-ground.

Artillery-Place, Finsbury-Square,commences at the N. W. corner on the L. extends from Nos. 1 to

25, op. Castle-st.

Artillery-Place, Spitalfields,—is the continuation of Artillery-lane and street, from Bishopsgate; -this place is better known by the name of Smock-alley.

Artillery-Street, Bishopsgate-without,-the continuation of Artillery-lane, leading to Artilleryplace (or Smock-alley) and Cris-

pin-st. Spitalfields.

Artillery-Street, St. John's, Southwark, is near the E. end of Tooley-street, the first S. parallel to St. John's-church-yard, it is continued by Charles-st. to Dockhead, on the E. and by Crucifix-lane to Bermondsey-street on the W.

Artillery-Street, St. George's-Fields,is fomewhat parallel to the E. side of Blackfriars-road, extending from Bennett's-row to Higlers-lane.

Arts, Society of. See Society. Arts, Academy of. See Royal. Antiquarian-Society. See Royal.

Arundel-Street, Strand, -at 187, the second on the L. about # of a mile from Temple-bar extending to the Thames.

Arundel - Stairs,—the bottom of Arundel-st. from the Strand. See Ditto.

Ashentree-Court, White-Friars,at the S. end of Bouverie-st. from 62, Fleet-st. and is near the boftom of Water-lane.

Ashby-Street, Clerkenwell,-the first on the R. in Islington-road from the N. end of St. John's-st. leading to Northampton-sq.

Ashfield-Place, Stepney,—at the N.

E. corner of Stepney-church-yard, by the Walnut-tree in Ocean-row, Cow-lane.

Ashton-Street, Black-Wall,—at the N. end of Robinhood-lane, facing

the East-India-dcck-gate.

Aske-Terrace, Haberdashers-Walk, Hoxton,—the second on the L. north from Haberdashers-Almshouses, nearly op. Gloucesterterrace, leading towards the Cityroad.

Assay-Office, Cary-Lane,—is the first house on the R. from 20,

Gutter-lane, Cheapside.

Assembly-Row, Mile-End,—part of the S. side of the road, commencing about  $\frac{1}{6}$  of a mile on the R. below the turnpike, and is nearly  $\frac{1}{6}$  in length.

Assembly-Passage, Mile-End,—at 18, Assembly - row, leading to

Redman's-row.

Astley's-Theatre,—Surrey end of Westminster-bridge. See Amphitheatre.

AsylumforFemaleOrphans, Lambeth, the S. side of Westminster-bridge-road, about  $\frac{1}{3}$  of a mile from it, and near  $\frac{1}{3}$  of a mile from the Obelisk, St. George's-fields.

Asylum for Deaf and Dumb, Kent-Road, is a little above \( \frac{1}{4} \) of a mile on the R. below the Bricklayers-

arms.

Asylum (Naval) Harrow-Road, Paddington,—is about  $\frac{5}{6}$  of a mile from the W. end of Oxford-street,

along the Edgware-road.

Asylum (Royal Military) Chelsea, is situate between Lower Sloanestreet and the hospital, and between Turks-row and the King'sroad.

Asylum-Brewery, Gloucester-Street, Lambeth,—the corner of Hooper-

st. and Apollo-buildings.

Asylum - Buildings, Westminster-Bridge-Road,—is part of the S. side of the road, commencing near the Obelisk, and leading towards the Asylum.

Asylum-Place, Lambeth,—at the middle of Mead-row, on the S. F.

side of the Asylum.

Asylum-Row, Westminster-Bridge-Road,—is a part of the S. side of it, leading from the Asylum on the R. towards the Obelisk.

Atkins-Gardens, Bethnal-Green-Road,—is on the N. side of Thorold-sq. about ½ a mile on the

L. from 65, Shoreditch.

Atlas-Insurance-Company's-Office,-92, Cheapside, the corner of King-

street.

Auction-Mart, Bartholomew-Lane,—
the last house on the R. from the
Royal-Exchange, and the first in
Throgmorton-st. facing the N. E.
corner of the Bank of England.

Auditor's-Office for Public Accounts,—
is on the E. or L. side of the sq.
in Somerset-place, from op. 331,
Strand, there is another office at 5,
Adam-st. Adelphi, six doors on
the L. from 73, Strand.

Audley-Square (South)—at the end of S. Audley-st. near Curzon-st. May-Fair, op. Tilney-street from

Park-lane.

Audley-Street (North)Oxford-Street, at 263, near the W. end, or the second on the R. from Hyde-park, it extends to Gresvenor-square.

Audley-Street (South'—is the continuation of N. Audley-st. from Grosvenor-sq. extends to Curzon-st. May-Fair, near Park-lane, the total length from Oxford-street is about ½ a mile.

St. Augustine's and St. Faith's Church, Old Change,—is behind 35, St. Paul's church-yard, the corner of

Watling-street.

Augustus-Row, Grange-Road, Bermondsey,—is part of the N. side of it, a few yards W. from the Spa, S. parallel to the Neckinger paper manufactory

Austin-

Austin-Court, Austin-Street, Bethnal-Green,-is the first on the L. in it from Hackney-road by Shoreditch-church

Austin-Friars, Old Broad-Street,-

at 67, under the arch, feading to 30, Winchester-st. and Moor-

fields.

Austin-Street, Bethnal-Green,-is the first on the R. in Hackney-road from Shoreditch-church, it is continued by Castle-st. Virginia-row, and Bird-cage-walk to Hackney-

Ave-Maria-Lane, Ludgate-Street,at 29, the first on the R. from St. Paul's church-yard, it is continued by Warwick-lane to 10, Newgate-

street.

Avery-Farm-Row, Pimlico,-extends from Ebury-place, Kemp's-row, facing Ranelagh-walk to the five fields, and is about 2 of a mile from Buckingham-gate.

Avery-Row, Grosvenor-sq.-extends from 3, Grosvenor-st. to 30, Brookst. the first W. from and nearly

parallel to New Bond-sr.

Axe-Court, Hackney-Road, --- is about 5 of a mile on the L. from Shoreditch-church, at the back of the Axe public-house, and op. the Green-Gate.

Axe-Inn, Aldermanbury, at 20, about the middle of the E. side, and is that number of doors N. on the R. from Cateaton-st. or from

Milk-st. Cheapside.

Aylesbury-Street, Clerkenwell,op. 191, St. John-st. about \(\frac{1}{3}\) of a mile from Smithfield, leading to

Clerkenwell-green.

Avliffe-Street, Goodman's-Fields,the first S. parallel to part of Whitechapel High-st. extending from Somerset-st. to Red-Lion-st.

Ayliffe-Street (Little),—the E. continuation of Ayliffe.st. leading to Goodman's-stile and Church-lane, total length about a 1 of a mile.

BABMAY'S-MEWS, Well. Street, St. James's,—is the S. extremity of it from Eagle-street, 212, Piccadilly.

Bacchus-Walk and Gardens, Hoxton, -is at the back of the Bacchus-Coffee-House, about + of a mile, N. from Old-street-road, between Gloucester-st. and Turner-sq.

Baches-Row, Hoxton,—is near the N. side of Charles-square, and Champion's vinegar-ground, and is the second on the R. in Cravenbuildings from the City-road, the opposite side the street is called Charles-place.

Back-Alley, St. Catherine's, -is the second on the L. in Garden-street, from St. Catherine's-lane.

Back-Bear-Alley. See Bear.

Back - Court, Cloth - Fair, West-Smithfield,—is the first on the L. in it, from 60, West-Smithfield, a few doors further on the R. there is another court called by the same name.

Back-Court or Yard, White-Cross-Street, Borough, -is at the corner of it, and of Peter-st. Mint.

Back-Hill, Leather-Lane, Holborn,is the N. continuation of it on the R. leading to Ray-street and Clerkenwell-green.

Back-Lane, St. Pancrass,-is at the back of Church-terrace, leading to Vernon's buildings and Battle-

bridge.

Back-Lane, Bethnal-Green,—is the first E. parallel to the green, also the N. continuation of Globe-lane, leading to Blue-Anchor-Lane and Hackney-road.

Back-Lane, St. George's in the Eaft,the E. continuation of the Newroad and Cable-st. also N. parallel to Ratcliffe-Highway, extending to King-David's-lane and Sun-Tavern-fields.

Back-Lane, Poplar,—is on the S. side of the main road or street,

extending

extending from the Commercial- Bailey's-Court, Bell-Yard, Templeroad by the West India-docks to nearly op. North-street.

Back - Roll - Court, Long - Alley, Moorfields,—is six doors on the

L. in it from Moorfields.

Back-Street, Horsleydown,—the E. continuation of Tooley-street, on the L. leading into Broad-st.

Back-Street, Poplar,—the first N. parallel to the main-road or street, extending from Wade's-place to Finch-yard, is nearly op. Dolphinlane, and about  $\frac{1}{3}$  of a mile E. from the Commercial-road.

Back-Walk, Lambeth,—the first S. parallel to Narrow-wall, Upper Ground and Broad-wall,

Christ-church.

Bacon-Street(Great), Bethnal-Green, the first S. parallel to Church-st. near Shoreditch, extending from the middle of Club-row to 140, Brick-lane.

Bacon-Street (Little), Bethnal-Green, is N. parallel to Great Bacon-st. extending from 141, Brick-lane

to Swan-street.

Badger-Court, Shoreditch, -- at 43, Ditto, near Webb-sq. and about of a mile on the L. from Shoreditch-church towards Bishopsgate.

Badger - Yard, Red - Lion - Street, Clerkenwell,—at 55, leading to the middle of St. John's-sq.

Bagnige or Bagnage-House, Coldbath-Fields. See Bagnige-Wells.

Bagnige-Place, Pentonville, --- is a few houses on the R. between Bagnige-Wells and Penton-st.

Bagnige-Wells, Coldbath-Fields,is about \( \frac{1}{2} \) a mile N. from Clerkenwell-green, on the L. or W. side of the road to Pentonville, and near 4 of a mile N. from the House of Correction.

Bagnio-Court, Newgate-Street,at 75, the second on the R. about eighteen doors from Cheapside.

Bar, -is op. 17, the first on the L. and about seventeen doors from 205, Fleet-st.

Bailey's-Court, Cock-Hill, Shoreditch,—is the first on the L. in it from Webb-sq. towards Anchorst. the entrance to Webb-sq. is at 48, Shoreditch.

Bailey's-Place, Tower-Hill,—is the S. continuation of the Minories by the New Mint, leading from Little Tower-Hill to Upper East-

Smithfield.

Bainbridge-Street, St. Giles's,--is facing the E. end of Oxford-street, extending from the S. end of Tottenham-court-road to Dyot-

Baker's - Alley, Tooley - Street, -is the N. parallel to that part of it which is between 81 and 95, extending from Green-bank to Stoney-lane.

Baker's-Buildings, Old Bethlem,at 19, four doors on the L. from

4, Broad-st. buildings.

Baker's-Buildings, Rotherhithe, --a few doors on the R. below the King and Queen, under an archway, about  $\frac{1}{2}$  a mile E. of Rotherhithe-church.

Paker's-Court, Holborn,—at 149, nearly op. Middle-row, and about  $a \stackrel{1}{=} of a$  mile on the R. from

Fleet-market.

Baker's-Court, East-Street, Manchester-square,—is the first on the L. in it from Blandford-st. leading into Blandford-mews.

Baker's-Court, Half-Moon-Street, Bishopsgate,———is the fifth on the L. from 170, Bishopsgatewithout, and two doors from Rose and Crown-alley, Moorfields.

Baker's-Court, Castle-Street, Bethnal-Green, -is six doors on the L. in it from the E. end of Austin-st. the back of Shoreditch-church.

Baker's-Court, Rosemary-Lane,-

is at 105, about the middle of the N. side of it.

Baker's-Dock, Surrey Side of Blackfriars-Bridge,—is between the Northumberland wharf and the Falcon wharf, on the E. side of the bridge.

Baker's - Hall, Harp - Lane, Great Tower-Street, at 16, about six doors on the R. from 77, Lower

Thames-Street.

Baker's-Lane, NeatHouses, Chelsea, is between Turpentine-lane and Willow-walk, leading from the public-house, called the Monster, to the Thames.

Baker's-Mews, Baker-Street, Portman-Square,—is five doors on the R. from the N. E. corner of the

square.

Baker's-Row, Whitechapel-Road, at 94, op. Cannon-st. New-road, leading to Mile-End New-town

and Spitalfields.

Baker's-Row, Walworth,—is part of the N. side of the main st. or road, about \(\frac{1}{2}\) of a mile on the L. from the Elephant and Castle, extending from Prospect - row to Albion-place.

Baker's-Row, Coppice-Row, Clerkenwell,—is the second coach turning in it on the L. from the Seffionshouse towards Pentonville, extending from the N. side the Work-

house to Warner-st.

Baker-Street, Portman-Square,—the N. continuation of Orchard-street, from 197, Oxford-st. extending from the N.E. corner of Portmansq. to York-pl. and leading to the New-road, total distance from Oxford-st. about ½ a mile.

Baker-Street (Upper) Mary-le-Bone,is the N. continuation of Yorkplace and Baker-st. extending from David-st. to the New-road, about

ten houses.

Baker - Street North, New-Road, Mary-le-Bone, - is opposite Upper Baker-st. by the turnpike, leading from the New-road to Park-place and the fields

Baldwin's-Court, Cloak-Lane,—at 18, the second on the L. from 67,

Queen-street, Cheapside.

Baldwin's-Gardens, Leather-Lane, Holborn,—at 77, leading to 32, Gray's-inn-lane, about 's of a mile in length.

Baldwin's-Place, Baldwin's-Gardens, at 48, about the middle of the N. side, leading into Tash-street and

Gray's-inn-lane.

Baldwin's-Street, Old-Street, St. Luke's,—at 104, a few doors W. of the church, leading to 14, Mitchell-street.

Ball-Alley, Sherbourn-Lane,—at 5, nearly op. the Post-office-yard, it is a dark passage leading into St.

Swithin's-lane.

Ball-Alley, Long-Alley, Moorfields, the continuation of Rose & Crowncourt from the N. E. corner of Moorfields, leading into Longalley, op. Calender-yard.

Ball-Alley, or Bell-Court, Wheeler-Street, Spitalfields,—at 43, op-Webb-sq. leading into Farthing-

street.

Ball-Alley, Lombard-Street,—at 50, nine doors on the R. from Gracechurch-street, leading into George-

Ball-Court or Yard, Golden-Lane, St. Luke's,—is about the middle of the W. side, is continued by Great Arthur-st. and New-st. to 10, Goswell-street.

Ball-Court, Giltspur-Street, West-Smithfield,—at 15, the second on the R. from Newgate-st. towards

Smithfield.

Ball - Court, Sampson's - Gardens, Wapping,——at the E. end of Redmaid's-lane, on the W. side of the London-docks.

Ball-Court, Cornhill,—at 38, three doors E. from Birchin-lane.

Ball-

Ball-Court, Jury-Street, Aldgate, at 15, near Crutched-friars, also a few doors S. of George-st. from 142, in the Minories.

Ball - Court, White - Horse - Street, Ratcliffe,—at 3, the first on the L. from Butcher-row, towards

the Commercial-road.

Ball-Court, St. Catherine's-Lane, the second on the R. and a few doors from 50, Upper East-Smithfield.

Banbury-Court, Long-Acre,—at 26, op. Mercer-street, twenty-six doors on the R. from St. Martin's-lane, leading into Hart-st. Covent-garden.

Bangor-Court, Shoe-Lane,—at 63, the back of St. Andrew's-church,

Holborn-hill.

Bangor-Court, High-Street, Borough,—at the end of New-court, from 155, by St. George's-church.

Bank-Buildings,—is facing the S. front of the Bank of England, extending from Mansion-house-street to Bank-street.

Bank-Court, Blue-Anchor-Alley, St. Luke's,—is about an equal distance on the S. side from 109, Bunhill-row, and 99, Whitecrossstreet.

Bank-End, Southwark,—the E. end of Bankside. See Ditto.

Bankruptcy Information-Office, -35, Aldermanbury, about six doors on the L. from London-wall.

Bankside, Southwark,—the W. continuation of the Clink, by the side of the Thames, extending from Park-st. to Willow-st. by which it is continued to Holland-street, Blackfriars-bridge.

Bank-Street, Cornhill,—is opposite 14, leading to the S. entrance of the Bank of England, the Sun Fire-office forming one side of it.

Banner-Stret, St. Luke's,—the first S. parallel to Old-street, extending from 130, Whitecross-street to 80, Bunhill-row, it is continued by Featherstone - street to the City-road.

Banner-Square, St. Luke's,—is part of Banner-street, about the mid-

dle of it on both sides.

Baptist-Head Coffee-House,—Fountain-court, Aldermanbury, two doors from Cateaton-st. on the R.

Baptist-Head Coffee-House, Chancery-Lane,—77, the middle of the W. side near Chichester-rents.

Baptist - Head - Court, Whitecross-Street, Cripplegate,—at 50, op. Bowling-alley, the fourth on the R. in it from Fore-st.

Barber's - Buildings, Bell - Alley, Golden-Lane, Cripplegate,—the second on the R. in it from

Golden-lane.

Barber's Hall, Monkwell-Street, is facing Fell-st. from 70, Wood-

street, Cheapside.

Barbican,—extends from 77, Aldersgate-street, op. Long-lane, to Redcross-street, and Golden-lane, it is continued E. by Beech-street, and Chiswell-st. to Finsbury-sq.

Barbican-Court, Barbican,—at 68, two doors on the L. from Alders-

gate-street.

Barge-House-Alley, Upper-Ground Christ-Church, Surrey,—is op. Broad-wall, and about ¼ of a mile on the R. West from Blackfriars-bridge, leading to Old-Barge-stairs.

Barge (Old) Stairs,—the termination

of the last described.

Barge-Yard, Bucklersbury,—at 20, six doors on the L. from the Mansion-house.

Barking-Church-Yard, Seething-Lane, Tower-Street,—at 26, leading into Great Tower-hill, or Trinity-square.

Barley-Court, Smart's-Buildings, St. Giles's,—is the second on the L. from 183, High Holborn, by Coal-yard.

D Barley-

Barley - Mow - Court, High-Street,
Whitechapel,—at 39, nine doors
E. on the R. from Red-Lion-st.

Barley-Mow-Passage, Cloth-Fair,—
is the first on the L. from 60,
West - Smithfield, leading into
Long-lane.

Barlow-Mews, Bruton-Street, Berkeley-Square,—at 4, the first on the L. from 146, New-Bond-st.

Barlow-Street, Mary-Le-Bone,—is the first W. parallel to that part of High-street which is between 83, and 98, extending from Little Barlow-st. to 15, Paradise-st.

Barlow-Street (Little), Mary-Le-Bone,—at 08, High-st. extending to North-st. and is the first N. parallel to South-st. Manchester-

square.

Barnard's-Inn, Holborn,—at 23, S. side, leading to 85, Fetter-lane.

Barnes-Alley, Booth-Street, Spitalfields,—at 14, the first on the R. from 50, Brick-lane.

Barnes or Barns-Buildings, Castlelane, Whitechapel, is the first on the L. from 124, Whitechapel, leading into Tuson's-buildings and Wentworth-street.

Barns-Court, Gravel-Lane, Houndsditch,—is at the end of Fire-Ballcourt, from 131, Houndsditch.

Barnes-Place, Mile-End-Road,—
is part of the S. side of it, adjoining the E. side the turnpike, extending from Epping-place to Harlow-place.

Barnes-Place, Walworth-Common, is situate on the L. from the S. corner of Surrey-square, opposite Westmorland-row by Providence-

street.

Earne - Place, Lambeth - Lower - Marsh,—is on the N. side, at nearly equal distances from Black-friars - road and Westminster - bridge-road, it extends from Pear-Tree-row to James-street:

Barnes - Terrace, Lambeth - Lower-

Marsh,—is the N. parallel to part of James-street, the entrance is through a small passage by the Pin-Workers arms public-house.

Baron or Barron-Street, Pentonville,—is about 's of a mile W. from the Angel at Islington, and the first on the R. from it towards Sommers - town, it leads into White-Lion-street.

Baron's - Buildings, St. George's -Fields,—is the third on the L. in Webber-street from Blackfriarsroad by the Magdalen-Hospital, leading into Tower-street and Westminster-bridge-road.

Baron's-Place, Blackfriars-Road, the second on the L. in Webberstreet, from the Magdalen-Hospital, towards Lambeth-marsh.

Baron's - Place (Little), Baron's -Buildings, St. George's-Fields, at 40, the first on the R. from Webber-street.

Barracks, Knightsbridge,—is about is of a mile on the L. from Hyde-park turnpike down a gateway, by the Grenadier publichouse.

Barracks, Knightsbridge, for Cavalry,—the large building beyond the Brompton-road, about ½ a mile on the R. from Hyde-park corner.

Barracks, Pimlico,—op. 8, Queen'srow, behind Buckingham-house, and about ½ of a mile from it.

Barracks, St. James's-Park,—on the S. E. side of Buckingham-gate, near the Queen's-palace.

Barrack-Office, New-Street, Spring-Garden,—at 20, a few yards on the L. from 52, Charing-cross, towards St. James's-park.

Barrets-Court, Cavendish-Square,—
is the continuation of Jees-court,
from 163, Oxford-street, is near
a mile on the R. from St. Giles's
and extends from 2, Henriettastreet, to 27, Wigmore-street.

Barrets-

Barrets-Rents, White's-Yard, Rosemary-Lane, -the third on the L. from 58, Rosemary-lane, towards Upper East-Smithfield.

St. Bartholomew the Less Church,at the back of 44, West-Smithfield, a few yards on the L. in the en-

trance to the Hospital.

Bartholomew the Great Church, Bartholomew - Close, West-Smith field, nine doors on the R. in Cloth-fair from 60, West-Smithfield.

St. Bartholomew-Church, Bartholomew-Lane,—on the E. side of the Bank of England, and N. side

of the Royal-Exchange.

Bartholomew-Close, West-Smithfield,—the fourth on the R. in Little-Britain from 175, Aldersgate-street, where the numbers begin and end, viz. 1 and 94, there is another entrance at 56, on the E. side of Smithfield.

Bartholomew-Close (Little), is part of the N. end of the last, near

Long-lane.

Bartholomew-Court, Throgmorton-Street,—is two doors on the R. from Bartholomew-lane, on the

E. side of the Bank.

St. Bartholomew's-Hospital,—Giltspur-strêet, the entrance of West-Smithfield, a few yards on the R. from Newgate-street and the Old-Bailey, it extends to Little-Britain, where there is another entrance.

Bartholomew-Lane, the E. side of the Bank of England, extending from the Royal - Exchange to

Throgmorton-street.

Bartholomew-Place, Bartholomew-Close, -at 38, near New-st.

Bartlet's-Buildings, Holborn-Hill,at 50, op. Hatton-garden, leading

to 60, Fetter-lane.

Bartlet's - Buildings, Richmond -Street, St. Luke's,—the first on the R. a few doors from Pesthouse-row, by St. Luke's-hospital. Bartlet's-Court, Holborn-Hill, -at 53, nearly op. Hatton-Garden.

Bartlet's-Gardens, John-Street, Curtain-Road, -- the first on the R. from the W. end of William-st. entering by 136, Shoreditch.

Bartlet's-Passage, Fetter-Lane,-at 60, leading to 10. Bartler's-build-

ings, and Holborn-Hill.

Barton-Court, Hoxton. - is about - of a mile from Old-street-road on the R. in Hoxton-High-street or road, near the Hare Pub. house.

Barton-Street, Westminster, -- the second on the L.in College-street, from 18, Abingdon-street, near the Abbey, leading into Cowleystreet and Wood-street.

Basing-House, Kingsland-Road, op. Union-st. about 1 of a mile on the L. from Shoreditch-church.

Basing-Lane, Bread-Street, at 40, the second on the L. from 47, Cheapside, leading to 16, Bowlane.

Basing-Place, Kingsland-Road,is the first on the left, N. from Union-street, by the Turnpike, about \frac{1}{7} of a mile from Shoreditchchurch.

Basinghall-Street, Cateaton-Street,at 29, where the numbers begin and end, viz. 1 and 87, extending to London-wall.

(New), -- is the Basinghall-Street N. continuation of Basinghallstreet, from London-Wall, to 34,

Fore-street, Cripplegate.

Basket - Alley, Golden - Lane, St. Luke's,—the first on the L. a few doors from Old-street,—is continued by White's-yard, to 155, Whitecross-street.

Batchelor-Place, Pentonville, -is on the N. side of the road, between the Turnpikes, extending from Pleasant - place to Maiden - lane,

Battle-bridge.

Batchelor-Place, Borough-Road, St. George's-Fields, forms part of

the S. side of it, and is the first row on the L. from the King's-bench towards the Obelisk.

Bateman's-Buildings, Soho-Square,at 27, on the S. side leading into

Queen - street, and is between Frith-street and Greek-street. Bateman's-Buildings, Blue-Anchor-

Alley, Bunhill-Row,-is the first on the R. from 108, Bunhill-row, towards 98, White-Cross-st.

Bateman's - Row, Shoreditch,-159, leading to the Curtain-road, about the middle of the E. side.

Bate's-Row, Lisson-Green, near Paddington,—a few small houses by the side of the nursery, forming the N. parallel to Mitcham-street, and about i of a mile distant from it.

Bath-Buildings, Kingsland-Road,is at the extremity of Bath-gardens, from Kingsland-road on the R. leading to the Hare-walk, Hoxton.

Bath - Court, Cold - Bath - Square, Cold-Bath-Fields,—at 10, on the S. E. side of the square, near the House of Correction, leading into Great Warner-street.

Bath-Gardens, Kingsland-Road,the entrance is by a narrow passage leading from Reputation-row, op. Ironmongers Alms - houses, about i of a mile on the L. from Shoreditch-church.

Bath-Place, Brook-Street, Lambeth,is part of the E. side of it, at the end next West-square.

Bath-Place, Fitzroy-Square, -is a part of the N. side of the Newroad, extending from Hampsteadroad to Quickset-row.

Bath - Place, London - Road, St. George's-Fields,—is the second on the L. from the Obelisk toward the Elephant and Castle.

Bath-Row, Cold-Bath-Fields, --- at 6, Cold-Bath-Square, leading into Baker's -row, by Clerkenwell workhouse.

(Great), Cold-Bath-Bath-Street Fields,--is the N. continuation of Eyre-street and Leather-lane, Holborn, extending from Great Warner-street to Coppice-row, by Clerkenwell-workhouse.

Bath-Street (Little), Cold-Bath-Fields,-is the end of Great Bath-Street, which connects it with

Eyre-street.

Bath-Street, Hackney-Road, --- is about \( \frac{1}{2} \) a mile on the R. from Shoreditch-church, and the first N. from Alport's nursery.

Bath-Street, St. Luke's,—is the N. continuation of Pesthouse-row, from 66, Old-st. by the Hospital, leading towards the City-road.

Bath-Terrace, St. George's in the East,-is part of the N. side of the New-road or Back-lane, near Cannon-street-turnpike, at the corner of Anthony-street.

Battle-Bridge, St. Pancrass,—at the N. end of Gray's-Inn-lane, near a mile from Holborn, and W. end of Pentonville, near  $\frac{3}{4}$  of a mile from the Angel, Islington.

Battle-Bridge, Mill-Lane, Tooley-Street,-is the end of it, next the Thames, about is of a mile from

55, Tooley-street.

Battle-Bridge-Stairs, Mill - Lane, Tooley-Street, about i of a mile below London-Bridge. See the last.

Batty's-Court, Batty's-Street, Commercial-road, --- is a part of Queen's-Court, leading into Kingstreet.

Batty's - Gardens, Commercial -Road,—is the first on the L. in Church-lane, Whitechapel, from the Commercial - road, toward Wellclose-sq. leading to Berner-st.

Batty's-Street, Commercial-Road,the second on the right, E. from Church.-lane, and is between King-street and Berner-street, op. Greenfield-street.

Bayles-

Bayles-Court, Strand,—at 411, op. Adam-street, Adelphi, leading to 18, Maiden-lane, Coventgarden.

Bayles-Court, Cable-Street, Goodman's-Fields,—at 69, three doors W. of Church-lane, nearly op.

Wellclose-square.

Bayleys-Ways, Rotherhithe, or Bermondsey-Wall, is a few yards on theleft, E.from St. Saviour's-dock, near a mile E. from London-bridge.

Baynes-Court, Cold-Bath-Square, Cold-Bath-Fields,—at 4, on the S. W. side leading into 15, Great

Warner-street.

Baynes-Row, Cold-Bath-Fields,—
is on the S. E. side of the House
of Correction, about \( \frac{1}{4} \) of a mile
N. from Clerkenwell-green, on
the L. extending from Coppicerow to Great Warner-street.

Baynes-Row (Little), Cold-Bath-Fields,—is behind numbers 1 to 4, the S. W. side of Cold-Bathsquare, extending from Baynes-

court to Bath-court.

Beak-Street, Swallow-Street,—at 44, about the middle of the E. side, it is continued by Silverstreet, Golden-square, to Little Windmill-street.

Beals-Wharf, Battle-Bridge, Tooley-Street,—about & of a mile below London - bridge. See Battle -

Bridge.

Bean-Street, Higlers-Lane, or Street, St. Georges's-Fields,—is the 5th on the R. from Blackfriars-road, and the third on the L. from Gt. Suffolk-st, in the op. direction.

Bear-Alley, Fleet-Market, at 27, about the middle of the E. side, leading to Sca-Coal-lane, Snow-

hill.

Bear-Alley (Back Ditto),—is the first on the R.in Bear-alley, and a few doors from 27, Fleet-market.

Bear-Court, Bear-Lane, Christ-

Church, Surrey,—is about the middle of the E. side of it, op. Union-place.

Bear-Court, Knightsbridge, -- See

Nag's-Head-court.

Bear-Gardens, Bankside, Southwark,—is about \(\frac{2}{3}\) of a mile W. from London-bridge, leading into Maid-lane, the first E. from Thames-street.

Bear-Gardens-Stairs, Bankside,—at
Bear-Gardens. See the last article.

Rear Inn. Paringhall Sweet.

Bear-Inn, Basinghall-Street,—at 31, op. the church, about twenty doors on the L. from London-wall.

Bear-Lane, Christ-Church, Surrey,—
the second E. parallel to part of
Blackfriars-road, extending from
George-street to near Churchstreet, also the continuation of
Green-walk, from Holland-street,
by the bridge.

Bear-Quay (New), Lower-Thames-Street,—opposite 76, about ½ of a mile, E. from London-bridge.

Bear-Quay (Old), Lower Thames-Street,—is the next on the E. side to New ditto.

Bearand Ragged-Staff-Court, Whitecross-Street, St., Luke's,—at 176, about 4 of a mile N. on the L. from Chiswell-street.

Bear and Ragged-Staff-Mews, Curzon-Street, May-Fair,—is the first E. parallel to a part of it, viz. from numbers 22 to 35, on the W. side the Chapel.

Bear-Street, Leicester-Square,—at 18, the N. E. corner, leading into

Castle-street.

Bear-Yard, Lincoln's-Inn-Field', at the S. W. corner leading to 35, Vere-street, and to Clare-market.

Bear-Yard, High-Street. Lambeth,the 5th on the R. from the church, leading into Fore-street.

Bear-Yard, Long-Walk, Bermondsey,—is about three doors on the L. in it from Bermondsey-sq. towards Rotherhithe.

Bearbinder-

Bearbinder-Lane, Mansion-House,
is on the E. side of it, leading to
4, St. Swithin's-lane.

Beckford-Row, Walworth, is part
of the S. W. side of the High-st.
or road, near 5 of a mile on

Beardham's - Rooms, Hoxton - Town,—about ½ of a mile on the R. north from Old-street-road.

Beast-Lane, Stepney. See Bull-lane. Beauchamp-Street, Brooks-Market,—forms the S. side of it, and is the second N. parallel to part of Holborn, extending from 90, Leatherlane, to Brooks-st.

Beaufort-Buildings, Strand,—at 95; nearly opposite Southampton-st.

Covent-garden.

Beaufort - Wharf, Strand,—at the bottom of Cecil-street, between Salisbury and Brownings-wharfs.

Beaumonts-Buildings, Blue-Anchor-Yard, Rosemary-Lane,—the third on the L. from 48, Rosemary-lane.

Beaumonts - Buildings, Cannon Street New Road,—is part of the
E.side of it, commencing at Lower
Chapman-street, and extending
towards the Commercial-road.

Beaumont-Mews, Weymouth-Street, Mary-le-bone,—at 22, W. end of it. op. Little Mary-le-bone-street, a few yards from High-street.

Beaumont-Row, Tottenham Court-Road,—is the E. parallel to a part of it, extending from Tottenham-place to the New-road near

the turnpike.

Beaumont-Street, Mary-Le-Bone,—commences at 16, Weymouth-st. and leads to High-street, near the New-road, the easiest way to it, from Oxford-street, is by continuing N. from Vere-street, 151, Oxford-street.

Beavton's-Repository, Silver-Street, Golden-Square, at 24, opposite

John-street.

Beckford = Row, Charles - Street, Bethnal-Green-Road,—is the first on the R. from the road, nearly op. Wilmot-square, and about 4 of a mile from 65, Shoreditch. of the S. W. side of the High-st. or road, near \frac{1}{8} of a mile on the L. from the Elephant and Castle, extending from East-lane, towards King's-row.

Beckford-row, Kennington-Common,—is on the W. side nearly opposite the Greyhound on the

Clapham-road.

Beck's-Rents, Rosemary-Lane,—at 19, the third on the R. from the Minories and Tower-hill.

Bedford-Arms, Bedford-Square, is in Charlotte-street, by the S. E. corner of the square, here is kept an alphabetic list of the names of all the Inhabitants in the square.

Bedford - Bury, St. Martin's - Lane, Charing-Cross,—is the first E. parallel to a part of it, extending from 53, Chandos-street, to 10, New-street, Covent-garden.

Bedford-Court, Bedford-Street, Covent-Garden,—at 16, opposite Henrietta-street, and leading to

63, Chandos-st.

Bedford-Court, Angel-Court, Strand, the first on the R. from 335, Strand, nearly op. Somerset-house. Bedford-Court, New North-Street,

Red-Lion-Square,—at 28, nine doors on the L. from 56, Theobalds-road.

road

Bedford-Court, Russell-Street, Rotherhithe,—the first on the L. from Greenland-dock, op. Randall and Brent's dock-yard.

Bedford-Head-Yard, Upper King-Street, Bloomfbury,—at 5, the second on the R. from 120, High

Holborn.

Bedford-Passage, Charlotte-Street, Rathbone-Piace,—at 56, facing North-st. at the back of Whitfield's chapel, 'Tottenham-court-road.

Bedford-Place, Bloomfbury-Square,extends from the middle of the N. side, to 51, Russell-sq.

Bedford - Place (Upper), Russell-Square, Taviltock-sq. and is op. the last.

Bedford-Place, Rotherhithe,-is on the E. side of the lower road to Deptford, commencing near the E. end of Paradise-row.

Bedford-Row, -- is the N. continuation of Brownlow-street, from 50, High Holborn, bearing a little to the L. also the first E. parallel to part of Red-Lion-st. extending fromBedford-st.totheKing's-road.

Bedford-Square,—is in the parish of St. Giles, except part of the E. side, which is in Bloomsbury, it is about ! of a mile W. from the N. corner of Bloomsbury-sq. and near the E. end of Oxford-st. communicating with Tottenham-courtroad by Tavistock-street, Bedford-street.

Bedford-Street, Tottenham-Court-Road,-at 30, near Oxford-st. leading into Bedford-sq.

Bedford-Street, Strand, -at 423, leading to King-st. on the W. side

of Covent-Garden.

Bedford - Street, Red-Lion - Street, Holborn,-is the first on the R. from 71, High Holborn, extending to Bedford-row.

Bedford-Street, Leather-Lane, Holborn,-is the N. continuation of it, bearing to the L. and leading

to Vine-street.

Bedford-Street, Lock's-Fields, Walworth,—is the second st. parallel to Richmond-place, East-lane, extending from Camden-street to Nelson's-place by Salisbury-pl.

Bedlem. See Bethlem.

Bee-Hive-Court, Little St. Thomas-Apostle,-at 15, five doors from

68, Queen-st. Cheapside.

Beech-Street, Barbican, --- is the E. continuation of it from 77, Aldersgate-st. and the W. continuation of Chiswell-st. from Finsbury-sq. at the N. end of Redeross-street from Wood-st. Cheapside.

Square, -- extends from 16, to | Beech-Lane, Beech-Street, Barbican, is about the middle of the S. side leading into Whitecross-street, at No. 3.

Beer-Lane, Great Tower-Street,at 37, the first on the L. from Tower-hill, op. Scething-lane, leading to 53, Lower Thames-st. op. the Custom-house.

Belgrave-Buildings, Pimlico,—is at the back of 6, Lower Belgrave-

place. See Ditto.

Belgrave - House, Millbank - Row. Westminster,—the last house on the R. towards Chelsea.

Belgrave - Place, East - Lane, Walworth,-the first N. parallel to Little Richmond-place and near to it, is nearly op. Camden-st. and the chapel, East-lane.

Belgrave-Place (Lower), Pimlico,is part of the W, side of the high street or road, which leads from Buckingham - gate to Chelsea, about  $\frac{1}{3}$  of a mile on the R. from Buckingham-gate.

Belgrave-Place (Upper), Pimlico, ---the S. continuation of the last towards Chelsea. See Ditto.

Belgrave-Terrace, Pimlico,—the S. continuation of the last towards Chelsea, but terminating at the Bridge-row near Ranelagh-walk.

Bell-Alley, Go well-Street,—at 13, leading into Turk's-head-court, Golden-lane, Barbican.

Bell-Alley, Golden-lane, Cripplegate, -- is the fifth on the L. from Barbican, leading into Vine-vard.

Bell-Alley (Great), Coleman-Street,at 56, the fourth on the R. from Lothbury, leading to Little Bell-

Alley.

Bell-Alley (Little), London-Wall, commences at Leathersellers-buildings, op. Bethlem-hospital, extending to Great Bell-alley, and leading to the Bank by Tokenhouseyard, and by Angel-court to Throgmorton-st.

Bell's-

Bell's-Buildings, Salisbury - Square, Fleet-Street, is about twelve doors on the L. from 82, Fleetstreet.

Bell-Court or Yard, Hay-Market,at 70, about six doors from the Opera-house, leading to Market.

lane.

Bell-Court, Gray's-Inn-Lane, --- at 22, the third on the R. from Holborn. leading to Brook'smarket.

Bell-Court, Golden-Lane, -is the first on the R. in Wooden-Worldcourt, from Bell-alley, Golden-lane.

Bell-Court, Grub-Street, Cripplegate, -- is near the N. end of it, the first on the R. from the chapel towards Chiswell-st.

Bell-Court, Foster-Lane, Cheapside,-at 20, op. Maiden-Lane,

Wood-street.

Bell - Court, Great Knight-Rider-Street, Doctors-Commons, -is the first on the L. in Bell-yard, from behind Great Carter-lane.

Bell-Court, Walbrook, --- is about three doors on the R. in it from

the Mansion-house.

Bell-Court, Long-Alley, Moorfields,is about five doors S. on the R. fromCrown-st.towardsMoorfields.

Bell-Court, Wheeler-Street, Spitalfields,—at 43, op. Webb-sq. from 47, Shoreditch, leading Farthing-street.

Bell - Court, St. Catherine's - lane, Tower-Hill,—is the first on the Land a few doors from 50, Upper

East-Smithfield.

Bell-Court, Fenchurch-Street,—at 163, the second on the L. and twelve doors from Gracechurch-st.

Bell-Court, Mincing-Lane,—at 26, seven doors on the R. from 82, Great Tower-street.

Bell-Court, Bermondsey-Street,-at 108, the fourth on the R. from the church, towards Tooley-st.

Bell-Court, Star-Corner, Bermondsey,

is a few yards S. of the churchyard, nearly op. Long-lane, leading to Bermondsey-sq.

Bell-Inn, Hay-Market,-at 70, six doors N. of the Opera-house.

Bell-Inn (Old), Holborn,-at 123, nearly op. Fetter-lane, about \$ of a mile on the R. from Fleet-market.

Bell and Crown, Holborn,-at 138, next E. to Furnival's-Inn, about 5 of a mile on the R. from Fleetmarket.

Bell-Inn, West-Smithfield,-at 70, the N. E. corner, between Longlane and St. John-st.

Bell-Inn, Warwick-Lane,—is about eight doors on the L. from 10, Newgate-street, N. W. corner of Newgate-market.

Bell-Inn, Friday-Street, --- at 13, a few doors on the R. from 36,

Cheapside.

Bell-Inn, Bell-Yard, Gracechurch-Street,—a few doors on the R. in it, from 12, Gracechurch-st.

Bell-Inn, 'Kent-Street, Borough,-is near the E. end of it, about 1/2 a mile on the R.from St.George's-church. Bell-Inn, Wood-Street, Cheapside,-at 86, about \( \frac{1}{5}\) of a mile on the L.

from 122. Cheapside, three doors S. from Silver-st.

Bell-Lane, Spitalfields,—the first E. parallel to Petticoat-lane, extending from Wentworth-st. to Raven-

Bell's-Messenger News-Paper-Office, Southampton - Street, Covent-Garden, at 39, the first house on the L. from 388, Strand.

Bell-Place, Limehouse. See Five. Bell - Place, Prince's - Row, Mile-End New-Town,—is the first on the L. from Baker's-row, entering at 94, Whitechapel-road.

Bell's-Rents, Snow's-Fields, Borough, the first on the L. in Tattle-court, from 247, Bermondsey-st.

Bell-Savage, Ludgate-Hill,-at37, the first on the L. from Fleet-market. Bell-Square, St. Martin's-le-Grand, at 51, the fourth on the R. from Newgate-st. leading to 20, Fosterlane, Cheapside.

Bell-Square, Brokers-Row, Moorfields,—at 6, on the E. side of

Moorfields.

Bell-Street, Paddington,—is between Lisson-place and Chapel-st. extending from Lisson-green to the Edgware-road.

Bell-Wharf-Passage, Upper-Thames-Street,—isop. 177, near Dowgate-

hill.

Bell-Wharf, Upper-Thames-Street, op. 177, between Joiners-hallbuildings and Queen-st. ½ of a mile W. from London-bridge.

Bell-Wharf, Rotherhithe, or Bermondsey-Wall,—a few doors below East-lane-stairs, about a mile E. from London-bridge.

Bell-Wharf-Stairs, Rateliffe,—by Bell-wharf, the E.end of Shadwell-High-street, and W.end of Cockbill.

Bell-Yard, Fleet-Street,—at 201, by Temple-bar, leading to Careystreet.

Bell-Yard, Hay-market. See Bell-Court.

Bell-Yard, Drury-Lane,—at 178, op. Short's-gardens near Holborn.

Bell-Yard, Mount-Street, Grosvenor-square,—at 58, W. end, about half a dozen doors from Park-st. leading into Reeves-mews.

Bell - Yard, Great Carter - Lane, Doctors - Commons,—at 10, leading to 15, Great Knight-rider-

street.

Bell-Yard, Gracechurch-street,—at 12, the third on the R. from Cornhill, leading to Castle-court, and 24, Birchin-lane.

Bell-Yard, Fish-Street-Hill,—at 13, op. the Monument, near London-

bridge.

Belmont-Place, Vauxhall,—is a row on the R, hand side of the road,

about  $\frac{1}{6}$  of a mile S. from the Turnpike, nearly op. the 3 mile stone from Cornhill.

Belmont - Row, Belmont - Place, Vauxhall,—the first on the right, S. from the Turnpike, leading towards Nine-elms and Batterseafields.

Belton-Street (New),—is the N. continuation of Old ditto, leading through Bow-yard to 37, Broad-st.

St. Giles's.

Belron-Street (Old), Long-Acre,—is the N. continuation of Hanover-st. from 96, Long-Acre, extending from Castle-street, to New Belton street.

Belvedere - Brewery, Vine - Street, Lambeth,—is facing the end of it

from Narrow-wall.

Belvedere - Buildings, Belvedere -Place, St. George's-Fields, - at 45, nearly op. the King's - bench, leading to King-street.

Belvedere-House, Pentonville,—at the corner of Penton-st. op. the

New-river-reservoir.

Belvedere-House, Borough-Road, the first house in Belvedere-place, from the Borough-road.

Belvedere-Place, St. George's-Fields, on the W. side of the King's-bench, extending from the Borough-road to Great Suffolk-st. is about \( \frac{1}{8} \) of a mile in length.

Belvedere-Row, Belvedere-Place, St. George's-Fields,—is at the N. end by Great-Suffolk-st. is continued by Higlers-lane, or street, to Black-

friars-road.

Belvedere-Row, Pedlars-Acre, or Narrow-Wall, Lambeth,—ispart of the E. or land-side of it near '3 of a mile on the right from Westminster-bridge, by Collegestreet, and Coad's artificial-stonemanufactory.

Bembers. Rents, Golden-Lane, St.
Luke's,—the second on the R.
a few doors from Old-st. is con-

tinued by French-alley to 21, Goswell-street.

Benchers-Folly, King's-Bench-Walk, St. George's-Fields,—is a part of the E. side of it, a few doors on the R. from Higlers-lane.

Bencroft's-Alms-Houses, Mile-End-Road,—is about 1 \(\frac{3}{4}\) mile on the

L. from Aldgate-pump.

Bencroft's-Place, Mile-End-Road, is op. the Alms-houses, ditto, leading towards Stepney. See the last described.

Penjamin-Street, Clerkenwell,—the first on the R. in Turnmill-street, from Cow-cross, West-Smithfield, is continued by George-court, to St. John's-lane.

Bennet's-Alms-Houses, St. Peter's-Hill, Upper Thames-st.—is a few doors on the the L. from 216, Thames-

street.

St. Bennet's, Gracechurch,—the corner of Fenchurch-st. and Grace-church-st. nearly op. Lombard-street.

St. Bennet's-Church, Upper Thames-Street,—by 217, the corner of St.

Benner's-hill.

St. Benedict, or St. Bennet-Fink-Church, Threadneedle-Street,—about two or three doors E. from the north side of the Royal-

Exchange.

Bennet's-Buildings, Lower Kennington-Lane,—the second on the R. and about \( \frac{1}{3} \) of a mile from Newington on the W. side of Ebenezer-place.

Bennet's-Court, Drury-Lane,—at 111. See Granby-buildings.

Bennet's-Court, George-Street, Bethnal-Green,—is two doors S. from Spicer-st. Brick-lane.

Bennet's-Court, White-Street, Borough,—at 41, the first on the R. from St. George's-Church, towards Long-lane.

St. Bennet's-Hill, Upper Thames-Street,—at 217, the second on the L. from Earl-st. leading into Godliman-st. and 15, St. Paul's-church-yard.

Bennet's - Place, Bethnal - Green-Road, - the first E. parallel to-Pollard's-row, N. end of Pollard-st. about \( \frac{5}{5} \) of a mile on the L. from

65, Shoreditch.

Bennet's-Row, St. George's-Fields,—
is on the E. side of Blackfriarsroad, the second on the L. from
Surrey-chapel, towards the Obelisk,
leading into Gravel-lane, about
<sup>1</sup>/<sub>8</sub> of a mile in length.

Bennet-Street, St. James's-Street, at 54, the first on the R. from 163, Piccadilly, leading into Arlington-

street.

Bennet - Street, Charlotte - Street, Rathbone-Place,—at 87, the first on the L. from Windmill-street; Tottenham-court - road, leading into Upper Rathbone-place.

Bennet-Street, Christ-Church,—the first W. parallel to part of Blackfriars-road, extending from Upperground, by the Bridge, to Christ-

church-yard.

Bennet's-Yard, Tufton-Street; Westminster,—at 41, leading to 13,. Marsham-street, near St. John's church.

Benson's-Wharf, Shad-Thames, is nearly op. King-st. Horsleydown, about  $\frac{2}{3}$  of a mile E. from-London-bridge.

Bentley's-Buildings, Great Guildford-Street, Borough,—is at the

N. end by Maid-lane.

Bentinek-Chapel, Lisson-Street, Lisson-Green,—at the corner of Chapel-st. op. Welsh's Floor-clothemanufactory.

Bentinck-Mows, Marybone-Lane, at 27, about 4 of a mile on the right from 157, Oxford-st.

Bentinck - Street, Welbeck - Street, Marybone,—at 55, Welbeck-stleading to 28, Marybone-lane, near ‡ of a mile from 157, Oxford-

street

street, and is continued by Hindestreet to Manchester-square.

Bentinck - Street, Berwick - Street, Oxford-Street,—at 82, about the middle of the W. side, 6 doors N. from Broad-street.

Benton-Place, New-Street, Dock-Head,—a few doors on the L. from Russell-st. towards Fair-st.

and Tooley-street.

Berkeley - Court, Berkeley - Street, Clerkenwell,—is the second on the L. from 18, St. John's-lane and about four doors on the R. from 49, Red-lion-st. in the op. direction.

Berkeley-Mews, Berkeley-Street, Portman-Square, —five doors W. from Portman-square, leading to 5, Up-

per Seymour-street.

Berkeley-Square,—at the W. end of Bruton-st. from 146, New Bondst. the S. end of Davis-st. from 292, Oxford-st. and the N. end of Berkeley-st. from 76, Piccadilly.

Berkeley-Street, Piccadilly,—at 76, about the middle of the N. side, opthe Green-park, leading to Berkeley-square, about 6 of a mile in length.

Berkeley-Street, Portman-Square, at 7, the N. E. corner, leading to

15, Manchester-square.

Berkeley-Street (Upper), Portman-Square,—at the N. W. corner, leading to 29, Edgware - road, and is the third on the R. in it from Tyburn-turnpike.

Berkeley-Street, St. John's-Lane, West-Smithfield,—at18, extending

to 49, Red-lion-street.

Berkeley-Streat, Lambeth-Walk,—is the first N. parallel to Eleazerplace, opposite Chapman's - gardens.

Bermondsey-Buildings, Bermondsey New-Road,—is the second on the R. from the Bricklayers-Arms, Kent-Road, towards Bermondseychurch.

.Bermondsey-Church-Yard, on the

S. side the church, about  $\frac{2}{3}$  of a mile from London-bridge, down Tooley-st. and Bermondsey-st. and about  $\frac{1}{2}$  a mile from St. George's church, Borough, down Longlane.

Bermondsey-Grove, Long-Lane, is nearly op. the Coach and Horses, about \( \frac{1}{6} \) of a mile on the R. from

St. George's-church.

Bermondsey New-Road,—the S. continuation of Bermondsey-st. commencing at the Grange-road near the church, and leading to the Kent-road by the Bricklayers-Arms, about 4 of a mile in length.

Bermondsey-Square, Bermondseychurch-yard,—is on the S. side of it, about  $\frac{2}{3}$  of a mile from St. George's-church down Long-lane.

Bermondsey-Street, Borough,—commences at Tooley-st. op. 63, where the numbers begin and end, viz. 1 & 284, extending by the church to Long-lane, where there is number 149, about ½ a mile in length.

Bermondsey-Wall. See Rotherhithe-

Wall.

Bermondsey-Workhouse, Russellstreet, Bermondsey, —is a few doors on the R. from 90, Bermondseystreet.

Bernard-Street, Foundling-Hospital,—the first N. parallel to part of Guilford-st. extending from Brunswick-square, to Russellsquare.

Berners - Mews, Berners - Street, Oxford-Street,—is the E. parallel to it, extending from 6, Castle-street, to the back of 49, Newman-st.

Berners-Street, Oxford-Street,—at 54, about \( \frac{1}{4} \) of a mile on the R. from St: Giles's, where the numbers begin and end, viz. 1 & 73, extends to Charles-st. op. the Middlesex-Hospital, and is about \( \frac{1}{4} \) of a mile in length.

Berner-

Berner-Street, Commercial-Road, St. George's in the East,—the first on the right. E. of the one milestone from the Royal-Exchange, op. Plumbers-row.

Berry-Court, Love-Lane, Wood-Street, Cheapside, at 6, the back

of 66, Aldermanbury.

Berry-Street, Clerkenwell,-the second W. parallel to part of Goswell-st. extending from Allenst. to Little Sutton-st.

Berwick-Street, Oxford Street,-at 373, a little above  $\frac{1}{4}$  of a mile on the L. from St. Giles's, extending toPeter-st. numbers 1&112arehere, it is about \( \frac{1}{5} \) of a mile in length.

Berwick-Place, Grange-Road, Bermondsey,—the W. continuation of Fort-place, extending from the Philanthropic-Reform towards the Horns.

Bethlem-Hospital, Moorfields, -on the S. side by London-wall.

Bethlem(Old), Bishopsgate-without,at 198, near the church, leading to Broad-st. and Moorfields.

Bethlem-Yard, Old-Bethlem, -at the further end of Bakers-Buildings

from 19, Old Bethlem.

Bethnal-Green, -a large green situate about a mile E. from the Turnpike by 65, Shoreditch, and about 1/2 a mile N. from Mile-End-Turnpike by Dog-row.

Bethnal-Green-Road,—is the E. continuation of Church-st. from 65. Shoreditch, commencing at the Turnpike and extending to the Green, about \( \frac{1}{2} \) mile in length.

Bethnal-Green-Workhouse,—the E. end of Hare-st. by the fields, about do of a mile on the R. in it from

110, Brick-lane.

Betts-Place, Betts-Street, Rateliffehighway,—is four doors on the L. from 164, Ratcliffe-highway towards the New-road or Back-lane. Betts-Street, Ratcliffe-highway,-at

164, on the E. side of Princes-sq.

extending to 35. New-road, or Back-lane, about I of a mile in length.

Bevis-Marks, St. Mary-Axe, Leadenhall-Street,-at 30, leading to Duke-st. is the first E. parallel to part of Houndsditch, and the E. continuation of Camomilestreet, from opposite Bishopsgatechurch.

Bevois-Court, Basinghall-Street,—at 28, op. the church, and is that number of doors on the R. from

29, Cateaton-st.

Trinity - Street, Bickley - Row, Rotherhithe, -E. end of it, leading from Russell-st. towards the Surrey

canal.

Bicknels-Rents, Kent - Street, Borough,-at 76, about the middle of the N. side, and near 1 of a mile on the L. from St. George'schurch.

Billingsgate - Wharf and Market, Lower-Thames-Street, --- at 19, about to of a mile below London-

Bridge.

Billiter-Lane, Fenchurch-Street,at 114, op. Mark-lane, leading to

42. Leadenhall-st.

Billiter-Square, Fenchurch-Street,at 12, Billiter-lane, it leads to 118, Fenchurch-st. by Fishmonger's passage, and to 9, Lime-st. op. the India-house.

Bingston's-Wharf, Wapping,-at 316, op. Globe-st. about \( \frac{1}{2} \) a mile below

Tower-hill.

Birchin-Lane, Lombard-Street,—at 61, leading to 36, Cornhill, near the Royal-Exchange.

Bird's-Buildings, Hoxton-Town, about in of a mile on the R. from Old-st. road, by Magna-place.

Bird's-Buildings, Bennet's-Row, St. George's-Fields,—is about 12 houses on the S. side, near the E. end of it, on the R. from Blackfriars-road.

Bird-Cage-Alley, High-Street, Bo-

rough,

rough,-at 172, leading to Red- | Bishep's - Court, Old - Street, St. cross-st, by the Mint.

Bird-Cage-Court, Strand, at 393, by Southampton-street, Covent-

garden.

Bird-Cage-Walk, Bethnal-Green,the continuation of Crab- Free-row, Hackney-road, near Shoreditchchurch, to Hackney-road again by the Nag's-head.

Bird-Cage-Walk, St. James's-Park,is on the S. side of it, extending from Buckingham-gate, to Great George-street, Westminster.

Bird's-Court, Marybone-Lane, -35, about \frac{1}{3} of a mile on the R. from 158, Oxford-street, five doors

from High-street.

Bird's-Court, Philip-Lane, Addle-Street, Wood-Street, Cheapside,is on the W. side, about the middle, 10 doors from 9, London-wall.

Bird-in-Hand-Court, Cheapside,at 76, op. the Old-Jewry.

Bird's-Row, Blue-Anchor-Road, Bermondsey, -- is about 1 of a mile on the R. from Fort-place, Grangeroad, towards Rotherhithe.

Bird-Street, Oxford-Street,-at 167, and 283, on both sides, about 4 of a mile from St. Giles's, leading into Henrietta-street, on the N. and to 31, Brook-st. Grosvenor-square, on the S.

Bird-Street, St. George's in the East, the N. continuation of Church-st. from Wapping-church, extending to Tench-st. by the London-dock.

Bird-Street, Lambeth,—the continuation of South-st. West-square,commencing at the East end of Brook-st. Moor-place, leading by a foot path to the Ship, Walcotplace.

Bishop's-Court, Chancery-Lane, at 78, leading to Star-court, and

Cary-street.

Bishop's - Court, Aylesbury - Street, Clerkenwell, at 12, the first on the L. from 1, St. John's-street.

Luke's, --- is op. 90, near the middle of the S. side, between Bunhill - row, and Whitecress street.

Bishop's-Court, Coleman-Street,—at 6, the second on the R. and a few

yards from London-wall.

Bishop's-Court, Old-Bailey, the second on the R. from Snow-hill, op. Newgate, leading into Seacoal-

lane and Fleet-market.

Bishop's-Court, King's-Head-Court, Long-Alley, Moorfields,-is the first on the R. in it, from Longalley, a few doors S. from Skinner-

Bishopsgate-Church-Yard,—extends from the S. side the church, 202, Bishopsgate-st.op. Houndsditch, to

4, New-Bread-street.

Bishopsgate-Street-Within,—the N. continuation of Gracechurch-st. commencing at Cornhill, where the numbers begin and end, viz. 1 and 121, extending to Wormwood-st. near the church, about tof a mile in length.

Pishopsgate-Street-Without,—theN. continuation of the last, where the numbers begin and end, viz. 1 and 202, extending to Norton-falgate, total length about \frac{1}{2} a mile.

Bishopsgate-Poorhouse, Rose-Alley,a few yards on the L. from 34, Bishopsgate-without near

street.

Bishopsgate-Workhouse, Dunning's-Alley, Bishopsgate-Without, -is a few yards on the L. in it, from 151, near Sun-street.

Bishop's-Head-Court, Gray's-Inn-Lane,—is about half a dozen doors

on the L. from Helborn.

Bishop's-Walk, Lambeth, -is a foot path by the side of the Thames, extending from Lambeth-church to near Westminster-bridge, about 🏅 a mile in length.

Bishop's - Yard, Charles - Street,

Grosvenor-

Grosvenor-square,—at 7, a few yards on the L. from the S. E. corner of the square] towards Mount-street.

Bitt-Alley, Turnmill-Street, Clerkenwell,—is the first on the L. from Clerkenwell-green towards

Smithfield.

Blacks-Court, Phænix-Street, Spitalfields,—the first on the R. and about 6 doors from 39, Wheelerst. leading into Quaker-st.

Black-Bear-Court, Piccadilly,—at 13, the E. end, leading to 21,

Titchborn-street.

Black-Bird-Alley, St. John-Street, Bethnal-Green, the second on the R. from 105, Brick-lane, leading to Spicer-st. Spitalfields.

Black-Boy and Camel, Leadenhall-Street,—at 8, a few doors on the R. from Gracechurch-st. The coachoffice for Essex is kept here.

Black-Boy-Lane, Poplar,—is about ½ a mile on the L. from the Commercial-road, op. the Harrow, leading to England-row and Meeting-house-place.

Black-Bull-Alley, Petticoat-Lane, is about \( \frac{1}{8} \) of a mile on the R. from 41, Aldgate-High-street, or from Whitechapel, about 10 doors S. from Wentworth-st. leading into Goul-

ston-street.

Black-Bull (Old) Inn, Holborn,—at 121, op. Fetter-lane, about  $\frac{x}{y}$  of a mile on the right from Fleetmarket.

Black-Coat-Alms-Houses, Westmin-

ster. See Farmer's.

Black - Crow - Alley, Whitecross-Street, St. Luke's,—at 128, the corner of Banner-street.

Birck-Dog-Alley, College-Street, Westminster,—the third on the L. from 18, Abingdon-st, the corner of Bowling-street.

Black-Dog-Alley, Shoreditch,—at 234, a few doors N. from Worship-

street, or Hog-lane.

Black-Eagle-Street, Spitalfields,—16 op. 65, Brick-lane, by Hanbury's-Brewery, leading to Grey-Eaglestreet.

Blackfriars, - is situate between Lud-

gate-hill and the Bridge.

Blackfriars-AlmsHouses, Blackfriars, -a few doors on the L. in Churchentry, from Shoemaker-row.

Blackfriars-Road, ——commences at the S. end of Blackfriars-bridge and extends to the Obelisk, it is about \( \frac{2}{3} \) of a mile in length.

Elack-Horse-Alley, Ficet-Street,—at 108, four doors on the R. from Fleet-market, leading to 90, in

the said-market.

Black-Horse-Court, Hay-market.

See Black-Horse-Yard.

Black - Horse - Square, Deptford Lower-Road,—the first on the L. beyond the 3 mile stone from London-bridge.

Black-Horse-Yard, Hay-market,—at 49, the second on the R. from

Piccadilly.

Black-Horse-Yard, Broad-way, or Chapel-Street, Westminster,—is two doors on the I. from the W. end of Tothill-street.

Black - Horse - Yard, Tottenham -Court-Road,—at 19, on the L. near Oxford-st. leading into Gressest. and Rathbone-place.

Black-Horse-Yard, Rathbone-Place,is six doors on the R. from 24, Oxford-st. near St. Giles's.

Black-Horse-Yard, Newton-Street, St. Giles's,—the first on the L. from 206, Holborn.

Black-Horse-Yard, Goswell-Street, at 105, a few doors N. from Longlane.

Black-Horse-Yard, Aldgate-High-Street,—at 35, about & of a mile on the L. from the pump, a few doors W. and leading into Petticoat-lane.

Black - Horse - Yard, George - Yard, Whitechapel, - the first on the L.

from

church.

Black-Horse-Yard, Kent-Street, Borough, -- at 174, about 4 of a mile on the right from St. George'schurch:

Black-Horse-Yard, Union-Buildings, Leather-Lane, Holltorn,—a few yards from opposite 36, Leather-

lane.

Blacklands, King's-Road, Chelsea,is op. Whitelands at the back of Colvell's Nursery, the second coach turning on the R. from Sloane-sq. towards Fulham.

Blacklands - Lane.—is the continuation of the last to Brompton by

the Marlborough-tavern.

Black-Lion-Court, Tooley-Street,at 81, about  $\frac{1}{4}$  of a mile on the L. from London-bridge, leading into Green-bank.

Black-Lion-Inn, Water-lane, --- the second gateway on the R. from

68, Fleet-street.

Black - Lion - Yard, Whitechapel -Road,-at 39, a few doors on the L. below the church, leading into Old Montague-street.

Blackman's - Mews, Upper Brook-Street, Grosvenor-square,—at 51, leading to 5, Upper Grosvenor-st.

Blackman-Street, Borough,-is the S. continuation of the Borough, High-street, extending from St. George's-church to Stones-end, by the King's-bench, about 4 of a mile in length,

Blackmore-Street, Clare-Market,the W. continuation of Clare-st. from the market, extending from Stanhope-street to 100, Drury-

lane.

Black-Prince-Row, Walworth, --- is a part of the High-st. or road, a few houses on the L. South from the Elephant and Castle.

Black-Raven-Alley, Upper-Thames-Street, -at 104, leading to Oldswan-stairs, by London-bridge.

from 88, Whitechapel, near the Black-Raven-Court, Seething Lane, Tower-Street, -at 30, the first on the right from 56, Towerstreet.

Black - Raven - Court, Leadenhui!-Street,-at 68, about three doors. on the L. from Aldgate.

Black-Swan-Alley, Market-Street, St James's,—at 12, four doors on the R. from 117, Jermyn-st.

Black-Swan-Alley, London-Wall,about a dozen doors E. troin Coleman-st. op. Bethlem-ho-pital.

Black-Swan-Court, Golden-Lane, St. Luke's, --- is about the mid...: of the E. side, op. Ball-yard and the Crown-brewery.

Black - Swan - Court, St. Paul's -Church-Yard, -at 21, on the S. side, leading to 7, Little Carter-

Black-Swan-Court, Great Tower... Street,—at 61, six doors on the L. East of Mark-lane.

Black-Swan-Court, High-Street, Borough,—at 33, a few yards on the

L. from London-bridge.

Black - Swan - Yard, Bermondsey -Street,—at 73, about the middle of the E. side about twenty doors on the Left below Crucifix lane.

Black-Swan-Yard, Cross-Street, Newington,—is the first on the R. from the church towards Wal-

worth.

Blackwall, -at the E. end of Poplar,. about 3 2 of a mile from the Royal-Exchange, by the Commercial-road.

Blackwall-Bason, on the E. end of the West-India-Docks, connecting them with the River Thames.

Blackwall-Causeway, -- commences. at the E. end of Poplar by Navalrow, extending to the Thames.

Blackwell-Hall, -at 6, Basinghallstreet, leading to Guildhall and King-st. Cheapside.

Blakes-Alms-Houses, Vauxhall,-

on.

on the S. side the turnpike, a few yards on the R. from it, on the Wandsworth-road.

Elakes - Court, Catherine - Street, Strand,—at 6, half a dozen doors on the L. from 343, Strand.

Blakes-Court, Old Gravel-Lane, at 150, near the middle of the W.

side.

Bland's-Buildings, Bell-Alley, Goswell-Street,—the first on the L. from 12, Goswell-st, leading to

French-alley.

Bland's-Court, Great Wild-Street,
Lincoln's-Inn-Fields,—the second
on the R. and about fourteen doors
from Great Queen-st. op. Wildcourt

Elandford-Mews, Blandford-Street, Marybone,—at 7, four doors E. from Baker-st. leading to Dorset-

street.

Blandford-Street, Marybone,—at 47, Manchester-street, leading to 15, Baker-st. Portman-square.

Eleeding-Heart-Yard, Charles-Street, Hatton-Garden,—at 20, also the N. end of Union-court, from 95, Holborn-hill.

Blenheim - Mews, Blenheim - Street, Oxford-Street,—the first on either the R. or the L. from 351, Oxfordstreet.

Blenheim-Street, Oxford-Street, at 351, about  $\frac{3}{8}$  of a mile on the L. from St. Giles's, leading into Great Marlborough-st.

Blenheim-Street, New-Bond-Street, at 87, seven doors from 307, Oxford-st. leading into Woodstock-st.

Blewet's-Buildings, Fetter-Lane,—at 55, about fifteen doors on the L. from 34, Holborn-hill.

Bloomsbury and St. Giles's-Charity-School,—at 14, Queen-street, the

corner of Hart-street.

Bloomsbury-Court, or Square, Church-Lane, Newington,—the second on the L. in it, from op. the church, towards Hampton-street. Bloomsbury-Court, High-Holborn, at 135, about \( \frac{1}{8} \) of a mile from Broad-st. St. Giles's, leading into Bloomsbury-market.

Bloomsbury Dispensary, Great-Russel-Street,—at 62, nearly op. the

British-Museum.

Bloomsbury-Market, Lyon-Street, Holborn,—at the N. end of it, five doors from 143, High-Holborn.

Square,—at the N. E. corner, extending to Upper King-st. Hol-

born, op. 23.

Bloomsbury-Square,—the N. end of Southampton-st. from 126, High-Holborn, and the E. end of Great-Russell-st. from Tottenham-courtroad and Oxford-st.

Blossoms-Inn, Lawrence-Lane,—at 25, a few doors on the L. from 96,

Cheapside.

Blossom-Street, Spitalfields,—the first on the L. in White-Lion-Street, from 13, Norton-falgate.

Blue-Anchor - Alley, Brook - Street, Ratcliffe,—at 106, nearly opposite

Stepney-causeway.

Blue-Anchor-Alley, Maid-Lane, Borough,—the fifth on the L. from Park-st. by the Borough-market, nearly op. Horse-shoe-alley, Bankside.

Blue-Anchor-Alley, Bunhill-Row, St. Luke's,—at 109, about † of a mile on the L. from 63, Chiswellst. leading to 99, White-crossstreet.

Blue-Anchor-Court, Maid-Lane, Borough,—is the first W. from Blue-Anchor-Alley, by Castle-lane.

Blue-Anchor-Court, Great Peterst. Westminster,—at the W. end, the second on the R. from Struttonground, near the Horse-ferryroad.

Blue-Anchor-Court, Blue-Anchor-Alley, Bunhill-Row,——is about the middle of the N. side of it.

Blue-

Blue-Anchor-Lane, Bermondsey, leads from the Blue-Anchor, to the Gregorian-arms, on the East side of the Spa and near Jamaicarow, Mill-pond-bridge, Rotherhithe, about \(\frac{1}{3}\) of a mile in length.

Blue-Anchor-Lane, Bethnal-Green, commences near the N. E. corner of the Green, leading to Hackney-

road.

Blue-Anchor-Road, Bermondsey,—
the E. continuation of the Grangeroad, commencing at the turnpike
by Fort-place, and leading by the
Blue-Anchor and Jamaica-level
to Mill-pond-bridge, Rotherhithe,
in distance about 1 ½ of a mile.

Blue-Anchor-Yard, Gardiner's-lane, Westminster,—the middle of the E. side, about a dozen doors from the middle of York-street.

Blue-Anchor-Yard, Coleman-street,at No. 1, by London-wall.

Blue - Anchor - Yard, Rosemary -Lane,—at 48, on the S. side, about † of a mile on the R. from Towerhill, leading towards Upper East-Smithfield.

Blue-Ball-Court, Mint-Street, Borough,—at the W. end, nearly op. King-street in the Mint, leading to

New Lant-street.

Blue-Ball-Court, 'Tottenham-Court-Road,—at 62, by Goodge-street, about \( \frac{1}{4} \) of a mile on the L. from St. Giles's.

Blue-Ball-Yard, St. James's-Street, at 62, the third on the R. from

163, Piccadilly.

Blue-Boar-Brewery, Church-Street, Lambeth, on the S. side, between Norfolk-row and Pratt-st.

Blue-Coat-School, Newgate-Street.

See Christ's-hospital.

Blue-Boar-Inn, Aldgate,—at 30, a few doors on the L. below the pump towardsWhitechapel-church.

Blue-Boar-Yard, High Holborn, at 75, the first W. from Red-Lionstreet, leading into Eagle-st.

Blue-Boar-Yard, Friday-Street,—at 55, ten doors on the L. from 36, Cheapside.

Blue-Coat-School, Westminster, the E. end of James-st. and W. end

of Little Chapel-street.

Blue-Coat-Buildings, Butcher-Hall-Lane,—is the continuation of it, entering at 82, Newgate-st. and extending from the corner of Bulland Mouth-st. under the arch to Little Britain.

Blue-Court, Great Saffron-Hill,—a few doors on the L. in Red-lioncourt, from 11, Great Saffron-hill, leading to Caroline-court.

Blue-Cross-Street, Whitcomb-Street,is op. James-st. Haymarket, the second on the R. from Charingcross, leading to Orange-street, and Hemming's-row.

Blue-Hart-Court, Little Bell-Alley, the second on the R. from Leathersellers-buildings, London-wall.

Blue - Gate - Fields, Rateliffe - Highway,—at 95, the first on the L. East of St. George's-church, leading into Back-lane.

Blue-Houses, Lambeth-Marsh,—the second on the L. from Surrey-chapel towards Westminster-bridge.

Blue-Houses, Lambeth-Marsh,——a few houses op. the last, being the second on the R. from Surrey-chapel towards Westminster-bridge, between the Horn-brewery and the patent-shot-manufactory.

Blue-Lion-Court, Aldersgate-Street,at 22, six doors on the R. North

from Falcon-square.

Blue-Posts Coach-Office, Tottenham-Court-Road, No. 6, the corner of Hanway-yard, about twelve doors on the L. from Oxford-st.

Blue-Posts Coach-Office, Holborn-Bars,—at 6, six doors E. from Middle-row, on the R. or about <sup>1</sup>/<sub>4</sub> of a mile on the L. from Fleetmarket, in the op. direction.

Blunderbuss - Court, Kingsland - Road,

from Shoreditch-church, at the back of the Spread-Eagle.

Board of Agriculture. See Agriculture.

Boarded-Entry, New Gravel-Lane, St. George's in the East,-at 16, the first on the L. from Wapping, leading into Ship-st. and Prussian-

Boar's-Head-Court, Fleet-Street, -at 66, about the middle of the S. side, between the Bolt and Tun-Inn

and Water-lane.

Boar's-Head-Court, West-Smithfield. at 76, on the N. side, by St. John'sstreet.

Boar's-Head-Court, Petticoat-lane, the first on the R. and a few doors from 41, Aldgate Highstrect.

Boar's-Head-Court, Gracechurch-Street,—at 80, by Leadenhallmarket.

Boar's-Head-Court, High-Street, Borough,-at 25, being that number of houses on the L. from Londonbridge.

Boar's-Head-Court, King-Street, Westminster,-two or three doors N. from Great George-st. leading

into Delahay-street.

Boddy's - Bridge, Upper - Ground, Christ's-Church, -is the second on the L. in it, from Blackfriars-road, by the bridge.

Bolingbroke-Row, Camberwell-road. is the first row on the E. side of the road beyond the Red Lion or the turnpike from Walworth.

Bolsover-Street, Oxford-Street, -at 113, op. Swallow-st. about 1 a mile on the R. from St. Giles's.

Bolt-Court, Fleet-Street .- at 151, about 4 of a mile on the R. from Fleet-market, nearly op. Waterlane, leading into Gough-square.

Bolt and Tun-Inn, Fleet-Street, -at 61, about the middle of the South side.

Road, -is a few doors on the L. | Bolton-Row, Piccadilly, -at the N. end of Bolton-st. from Piccadilly, leading to Curzon-st. on the L. and by Landsdown-passage to Berkeleystreet on the R.

Bolton-Street, Piccadilly, -about the middle of the N. side, op. the Green Park, and near \(\frac{1}{2}\) a mile from

the Havmarket.

Boltwright's-Court, Mount-Street, Bethnal-Green,-is the third on the L. from 45, Church-st. by the

Charity-School.

Bombhouse - Alley, Princes - Street, Lambeth, --- is nearly op. Glasshouse-st. Vauxhall, by the corndistillery, leading to Bombhouse-

Bond-Court, Walbrook,-at 31, the second on the L. from the Man-

sion-house.

Bond-Court, Brunswick-Row, Horseferry-Road, Westminster,-is the second on the R. from Struttonground, towards Buckingham-gate, op. the Gray-coat-school.

Bond-Street (New), Oxford-Street, at 307, near the middle of the S. side, No. 80 is here and Nos. 1 and 164, at Old Bond-street, near Piccadilly, about \(\frac{1}{2}\) a mile in length, including Old Bond-street.

Bond-Street (Old), Piccadilly, -- at 56, op. St. James's-st. near \( \frac{1}{3} \) of a mile on the R. from the Hayis continued by New market, Bond-st. to 307, Oxford-st.

Bond - Street, Borough - Road, St. George's-Fields,-the third on the R. from the Obelisk, nearly op. Dover-street, leading to Earl-st. and St. George's market.

Bone-Yard, Lemon-Street, Goodman's-Fields,--is a few yards behind No. 82, apposite Prescot-

street.

Benner's-Hall, Bethnal-Green,---a detached parcel of houses, situate about fof a mile N. E. from the Green, and about the same distance E. from E. from Cambridge-heath turn- | Bosket-Street, Old Gravel-lanc,-

pike, Hackney-road.

Bonner-Street, Green-Street, Bethnal-Green,—is nearly tof a mile on the L. East from the green.

Booker's - Gardens, Leadenhall -Street,—at 93, leading into Henneage-lane and Duke's place.

Book's-Rents, Garter-Court, Barbican,-at 36, nearly op. Red-

cross st. Cripplegate.

Boot-Alley, Abehurch-Lane, -- at 32, near Lombard-st. leading to 5, Nicholas-lane.

Boot-Street, Hoxton-Market,—is the first N. parallel to part of Oldst.-road, extending from Pitfieldstreet to Crown-street.

Booth-Court, Wells-Street, Oxford-Street,—at 31, the third on the R. from 63, Oxford-st. leading into Wells-mews.

Booth-Court, Twisters-Alley, Bunhill-row, -is the continuation of it, from 102, Bunhill-row.

Bo: th-Court, Booth-Street, Spitalfields, -at 18, the second on the R. in it, from 49, Brick-lane.

Booth-Street, Spitalfields, -- commences at 50, Brick-lane, about of a mile on the R. from Osbornstreet, Whitechapel-church, leading to Well-st. and church-st. Mile-end New-town.

Borough of Southwark, -includes the five parishes of St. Olave, St. John, St. Thomas, St. George, and St. Saviour, all situate on the S. side of the Thames, the principal entrance to which from the City is by London-bridge.

Borough High-Street. See High. Borough-Market, the W. end of York-st. from 275, High-st. about of a mile from London-bridge.

Borough-Road, St. George's Fields, commences at the Stones-end by the King's-bench, and extends to the Obelisk, about 1 of a mile in length,

at 154, near the middle of the W. side, leading to Broad-st.

Bosier-Court, Oxford-Street,-by No. 1, at the commencement of it, on the R. leading to Tottenham-court-

Boss-Alley, Lower Thames-Street,at 97, the corner of St. Mary's Hill and op. Billingsgate.

Boss-Alley, Gainsford-Street, Horsleydown, --- at 7, the first on the L. from 34, Horsleydown-lane, leading to Shad-Thames.

Boss - Court, Boss - Alley, Horsley down,-the first on the L. and a few doors from 7, Gainsford-st.

Boss-Court, Upper Thames-Street,at 214, between Lambeth-hill and St. Peter's-hill.

Boston-Row, Brompton, --- is part of Queen's-buildings on the S. E. side of the High-st. or road, at the end of Queen-st. op. Brompton-row, about 4 of a mile on the L. from Knightsbridge.

Boswell-Court (New), North-Street, Red-Lion-Square,—at 18, the N. end of it, leading to 20, Devonshire-st. Queen's-square.

Boswell-Court (New), Carey-Street, Chancery-lane.——at 18, leading into Old Boswell-court and the Strand.

Boswell-Court (Old), Strand,—is a few doors on the R. from Templebar, op. St. Clement's - church, leading into New Boswell-court, Carey-st. Lincoln's-Inn-fields.

Botanic - Gardens, Chelsea, --- is about \frac{1}{7} of a mile S. W. from the hospital, opposite 31, Paradise-row. St. Botolph and Aldgate-School,—

Victualling - office-square, Little Tower-hill, facing the new Mint.

Botolph-Alley, Botolph-Lane,—at 40, the first on the L. from Eastcheap, leading into Love-lane.

St. Botolph-Church, Bishopsgate,about  $\frac{1}{4}$  of a mile on the L. North from Cornhill and op. Hounds-

St. Botolph-Church, Aldgate,——on the E. side of Houndsditch, a few doors on the L. below Leadenhall-street, and nearly opposite the Minories.

St. Botolph and St. George's Church, Botolph-Lane,—about eight doors on the R. from 16, Little East-

cheap.

St. Botolph - Church, Aldersgate Street,—about \( \frac{1}{k} \) of a mile on the
L. from 66, Newgate-st. along
St. Martin's-le-grand, being the
corner of Little-Britain.

Botolph-Lane, Eastcheap,—the second E. parallel to Fish-street-hill, extending from 16, Eastcheap to

111, Lower Thames-st.

Botolph-Wharf, Lower Thames-Street,—at 9, the third below London-bridge.

Bottle-Alley, Bishopsgate-Without,-

at 183, op. New-st.

Bottle of Hay-Yard, St. John-st. Clerkenwell,—at 215, about \( \frac{1}{3} \) of a mile on the L. from Smithfield.

Botwright's - Buildings, Hackney - Road,—is about \( \frac{1}{3} \) of a mile on the L. from Shoreditch-church, op. the Middlesex-chapel.

Bough-Court, Shoreditch,—behind No. 236, leading into Ploughyard, Cumberland-street, and the

Curtain-road.

Bouverie-Street, Fleet-Street,—at 62, about the middle of the S. side leading towards Whitefriars.

Bow-Church-Yard, Cheapside,—at 54, on the W. side of the church,

leading into Bow-lane.

Bow-Lane, Cheapside,—at 59, on the E. side of the church, leading to Trinity-lane and St. Thomas Apostles, is continued by Garlickhill to 190, Up. Thames-st.

Bow-Lane, Poplar,—near the E. end of it, the first on the L. below the Red-Lion, leading into Cotton-st. and the East-India-Dock-road.

Bow-Street, Covent-Garden,—is the E. parallel to it, extending from 63, the E. end of Long-Acre to Great Russell-st. Drury-lane.

Bow-Street, Bloomsbury,—at 169, the W. end of High Holborn and E. end of Broad-st. St. Giles's, leading to Peter-st. Queen-st. and 49, Great Russell-st. opposite the British-museum.

Bow-Yard, Broad-Street, St. Giles'sat 37, op. Diot-st. leading into Belton-st. Hanover-st. and to 96,

Long-Acre.

Bowling-Alley, Whitecross-Street, Cripplegate,—at 21, the third on the L. from Fore-st. leading into Cradle-court, and 51, Redcross-st. Bowling-Green, Edgware-Road,—

Bowling-Green, Edgware-Road, op. 27, about to a mile on the L. from Tyburn-turnpike.

Bowling-Green, Yorkshire-Stingo, New-Road, - facing Lisson-green,

near Paddington.

Bowling - Green - Buildings, New-Road, Paddington,—on the E. side the Bowling-green, by the turnpike, leading towards York-sr.

Bowling-Green, King-Street, Borough,—at 49, about \$\frac{1}{8}\$ of a mile on the R. from 107, High-st.

Bowling- Green - House, Sommers-Town,—in the fields, op. Judd'splace, towards the Foundlinghospital.

Bowling-Green-Lane, High-Street, Marybone,—at 27, on the E. side, leading to Weymouth-st.

Bowling-Green-Lane, Clerkenwell,—
is the N. parallel to the Green,
extending from the middle of
Coppice-row, op. the Workhouse,
to Rosamond-st. is continued by
Corporation-row to St. John-st.

Bowling-Green-Place, Woodstock-Street, Marybone,—at 7, between Chesterfield-st. and 29, Wey mouth-

street.

Bowling-Green-Row, Hoxton,—the

third on the R. from Old-st. road along Pitfield-st. and op. the Haberdashers Alms-houses.

Bowling-Green-Row, Kennington-Common,—is the first on the L. from the Horns towards the Green, leading towards the Oval.

Bowling - Inn - Alley, Chancery -Lane,—situate between 39, Chancery-lane and 108, Fetter-lane.

Bowling-Street, Westminster,—the third on the L. in College-street, from 18, Abingdon-st. and is op. Dean's-yard, it leads into Tufton-street, and Horseferry-road.

Bowling - Street, Turnmill - Street, Clerkenwell,—the third on the L. from Cow-cross, Smithfield, leading into White-horse-alley.

Bowman's - Buildings, Aldersgate -Street,—at 140, op. Jewin-street, leading into Queen's-square, Bartholomew-close, and Smithfield.

Boydes-Gardens, Pimlico,—is the first on the L. from the S. end of Up. Belgrave-terrace, towards the Five Fields, about  $\frac{2}{3}$  of a mile on the R. from Buckingham-gate.

Boydes-Walk, Pimlico,——is a few yards from the last, towards the Five Fields.

Boyer's-Buildings, James-Street, Cannon-Street-Road, St. George's in the East,—the first from Cannonst. road, nearly op. Beaumont'sbuildings.

Boyle - Street, New Burlington - Street,—at the W. end of it, from 120, Swallow-street, commencing at Saville-row.

Brabant-Court, Philpot-Lane,—at 7, the first on the R. from 12, Fenchurch-street.

Braces - Buildings, Blue - Anchor-Yard, Rosemary-Lane,—is at the S. end, from 48, Rosemary-lane, leading to New Martin-st, and 110, Upper East-Smithfield.

Brackley - Street, Golden - Lane, Cripplegate,—the fourth on the L. from Barbican, leading to Bridgewater-gardens and No. 1, Goswell-street.

Bradshaw's- Court, Curriers - Row, Blackfriars,—the first on the L. from Bristow-street, St. Andrew'shill.

Bradshaw's-Rents, Portpool-Lane, the first on the R. from 63, N. end of Leather-lane, Holborn, at the back of Meux's Brewery.

Braggs-Ways, Rotherhithe,—adjoins Rotherhithe-stairs on the E. side, about 1 ½ of a mile E. from London-bridge.

Branches - Buildings, Tabernacle - Walk, Moorfields,——the first on the Right N. from Leonard-street, nearly op. the Tabernacle.

Branches-Place, Cable-Street, Wellclose-square,—at 72, near the E. end of Rosemary-lane.

Brandon-Row, Newington-Causeway,—the first on the L. from the County-gaol towards the Elephant and Castle, by the turnpike, leading into Poplar-row and the Kent-road.

Brandon-Street, Bermondsey New Road,—at 17, E. side, the fourth on the R. from the Bricklayers-Arms, Kent-road, towards Bermondsey - church, leading into Cross-street.

Braynes-Row, Coppice-Row, Clerkenwell,—is about ½ of a mile on the R. North from the green, towards Pentonville, extending from the turnpike, by the House of Correction, to Rosamond-st.

Braziers-Alms-Houses,—at the end of Two Swan-yard, 186, Bishopsgate-without.

Braziers-Buildings, Fleet-Market, at 30, the fourth on the R. from Ludgate-hill, leading into Seacoallane and Snow-hill.

Braziers-Almshouses, Two Swan-Yard, Bishopsgate, a few yards from 186, Bishopsgate-without.

Braziers-

Braziers-Hall, Coleman-Street,—at 80, the corner of London-Wall near Moorfields.

Bread-Street, Cheapside,—at 46, the third on the R. from St. Paul's-church-yard, extending to Old Fish-street.

Bread-Street-Hill, Upper Thames-Street,—at 201, it is continued by Bread-st. to 46, Cheapside.

Bream's-Buildings, Chancery-Lane, at 27, the middle of the E. side, leading to Rolls-buildings and 117, Fetter-lane.

Bream's-Buildings(Little), Chancery-Lane,—the first on the L. in White's-alley, from the last, extending to Bowling-inn-alley.

Breczers-Hill, Ratcliffe-highway,—at1, opposite Ship-alley, Wellelosc-square, leading to the London-docks.

Brent's-Court, High-Street, Borough,—at 182, on the W. side, nearly op. Layton's-grove, about \( \frac{1}{3} \) of a mile on the R. from London-bridge.

Brett's or Britt's-Alley, Long-Alley, Moorfields,—the fourth on the R. from Worship-st. nearly op. Primrose-street, Bishopsgate.

Brewer-Court, Bedfordbury,—at 34, the middle of the E. side, or. Chemister-allev.

Brewer-Court, Great Wild-Street, Lincoln's-Inn-fields,—is on the W. side of it, nearly opposite Wild-court.

Brewer-Court, Golden-Lane, St. Luke's,—the fourth on the L. from Old-street, opposite Bember'srents.

Brewer-Court, St. Thomas's-Street, Borough,—the first on the R. from 44, High-street.

Brewer - Court, Morgan's - Lane, Tooley-Street,—the first on the L. from 79, Tooley-street, leading into Mill-lane.

Brewer's Green, Westminster,—is the first W. parallel to Struttonground, between the Blue-coatschool and Bridewell.

Brewers-Hall, Addle-Street, Wood-Street, Cheapside,—at 19, the second house on the R. from 58, Aldermanbury.

Brewer's - Quay, Lower - Thanies-Street,—is about \( \frac{1}{2} \) of a mile below London-bridge, or the first W. from Tower-hill in the opposite direction.

Brewer's - Row, Brewer's - Green, Westminster,—the first on the R. from the E. end of James-st.

Brewer-Street, Pimlico,—the fifth on the L. about ¼ of a mile S. from Buckingham - gate, leading by Elliott's, or the Stag brewery, to Castle-lane and York-street, Westminster.

Brewer-Street, Bloomsbury,——the first on the L. in Bow-st. from 169, High Holborn, op. Drury-lane, leading into Duke-st.

Brewer-Street, Golden-Square,—the second on the L. in Great Windmill-st. from the Haymarket and the continuation of Little Pultneyst. from Wardour-st. leading to Glass-house-st. and Vigo-lane.

Brewhouse - Court, Long - Alley, Moorfields, —four or five doors on the R. in it, from 33, the N. side of Sun-street.

Brewhouse-Lane, Upper Thames-Street,—at 83, about ¼ of a mile on the L. from London-bridge, leading to Dowgate-wharf.

Brewhouse-I ane, Wapping,—at 128, Wapping-st. by Pickard's brewery, leading to New Market-street and Old Gravel-lane.

Brewhouse-Street, Shadwell,—the first on the R. in Labour-in-vainst. from the S. E. corner of Shadwell-market, by the Water-works.

Brewhouse - Turning, Vine - Yard, Tooley-Street,—the second on the R. from 110, Tooley.st.

Brewhouse-

Brewhouse-Yard, Cherry-Garden-Street, Bermondsey,—the first on the L. from Cherry-garden-stairs, Rotherhithe-wall, leading West-Line.

Brewhouse-Yard, Field-Lane, Holborn-Bridge,—the corner of Chicklane, behind No. 1, Saffron-hill.

Brewhouse-Yard, Shoe-Lane, Holborn,-at 33, near the middle of the E. side.

Brewhouse - Yard, Angel - Alley, Skinner-Street, Bishopsgate-without,-is behind 38, Skinner-st. entrance by Angel-passage, also the third on the L. in Angelalley, from Long-alley, Moor-

Brewhouse - Yard, Lower - Turning, Shadwell,—at the bottom of Fox's-lane from the church, on the R. by the New-road to the Dock.

Brewhouse-Yard, Cartwright-Street, Rosemary-Lane, - seven doors on the L. from 32, Rosemary-lane.

Brian-Street, Shoreditch, -- behind 47, on the E. side, about \(\frac{3}{4}\) of a mile on the R. North from Cornhill at the entrance to Webbsquare.

Brick-Court, Middle Temple-Lane,the first broad opening on the R. from Flect-street, by Temple-bar, leading into New court and Essex-

Brick-Court, Shire-Lane, Temple-Bar,—the first on the R. and a few doors from Temple-bar.

Brickell's-Buildings, St. George'sfields,—the first S. parallel to the King's bench, extending from the Borough-road to Newington-road or causeway.

Brick-Hill-Lane, Upper Thames-Street,-op. 179, between Joinershall - buildings and the Three Cranes, leading to the Thames.

Brick-Lane, St. Luke's,—at 113, Old-street, the first on the L. from Goswell-street, the numbers begin and end here, viz. 1 and 94, it is about 5 of a mile in length and leads towards Anderson's - buildings, City-road.

Brick - Lane, Bethnal - Green and Spitalfields, --- is the North continuation of Osborn-st. op. Whitechapel-church, commencing at Wentworth-st. where the numbers begin and end, viz. 1 and 213. leading to 146, Church-street, Bethnal-green, and is the fifth on the R. in it, from 65, Shoreditch, and is near 5 of a mile in length.

Bricklayers-Arms, Kent-Road,—at the E. end of Kent-st. about 2 of a mile from St. George's-church, and near the same distance from

the Elephant and Castle.

Bricklayer's - Hall, Leadenhall -Street. See Synagogue for Dutch lews.

Brick-Street, Piccadilly,—the first on the L. in Engine-st. a few yards from Piccadilly, leading to 14, Down-street.

Brick - Street, Borough - Road, St. George's-Fields,-the third on the L. from the King's-bench, towards the Obelisk, leading to St. George's. market and Newington-road or causeway.

St. Bride's-Church, Fleet-Street,behind 98, six doors on the L. from

Fleet-market.

Bride's - Church - Yard, Fleet -Street,—at 98, the first on the L. from Fleet-market.

St. Bride's-Court or Square, Bridge-Street, Blackfriars,—is four doors on the R. from Fleet-st. towards Blackfriars - bridge, it leads into St. Bride's-lane.

St. Bride's-Lane, Fleet-Street,-at 98. the first on the L. from Fleetmarket, leading to 10, Bridgestreet, Blackfriars.

St. Bride's-Passage, Fleet-Street,—at 81, leading to the church-yard and to Salisbury-square.

St.

St. Bride's-Wharf,—on the E. side of Whitefriars-dock, at the bottom of Water-Lane, from 68, Fleetstreet.

St. Bride's-Workhouse, Shoe-Lane,-4, doors on the R. from 128, Fleet-

street.

Bridge-Court, Cannon-Row, Westminster,—is behind part of the N. side of Bridge-st. from numbers 1 to 9, extending from Cannonrow to Westminster-bridge.

Bridge-Dock, Limehouse,—at the E. end of Narrow-st. by the Draw-

bridge.

Bridge-Place, Rawston-Street, Clerkenwell,—the first on the L. and a few doors from Goswell-streetroad.

Bridge-Place, Bermondsey, — is situate between the S. end of George'srow, Dock-head, and the Neckinger-

turnpike.

Bridge-Road, Lambeth,—extends from the E. end of Westminsterbridge to the Marsh-gate, the road between the Asylum and the Obelisk is also called Westminsterbridge-road.

Bridge-Row, Pimlico,—the S. continuation of Belgrave - terrace, extending to Kemp's-row, opposite

Ranelagh-walk.

Bridge - Row, Grove, Guildford -Street, Borough,—-is about the middle of the W. side of it.

Bridge-Square, Westminster. See

Bridge-Court.

Bridge-Street (New), Blackfriars, commences at the point where Ludgate-hill, Fleet-market, and Fleet-street meet, and extends to the bridge.

Bridge-Street (Little),-four doors on the L. in Bridge-Street from Fleetmarket, leading into Cock-court and Ludgate-hill, op. the Old-

Bailey.

Bridge-Street, Westminster,—is about f of a mile S. from Charing-cross from King-st. to the bridge.

Bridge - Ward - School, Old Swanlane, —a few doors on the L. from 104, Upper Thames-st. near London-bridge.

Bridge-Wharf, Tooley-Street,—the first wharf on the L. in it, by

London-bridge.

Bridge-Yard, Tooley-Street,—at 17, the first on the L. from London-bridge, leading to Cotton's and Hays's wharfs.

Bridgewater-Gardens, Bridgewater-Square,—on the N. side, extending from Brackley-st. Golden-lane, to

Fan-st. Goswell-st.

Bridgewater-Square, Barbican,—at the N. end of Princes-st. from 42, Barbican, leading to Bridgewater-gardens.

Bridle-Lane, Golden-Square,—the first E. parallel to it, extending from 8, Brewer-st. to 34, Silver-

street.

Bridewell, Westminster,—the E. end of James-st. near ½ a mile on the R. from Buckingham-gate, facing the W. end of Great Peter-st.

Bridewell, Bridge-Street, Blackfriars, between 12 and 13, about twelve doors on the R. from Fleet-st.

Bridewell, Clerkenwell-green,—on the N. side the church, facing James's - walk, from Aylesburystreet.

Bridwell-Precinct,—is situate on the W. side of Blackfriars-bridge, ex-

tending to Whitefriars.

Bridewell - Walk, Clerkenwell -Close,—is the N. continuation of it, entering by the church, to Rosamond-street.

Brighton-Place, Kent-Road,—forms part of the S. side of it, a few yards on the R. from the Elephant and Castle, op. Rockingham-row.

 Shoreditch-church, op. Alport's

Nursery.

Brill-Place, Sommers-Town,—at the N. side the Brill, facing Skinner-st. or the first on the L. in Brill-row, towards Camden - town; there is another entrance at 16, Chapelpath.

Brill-Row, Sommers-Town,—at the N. side the Brill, extending N.

to the Crescent.

Brill-Terrace, Sommers-Town,—the N. continuation, or a part of Brillrow. See Ditto.

Brissenden-Buildings, Brewer-Street, Pimlico,—the first three or four houses on the R. in it adjoining Pimlico.

Pristow-Street, Blackfriars,—the first on the L. on St. Andrew's-hill from Earl-st. and is continued by Huish-court to Water-lane.

Britain-Court, Ratcliffe-highway, at 177, leading to Princes-square.

Britain (Little), Aldersgate-Street, at 175, the first on the L. from St. Martin's-le-Grand, leading to St. Bartholomew's-hospital on the L. and to Duke-st. and 56, Smithfield on the R.

Britannia-Court, Mason-street, Lambeth,—the third on the L. from 30, Bridge-road, near Westmin-

ster-bridge.

Britannia-Court, Golden-Lane, Cripplegate,——the second on the R. about half a dozen doors from Barbican.

Britannia-Gardens, Hoxton, -is the N. parallel to part of Old-street-road, and about \( \frac{1}{4} \) of a mile distant, extending from the back of the Britannia, Hoxton-town, to Haber-dashers-walk.

Britannia-Street, Gray's-Inn-Lane,—
the N. end of it, near Battlebridge and Pentonville, about ? of
a mile on the R. from Middle-row,
Holborn.

Brite's or Brit's-Building Long-

Alley, Moorfields,—the fourth on the R. from Worship-st, towards Sun-street or Crown-street.

Brit's - Street, Sampson's - Gardens, Wapping,—the second on the R. in Globe-st. from 60, Wappingst. leading to the London-docks.

Britt's-Buildings, Hoxton,—the N. end of Haberdashers-row, opposite Monks-buildings and Coffee house-row, about \(\frac{2}{6}\) of a mile on the L. from Old-street-road, entering by Pitsield-street.

British Affurance-Society,—at 129, Aldersgate-st. about twelve doors on the Right S. from Barbican, near \(\frac{1}{3}\) of a mile on the Left N. from Newgate-street. This is a Benefit Society.

British Brewery, Church - Street, Lambeth,—is between Prat-street

and Norfolk-row.

British Copper - Company, Upper Thames-Street,—at 68, about the middle of the S. side, three or four doors W. from Queen-st.

British Fire Office, -429, Strand

and 21, Cornhill.

British Gallery, Pall-Mall,—at 59, about thirteen doors on the L. from

St. James's-street.

British Lying - In - Hospital, Brownlow-Street, Drury-Lane,—at 34, about thirteen doors on the R. from 20, Drury-lane.

British Mercury Newspaper-Office, Hind-Court, Fleet-Street,—at 5,

behind 147, Fleet-street.

British Museum, Great Russell-Street, Bloomsbury,—is opposite 50, a few doors on the R. from the N. W. corner of Bloomsburysquare.

British Neptune Newspaper Office, 143, Fleet-Street,—near ½ of a mile on the R. from Fleet-market.

British Press Newspaper - Office, Strand, — at 5, the back of St. Clement's church, a few doors on the Right W. of Temple-bar.

G Britten

Britten or Briton-Court, Water-Lane, | Broad-Street-Buildings, - the N. con-Fleet-Street,—the third on the R. about eighteen doors from 67, Fleet-street.

Britten - Court, Freeman's Lane, Horselydown, -at 22, the back

of Webster's wharf.

Broad-Arrow - Court, Grub - Street, St. Luke's,-the third on the L. and about ten doors from Chiswellstreet.

Broad-Bridge, Shadwell-High-St .at 87, the fifth on the R. below the church, leading to Dean-st.

Broad-Court, Drury-Lane,—at 43, near Long-Acre, leading to Bowst. Covent-garden, by the Theatre.

Broad-Place, Shoreditch, at the back or E. side of the church, extending from Austin-st. to Castlestreet, is continued by Cock-lane to Church-street.

Broad-Sanctuary, Westminster, --- on the N. side of the Abbey, extending from King-st. to Tothill-st.

Broad-Street, St. Giles's or Bloomsbury,—the W. continuation of Holborn, extending from Drurylane to the church, the N. side is in Bloomsbury, the S. side in St. Giles's parish.

Broad - Street, Carnaby - Market, Golden-Square, -at 86, Berwickst. the third on the R. from 372, Oxford-st. extending to Marshall-

st. Golden-square.

Broad - Street (Old), Threadneedle-Street,—the first on the L. from the N. E. corner of the Royal-Exchange, where the numbers begin and end, viz. 1 and 82, extending to London-Wall, about 3 of a mile in length.

Broad-Street (New),—the first N. parallel to part of London-Wall, extending from the N. end of Old Broad-st. op. Bishopsgate-churchyard, to Broker-row, Moorfields, and also the continuation of Old Broad-st. to Broad-st, buildings.

tinuation of Old and part of New Broad-st. to Moorfields.

Broad-Street, Ratcliffe, - the E. continuation of Ratcliffe - highway and Shadwell High-street, extending from Cock-hill to Ratcliffecross.

Broad-Street, Lambeth, -- extends from Lambeth - butts (between Vauxhall-walkandLambeth-walk) to the Thames, is near 1 of a mile S. from the church.

Broad-Street, Horselydown, -the E. continuation of Tooley-street and

Back-st. to John-st.

Broad-Street-Chambers, Old Broad-Street,-at 37, op. Winchester-st.

by the Excise-office.

Broad-Wall, Christ-Church,— is at the W. end of Stamford-st. Blackfriars-road, (near the bridge) extending from Old Barge-stairs, Upper Ground, to Charlotte-street, Lambeth-marsh, about i of a mile in length.

Broad-Way, Westminster,-at the W. end of Tothill-st. from the Abbey, and E. end of York-st. and James-street from Bucking-

ham-gate.

Broad-Way, Blackfriars, --- the first on the L. in Cock-court from 19, Ludgate-st. (op. the Old Bailey), it is continued by Water-lane to Earl-st. by the bridge.

Broad-Way, St. Thomas's, Borough, the first on the L. in St. Thomas'sst. from 43, High-st. Borough, leading to Dean-st. New-way, and the Maze.

Broad-Way-Yard, Broad-Way, Westminster,-at 9, Ditto. See Broad-

Way.

Broad-Yard, Turnmill-Street, Clerkenwell, --- about fifteen doors on the L. from the Seffions-house, and nearly op. Castle-street.

Broad-Yard, Cowheel-Alley, Whitecross-Street, St. Luke's, -the first on the L. from 168, Whitecrossstreet, towards Golden-lane.

Broad-Yard, Blackman-Street, Borough,—at 69, leading to Great Suffolk-st. by the King's-bench.

Broken - Wharf, Upper Thames -Street,—at 41, op. Old Fish-st. hill, about ½ of a mile E. from or below Blackfriars-bridge.

Broker's Alley, Drury-Lane, at 25, nearly opposite Great Queen-street, Lincoln's-inn-fields, leading into Castle-street.

Broker-Row, Moorfields,—is on the E. side, extending from London-

wall to Broad-st. buildings.
Bromley-Place, Conway-street, Fitzroy-Square, —three doors on the
L. from 26, London-st.

Brompton, in the Parish of Kensington, commences at the W. end of Sloane-st. and is the third coach turning on the L.  $\frac{3}{4}$  of a mile from Hyde-park-corner.

Brompton-Chapel,——is about the middle of Brompton-row, near  $\frac{1}{4}$  of a mile on the R. from Knights-bridge, and about  $\frac{2}{3}$  of a mile from Hyde-park-corner.

Brompton-Crescent,—is at the back of Michael's place, about ½ a mile on the L. from Knightsbridge, extending from Michael's grove to the Fulham - road, near the Admiral Kepple.

Brompton-Grove, Brompton,——is about seven houses on the S. E. side of the road, a little more than 4 of a mile on the L. from Knights-bridge, op. 28, Brompton-row.

Brompton-Row, Brompton,—is part of the N. W. side of the road, commencing about \$\frac{t}{8}\$ of a mile on the R. from Knightsbridge, leading towards Fulham, near \$\frac{1}{4}\$ of a mile in length.

Brompton-Terrace,—part of the S. E. side of the road, about  $\frac{1}{8}$  of a mile on the L. from Knightsbridge, extending from Queen's buildings to Queen-street,

Brook's Court, Brock's Market, Holborn,—the N. W. corner of it, leading to Bell-court and 22, Gray's-inn-lane.

Brook's Court, Brook-Street, Lambeth,—is about a dozen doors on the L. from Little Moor-place,

towards West-square.

Brook-Court, Brothers-Row, High-Street-Lambeth,—the first on the L. and a few yards from Highstreet.

Brook's Court, Upper Lambeth-Marsh,—the first on the L. from the turnpike, towards Stangatest. leading into Carlisle-lane.

Brook's Court, Vine-Yard, St. Olave's,
—the third on the R. from 110,
the E. end of Tooley-st. towards
Pickle-Herring-stairs.

Brook's Gardens, Hampstead-Road, at the W. end of Henry-street on

the R.

Brook's Gardens, Coldbath-fields, the back of Brook's place, near the Union public-house, onthe road from Clerkenwell to Pentonville.

Brook's Market, Holborn,—is the N. end of Brook-street, from 140, Holborn, about \( \frac{1}{4} \) of a mile on the R. from Fleet-market.

Brook's Mews, Davis-Street, Berkeley-Square,—at 46, five doors S. from 40, Brook-st. leading into Avery-row.

Brook's Mews, Cleaver-Street, Kennington-Cross,—the first on the R. in it from the White Hart

towards Princes-square.

Brook's Place, Kennington-Cross, is facing Upper Kennington-lane, forming part of the E. side of the road between the White Hart and Kennington-green.

Brook's Place, Clerkenwell,—is a short row of small houses by Bagnige-Wells, about  $\frac{2}{8}$  of a mile N. from the Sessions-house towards Pentonville and Battle-bridge.

Brook's Place, Little Charles-Street, HampsteadHampstead-Road,—the first on the L. and five doors from 5, Mary-street, near the W. end of Charles-st. Hampstead-road.

Brook-Street, Fitzroy-Square,—the first on the R. in the New road from Tottenham - Court - road, towards Paddington, leading into Charles-st. and Hampstead-road.

Brook-Street(Little), Fizzroy-Square, the second on the L. in Brookst. from the New road, nearly op. Charles-st. Hampstead-road.

Brook-Street, Holborn,—at 140, about ¼ of a mile on the R. from Fleet-market, leading into Brook's

market.

Brook-Street, Grosvenor-Square, extends from the N. E. corner of it to 103, New Bond-st. where the numbers begin and end, viz. 1 and 58, is near \( \frac{1}{4} \) of a mile in length.

Brook - Street (Little), Hanover-Square,—extends from the S. W. corner to New Bond-st. op. the last described.

Brook - Street (Upper), Grosvenor-Square,—extends from the N. W. corner of it, where the numbers begin and end, viz. 1 and 55, to Park-lane, about 6 of a mile in

length.

Brook-Street, Ratcliffe,—is the E. continuation of Back-lane and Sun-Tavern-fields, also the first N. parallel to Cock-hill and Broadst. extending from Love-lane to Butcher-row and White Horse-st. near \( \frac{1}{4} \) of a mile in length.

Brook-Street, Walcot-Place, Lambeth,—is about  $\frac{2}{3}$  of a mile on the L. from Westminster bridge, leading from Little Moor-place (op. Lambeth new chapel) to South-st. and West-square, about  $\frac{1}{3}$  of a mile

in length.

Brook's Wharf, Upper Thames-Street,
—at 51, op. Bread-st. hill, about

doing of a mile E. from or below
Blackfriars-bridge.

Brook's Wharf, Willow-Street, Bankfide,—is situate between Pye-gardens and Love-lane, about 's of a mile below Blackfriars - bridge, Surrey side.

Brook's Wharf, Weaver's Lane, Borough,—is situate on the R. in it from 119, Tooley-st. 3 of a mile

below London-bridge.

Brook's Yard, Angel-Alley, Moorfields,—the second door on the R. from Long-alley, near the W. end of Skinner-street, Bishopsgatewithout.

Brook's Yard, Upper Thames-Street, the back of 204, or the first on the L. in Old Fish-street-hill, by Messrs. Hahn and Co's sugar house.

Brother's Buildings, Ogle - Court, Queen - Ann-Street East, Marybone,—the first on the L. from 15, Queen-Ann-st. and the first on the R.from 10, Upper Marybone-st.

Brother's Row, High-Street, Lambeth,—the fourth on the R. from the church, leading into Fore-st.

Brown's Buildings, Stanhope-Street, Clare-Market,-at 27, three doors N. from White-Horse-yard, Drurylane.

Brown's Buildings, St. Mary Axe, at 5, the first on the R. from 116, Leadenhall-st. leading into Burystreet.

Brown's Buildings, Princes-Street, Rosemary-Lane,—the first on the L. from Rosemary-lane, at the E. end of Glasshouse-yard, Minories.

Brown's-Buildings, Upper E. Smithfield, at 116, the first E. from Butler's-buildings, nearly opposite Nightingale-lane.

Brown's Buildings, Glean - Alley, Tooley-Street,—at the further end of it from 218, Tooley-st. near

London-bridge.

Brown's Court, Edgware-Road, at 81, the back of Winchesterrow, about 1 of a mile on the R. from Tyburn turnpike.

Brown's

Brown's Court, North-Row, North Audley-Street, at 22, leading to 10, Green-street.

Brown's Court, Carnaby-Market,at 21, the N. E. corner of it.

Brown's Court, Angel-Alley, Moorfields.—the second on the R. from Long-alley, op Brewhouse-yard.

Brown's Court, Great Ayliff-Street, Goodman's Fields, -at 49, the first on the R. four doors W. from Red-lion-street, Whitechapel.

Brown's Lane, Spitalfields,—op. 55. Brick-lane, a few doors S. from Hanbury's brewery, leading into Lamb-street, Spital-square, and Bishopsgate-without.

Brown's-Passage, Green-Street, N. Audley-Street, --- at 50, the first on the L. from 28, North Audleystreet, leading into Lee's mews.

Brown's Quay, Wapping,—is op. 7, Wapping-st. by Hermitage-bridge.

Brown-Street, Grosvenor-Square, is parallel to part of the N. side of it, and the second S. parallel to Oxford-st. about 1/4 of a mile on the R. from Hyde-park, extending from 36, Duke-st. to George-st.

Brown-Street, Bunhill-Row, --- is a part of the E. side of it, at 60, near Featherstone-street.

Brown-Street, Upper George-Street, Edgware-Road, -at 10, thirteen doors on the L. from 45, Edgwareroad, and five doors on the R. from Adam-Street West, Cumberlandplace.

Brownlow-Street, Holborn,—at 50, N. side, nearly op. Chancerylane, leading into Bedford-row.

Brownlow-Street, Drury-Lane, -at 20, W. side, near Holborn and Broad-st. St. Giles's, leading into Old Eelton-street.

Erunswick-Chapel, Upper Berkeley-Street, Portman-Square, -on the N. side between Quebec-st. and Cumberland-place.

Erunswick-Court, Brunswick-Street,

Christ-Church, -- at 31, leading into Green-walk.

Brunswick - Mews, Wilmot - Street, Brunswick-Square, -at 4, the first on the R. from 36, Bernardstreet.

Brunswick - Mews, Cumberland. Street. Portman-Square,-the fourth on the R. from 245, Oxford-st. four doors from Upper Berkeleystreet.

Brunswick-Place, City-Road, --- is about 3 of a mile N. from Finsburysquare (by the turnpike), the first on the R. from Old-street, leading to Charles-st. Hoxton.

Brunswick-Place, Brunswick-Street, Christ-Church,—at 17, on the N.

side, near Green-walk.

Brunswick-Place, Kent-Road, --- is about \( \frac{1}{4} \) of a mile on the R. below the Bricklayers-arms, adjoining East-lane.

Brunswick-Row, Horseferry-Road, Westminster, --- is part of the W. end of it, extending from Struttonground and Great Peter-street to Bridewell, opposite the Grey-coatschool.

Brunswick-Square,—is situate on the N. side of Great Guilford-street, Gray's-inn-lane, the first entrance from ditto is Lausdown-place. on the W. side the Foundlinghospital.

Brunswick-Street, Stamford-Street, Blackfriars-road,-at 12, leading to Green-walk by Christ-church, about a of a mile in length.

Brunswick-Street (Little), Christ-Church, Surrey,—the S. continuation of the last from Greenwalk to Cross-street.

Brunswick - Terrace, Brunswick-

Square. See Colonade.

Brush-Court, Upper East Smithfield,at 60, the third on the R. about sixteen doors E. from Towerhill.

Bruton-Mews, North Bruton-Street, -

street to Bruton-place.

Bruton-Mews, South Bruton-Street,is five doors on the L. in Brutonstreet from 146, New Bond-st.

Bruton-Place, Berkeley-Square,-at 22, the N. W. corner leading into Bruton-mews and Little Bruton-st.

Bruton-Street, Berkeley-Square,extends from the E. side of it to 146, New Bond-street.

Bruton-Street (Little),—the first on the R. in the last described, three doors from 146, New Bond-street, leading into Bruton - mews and

Berkeley-square.

Bryanstone-Street, Portman-Square,the first N. parallel to Oxford-st. extending from 19, Portman-st. to 7, Great Cumberland-st. near

Tyburn-turnpike.

Bryanstone-Street (Upper),—the W. continuation of the last from Great Cumberland-st. to Edgware-road, it is the first on the R. in the said road from Tyburn-turnpike.

Brydges-Street, Covent-Garden,the continuation of Catherine-st. from 342, Strand, leading to Great Russell-st. by Drury-lane theatre.

Bryon's Buildings, Stangate, Lambeth, -at the N. end of the Bishop's - walk, near Westminsterbridge.

Buck's Head-Court, Great Distaff-Lane, -three doors on the R. from 31, Old Change, by St. Paul's

church-yard.

Buck's Row, Ducking-Pond-Row, Whitechapel-Road,—is a part of the N. side of it by Liptrap's distillery.

Buckbridge or Buckeridge - Court, Buckbridge-Street, St. Gilcs's,is about the middle of the S. side

of it.

Buckbridge-Street, St. Giles's,-at 26, High-Street, the first on the R. from the church towards Oxford-st. leading into Dyot-st.

is the continuation of Little Bruton- 1 Buckingham-Court, Charing-Cross,at 36, the N. side the Admiralty. leading into Spring-gardens.

> Buckingham-Gate, St. James's-Park,at the W. end of it by the Queen's

Buckingham - Gate, Buckingham-Street, Strand,—at the S. end of it by the Thames.

Buckingham - House, St. James's Park, -on the W. side of it, about 1 of a mile from St. James's palace.

Buckingham-Place, Fitzroy-Square,on the W. side of it, being the continuation of Cleaveland-st. from Carburton-street to the New road.

Buckingham - Row, James - Street, Westminster,-at the E. end of it, op. the Blue-coat-school, about I of a mile on the R. from Buckingham-gate.

Buckingham-Street, Strand,-at 38, about is of a mile on the R. from Charing-cross, leading towards

the Thames.

Buckingham-Street, Fitzroy-Square,extends from Buckingham-place to 41, Upper Norton-street, near the New road.

Buckle-Street, Goodman's Fields,at 35, Red-lion-street, the second on the L. from 32, Whitechapel extending to Plough-street.

Bucklersbury, Cheapside, -commences at 80, op. the Old Jewry, on the R, extending to the back of

the Mansion-house.

Buckley - Court, High - Street, St. Giles's, -- at 10, nearly op. the church, leading into Church-lane.

Budge-Row, Watling-Street,-the E. continuation of it to Cannonst. extending from St. Antholin's church, Size-Lane, to Walbrook.

Bull-Alley, Princes-Street, Lambeth,at the middle of it, nearly opposite Anderson's walk, leading to Forestreet and the Thames.

Bull-Alley, Upper Ground, Christ-Church, -is about fof a mile W.

from

from Blackfriars-bridge, and op.

Boddy's bridge.

Bullard's Place, Bethnal-Green,—is nearly  $\frac{3}{6}$  of a mile directly E. from the Salmon and Ball on the Green, or first S. parallel to part of Greenstreet, extending from Green-place to West-street.

Bull-Bridge, Eermondsey,—the first on the left in Magdalen-street, from 140, Tooley-st. leading to Gibbon's rents and 27, Eermond-

sey-street.

Bull-Court, Giltspur-Street,—at 15, the second on the R. from Newgate-st. towards Smithfield.

Bull-Court or Yard, Fan-Street, Goswell-Street,—is the continua-

tion of it on the left.

Bull-Court, Petticoat-Lane, Spitalfields,——is three doors N. from Wentworth-st. on the same side.

Bull-Court, Kingsland-Road,—the third on the L. from Shoreditch-

church.

Bull-Court, Whitechapel,—at 78, the first W. from Osborn-st. nearly

opposite the church.

Bull-Court, Nightingale-Lane, Limehouse, —the first on the L. from Ropeinakers - fields towards the New cut.

Eull-Court, Kent-Street, Borough, at 290, a few doors on the R. from St. George's church.

Bull - Court, Tooley - Street. See

Tooley's Gateway.

Bullen-Court, Strand, -at 407, nearly op. the Adelphi, leading to 15, Maiden-lane, Covent-garden.

Bull and Gate-Court, Holborn,—at 243, three doors E. from Little Turnstile, Lincoln's-inn-fields.

Bull's-Head-Alley or Court, Turnmill-Street, Clerkenwell,—at 19, Peter-st. the second on the R. in it from Turnmill-st. or seven doors on the L. from 30, Saffron-hill in the op. direction.

Bull's Head - Court, Great Peter-

Street, Westminster,—at the Wend of it, by the Horseferry-road opposite Duck-lane.

Bull's-Head-Court, Cow-Lane, W. Smithfield,—at 5, the first on the

R. from Snow-hill.

Bull's-Head-Court, Newgate-Street, at 30, the third on the R. from Cheapside, two doors E. from Butcherhall-lane.

Bull's-Head-Court, Lawrence-Lane, - at the back of 97, Cheapside.

Bull's - Head - Court, Newington-Causeway,——the first on the L. from the King's-bench towards the Elephant and Castle.

Bull's-Head-Passage, Gracechurchstreet,—at 81, leading to Leaden-

hall-market.

Bull's- Head-Passage, Wood-Street, Cheapside,—at 91, op. Lovelane, leading to Oat-lane and 11, Noble-st.

Bull-Inn, Holborn,—at 121, about 7 of a mile on the R. from Fleet-

market.

Bull-Inn, Bishopsgate, at 91, about I of a mile on the L. from Cornhill.

Bull-Inn, Leadenhall-Street,-at 152, six doors on the L. from Cornhill.

Bull-Inn, Aldgate,—at 26, a few doors on the L. from the pump towards Whitechapel.

Bull-Lane, Stepney,—op. the W. side the church, leading towards

Whitechapel.

Bull Livery-Stables, Goswell-Street, at 6, about  $\frac{1}{8}$  of a mile on the L. N. from Barbican, and six doors from Fan-street.

Bull and Mouth-Inn, Bull and Mouth-Street,—the first gate on the L. from 5, St. Martin's-le-Grand.

Bull and Mouth-Street, St. Martin'sle-Grand,—at 5, op. St. Ann'slane, the second on the L. from 66, Newgate-street, leading into Butcherhall-lane.

Bullock-Court, Whitecross-Street,

St.

St. Luke's, -at 98, about & of a Bunhill-Row, St. Luke's, -the first mile on the R. from Cripplegatechurch, nearly op. Playhouse-yard, leading into Blue-Anchor-alley.

Bull - Stake - Court, High - Street, Whitechapel,-at 58, the first W.

from the church.

Bull-Stairs, Upper Ground, Christchurch,—at the end of Bull-alley. See Ditto.

Bull-Wall, Chelsea, -at 18, Paradiserow, about the middle of the S. side, it leads to the Thames.

Bull-Wharf, Queenhithe, Upper Thames-Street, -the S. end of Bull-whart-lane from 62, Upper Thames-street.

Bull-Wharf-Lane, Upper Thames-Street,-at 62, by Queenhithe, about 1 of a mile on the L. from London - bridge towards Blackfriars.

Bull-Yard, White-Horse-Street, Ratcliffe, -- is two doors on the L. from Butcher-row, Ratcliffe-cross, towards the Commercial-road.

Bull-Yard, Windmill-Street, Haymarket,-at 43, about fourteen doors on the L. from Piccadilly, and three doors from Queen-st.

Bull-Yard, Fan-st. Goswell-street. See Bull-Court.

Bullyrag-Row, Bethnal-Green,-is about  $\frac{1}{8}$  of a mile E. from the Green, at the back of the corner formed by Green-st. and Globe-

Bulstrode-Mews, Marybone-Lane,at 32, eight doors from High-st. and four doors N. from Bulstrode-

street.

Bulstrode-Street, Marybone, -at 28, Marybone-lane, the fourth on the R. about 4 of a mile from 158, Oxford-st. leading to 48, Welbeck-

Bunches-Alley, Thrawl-Street, Spital-fields, -at 22, the first on the R. from 208, Brick-lane, about \frac{1}{5} of a mile N. from Whitechapelchurch.

W. parallel to Finfbury-square and the Artillery-ground, extending from 63, Chiswell-st. where the numbers begin and end, viz. 1 and 133, to Old-st. op. St. Luke's hospital, about ; of a mile in length.

Burden-Street, Berkeley-Square, -at 30, Davis-st. op. Mount-st. three doors on the R. from the square,

leading into John-street.

Burdett-Street, Lock's Fields, Walworth. See York-Street.

Burleigh - Court, Burleigh - Street, Strand, --- the second on the L. from 365, in the Strand. the next article.

Burleigh Street, Strand,—at 365, about the middle of the N. side, on the W. side of Exeter-change, leading to Exeter-street.

Burlington-Gardens,-at the back of Burlington-house, extending from 24, Old Bond-st. to Vigo-lane.

Burlington-House, --- at 52 and 53, Piccadilly, about 1 of a mile on the R. from the Hay-market, op. Duke-st. St. James's.

Burlington-Mews (New), Swallow-Street,—at 129, about 4 of a mile on the L. from 44, Piccadilly.

Burlington-Street (New), Swallow-Street,—at 120, about  $\frac{1}{4}$  of a mile on the L. from 44, Piccadilly, leading into Saville-row.

Burlington-Street (Old),—the second on the R. in Vigo-lane from 148, Swallow-st. extending to Boyle-

street.

Burman's-Row, Green-Street, Bethnal-Green,—is part of the S. side nearly op. Chefter-place, a few yards on the R. from the Green.

Burr-Street, Lower East-Smithfield,is near 4 of a mile E. from the Tower, extending from St. Catherine's, by Goodwin's brewery, to Nightingale-lane, about 4 of a mile in length.

Burr-

Burr-Street (Little),—at 41, Burr-st. leading to King Henry - yard, Maudlin's rents, and 41, Lower

East-Smithfield.

Burrows-Buildings, Blackfriars-Road, -forms part of the W. side of it, nearly op. Surrey-chapel, extending from Charlotte-st. to George's row, by the Bun-house.

Burrows-Mews, --- is at the back or W. side of Burrows-buildings. See

Ditto.

Bury-Court, St. Mary-Axe,—at 20, the fourth on the R. from 116,

Leadenhall-street.

Bury-Place, Bloomsbury, ——is the continuation of Lyon-st. from 143, High Holborn, being the W. side

of Bloomsbury-market.

Bury-Street, Bloomsbury,—the continuation of Bury-place and Lyonstreet, from 143, High Holborn, extending from 30, Hart-st. to 66, Great Russell-street.

Bury-Street, St. James's,—is the first E. parallel to St. James's-street, extending from 81, Jermyn-street

to King-street.

Bury-Street, St. Mary-Axe,—is the E. parallel to it, entering by a small court at 10, leading to Bevis-Marks.

Burying - Ground - Alley, Chequer-Alley, Bunhill-Row,—about the middle of the N. side of it, entering from 99, Bunhill-row, or at 107, Whitecross-street.

Burying-Ground-Passage, Paradise-Street, Marybone,—at 11, the W. end, leading to Paddington-st.

Busby-Street, James-Street, Bethnal-Green,-the second on the R. and on the L. in it from 124, Churchstreet, leading into Oakley-street, Thomas-st. and 118, Brick-lane.

Bush-Lane, Cannon-Street,—at 22, op. St. Swithin's-lane, leading to 158, Upper Thames-Street, about  $\frac{7}{5}$  of a mile on the R. from Lon-

don-bridge.

Bush-Lane, (Little),—at 23, Bushlane, Cannon-st. leading to 156, Upper Thames-street.

Bushels-Court, Stoney-Street, Borough,—is op. 9, the first on the R. from the Clink, towards the

Borough-market.

Bushel's Rents, Wapping, --- at 7, the second on the L. below the Hermitage - bridge, leading to Great Hermitage-street.

Butchers-Hall, Pudding-Lane, -at 34, four doors on the L. from 5,

Eastcheap.

Butcherhall-Lane, Newgate-Street,at 82, a few doors on the R. from Cheapside, leading to Little-Britain and Smithfield.

Butcher - Row, Upper East - Smithfield,—at 81, the first on the R. from Tower-hill, and about I of a mile distant, leading to Lower East-Smithfield.

Butcher-Row, Ratcliffe-Cross,-extends from the E. end of Broad-st. to Brook-st. and White-horse-st.

Butcher-Row, St. George's Market, St. George's Fields, —at the N. W. side of it, leading towards the London-road.

Butlers-Alley, Moor-Lane, Moorfields,—at the N. end of it, on the L. from 87, Fore-st. leading into Ropemakers-st. Finsbury-square.

Butlers-Alley or Court, Moor-Lane,the fifth on the R. from 86, Forest. leading to 26, Little Moorfields.

Butlers - Buildings, George - Street, Spitalfields, ——the first on the R. N. from Spicer-st. near 82, Brick-

lane.

Butlers-Buildings, Upper East-Smithfield,—at 112, about \frac{1}{5} of a mile on the L. from Tower-hill, leading into Cartwright-square and Rosemary-lane.

Butler's-Buildings, Artillery-Lane, Southwark, -is about the middle of the S. side, the second on the Н R. down R. down Crucifix-lane, from 50, Bermondsey-street.

Butler's Wharf, Shad-Thames, Horselydown,—ep. Thomas-st. \frac{5}{8} of a mile below London-bridge.

Button-Court, Acorn-Alley, Bishopsgate,—the first on the L. from 124, Bishopsgate-without.

Button's-Entry, White-Horse-Street, Ratcliffe, is at the N. end, nearly op. the Workhouse.

Buxton-Place, Lambeth,—is near ½ a mile on the R. from Westminster-bridge op. the Terrace, and leading from Lambeth new chapel towards the church.

Byce - Court, Blue - Anchor - Yard, Rosemary-Lane,—the third on the R. from 48, Rosemary - lane, towards Upper East-Smithfield.

Byde-Street, Bethnal-Green,—the N. side of Anchor-st. extending from Swan-yard to Club-row.

Byfield - Place, Charlotte - Street, Blackfriars-Road,—a few houses on the R. between Surrey-chapel and Gravel - lane, by the N. E. corner of Nelson-square.

## C

CABBAGE - ALLEY, Long-Lane, Bermondsey,—is near the middle of the N. side, a few doors W. from the King's head.

Cable - Place, Cable - Street, Wellclose-Square,—is opposite Short-st. at the back of the houses from 40 to 55.

Cable-Street, Wellclose-Square,—is the E. continuation of Rosemarylane, Tower-hill, extending from White-lion-st. to the New-road, St. George's in the East.

Caddick's Row, Whitehall,—is about thirty doors on the L. from Charing-cross towards Westminster-bridge, op. the Admiralty, leading into Great Scotland-yard.

Cadogan - Place, Sloane - Street, Chelsea,—is op. 76, and the Cadogan-arms, about \( \frac{1}{3} \) of a mile on the L. from Knightsbridge.

Cadogan-Place (Upper), Sloane-St. Chelsea,—op. 50, about ¼ of a mile on the L. from Knightsbridge.

Cain's Court, Cain's Place, Church-I ane, Whitechapel,—is about the middle of the E. side of Cain's Place.

Cain's Place, Church-Lane, Whitechapel,—the first on the R. and about six doors from 65, Cablest. Wellclose-square.

Caledonian - Hotel, Robert - Street, Adelphi,—at 3, the W. end of Adelphi-terrace, entrance by Adamstreet, 73, in the Strand.

Calender-Yard, Long-Alley, Moorfields,—the sixth on the L. from Moorfields towards Sun-st. nearly op. Ball-alley.

Calico-Buildings, Neckinger, Bermondsey,—on the E. side of it, facing Prospect-row and Parker's-row, about ¼ of a mile from Hickman's folly, Dockhead.

Calthorpe - Place, Paradise - Row, Chelsea,—is op. 12, and is the first on the L. a few yards from the Hospital towards Battersea-bridge.

Calvert-Street, Old Gravel-Lane,—
is about \( \frac{1}{4} \) of a mile on the R. from
65, Ratcliffe-highway, nearly op.
No. 28, leading to Tench-st. and
the London-dock.

Cambridge-Heath, Hackney-Road, is about 1½ of a mile from Shoreditch - church, by the turnpike towards Hackney.

Cambridge-House, Hackney-Road. See Cambridge-Heath.

Cambridge-Place, Cleveland-Street, Fitzroy-Square,—on the W. side the square, between Carburton-st. and Buckingham-st.

Cambridge-Place, Cambridge-Heath, Hackney-Road,—is a few doors on the L, from the turnpike towards

Hackney,

Hackney, near the Hare public-house.

Cambridge-Place, Hackney-road, forms part of the N. side of it, extending from Great Cambridgest. towards the Nag's-head.

Cambridge-Street (Great), Hackney-Road,—is about ½ a mile on the L. from Shoreditch-church, leading

towards Dalston.

Cambridge-Street (Little), Hackney-Road,—is about eight doors on the L. in Great Cambridge-street

from Hackney-road.

Cambridge-Street, Golden-Square, is the N. continuation of Windmill-st. Haymarket, leading into Broad-st. Poland-st. and to 365, Oxford-st.

Camden-Court, Grub-Street, Cripplegate,—at the N. end, three doors on the L. from Chiswell-st.

Camden-Row, Bethnal-Green-Road, forms part of the S. side of it, about \(\frac{3}{4}\) of a mile on the R. from 65, Shoreditch, by Wilmott-street, near the Green.

Camden-Street, East-Lane, Walworth, the second on the L. about 5 of a mile from the High-street or road, extending to Lock's fields.

Camel-Buildings, Orchard - Street, Portman-Square,—at 9, the second on the R. from 197, Oxford-st. leading into Edward's mews and Duke-st.

Camomile-Street, Bishopsgate,—
the first on the R. near 4 of a mile
N. from Cornhill, or a few doors
S. from Houndsditch, it leads
into St. Mary Axe.

Camomile-Mews, Camomile-Street, Bishopsgate,—at 15, that number of doors on the R. from Bishops-

gate-street.

Camperdown-Place, Snow's Fields, the fourth on the L. from 23S, Bermondsey-street, by the Ship and Mermaid public-house.

Campion-Lane, Upper Thames-Street,

at 89, about & of a mile on the L. from London-bridge, and is by the church, op. Suffolk-lane.

Canal-Office, Change-Alley,—at 9, the third house on the R. from 67, Lombard-st. towards Cornhill.

Cane-Place, Gravel-Lane, Borough, at the S. end of it, and E. end of Bennett's-row, Blackfriars-road.

Cannon or Canon-Alley, St. Paul's Church-Yard,—at 63, the N. side, a few doors from Cheapside, leading to 58, Paternoster-row.

Cannon-Brewery, Knightsbridge, is nearly op. Sloanc-st. about ‡ of a mile on the R. from Hyde-park-

corner

Cannon-Place, Mile-End,—the first on the L. from the turnpike towards London, leading into Mile-End-Grove.

Cannon-Row, Westminster,—extends from behind 49, Parliament-street,

to 9, Bridge-street.

Cannon-Street,—the first N. parallel to Upper Thames-street, extending from Dowgate-hill and Walbrook to Crooked-lane, about 6 of a mile in length.

Cannon-Street, St. George's in the East,—at 143, Ratcliffe-highway by the church, extending to the New-road, it is continued by Cannon-st. road to Whitechapel, distance about ½ a mile.

Cannon-Street, Mint, Southwark, the continuation of Lant-st. from 109, Blackman-street, leading into George-street and Great Suffolk-

street.

Canterbury - Buildings, Lambeth, the continuation of Herculesbuildings from the Asylum towards Lambeth-church.

Canterbury-Corner, Lambeth-Walk,is about the middle of Little Can-

terbury-place.

Canterbury-Place, Lambeth,—forms part of the S. side of the road, leading from the Three Stags to Lambeth-

Lambeth - church, commencing

near the New chapel.

Canterbury-Place(Little), Lambeth,is on the S. side or back of the last described, or the first on the R. in Lambeth-walk.

·Canterbury-Place, Walworth, tends from the W. end of Manorrow or place to Harford-lane.

Canterbury - Row, Newington, forms part of the E. side of the road, leading from the church to Kennington-common,commencing about \frac{1}{5} of a mile on the L. from the church.

·Canterbury - Square, Dean - Street, Borough,—is two doors on the R. from 203, Tooley-st. about  $\frac{1}{5}$  of a mile from London-bridge.

Canterbury-Walk, Canterbury-Buildings, Lambeth, --- is behind 15, Lambeth-terrace by South-street, leading to Canterbury-buildings.

Canton - Place, East-India - Dock-Road, Limehouse,-forms part of the N. side of it, op. Pennyfields, Poplar, near 1/4 of a mile on the L. E. from Limehouse-church towards Blackwall.

Capel-Court, Bartholomew-Lane,the first on the R. from the Royal-Exchange, facing the E. entrance of the Bank.

Cape Trafalgar, Deptford Lower Road,-at the N. corner of Chinahall, about 21 miles from Londonbridge.

Carburton-Street, Cleveland-Street, Fitzroy-Square,—the second on the R. from the New-road, nearly op. Grafton-st. from Tottenhamcourt-road, extending to Portlandroad.

Cardigan-Place, Upper Kennington-Lane,—forms part of the N. side of it by Kennington-cross, on the R. towards Vauxhall.

Carey-Lane, Cheapside,—the first N. parallel to part of it, extending from 32, Gutter-lane to 14, Fosterlane. -

Carey-Place, Oakley-Street, Lambeth,-at 27, by the Oakley-arms, leading to Carey-st. and Lambethmarsh.

Carey-Street, Lambeth Lower Marsh, the first N. parallel to Oakley-st. entrance by Green-row, nearly op.

lames-street.

Carey-Street, Chancery-Lane,--99, the first on the L. from 194, Flect-st. leading into Portugal-st. and Clare-market.

Carlisle-Chapel, Kennington-Lane,is situate between Pleasant-row and Mansion-house-row, about 4 of a mile on the L. from the Plough and Harrow, by the 2 mile-stone from Cornhill.

Carlisle-House, Carlisle-Lane, Lambeth, - about 1 of a mile on the L. in it, from the Marsh-gate.

Carlisle-Lane, Mount-Street, Lambeth, --- is two or three doors S. from the Marsh-gate, on the R. leading to Carlisle-house and place.

Carlisle-Place, Carlisle-Lane, Lambeth,-—is the continuation of it towards Lambeth-church.

Carlisle-Square, Carlisle-Lane, Lambeth,-is the first on the R. in it, a few yards from the Marsh-gate.

Carlisle-Street, Soho-Square,—at 34, on the W. side, intersecting Dean-street at 67, and leading to Little Chapel-st. and Wardour-

Carlton-House, Pall-Mall,—between 112 & 115, a few doors on the L. from the Haymarket.

Carlton - Place, St. Albans - Street, Pall-Mall,—at 29, six doors on the L. from 13, Pall-Mall, under the archway.

Carlton - Place, White - Hart - Row, Kennington,—the first on the L. from Kennington-lane, or the third on the R. from Clayton-place, Clapham-road, Newington.

Tottenham-Carmarthen - Street, Court-Road, -is op. London-st. about

about I a mile on the R. from St. Giles's, extending from 12, on the terrace, to the fields.

Carnaby-Market, Golden-Square, the W. end of Broad-st. on the R. from 86, Berwick-st. Oxford-st.

Carnaby-Street, Carnaby-Market,is on the W. side, extending from 28, Great Marlborough-Street to 22, Silver-street, Golden-square.

Carol's-Court, Charles-Street, Horselydown,—at the back of 18, the corner of New-st. Dockhead.

Carolina Coffee-House,—25, Birchinlane, four doors on the L. from

36, Cornhill.

Caroline-Court, Great Saffron-Hill,at 18, op. Charles-street, Hattongarden, or the third on the R. from Holborn-hill along Fieldlane.

Caroline - Mews, Caroline - Street, Bedford-Square, \_\_\_\_is about the middle of the E. side, op. Tavistock-st. Tottenham-Court-road, leading into Charlotte-street.

Caroline-Place, Great Guilford-Street, Foundling-Hospital,—is op. 16, the second on the R. from Gray'sinn-lane, on the E. side the

hospital.

Caroline-Place, City-Road, -forms part of the N. side, about  $\frac{1}{8}$  of a mile on the R. from Old-street, towards Islington, extending from Plumbers-st. to City-terrace.

Caroline-Street, Bedford-Square,extends from the S. W. corner to 116, Great Russell-st. ten doors on the L. from Tottenham-court-

road.

Caroline-Wharf, Rotherhithe, -- is about  $\frac{1}{8}$  of a mile below the church, nearly op. Clarence-st. the first W.

from Hanover-stairs.

Carpenters-Buildings, London-Wall,is op. the S. E. corner of Moorfields, about three doors W. from Winchester-street.

Carpenters - Hall, Carpenters - Build-

inge, London-Wall. See the last article.

Carpenter-Street, Vine-Street, Westminster, -at 44, the third on the L. from 43, Millbank-st. leading to the Horseferry-road.

Carpenter - Street, Mount - Street, Berkeley-Square, -six doors from Davies-street, N.W. corner of the square, leading into Mount-row.

Carpenters-Yard, Half-Moon-Street, Bishopsgate,—at the back of the Half-moon, a few yards on the R. from 170, Bishopsgate-without.

Carr-Square, Cripplegate,—the third on the L. in Moor-lane, about twelve doors from 87, Fore-st.

Carr-Yard, Blue-Anchor-Yard, Rosemary-Lane, - the fourth on the R. from 48, Rosemary-lane towards Upper East-Smithfield.

Carrier - Street, Church - Street, St. Giles's,-W. parallel to Dyot-st. extending from Church-lane to

Buckbridge-street.

Carrington-Place, Down-Street, Piccadilly, -is the continuation of it from the W. end of Piccadilly, leading to 17, Hertford-st. May-Fair.

Carrington-Street, Shepherds-Market, May-Fair, -is on the S. side, about six doors on the L. from White-horse-st. Piccadilly.

Carron-Wharf, Upper Thames-Street, is op. 221, about 5 of a mile E.

from Blackfriars-bridge.

Carter-Court, Redcross-Street, Borough,—at 89, the first on the L. from Park-st. Borough-market.

Carter-Court, Cutler-Street, Houndsditch,—the first on the R. a few doors from 114, Houndsditch.

Carter-Lane (Great), St. Paul's-Church-Yard,-the first on the I.. in Creed-Lane from 14, Ludgatestreet, extending to Paul's chain, St. Paul's church-yard.

Carter - Lane (Little), St. Paul's-Church-Yard,-the E. continuation

of the last, extending from Paul's chain to 13, Old Change.

Carter Lane, Tooley - Street,—at 243, the second on the R. from London-bridge, leading into the

Ship-inn-yard.

Carter-Street, Bethnal-Green,—at 167, Brick - lane, about  $\frac{3}{8}$  of a mile on the R. from Whitechapel, op. Hanbury's brewery, extending to Spital-street.

Carthusian-Street, Aldersgate-Street, at 107, about eight or nine doors N. on the L. from Barbican, leading

into Charterhouse-square.

Cartwright-Square, Rosemary-Lane, the S. end of Cartwright-street, leading into the middle of Upper

East-Smithfield.

Cartwright-Street, Rosemary-Lane, at 32, near ½ of a mile on the R. from the Minories, Tower-hill, leading to Cartwright-square and Upper East-Smithfield.

Cartwright-Street, Broadway, Westminster, -at the W. end of Tothillstreet from the Abbey, leading

into Park-street.

Castle-Alley, Royal-Exchange,—is on the W. side leading from Corn-

hill to the Bank.

Castle-Baynard Copper-Company, Upper Thames - Street,—at 12, between Anderson's and Carron Wharfs, about † of a mile E. from Blackfriars-bridge.

Castle-Court, Strand, -at 430, about † of a mile on the L. from Charingcross, leading to 7, Chandos-st.

Castle-Court, Popping's Court, Fleet-Street,—the first on the L. in it from 111, Fleet-st. near Fleetmarket.

Castle-Court, Castle-Street, Oxford-Street,-at 14, four doors W. from

62, Berners-street.

Castle - Court, Fullwood's Rents, Holborn,—at 23, five doors on the R. from 33, Holborn, nearly op. Chancery-lane. Castle-Court, Piccadilly, ——at 23, that number of doors on the R. from the Haymarket, leading into Castle-street.

Castle - Court, Whitecross - Street, Cripplegate,—at 55, the back of

Whitbread's brewery.

Castle-Court, Lawrence-Lane, Cheapside,—at 20, about ten doors on the L. from 97, Cheapside, leading to Mumford-court and Milkstreet.

Castle-Court, Budge-Row, Watling-Street,—at 10, leading to 14,

Cloak-lane.

Castle-Court, Castle-Street, Turnmill-Street, Clerkenwell,——the first on the L. from Turnmill-st. towards Saffron-hill.

Castle-Court, Kingsland-Road,—
is about  $\frac{1}{8}$  of a mile on the L.
from Shoreditch-church, and op.

Union-street.

Castle-Court, Birchin-Lane,—at 23, leading into Bell-yard and to 13, Gracechurch-street.

Castle-Court, Castle-Street, Bethnal-Green,—the second on the R. from behind Shoreditch - church, eastward.

Castle - Court, Old Castle - Street, Whitechapel,—the first on the L. in it from Wentworth-st. towards Whitechapel High-street.

Castle-Court, Castle-Lane, Southwark,—is about the middle of the E. side, op. Morris's walk.

Castle-Court, Kent-Street, Borough, at 248, on the S. side, about \( \frac{1}{5} \) of a mile on the R. from St. George's church.

Castle and Falcoln-Inn, Aldersgate-Street,—about ½ of a mile on the R. from 65, Newgate-st. along St. Martin's-le-Grand, five doors N. from St. Ann's-lane.

Castle-Inn, Wood-Street, Cheapside, at 26, being that number of doors on the R. from 122, Cheapside.

Castle-Lane, James-Street, Westminster, minster,—is at the E. end, about of a mile on the R. from Buckingham - gate, leading to Elliott's brewery and Brewer-st. Pimlico.

Castle-Lane, Whitechapel,—at 124, about ¼ of a mile on the L. below Aldgate-pump, leading to Old Castle-st. and Wentworth-street.

Castle-Lane, Southwark,—the first on the R. in Castle-st. from 13, Redcross-st. leading to Maid-lane, op. Horse-shoe-alley.

Castle-Mews, Castle-Street, Oxford-Street,-at 66, three doors W. from

63, Berners-street.

Castle - Place, New Castle - Street, Whitechapel,—the first on the R. from 190, Whitechapel, leading to Old Castle-st. and Wentworthstreet.

Castle - Place, Gibraltar - Row, St. George's Fields,—at 15, the first on the L. from Prospect-place.

Castle-Street, Leicester-Square,—is the first E. parallel to it, and the first W. to St. Martin's lane, extending from Great Newport-st. to the King's mews.

Castle-Street, Long-Acre,-is the first N. parallel to it, extending from

Charles-st. to Little St. Martin's lane, and is the continuation of Brokers-alley, from 25, Drury-

lane.

Castle-Street East, or Little Castle-Street, Oxford-Street,—the first N. parallel to part of it, extending from 81, Newman-st. to Oxfordmarket.

Castle-Street West, or Great Castle-Street, Oxford-Street,—the W. continuation of the last, extending from Oxford-market to 6, Princesstreet, Cavendish - square; total length of these two streets is about \( \frac{1}{3} \) of a mile.

Castle-Street, Bloomsbury,—is the first N. parallel to Broad-street,

extending from Peter-st. to Vinestreet, and is the W. continuation of Hart-st. to Thorney-street.

Castle-Street, Saffron-Hill,—at 60, leading into Turnmill-st. Clerken-

well, near the Green.

Castle-Street, Air-Street, Piccadilly,three doors on the R. from 27, Piccadilly, leading to 22, Titchborne-street.

Castle-Street, Holborn,—at 12, on the E. side of Middle-row, leading into Cursitor-street and Chancerylane.

lane.

Castle-Street, Falcon-Square, Aldersgate-Street,—is at the N. corner of it, leading into Nichols-square, Well-street, and Jewin-street.

Castle-Street, Fleet-Market,—at 33, on the E. side, leading into Seacoal-lane and Snow-hill.

Castle-Street, Upper Thames-Street,—
op. 223, about & of a mile on the
R. from Blackfriars-bridge, leading to the Thames.

Castle-Street, Mooifields,—is the second N. parallel to Finsbury-sq. <sup>1</sup>/<sub>8</sub> of a mile from it, and extends from 18, City-road to Paul-st.

Castle-Street, Bethnal-Green,—extends from Cock-lane behind Shoreditch-church to Gascoigne-place, it is continued by Virginia-row to Bird-cage-walk and Hackneyroad.

Castle-Street (New), Bethnal-Green,—
is the first on the R. in the last
described from Shoreditch-church.

Castle - Street (New), Whitechapel High-Street,—at 120, nearly op. Red-lion-st, it is continued by New Castle-place and Old Castle-st. to Wentworth-st. Spitalfields.

Castle-Street (Old), Whitechapel, is the continuation of Castle-lane from 121, Whitechapel High-st. leading into Wentworth - street,

Spitalfields.

Castle-Street, Houndsditch,—at 46, S. side, being the second on the R. from R. from Bishopsgate-church, lead-

ing to Bevis-Marks.

Castle-Street, Redcross-Street, Borough,—at 14, the first on the R. from Park-street, Borough-market, leading to Castle-lane, Maid-lane, and Bankside.

Castle-Street, Kent-Street, Borough,at 94, about \( \frac{1}{4} \) of a mile on the L. from Church-street, St. George's

church.

Castle-Yard, Chapel-Street, Westminster,—is at the E. end by the Broadway, op. St. Margaret's burying - ground, leading into Snow's rents and York-street.

Castle-Yard, Royal Hospital-Row, Chelsea,— a narrow passage near the hospital, leading into Turk's row, and situate between Anderson's yard and Loveland's yard.

Castle-Yard, Castle-Street, Holborn, at 37, leading into Norwich-court,

and to 92, Fetter-lane.

Castle-Yard, Bolsover-Street, Oxford-Street,—at 10, the second on the L. from 113, Oxford-street.

Castle-Yard, Upper Thames-Street, at 34, op. Lambeth-hill, near <sup>1</sup>/<sub>4</sub> of a mile on the R. from Blackfriars-bridge, leading towards the Thames.

Castle-Yard, Gravel-Lane, Christ-Church,—the first on the L. from Holland-street, Blackfriars-bridge, behind the Falcon glass-house.

Cateaton-Street, Milk-Street, Cheapside,—at 16, N. end of it, extending to the Old Jewry, parallel to

Cheapside.

Catherine-Buildings, William-Street, Westminster,—the first on the R. a few yards from 30, Jamesstreet.

St. Catherine-Cree-Church,——between numbers 84 and 88, Leadenhall-st, about ten doors on the R. from Aldgate-pump.

St. Catherine Coleman's Church,—on the E. side of Church-row, a

a few yards behind 67, Fenchurchstreet.

St. Catherine's Church, St. Catherine's Street, Tower-Hill, behind the houses which are op. St. Catherine's stairs.

Catherine-Court, Great Peter-Street, Westminster,—at the W. end, between the Elephant and Castle and

Duck-lane.

Catherine-Court, Goswell-Street, at 54, nearly op. Little Sutton-st. a few doors N. from Old-st.

Catherine-Court, Seething-Lane, at 34, the second on the R. from 56, Great Tower-street, leading to 13, Tower-hill.

St. Catherine's Court, St. Catherine's Street, Tower-hill,—the first turning on the L. and then again on the R. in that from Tower-hill.

Catherine-Court, Catherine-Street, Commercial-Road,—is the first on the R. a few doors from the Commercial-road.

St. Catherine's Cloisters, St. Catherine's,—on the N. side the church in St. Catherine's court or sq.

St. Catherine's Lane, Upper East-Smithfield,—at 50, six doors on the R. from Tower-hill, leading to St. Catherine's street and the Thames.

St. Catherine's-Square,—the first on the L. in St. Catherine's street, from Tower-hill, leading to St. Catherine's lane and 50, Upper East-Smithfield.

St. Catherine's Stairs,—at 5, St. Catherine's st. a few doors on the

R. below Tower-hill.

St. Catherine-Street, Tower-hill, extends from the S. E. corner of it, by the Thames, to Hermitagebridge.

Catherine - Street, William - Street, Westminster,—the first on the R. from James-st. towards Palace-st.

and Pimlico.

Catherine-Street, Strand,—at 342, opposite

opposite Somerset-place, leading into Brydges-street, Russell-street,

and Covent-garden.

Catherine-Street (Little), -at 11, in the last described, leading into Eagle-court, White-hart-court, and Drury-lane.

Catherine-Street, Commercial-Road,the third on the R. in it E. from Cannon-st. New-road, extending to Lower Chapman-street.

Catherine-Wheel-Alley, Bishopsgate-Without,-op. 73, about 12 doors

on the right N. from New-street, leading into Petticoat-lane.

Catherine-Wheel-Alley or Court, Essex-Street, Whitechapel,—the second on the R. a few doors from 105, Whitechapel High-st.

Catherine - Wheel - Court, Bridgewater - gardens, Barbican, -- is behind the Catherine-Wheel, lead-

ing into Pump-court.

Catherine - Wheel - Yard (Little), James-Street, St. James's, -is at the bottom of it by the Greenpark, leading into Cleveland-row.

Catherine - Wheel-Inn, Bishopsgate-Without,—is a few doors N. from New-st. by Catherine-wheel-alley.

Catherine - Wheel - Inn, High-Street, Borough,—at 190,  $\frac{1}{8}$  of a mile on the R. from St. Margaret's-Hill towards St. George's church, and nearly op. the Half-Moon.

Catherine-Wheel-Yard, Great Windmill-Street, Haymarket,-at 13, the second on the R. a few doors

from Piccadilly.

Cato-Street, John-Street, Edgware-Road, -at 6 or 7, under an archway, the second on the R. from 78, Edgware-road.

Catshead - Court, Orchard - Street, Westminster,-at 44, the third on the L. a few doors from Dean-st.

Cutshole-Court, Tower-Hill, --- on the E. side of it, near Iron-gate, leading into St. Catherine's-sq.

Cavendish-Court, Houndsditch,-

at 90, about twelve doors on the L. from Bishopsgate-church.

Cavendish - Mews, Duke - Street, Portland-Place,—at 14, the first gate from 13, New Cavendish-st.

Cavendish - Mews, North Charlotte-Street, Portland-Place, at 80, three doors on the L. from New Cavendish-street.

Cavendish-Square, Marybone,—the N. end of Hollis-street, from 132, Oxford-st.

Cavendish-Street (New), Portland-Place,—intersects it at 61, and extends from 82, Great Portlandstreet to 24. Harley-street.

Cavendish - Street (Old), Oxford-Street,—at 140, about the middle of the N. side, leading into Henrietta-st. and Cavendish-square.

Cecil - Court, St. Martin's Lane, Charing-Cross, at 92, nearly op. New-st. leading into Castle-st. Leicester-square.

Cecil-Street, Strand,-at 84, nearly op. Southampton-st. Covent-garden, leading towards the Thames.

Censor News - Paper - Office, Catherine-Street, Strand, --- at 1, the first house on the L. from 343, in the Strand.

Chad's Row, Gray's Inn-Lane. See Constitution-Row.

See Ditto. Chad's Wells.

Chair - Court, Ship-Yard, Temple-Bar,—the first on the R. in it from Temple-bar.

Chalton-Court, Chalton-Street, Sommers-Town, --- at 15, about the

middle of the E. side.

Chalton-Street, Sommers-Town,the fourth on the R. in the Marybone-road from the turnpike at Battle-bridge, leading towards the Polygon or Clarendon-square.

Chamber-Square, Upper East-Smithfield,—at 95, nearly opposite the

London-deck.

Chamber-Street, Goodman's Fields,the first S. parallel to Great Prescotcot-st. extending from the S. end of Mansel-street to Lemon-st.

Chamberlain's Wharf, Tooley-Street,is the first E. from Topping's wharf, and the first W. from Cotton's Ditto, in the Bridge-yard.

Champion-Alley, Vine-Street, Westminster,—at 37, the second on the L. from 43, Millbank-street, leading into the Horseferry-road.

Chancellor-Court, Church - Street, Bethnal-Green,—at 191, the first on the R. a few doors from 65, Shoreditch.

Chancery-Chambers, Quality-Court, Chancery-Lane,-the first house on the L.in it from 48, Chancery-lane.

Chancery, Court of, --- is held at Westminster-hall and Lincoln's inn-hall.

Chancery-Lane, Fleet-Street, at 192, ten doors E. from Templebar, where the numbers begin and end. viz. 1 & 131, it leads to 310, High-Holborn, near Middle-row.

Chancery - Masters - Office, Southampton-buildings, Holborn,—is facing the entrance from 318, Holborn, and four doors on the R. from 52, Chancery-lane.

Chancery Subpæna-Office, -- at 6, Stone - buildings, Lincoln's - inn, the first house on the L. from op.

55, Chancery-lane.

Chandlers-Hall, Dowgate-Hill, -is op. 37, about five doors on the R. from Budge-row, or the W. end of Cannon-street.

Chandler's Rents, Addle-Hill, Doctors-Commons,—at 7, opposite Great Carter-lane, leading by the church to St. Andrew's hill.

Chandler-Street, Duke-Street, Grosvenor - Square, --- at 8, about thirteen doors on the L. from 277, Oxford-st. extending to 3, Davies-

Chandos-Street, Cavendish-Square,at the N. E. corner of it, leading to 54, Qocen-Ann-st. West.

Chandos-Street, Covent-Garden,is about nine doors on the L. in Bedford-street from 423, Strand, extending to 27, St. Martin's lane.

Change-Alley, Cornhill,-is situate between 24, Cornhill, and 70, Lombard-st. leading also to 10,

Birchin-lane.

Change - Court, Exeter - Change, Strand, -- is on the N. side of it, op. 110, in the Strand, leading to

21. Exeter-strect.

Change (Old), Cheapside, -- at 10, five doors on the R. from St. Paul's church - yard, extending to 27, Old Fish-street, about 4 of a mile in length.

Chapel-Court, Long-Acre, -at 131, about fourteen doors on the L. from St. Martin's lane, leading

into Castle-street.

Chapel-Court, Oxford-Street,—at 147, about \(^2\_3\) of a mile on the R. from St. Giles's, nearly opposite New Bond-st. leading to Oxfordchapel and Henrietta-street.

Chapel-Court, Swallow-Street,-at 50, near the middle of the E. side, leading into King-street, Golden-

square.

Chapel-Court, South Audley-Street,at 23, six doors E. from Mount-st. also on the S. side of the chapel.

Chapel - Court, Hart-Street, Woodstreet, Cheapside, -is the continuation of Hart-st.from63, Woodstreet, facing London-wall.

Chapel - Court, Holywell - Street, Mile-End Old-Town, -- at 10, about four or five doors on the L. from Union-Street, extending to the S. side of Sion-chapel.

Chapel-Court, High-St. Borough,at 124, about 3 of a mile on the L. from London-bridge, leading

into Mermaid-court.

Chapel-Mews, Chapel-Street, Grosvenor-Place, Hyde-Park-corner,is behind 12 and 26, Grosvenorplace.

Chapel-

Chapel-Mews, Duke-Street, Portland-Place,—at 20, by Portland-

Chapel-Path, Sommers-Town,the first N. parallel to the Newroad to Marybone, extending from 31, Chalton-st. to Brill-row.

Chapel-Place, Oxford-Street,-Chapel-court, 147, Oxford-street, circumscribing Oxford-chapel on the S. and E. sides.

Chapel-Place, Little Coram-Street, Tavistock-Square, --- is two doors on the L. from Tavistock-place.

Chapel - Place, Duke - Street, St. George's fields,—is by the chapel, a few yards on the R. from the bridge-road, near the obelisk.

Chapel-Row, Brompton,—is about of a mile on the R. from Knightsbridge, by the chapel behind

Brompton-row.

Chapel - Row, Spa-Fields, Clerkenwell, is on the W. side the chapel, a few doors on the R. in Brayne's row from Coppice-row, by the House of Correction.

Chapel-Row, St. George's Market, St. George's Fields,—the corner of Brick-st. on the N. E. side of

the said market.

Chapel-Row, South Lambeth,—the row of which the chapel forms a part, situate in the field dividing the Wandsworth and the South-Lambeth roads, about  $\frac{1}{4}$  of a mile S. from Vauxhall-turnpike.

Chapel - Street, Grosvenor - Place, Hyde-Park-Corner,—at 26, about f of a mile from the Tutnpike

towards Pimbico.

Chapel-Street, Charlotte-Street, Pimlico,—is five doors on the R. from 20, Ward's-row, and about \frac{1}{8} of a mile from Buckingham-gate.

Chapel-Street (Great), Westminster,extends from the Broadway, and W. end of Tothill-st. to Strutton-

ground.

Chapel-Street (Little), Westminster,-

the first S. parallel to York-street, extending from James-street to Great Chapel-st. Broadway.

Chapel-Street, Brompton,—at 27, Brompton-row, about  $\frac{1}{4}$  of a mile on the R. from Knightsbridge.

Chapel-Street, Paddington, or Lisson-Green,—at 101, Edgware-road, about 2 of a mile on the R. from Tyburn turnpike, leading to Southampton-row, by the Yorkshire-Stingo.

Chapel-Street, South Audley-Street,at 62, about the middle of the W. side, op. the Chapel, leading to

Park-lane.

Chapel-Street West, Curzon-Street, May-Fair,—at 35, on the W. side the chapel, leading to Shepherd's market.

Chapel-Street East, Curzon-Street,-

on the E. side the chapel.

Chapel-Street(Great),Oxford-Street,at 396, about  $\frac{1}{6}$  of a mile on the L. from St. Giles's, leading to Carlisle-st. Soho-square.

Chapel-Street (Little),-at the S. end of the last, on the R. leading to

19, Wardour-street

Chapel-Street, Lamb's Conduit-St. Red-Lion-Square,—at 25, extending to Milman-st. James-st. and Bedford-row.

Chapel - Street, Tottenham - Court-Road.—at 84, the first 5. from Whitfield's chapel, extending to John-street.

Chapel-Street, Grub-Street, Cripplegate,—about the middle of the W. side of it by the City chapel, leading to Half-moon-alley and 48, Whitecross-street.

Chapel-Street, Holywell-Mount,the continuation of Holywell-lane from 194, Shoreditch,-extending from the Curtain-road to Holywell-row.

Chapel-Street, Spital-Square,--the second on the L. in the said square from 104, Bishopsgate-without.

Chapel-

Chapel-Street, Wheeler-Street, Spitalfields,—the first on the L. from Lamb-street, being the opposite side of the chapel, from the last described.

Chapel-Street, St. George's in the East,—is parallel to and between Upper & Lower Chapman-streets, extending from Walbridge-street

to Mary-street.

Chapel-Street, Mile-End New-Town, the first on the R. in Great Garden-street, from 50, Whitechapelroad; it is continued by Princesrow to Baker's row.

Chapel - Yard, Spital - Square. See

Chapel-Street.

Chapman's Buildings, King-Street, Borough,——at the back of 49, about  $\frac{1}{6}$  of a mile on the R. from 108, High-street.

Chapman's-Court, Goodman's Yard, Goodman's Fields,—the second on the R. in the said yard, from 60,

in the Minories.

Chapman - Place, Chapman - Street, St. George's in the East, - the third on the L. from Cannon-st. road, between Anthony-street and Annstreet, leading into Chapel-st.

Chapman-Street (Lower), Cannon-Street-Road, St. George's in the East,—the first on the L. from the Commercial - road towards Backlane, extending to Duke-street.

Chapman - Street (Upper), Cannon-Street-Road,—the first on the R. from the Turnpike Back - lane, towards Whitechapel, extending to Duke-street.

Chapter - House - Court, St. Paul's Church-Yard,—at 67, on the N. side, leading to 50, Paternosterrow.

Charing-Cross,-the W. continuation of the Strand from St. Martin's lane to the King's mews, also towards Westminster, as far as the Admiralty and Great Scotlandyard.

Charing Court, Fore-Street, Lambeth,—the first on the L. in it S. from Broad-street.

Charles-Court, Strand,—at 27, the fifth on the R. from Charing-Cross, leading into Hungerford-market, and to Charles-court-stairs.

Charles-Court, Charles-Street, St. James's,—at 10, about five doors on the R. from St. Albans-street, towards St. James's square.

Charles-Court, Charles-Street, Old Gravel-Lane, St. George's in the East,——the first on the L. from 44, Old Gravel-lane.

Charles-Court, Park Street, Borough, two doors on the L. in the said street from the Borough-market.

Charles-Place, Baker's-Row, Cold-Bath-Fields, Clerkenwell,——the second on the R. from Little Warner-st. towards Coppies-row.

Charles-Place, Hoxton,—the second on the L. in Brunswick-place or Craven-buildings from the Cityroad, near St. Luke's hospital towards Hoxton-town, the opside of the st.is called Baches-row.

Charles-Place, Bethnal-Green-Road, the N. W. corner of Thorold-sq. about \( \frac{3}{8} \) of a mile on the L. from 65, Shoreditch.

Charles-Square, Hoxton,—is on the N. side the Vinegar-ground, the first on the L. in Pitfield-street, from St. Agnes le Clair, Old-st. road, near Charles-place.

Charles-Street, Charles-Square, Hoxton, -is the continuation of Cravenbuildings, from the City-road to Charles-square and Pitfield-st.

Charles - Street, Parliament - Street, Westminster,—at 14, being that number of houses on the R. from Whitehall, extending to Duke-st.

Charles-Street (Little) Ditto,—is the E. end of the last, the part which extends between Parliament-street and King-street.

Charles-Street, St. James's-Square,-

the

the middle of the E. side, intersecting St. Albans-street, at 14, and extending to Market-lane behind the Opera-house.

Charles-Street, Long-Acre, -at 81, N. side, the first on the R. from 40, Drury - lane, extending to Castle-street and Broker's alley.

Charles-Street, Covent Garden,--is on the E. side, half a dozen doors on the R. in Russell-street from Covent-garden, extending to York-street and Tavistock-st.

Charles-Street, Portman-Square,the first W. parallel to part of Baker-street, extending from 28, George-street, to 7, King-st.

Charles-Street, Hampstead-Road,on the W. side, about - of a mile on the L. from Tottenham-court-

Charles-Street (Little),—at the W. end of the last described, or the N. end of Brook-street, on the L. from the New-road.

Charles-Street, Drury-lane, -at 174, on the L. from St. Giles's, leading into Newton-street and to 206,

High-Holborn.

Charles-Street, Hatton-Garden,--intersects it at 21, and extends from 11, Leather-lane, to Saffronhill.

Charles-Street, Grosvenor-Square,at the S. E. corner of it, leading to 19, Mount-street, Berkeley-sq.

Charles-Street, Berkeley-Square,--extends from the S. W. corner of it to Union-street near Audley-street.

Charles-Street, Soho-Square, --- is on the N. side, leading to 412, Oxford-street, being the first on the L. in the said st. and about 30 doors from St. Giles's.

Charles-Street, Manchester-Square,~ is the first N. parallel to it, extending from Manchester-street

to Thayer-street.

Charles-Street, Middlesex Hospital,-

is on the S. side of it, extending from 49, Newman-street, Oxfordstreet, to 33, Wells-street.

Charles-Street, Bridgewater-Square,is the E. parallel to it, at the back of 9, leading to Bridgewater-

gardens.

Charles-Street, Leonard - Street. Shoreditch,—the first on the L. from Paul-street, towards the Curtain-road, leading into Willowwalk.

Charles-Street, Curtain-Road, is the second on the L. north from Holywell-lane, leading into

John-street.

Charles - Street, Bethnal - Green-Road,—about # of a mile on the R. from 65, Shoreditch, opposite Wilmot-square.

Charles-Street, Mile-End, New-Town,—the N. continuation of Baker's row, from 94 White-

chapel-road.

Charles-Street, Old Gravel - Lane. St. George's in the East, -at 44, about the middle of the E. side.

Charles-Street, Westminster-Bridge-Road,—the second on the L. from the Obelisk towards the Asylum, leading to Tower-street.

Charles-Street, Blackfriars-Road, the fifth on the L. near i of a mile from the Bridge towards the Obelisk, leading into Robert-st.

Charles-Street, Horselydown,-extends from Church-row on the E. side of St. John's Church, at the bottom of Tooley-street, to New-street, Dockhead.

Charles - Street, Glean - Alley, St. Olaves,-is the second on the L. Tooley-street, from 219,

London-bridge.

Charles-Street, Goswell-Street, -at 93, N. end of it, leading to Taylor's row, and Islington-road.

Charles-Street, Lambeth-Marsh, the first S. parallel to part of it, between it and Oakley-street,

entrance

entrance by Green's row, nearly

op. James-st.

Charles - Street, Mile - End Old-Town,—extends from 27, Plumbers-row, to 27, Greenfield-street, Commercial-road.

Charles-Street, Goswell-Place, Goswell-Street-Road,—is the E. continuation of it, extending to Northampton-terrace, city-road.

Charles-Street, Phænix-Street, Sommers-Town,—the W. continuation of it, by the Polygon or Cla-

rendon-square.

Charles - Street, Back - Lane, St. George's in the East,—is about to of a mile on the L. east from Cannon-street turnpike, nearly opthe Blue-gate-fields, leading to Albion-street and the Commercial-road.

Charlotte - Buildings, Gray's - Inn-Lane,—at 17, being that number of houses on the R. from Holborn.

Charlotte-Chapel, Charlotte-Street, Rathbone-Place,—at 92, opposite Windmill - street, Tottenham court-road.

Charlotte-Court, Redcross - Street, Cripplegate,—at 28, by the church, two doors from Jewin-

Charlotte - Court, Charlotte-Street, Whitechapel,—at 8, the first on the L. from Fieldgate-street, and is nearly opposite Gloucesterstreet.

Charlotte-Court, Black-Lion-Yard, Whitechapel-Road,—the first on the L. from 39, Whitechapel-road, being a few doors below the church on the op. side.

Charlotte-Court, Moss's Alley, Bankside,—about the middle of the E. side, viz. between Bankside and

Maid-lane.

Charlotte-House, Charlotte-Street, Blackfriars-Road,—eight doors on the L. from Surrey-chapel, towards Westminster-bridge. Charlotte-Mews East, Charlotte-Street, Portland-Place, at 3, three doors on the R. from Upper-Marybone-street.

Charlotte-Mews West, Charlotte-Street, Portland-Place, — at 71, three doors from Weymouth-

street.

Charlotte-Mews, Charlotte-Street, Bloomsbury,—is behind 14, about half a dozen doors on the L. from it, towards Hart-street and facing Vine-Street, from 12, Broad-st. St. Giles's.

Charlotte-Place, Borough-Road,—is part of the N. side of it, near the King's Bench, leading towards the

obelisk.

Charlotte-Place, Grange-Road, Bermondsey,—is part of the E. side of it, the first row on the L. from Fort-place, towards the Greenman-turnpike, Kent-road.

Charlotte-Place, Lambeth-Marsh,—
forms part of the N. side of it,
about an equal distance from
Surrey-chapel, Blackfriars-road,
and the Marsh-gate, Westminsterbridge-road.

Charlotte-Row, New-Road, Maryhone,—forms that part of the S. side of it, which adjoins the

Yorkshire-Stingo.

Charlotte-Row, Mansion-House, on the W. side of it, extending from the Poultry to Bucklersbury and Walbrook.

Charlotte-Row, Long-Lane, Bermondsey,—forms part of the N. side of it, about ¼ of a mile on the L. from St. George's church.

Charlotte-Row (Little), Long-Lane, Bermondsey,—is at the back of the last, entering by the E. end.

Charlotte-Row, Walworth,—forms part of the W. side of the road, about \$\frac{1}{4}\$ of a mile on the R. from the Elephant and Castle,

Charlotte-Row, Jamaica-Row, Bermondsey,—the W. end of it, by

the

place.

Charlotte-Row, Rotherhithe-Street,at 269, about \( \frac{1}{2} \) a mile on the R. below the church, on the E. side the Surrey-canal.

Charlotte-Street, Pimlico,—the first on the L. about & of a mile from Buckingham-gate, on the road to-Chelsea, leading wards Palace-street, William-street, and ames-street.

Charlotte-Street, Hans - Town, is a few doors on the R. in the New-road from the N. end of Sloane-st. near Knightsbridge.

Charlotte - Street, Portland - Place, Marybone, -- the first E. parallel to it, and the first W. to Great Portland-street, commenceing at the E. end of New Cavendish-street.

Charlotte-Street, Rathbone-Place,the continuation of it, from 23, Oxford-street, near St. Giles's, extending from Percy-street to Howland-st.

Charlotte-Street (Little),—is the W. parallel to the last described from 86 to 81, extending from Bennet-

st. to Goodge-st.

Charlotte - Street, Pentonville, about \( \frac{3}{4} \) of a mile on the L. from Clerkenwell-green, and nearly op. Hamilton-pl. it leads to Britanniast. and Gray's-inn-lane.

Charlotte-Street, Bloomsbury,—the continuation of Plumbtree-street, from 19, Broad-street, St. Giles's, extending from Thorney-st. to 36,

Great Russell-st.

Charlotte-Street, Bedford-Square,the N. continuation of the last, extending from Great Russell-st. to the S. E. corner of the square.

Charlotte - Street, Curtain - Road, Shoreditch,—the first W. parallel to and a few yards from it, extending from Willow-walk to Old-street-road.

the Gregorian-arms, near Printers | Charlotte-Street, Whitechapel, -the E. continuation of Fieldgate-st. from 266, Whitechapel - road, extending to Cannon-st. road.

Charlotte-Street, Wapping, - at the W. end of Great Hermitage-street, by the dock, leading towards

Nightingale-lane.

Charlotte-Street (Great), Blackfriars-Road,—about  $\frac{1}{3}$  of a mile on the R. from the Bridge, and opposite Surrey-chapel, leading to the New Cut or Lambeth-marsh.

Charlotte-Street (Little), Do. - is op. the last described, extending from Surrey - chapel to Gravellane, about f of a mile in length, it is continued by Duke-street, Queen-street, and Union-street, to 213, High-st. Borough.

Charlotte-Street, Bethnal-Green, is the second on the L. in Turvillestreet, from 37, Church-street, leading to Trafalgar-street, Halfand Cock - lane, Nicol-street, behind Shoreditch-church.

Charlton - Court, Charlton - Street, Marybone, — is a few doors on the L. north from 34, Clipstone-

street.

Charlton-Place, St. Albans-Street, Pall-Mall, -at 30, on the W. side, behind the Opera - house, Haymarket.

Charlton-Street, Marybone,—the first E. parallel to Great-Titchfield-street, extending from 46, Upper Marybone-st. to Carburton-st. Fitzroy-sq.

Charlton-Street (Upper),—the continuation of the last,

Clipstone-street.

Charrington-Row, George-Gardens, Bethnal-Green-Road,—is behind the George Public-house, on the E. side of Wilmot-square.

Charter-House,—on the N. side of Charter - house - square,

gate-street.

Charter - House - Lane, St. John-Street, — at 100, about twelve doors on the R. from Smithfield, leading into Charter-house-sq.

Charter-House-Square, — is situate between the S. end of St. Johnstreet, and Goswell-street, the entrance is from 107, Aldersgate-st. by Carthusian-st.

Charter-House-Street, Long-Lane, West - Smithfield, — about the middle of the N. side of it, leading to the square.

Chatham-Gardens, City-Road, — is about half a mile directly N. from Finsbury-square, the second on the

right in Trafalgar-st.

Chatham-Place, Bridge-street, Blackfriars, — is the wide part of the street adjoining Blackfriars-bridge on the city-side.

Chatham - Place, Broad - street, Bloomsbury, or St. Giles's,—three doors W. from Holborn, on the R. nearly op. Drury-lane.

Chatham-Place, Walworth,—forms a part of the E. side of the Highst. or road, about \( \frac{1}{3} \) of a mile on the L. from the Elephant and Castle, op. the Terrace.

Cheapside,—extends from the N. E. corner of St. Paul's church-yard to the Old-Jewry, about \(\frac{1}{4}\) of a mile in length, and is continued by the Poultry to the Mansionhouse.

Cheapside, Long-Alley, Moorfields,—
that part of it which leads from
Crown-street towards Moorfields.

Cheapside (Little), Whitecross-Street, St. Luke's,—the first on the R. in Cowheel-alley, from 168, Whitecross - street towards Golden lane.

Cheeseman's-Court, George-Street, Bethnal-Green,—about six doors on the R. from Carter-st. 68, Brick-lane.

Chelsea-Common,---is situate be-

tween the Queen's-Elms, and the King's-road.

Chelsea-Hospital, Chelsea,—is about  $1\frac{1}{2}$  mile from Hyde-park-corner (by Sloane-street), and near  $1\frac{1}{4}$  mile from Buckingham-gate, by Pimlico.

Chelsea-Market,—is behind 19 and 27, Lower-Sloane-st. about \( \frac{1}{4} \) of a mile on the L. from Knightsbridge.

Chelsea-Water-Works-Office, — 21, Abingdon-street, Westminster, a few doors from the Abbey.

Cheltenham - House, Cheltenham -

Place. See the next.

Cheltenham - Place, Westminster -Bridge - Road, Lambeth,—about \(\frac{3}{9}\) of a mile on the L. from the bridge, extending from Oakley-st. towards the Asylum.

Chelton's-Court, Bedfordbury,—at 44, leading to 60, Chandos-st. near St. Martin's lane, Charing-

cross.

Chenies-Mews, Chenies-Street, Bedford-Square,—at 17, parallel to and between Gower-st, and Thornhaugh-street.

Chenies-Place, Chenies-Street,—at 9, three doors E. on the R. from Alfred-place, Tottenham-court-

road.

Chenies-Street, Gower-Street, Bedford-Square,—at 61, the second on the L. from the sq. leading to Tottenham-court-road, nearly op. Goodge-st.

Chequer-Alley, Bunhill-Row, St. Luke's,—at 99, about 5 of a mile on the L. from 64, Chiswellstreet, leading to 109, Whitecross-

street.

Chequer - Court, Charing - cross, three doors W. from St. Martin's lane, or from the W. end of the Strand.

Chequer - Court, Chequer - Alley, Bunhill-Row,—the first on the L. from 99, Bunhill - row towards Whitecross-street.

Chequer-

Chequer - Court, St. Catherine's -Lane, Tower-Hill,—the third on the L. from 50, Upper East -Smithfield.

Chequer-Court, High-Street, Borough,—at 12, twelve doors on the L. from London-bridge.

Chequer - Square, Chequer - Alley, Bunhill-row,—a small open space on the N. side, the second on the R. from 99, Bunhill-row.

Chequer - Yard, Upper Thames -Street,—is the first N. parallel to part of it, extending from 14, Bush - lane to 31, Dowgate hill.

Chequer - Yard, Aldgate High-Street,—is eight doors on the R. below the Minories, leading into Tidewaiter's-court and Churchstreet.

Cherry-Garden-Stairs, Bermondsey, or Rotherhithe-Wall,—about 1½ mile E. from London-bridge. See the next article.

Cherry-Garden-Street, Bermondsey, is the first W. from Mill-pond-bridge, extending from the stairs, near \(\frac{1}{4}\) of a mile S.

Cherry - Tree-Alley, Bunhill - Row, St. Luke's,—at 118, leading to

86, Whitecross-street.

Cherry-Tree-Court, Golden-Lane, St. Luke's,—the first on the R. from Old-street leading into Hatfield-street and to 25, Goswellstreet.

Cherry - Tree - Court, Aldersgate-Street,—at 51, between Jewin-st. and Barbican, near ½ of a mile on the R. from 65, Newgate-st. along St. Martin's-le-grand.

Cherubim-Court, Angel-Alley, Bishopsgate-Without, is a few yards from behind 137, between Pleasant-court and Adam and Eve-

court.

Chester-Place, Lambeth,—is about 1 mile from Westminster-bridge on the L. or east side of the road, extending from Walcotplace to Kennington-cross.

Chester-Place, Bethnal-Green,—the first row on the L. from the E. side of the Green, leading to Green - street and the Risingsun.

Chester's Quay, Lower Thames-Street, — the second W. from Tower-hill, and near † of a mile E. from London-bridge.

Chester-Street, Lambeth,—at the Noend of Chester - place, leading across White-hart-fields to Ken-

nington-lane.

Chester-Street, Grosvenor-Place, the third on the R. about 4 of a mile from Hyde-park-corner towards Pimlico.

Chesterfield-House, South-Audley-Street,—is near ½ a mile on the L. from 261, Oxford-street, and by the W. end of Curzon-street, May-fair.

Chesterfield-Street, Charles-Street, Berkeley - Square, —- at 29, the second on the L. from the Square,

leading to 14, Curzon-st.

Chesterfield-Street, Marybone,—is parallel to and between the W. ends of Weymouth-street and Great Marybone-street, extending from 7, Little Marybone-st. to 8, Westmoreland-st.

Chesterfield-Street (Little), Marybone,—is three doors S. from the last de cribed, extending from 11, Westmoreland-street to 3, Little Marybone-st.

Cheves - Court, Nightingale - Lane, Linchouse,—the first on the R. in it, from Rope-makers-fields

towards the New-cut.

Cheyne-Walk, Chelsea,—is situate on the N. side of the Thames, extending from Paradise-row, by the Hospital, towards Batterscabridge.

Chichester-Court, Chichester-Rents,
Chancery - Lane, — about the
K middle

Star-yard and Carey-st.

Chichester-Rents, Chancery-Lane,at 84, about the middle of the W. side, leading into Star-yard, and Carey-street.

Chick-Lane, Great Saffron-hill,—at 1. the first on the R. in Field-lane from Holborn-hill, leading to

West-st. and Smithfield.

Chicksand-Court, Chicksand-Street, Mile-End New-Town, -- the second on the L. in it, from 16,

High-st.

Chicksand-Street, Mile-End New-Town,---the second on the L. from 50, Whitechapel-road along Great Garden-st. extending from 16, High-st. towards Osborn-pl. Brick-lane.

Chigwell-Street, Ratcliffe-Highway,at 51, op. Cannon - st. leading

to 134 Pennington-st.

Child's-Court, Tothill-Street, Westminster,—the second on the R. about fifteen doors from Princesst. by the Abbey towards the Broad-way.

Child's-Place, Temple-Bar, - at 3, Fleet-st. three doors on the R.

from Temple-bar.

China-Court, China-Row, Lambeth-Walk,—about the middle of it,

behind China-terrace.

China-Hall, Lower Road, Deptford,is about  $\frac{1}{3}$  of a mile on the L. from Paradise-row, Rotherhithe, towards Deptford, and near 21 miles from London-bridge.

China-Row, Lambeth,-at the S. end of China-terrace, leading to

Lambeth-walk.

China - Terrace, Lambeth, -is near  $\frac{1}{2}$  a mile on the R. from Westminster - bridge by the New Chapel, opposite Moor-place.

Chimister-Alley, St. Martin's Inne. Charing-Cross, - at 45, about twelve doors S. from New-street, extending to 15, Bedfordbury.

middle of the S. side, leading to | Chirographer's-Office, Hare-Court, Temple, -at 2, the back door is op. Brick-court, Middle Templelane, a few yards on the L. from 6. Fleet-street.

> Chiswell-street, Finsbury-Square,extends from the S.W. corner of it, to Whitecross-st. where the numbers begin and end, viz. 1 and 87, is about & of a mile in length, and is continued by Beech-st. and Barbican to 77, Aldersgate-st.

Choppins-Court, Old Gravel-Lane,-The first E. parallel to part of it, from 25, eight doors N. from King-street near Wapping-st.

Christ - Church, Spitalfields, facing Union - street from 69, Bishopsgate-st. without, or fourteen doors on the L. in Church-st. from op. 42, Brick-lane.

Christ-Church, Blackfriars-Road,about of a mile on the R.

from the Bridge.

Christ - Church, Newgate - Street,

See the next article.

Christ-Church-Passage, Newgate-Street,—at 92, about the middle of the N. side.

Christ's Hospital, Newgate-Street .-at 108, op. Warwick-lane, there is another entrance op. 9, Butcherhall-lane.

Christian-Benevolence-School, by J. Kerr, Bedfordbury, —— the first house in the court at the back

of 26. Bedfordbury.

Christian-Street, St. George's in the East, --- the continuation Princes-place from the New-road, a few yards on the L. east from Wellclose-square.

Christopher - Alley, Wilson - Street, Finsbury - Square,—-at 39, the first N. parallel to Crown-street,

leading to Long-alley.

Christopher-Alley, Lambeth-Street, Goodman's Fields,-at 56, near Aylisse - street, leading to 28, Rupert-st.

Christopher-

Christopher - Court, Sun - Alley, Golden-Lane, St. Luke's,--the second on the R. from Goldenlane, towards Red-lion-market and Whitecross-st.

Christopher-Court, St. Martin's-le-Grand, - at 21, about twelve doors on the L. from 66. New-

gate-st.

Christopher-Court, Brick-Lane, St. Luke's,-at 20, nearly op. Rosestreet, about f of a mile on the L. from 103, Old-street.

Christopher-Court, Tower-Hill, on the E. side, seven doors from Iron-

gate, St. Catherine's.

Christopher-Court, Blue-Anchor-Yard, Rosemary - Lane, - two doors on the R. from 18, Rosemary-lane.

Christopher's Inn, Bermondsey-St. at 35, being that number of houses

on the L. from Tooley-st.

Christopher - Row, Union - Street, East-lane, Walworth,—the second on the L. from Richmond-place, towards Locks-fields.

Christ pher-Street, Hatton-Garden, Holbern,—the N. continuation of it, extending from Hattonwall to Back-lane.

Finsbury -Christopher – Street, Square,—at 27, the N.E. corner leading into Wilson-st.

Christopher-atreet (New), the continuation of the last from Wilson-

Christopher-Street, Bethnal-Green, -the continuation of Turville-st. on the R. from 37, Church-st. leading to Nelson-st. Mount-st. and Virginia-row, behind Shoreditch-church.

Church-Alley, Aldermanbury, at 19, about the middle of the E. side, leading to 70, Basinghall-st.

Church - Alley, Ironmonger - Lane, Cheapside,—is eight doors on the R. from 90, Cheapside, leading into the Old Jewry.

Church-Alley, Tooley-Street, - at 247, six doors on the R. from

London-bridge.

Church-Court, Little Chapel-Street, Westminster,—at the W. end of it, between Gardener's-lane and New-court, op. the alms-houses.

Church - Court, Strand, - at 466, near Charing-cross, leading into

St. Martin's church-yard.

Church-Court, Walbrook,—between numbers 5 and 6, six doors on the from the Mansion - house towards Cannon-street.

Church-Court, Friday-Street,-three doors on the R. from 36, Cheap.

Church-Court, Clement's-Lane, -at 25, by the church, four doors on the R. from 53, Cannon-st.

Church-Court, Lothbury, - on the N. side the Bank of England and by the church, adjoining Token-

house-yard.

Church-Court, Wapping, -- at the N. end of Maiden-head-court by Wapping-church, entering by

101, Wapping-st.

Church - Entry, Shoemakers - Row, Blackfriars.—the second on the R. from Broadway, leading into Ircland-yard and St. Andrew's hill. Church-Gardens, Well-Alley, Wap-

ping, --- the continuation of it

from 110, Wapping-st.

Church-Hill, St. Pancras,—on the E. side of the church, about 1 of a mile on the R. from Battle-bridge, Pentonville, it leads to Back-lane.

Church - Hill, St. Andrew's Hill, Blackfriars,-at 29, a few yards on the R. from Earl-st. and the W. end of Upper Thames-st.

Church - Lane, Dyot - Street, Giles's,-the first on the L. from 26, Broad-st. leading into Churchstreet, Bainbridge-street, and Oxford-st.

Church-Lane, Strand, —— at 456, about thirty doors on the L. from

Charing-

Charing-cross, leading to Vinestreet and Chandos-st.

Church-Lane, Whitechapel, — the continuation of Church-st. from 71, on the W. side the church, leading to 65, Cable-st. op. Well-close-sq. about ½ a mile in length. The end next Cable-st. is called Back Church-lane.

Church - Lane, Limehouse, —-commences at 70, Ropemakers-fields, the first W. parallel to 3, Colt-st. leading towards the church.

Church-Lane, Newington-Butts,—
is op. the church in the High-st.
or road, about ½ of a mile on the
L. south from the Elephant and
Castle, leading to Hampton-st.

Church - Passage, New Compton -Street, St. Giles's,—at 19, the first on both the R. and L. from Broad-st. extending from the Church-yard to Monmouth - st. op. White Lion-st. Seven-Dials.

Church-Passage, Covent-Garden, on the W. side branching to 30, Bedford-st. to 30, Henrietta-st.

and to 7, King-st.

Church - Passage, Piccadilly, — at 200, by St. James's Church, about & of a mile on the L. from the Haymarket, leading to 40, Jermynstreet.

Church - Passage, Upper Thames-Street,—at 218, on the W. side St. Bennet's Hill, dof a mile on the L. from Blackfriars-bridge,

Church - Place, Church - Street, Whitechapel,—is the first on the L. a few yards from the W. side the church, towards the Commercial-road.

Church - Place, — Hampton - Street, Newington or Walworth, — at 18, the first on the R. from Walworth High-st. leading to Newington-church.

Church-Road, St. George's in the East,—at the E. end of Lower Cornwall-st. Back-lane, extending from King David's Fort, towards the Half-way-house, Commercial-road.

Church-Row, St. Pancras,—at the N. end of Pancras-pl. about  $\frac{1}{3}$  of a mile on the R. from Battle-bridge, Pentonville.

Church-Row, St. Luke's, —- three doors on the R. in Wenlock-st. from 37, Ironmonger-row on the

E. side the church, Old-st.

Church-Row, Church-Street, Bethnal - Green, — at 106, by the turnpike, about ½ a mile on the R. from 65, Shoreditch, leading to 41, Hare-st. about ¼ of a mile in length.

Church-Row, Aldgate High-street, a few yards on the L. from Leadenhall-st. leading round the church from the S. side to Hounds-

ditch.

Church-Row, Fenchurch-Street, at 66, a few doors E. from Marklane, leading by the East-Indiawarehouse to 43, Crutched-friars.

Church-Row, Stepney-Church-Yd.—
is about six houses at the N.E.
corner of it; there are a few
houses on the W. side of the
church-yard, from Spring-gardenplace towards the Green, also called
by the same name.

Church-Row, Limehouse,—the continuation of Church-lane from 70, Ropemakers-fields to the Commercial-road on the W. side of

the church.

Church-Row, Newington,—extends from the church to Kennington-lane on the W. side of the road, about \(\frac{1}{3}\) of a mile on the R. from the Elephant and Castle.

Church-Row, Horselydown, — on the E. side of St. John's Church, extending from Fair - street to

Charles-st.

Church-Row, Whitechapel. See Church-Street.

Church-Stairs, Rotherhithe,—nearly facing

facing the E. end of the church, ! about 14 mile E.of London-bridge.

Church - Street, St. Giles's, --- the second on the R. in Bainbridge-st. about six doors from Oxford-stleading into Church-lane and Dvot-st.

Church-Street, Dean-Street, Soho,-is parallel to and between Compton-st. and King-st. extending from the church to Moor-st. it is continued by Monmouth-st.

Broad-st. St. Giles's.

Church-Street, Paddington,-about 3 of a mile on the L. from Tyburnturnpike, extending from the Edgware - road to Paddingtongreen.

Church-Street, Borough,—is near 1/2 a mile on the L. from Londonextending from George's church to White-st. on the L. and to Kent-st. on the R.

Church - Street, Millbank - Street, Westminster,—at 52, on the R. near  $\frac{1}{4}$  of a mile S. from the Abbey, leading to St. John's

Church.

Church-Street, Bethnal-Green,-at 61, Shoreditch, near the turnpike, here the numbers begin and end, viz. 1, and 192, it extends to the turnpike Bethnal - green - road, about 1 of a mile in length.

Church - Street, Mile - End New-Town,—is somewhat parallel to part of the N. side of Whitechapelroad, viz. from 50 to 94, it extends from Baker's-row to High-st. and is continued by Well-st. and Montague-st. to 55, Brick-lane.

Church-Street, Spitalfields,—op. 41, Brick-lane, the fifth on the L. from 71, Whitechapel, is continued by Paternoster-row Union - st. to 69, Bishopsgate without.

Church-Street, Minories, --- at 26, the first on the L. from Aldgate, leading to Haydon-square.

Church-Street, Whitechapel -at 71, the first W. from the church, extending to Goodman's stile, and is continued by Church-lane and Commercial-road.

Church-Street, Wapping, - at 98, on the W. side of the church, and E. side the London-dock, extend-

ing to Greenbank.

Church-Street, Lambeth, ---- facing the Stags, about 4 of a mile on the R. from Westminster-bridge, extending from Pratt-st. to the church, about 1 of a mile in length.

Church-Street, Blackfriars-Road,the second on the L. about 🕹 of a mile from Blackfriars bridge, towards the obelisk, op.

Christ-Church.

Church-Street, St. Saviour's, Southwark,—the second on the R. in York-st. from 276, High-st. Bonear London - bridge, leading towards the Thames.

Church-Street, Horselydown, - On the S. side St. John's Church the bottom of Tooley-st. extending from Artillery-lane, to Russell-st. Bermondsey.

Church-street, Rotherhithe,-is on the S. side the church, leading to the Lower-road to Deptford.

Church-Street, Walworth or Newington,—the first W. parallel to the Walworth High-st. or road. extending from Amelia-st. to Manor-place, about 1/2 a mile on the R. from the Elephant and Castle.

Church-Terrace, St. Pancras,the end of Church-row, the church, on the road between Sommers - town and town.

Church-Way, Sommers-town, - extends from 32, Chalton-street, to the fields, near Clarendon-square or the Polygon.

Church-Yard, Harp-Alley, Fleet-

market,

market,—the first on the R. in it, from 82, Fleet-market.

Church: Yard-Court, Temple,—the first on the L. from 16, Fleet-st. op. Chancery-lane by Temple-bar.

Church-Yard-Alley, Upper Thames-Street,—at 119, four doors on the

L. from London-bridge.

Church-Yard-Row, Newington, on the S. side the Church-yard, the first turning on the R. from the church, towards Kennington. Chymister-Alley. See Chimister.

Cinnamou-Street, Wapping-Street,-is the N. parallel to part of it, viz. from 157 to 188, extending from New Market-street or from Old Gravel-lane to Prussian-island.

Circus, Royal, for Horsemanship,— Blackfriars-road, is nearly facing the Obelisk, about  $\frac{1}{2}$  of a mile on the R. from Blackfriars-bridge.

Circus, Minories, — at 91, about three doors on the L. from Tower-

hill.

Circus-Street, Cumberland - Place, New-Road, Marybone,—the first on the R. east from the turnpike, by the Yorkshire Stingo, extendto York-st.

City Barge-Houses, Bishops-Walk, Lambeth,—situate near \(\frac{1}{4}\) of a mile above Westminster-bridge,

City-Chambers (New), Bishopsgatest.—at 122, by the Londontavern, three doors on the L. north from Cornhill.

City-Chambers (Old), Bishopsgate-Street,—at 24, op. Threadneedle-

street

City - Dispensary, Grocer's Hall-Court,—at 10, seven doors on the L. from 36, in the Poultry.

City-Gardens, City-Road,—on the N. side, behind Anderson's buildings by the turnpike, about  $\frac{7}{3}$  of a mile on the R. from Finsbury-square, and  $\frac{7}{3}$  on the L. from the Angel, Islington.

City-Garden-Row, City-Gardens,-

extends from the City-road by the turnpike to the gardens. See the last.

City-Land Coal-Meter's Office,—at 8, Little Knight-Rider-st.

Ditto,—at 21, Garlick-Hill, three doors on the R. from 190, Upper Thames-street.

City of London-Tavern, Bishopsgate-Street,—about twelve or fourteen doors on the R. from Leadenhallst. and op. Threadneedle-st.

City-Lying-in-Hospital, City-Road,is a little more than \( \frac{1}{4} \) of a mile
on the L. from Finsbury-square,
at the corner of Old-st. and E.
end of St. Luke's Hospital.

City-Road, Finsbury-Square,—extends from the N.W. corner of it, to the Angel, High-st. Islington, about 1½ of a mile in length.

City-Stone-Yard, Worship-Street, the first on the L. from Paul-st.

City-Terrace, City-Road, —- forms part of the N. side of it, near ½ a mile on the R. from Finsbury-sq. op. Fountain-place.

Clack's - Buildings, Hoxton. Sec

Mount-Pleasant.

Clare-Court, Clare-Market, at 104, Drury-lane, leading to Whitehorse-yard and 20, Blackmore-st.

Clare-Hall-row, Stepney-Green,—
on the W. side, by the Charityschool, opposite the Mulberry-tree,
about \( \frac{1}{3} \) of a mile on the R. from
Mile-end.

Clare-Market, Lincoln's-Inn-Fields,at the S. W. corner, near the N. end of Newcastle-st. from 309,

in the Strand.

Clare-Street, Clare - Market, -- on the W. side of it, extending to Stanhope-st. and continued by Blackmore-st. to 100, Drury-lane.

Clarendon-Place, Sommers-Town,about the middle of the W. side of Clarendon-square, op. 12, in the Polygon, leading towards Camden-town.

Clarendon-

Clarendon-Square, Sommers-Town, - Clarke's Court, Jacob-Street, Dockthe square which encloses the Polygon, at the W. end of Phonix-st. from the Crescent, or second on the L. along Chalton-st. from the New-road.

Clarendon-Street, Sommers-Town,the W. continuation of the S. side

of the square.

Clarence-House Academy, Wilderness-Row, Chelsea, -the fourth house on the R. from Royal Hospital-row, about 1 mile on the L. from Buckingham-gate.

Clarence-Passage, St. Pancras, -by the Duke of Clarence, N. side Small-pox-Hospital, Battle-bridge, leading to Vernon's buildings.

Clarence-Place, Pentonville, -is part of the S. side of the road near Battle-bridge, about 3 of a mile on the L. from the Angel, Islington.

Clarence-Place, Hackney-Road, is part of the E. side of it, extending from Crabtree-row to the Crescent opposite Union-st, about do of a mile on the R. from Shoreditch-church.

Clarence-Place, Borough-Road, St. George's Fields, -is part of the S. side, commencing near the King's Bench, on the L. leading

towards the obelisk.

Clarence-Street, Rotherhithe, -- at 303, about 4 of a mile on the R.

below the church.

Clarges-Street, Piccadilly,—is about 4 a mile on the R. from the Haymarket, between Bolton-st. and Half-Moon-st. leading into Curzon-st.

Clarke's Buildings, Snow-Hill,—at 52, the first W. from the Saracen's

Head-inn.

Clarke's Court, Vine-street, Hatton-Wall,—the first on the L. from Hatton-wall, or from 76, the corner of Saffron-hill; also the third on the R. from Clerkenwell. green, entering by Mutton-lane.

Head,—the second on the R. from Mill-st. near the bridge.

Clarke's Mews, Beaumont - Street, Marybone, - at 2, three doors

from 16, Weymouth-st.

Clarke's Orchard, Rotherhithe, -at 355, between Queen-street and Princes-street, leading to the E. end of Paradise-st. and the Lower Road to Deptford.

Clarke-Street, Clerkenwell, --- the first W. parallel to Goswell-st. near 113, extending from Allen-st.

to Little Sutton-st.

Clarke's Terrace. Cannon-Street-Road, St. George's in the East,is part of the E. side of it, extending from the turnpike by Cannon-street to Mr. Lindall's chapel.

Durweston - Street, Clay - Street, Marybone,—at 16, the second on the L. from Baker-street, extend-

ing to Dorset-st.

Clayton-Place, Kennington,-forms a part of the W. side the main road by the two - mile stone from Cornhill, extending from Mansion-house-row, to White-hart row.

Clayton-Street, Kennington, --- the second on the L. from the Horns towards Kennington-cross, leading

to the Oval.

Clayton - Street (Little), - the first on the right in the last, from Kennington-green towards the Oval.

Cleaver-Court, Great Ayliffe-Street, Goodman's Fields,-at 39, about the middle of the N. side.

the next.

Cleaver's Rents, Great Ayliffe-Street, Goodman's Fields, --- at 29, the first on the L. from Somerset-st. Whitechapel.

Cleaver - Street, Princes - Square, Kennington,--is the continuation of the S. side of it, leading to Kennington-cross, behind the White Hart.

St. Clement's Church, Strand,—a few doors W. from Temple-bar, nearly in the middle of the street.

St. Clement's Church, Clement's Lane,—about three doors on the R. from 53, Cannon-street.

Clement's Court, Carey-Street, Lincoln's-Inn-Fields,—at 23, ½ of a mile on the L. from 99, Chancerylane.

Clement's Court, Milk-Street, Cheapside,—at 22, the second on the L. from 116, Cheapside, leading

to 12, Wood-st.

Openent's Inn, Strand,—entrance op. the N. side St. Clement's church, a few doors on the R. from Temple-bar, leading to Newinn.

Clement's Inn-Passage, Clement's Inn,—the continuation of the N. E. side of it, to Haughton-

st. and Clare-market.

Clement's Lane, Strand,—a few doors on the R. from Templebar, facing the N. side St. Clement's Church, leading to Claremarket.

Clement's Lane, Lombard-Street, at 28, the first on the L. from Gracechurch-st. leading to 54,

Cannon-st.

Clerks of Essoin's Office, Elm-Court, Temple,—at the S. W. corner of it, entrance by the second on the L. in Middle Templelane, from 6, Fleet-street.

Clerks-Hall, Wood-Street, Cheapside,—at 85, the corner of Silverstreet, about \frac{1}{5} of a mile on the

L. from 123, Cheapside.

Clerkenwell-Close, Clerkenwell, on the W. side the church, it is continued by Bridewell - walk and Rosamond-st. to Spa-fields, leading towards Islington.

Clerkenwell-Green, Clerkenwell, the open space on the S. side of the church; by the Session's house; about  $\frac{3}{8}$  of a mile N. from Smithfield.

Clerkenwell-Workhouse, Coppice-Row,—is about 4 of a mile on the L. from the Session's house or Green, towards Pentonville.

Cleveland-Court, St. James's Palace,at 33, eight doors on the L.

from 67, St. James's st.

Cleveland-Mews, Cleveland - Street, Fitzroy-Square,—at 16, leading into Russell-mews and Howlandstreet.

Cleveland-Row, St. James's,—the W. continuation of Pall-mall, fronting the Palace, extending from St. James's st. to the Stable-yard.

Cleveland-Square, St. James's,—is at the West end of the row last

described.

Cleveland-Street, Fitzroy-Square,—on the W. side of it, extending from Queen Ann-street, East, to Carburton-street, it is continued by Buckingham-place to the Newroad.

Cleveland-Yard, King-Street, St. James's,—the first on the L. from

St. James's-sq.

Clifford's Inn, Fleet-Street,—behind 187, by St. Dunstan's church, leading into Fetter-lane on the R. and to Serjeant's Inn and Chancery-lane on the L.

Clifford's Inn-Gardens,—on the N. side the Inn. See the last

described.

Clifford's Inn-Passage, Fleet-Street, at 187, by St. Dunstan's church,

leading to Clifford's Inn.

Clifford - Row, Queen - Street, Chelsea,—the second on the L. from the watch-house towards Pimlico, and nearly op. Ranelaghwalk, it leads towards the Five Fields.

Clifford-Street, New Bond-Street,at 14, the second on the R. 3 of

a mile

a mile from 57, Piccadilly, leading to Saville-row and Old Burlington-st.

Clifton-Street, Worship-Street, Finsbury,—the first E. parallel to Wil-

son-st. op. Worship-sq.

Clink-Street, Borough,—is parallel to the Thames, N. side St. Saviour's church, extending from St. Mary-Overy's dock to Bank-end, it is continued by Bank-side and Willow-st. to Blackfriars-bridge.

Clipstone - Street, Great Portland-Street, Marybone,—at 64, about 3 of a mile on the R. from 101, Oxford-St. along John-st. leading to Cleveland-st. opposite London-

st. Fitzroy-sq.

Cloak-Lane, Dowgate-Hill,—the second on the R. from the Mansion-house, down Walbrook, it is continued by St. Thomas Apostle to 67, Queen-st. Cheapside.

Cloisters or Cloysters (Great), Westminster,—on the S. side the abbey, entrance at the S.E. corner of

Dean's yard.

Cloisters (Little), Ditto, Dean's Yard, — entrance a few yards S. from the last.

Cloisters, St. Bartholomew's Hospital,—at the S. corner, entrance by 19, Giltspur-st. Smithfield, leading to Little-Britain.

Cloisters (Little), Ditto,—entrance

at 41, Smithfield.

Cloisters, St. Catherine's,—entrance the first on the L. in St. Catherine's st. from Tower-hill, is situate on the N. side the church.

Cloth-Fair, West Smithfield,—at 60, on the E. side the market by Longlane, extending to King-st. it is continued by Middle-st. to 126, Aldersgate-st.

Clothes-Exchange, Rosemary-Lane, at 3, a few doors on the R. east from Queen-st. also the opside of the st. two doors E, from

Princes-st.

Piccadilly, Clothes Exchange (Back),—behind 7, Rosemary-lane, four doors E. from the last.

Clothworkers-Hall, Mincing-Lane,is the first house on the L. from

42, Fenchurch-st.

Clouder's Wharf, Horselydown,—
the first E. from Pickle-herringstairs, about \( \frac{3}{8} \) of a mile from
London-bridge.

Club-Row, Church-Street, Bethnal-Green,—at 171, the third on the R. from 65, Shoreditch, extend-

ing to Sclater-st.

Coachmaker's-Hall, Noble-Street,at 14, about & of a mile on the R.

from 117, Cheapside.

Coad's Row, Bridge-Road, Lambeth,—about six houses on the Ladjoining the artificial stone-gallery by Westminster-bridge.

Coal - Exchange, Lower Thames-Street,—at 93, nearly op. Billingsgate, about  $\frac{1}{6}$  of a mile on the L. below London-bridge.

Coal-Harbour. See Cole-Harbour. Coal-Meter's Office for Westminster,

Northumberland-Street, Strand,—at 7, about twelve doors on the L. from 5, in the Strand, near Charing-cross.

Coal - Meter's (Land) Office for the City,—at 8, Knight-riderst. and 21, Garlick-hill.

Coal-Yard, Drury-Lane,—at 158, leading to Smart's buildings and 184, Holborn.

Cob's Court, Broadway, Blackfriars,—about eight doors on the L. from 3, Ludgate-st. along Pilgrim-court, leading into Shoemakers-row.

Cob's Yard, Petticoat-Lane,—the second on the R. north, a few doors from Wentworth-st. leading into

Cox's-sq.

Cobbett's Register Office, Bridges-Street, Covent - Garden,—at 10, three doors from York-st. nearly op. Drury-lane theatre.

L Cobley's

Cobley's Court, Essex-Street, Whitechapel,—the third on the L. five doors from 107, Wentworth-st. towards 105, Whitechapel, it is nearly op. Essex-Court.

Cock-Alley, Moor-Lane. See Harts-

horn-Alley.

Cock-Alley, Shoreditch,—at 75, the second on the R. north from the turnpike, leading into Cock-lane, and Old Nicol-street, Bethnalgreen.

Cock-Alley, Upper East Smithfield,—
is op. 94, about  $\frac{1}{8}$  of a mile on the
L. from Tower-hill, leading to

Cartwright-sq.

Cock-Court, Broad-Streef, Golden-Square,—is behind 46 to 50, extending from New-st. to Hopkinsstreet.

Cock-Court, Sharp's Alley, Cow-Cross,—the first on the L. from Duke's court, Chick-lane, leading towards Cow-cross.

Cock - Court, Tottenham - Court -Road,—at 11, a few doors on the

L. from Oxford-st.

Cock-Court, Snow-Hill,—at 75 and 78, a few doors on the L. east from Fleet-market.

Cock-Court, St. Martin's-le-Grand,at 26, seven doors on the L. from

66, Newgate-st.

Cock and Crown-Court, Aldersgate-Street,—at 21, about eight doors on the L. north of Falcon-sq.

Cock-Court, Philip-Lane, Wood-Street,—seven doors on the L. from 22, Addle - street, Aldermanbury.

Cock-Court, Ludgate-Hill,—at 19, op. the Old Bailey, leading into

Broadway, Blackfriars.

- Cock Court, Turnmill Street, Clerkenwell,—nearly op. the Roe-buck, the fourth on the L. from the Sessions-house, towards Smithfield.
- Cock-Court, Norton Falgate, -at 31, op. White-lion-st, about 4 of a

mile on the L. north from Bishops-gate-church.

Cock-Court, Jewry-Street, Aldgate,seven doors on the R. from Aldgate High-st. nearly op. Georgestreet.

Cock - Court, Haymarket. See

Cock-Yard.

Cock-Hill, Auchor - Street, Spitalfields,—the first on the R. from 53, Shoreditch, leading into Webb-sq.

Cock-Hill, New-Street, Bishopsgate,at the E. end of it, from 30, Bishopsgate-without, leading to

Catherine-wheel-alley.

Cock-Hill, Rateliffe,—the E. continuation of Shadwell High-st. extending from the Cock to Broad-st.

Cock and Hoop - Yard, Houndsditch,—at 138, op. Duke-st. about for a mile on the L. from op.

Bishopsgate-church.

Cock-Inn, Leadenhall-Street,—at 51, op. Cree-church-lane, about  $\frac{1}{3}$  of a mile on the R. from Cornhill.

Cock-Inn, Haymarket,—-at 63, about the middle of the W. side,

op. ames-st.

Cock-Lane, Giltspur - Street,—the first on the L. from Newgate-st. towards Smithfield, leading to 68, Snow-hill.

Cock-Lane, Shoreditch,—is behind 65, by the turnpike, extending from Church-st. to Castle-st. behind Shoreditch-church.

Cock-Pit-Alley, Drury - Lane,—at 135, about the middle of the E. side, leading into Great Wild-st. Lincoln's-inn-fields.

Cock-Pit-Court, Popping's - Court, Fleet-Street,—the second on the L. in it from 111, Fleet-st.

Cock-Pit-Yard(Great), James-Street, Bedford-Row, — the first E. parallel to it, from 1 to 16, extending from the King's road to Little James-st. CockCock-Pit-Yard (Little), Ditto, -at the S. end of the last, back of 1,

lames-st.

Cockspur-Street, Charing-Cross,the W. continuation of it from the Strand, extending from the King's Mews to the Haymarket.

Cock - Yard, Haymarket, --63, near the middle of the W.

side.

Coffee-House-Alley, Upper Thames-Street,-at 56, leading to Queenhithe, about 3 of a mile from either Blackfriars or Londonbridge.

Coffee-House - Walk and Gardens,

See Bacchus.

Cohen's Rents, Mill-Yard, Goodman's - Fields,—at 10, about the middle of the E. side of it.

Colchester-Street, Crutched-Friars,is on the N. side of Great Towerhill, about six doors on the L. Savage - gardens from 21, Crutched-friars, leading Cooper's Row.

Colchester-Street, Red Lion-Street, Whitechapel,-at 29, about eight doors on the L. from 32, Whitechapel High-street, leading into

Church-st. or lane.

Coldbath-Fields, Clerkenwell, -- on the N. side towards Pentonville, by the House of Correction.

Coldbath-Square, Coldbath-Fields,situate between Coppice-row and Great Warner-st. facing the House of Correction.

Cole's Buildings, Long-Lane, West Smithfield, - on the N. side, four doors W. from Charter-

house-street.

Cole-Stairs, Shadwell,-at the bottom of Gold's hill, about two miles below London-bridge, by the line of the river.

Cole's Wharf, Horselydown, New-Stairs,—is on the W. side of St. Saviour's dock, near the bottom of Shad-Thames, about 3 of a mile E. from London-bridge.

Colebrook - Place, Hoxton, ---- the fifth on the L. about 4 of a mile from Old-st. road, near Turner's square, and op. the Hare publichouse.

Colebrook-Square, Hoxton, --- the first on the L. north from Gloucester-st. in Hoxton-town, near

the last.

Cole-Harbour, Hackney-Road,--is about 3 of a mile on the L. from Shoreditch-church, a few houses on the N. side the road, adjoining Alport's nursery.

Cole-Harbour, Blackwall, -extends from the Dock-bason towards the Marsh-wall on the side of the

Thames.

Cole-Harbour-Lane, Upper Thames-Street,—op. 150, about <sup>1</sup>/<sub>7</sub> of a mile on the L. from London-

bridge.

Cole-Harbour - Place, White Bear-Yard, Kent-Street, Borough,-a few yards from 270, Kent-street, leading to Swan-yard and the Borough.

Cole-Harbour-Stairs, Upper Thames-Street,—the bottom of Cole-harbour-lane from op. 150, Thamesst. about † of a mile W. from London-bridge.

Cole-Harbour-Street, Hackney-Rd.is op. Cole-Harbour, lately called Bath-st.

Coleman's Buildings, Coleman-Street,-at 71, six doors on the L. from London-wall.

Coleman - Court, Coleman-Street, Bunhill-Row.—is the first on the L. a few yards from 84, Bunhillrow.

Coleman's Court, Castle-Street, Borough,-at 31, near the W. end, by Potts's Vinegar-ground.

Coleman's Court, Castle-Lane, Borough,—the first on the R. a few doors from Castle-st. See the last. ColemanColeman - Place, Rateliffe - Row, | College-Street(Little), Westminster, -City-Road,—is about the middle of the S. side of it, near the N. end of Ironmongers - row, from 97, Old-st. by the Church.

Coleman-Place, Coleman-Street, Bunhill-Row,—-the first on the R. a few yards from 45, Banner-st.

St. Luke's.

Coleman Street, Bunhill-Row,—at 83, about  $\frac{1}{4}$  of a mile on the L. from 63, Chiswell-st. leading to 45. Banner-st.

Coleman-Street (Lower),—is the end of the last, next Bunhill-

row.

Coleman-Street, Lothbury,—the N. continuation of the Old Jewry from Cheapside, bearing to the R. extending to 53, Fore-st. Cripple-

gate.

Coleman-Street, Shadwell,—the first N. parallel to Wapping-wall, extending from 150, New Gravellane, under the arch, to Statstreet.

Coleman's Yard, Bermondsey-Street,at 110, the third on the R. from the church, towards Tooley-st.

College - Alms - Houses, College -Yard, Counter-Street, Borough.

See College-Yard.

College - Court, Cow - Cross, West Smithfield,—the third on the L. from St. John's street, nearly tacing Turnmill-st.

College-Hill, Upper Thames-Street,at 181, the first E. parallel to the bottom of Queen-st. Cheapside,

from 60 to 67.

College of Physicians, Warwick -Lane,—the first on the R. a few yards from 10, Newgate-st.

College-Row, Chelsea. See Royal

Hospital-row.

College - Street, Abingdon - Street, Westminster,-at 18, the first on the R. south from the Abbey, extending to Deans-yard and Bowling-st.

at 9, in the last described, leading into Wood-st.

College-Street, Narrow-Wall, Lambeth,—about  $\frac{1}{4}$  of a mile on the L. from Westminster-bridge, towards Blackfriars, extending from op. Vine-street to King's Armsstairs.

College-Street, Tooley-Street,--at 140, about 4 of a mile on the R. from London-bridge, leading to Red-Lion-court, and 43, Bermondsey-st.

College-Yard, St. Margaret's Hill, Borough, -is on the N. side, and the first on the L. in Counter-st.

towards Borough-market.

Collet-Place, White - Horse - Street, Ratcliffe,—at the N. end of it, by the workhouse near the S. side of Stepney-church-yd.

Collier-Court, Golden-Lane, Cripplegate,—the third on the L. from Barbican, leading into Bridge-

water-gardens.

Collier-Court, Fleet-Street, Bethnal-Green,—two doors on the R. from George-st. Brick-lane, near Hanbury's brewery.

Collier's Court, Mill-Lanc, Tooley-Street,—the first on the R. from

56, Tooley-st.

Collier's Rents, White-Street, Borough,—at 23, the fifth on the L. from the back of St. George's Church.

Collier-Street, Pentonville, --- the first N. parallel to part of the High-st. or road, extending from Rodney-st. to Winchester-st.

Collin's Court, Farmer-Street, Shadwell,—at 44, the first on the L.

from 38, High-st.

Collins's Place, Poplar High-Street or Road, -is about 1/2 a mile on the L. east from the Commercialroad, a few doors below the Green-Dragon.

Collingwood - Place, Broad - Street,

Ratcliffe.

Ratcliffe,—at 102, a few doors on | Commercial-Dock. the L. from Cock-hill, and nearly op. Stone-stairs.

Collingwood-Place, Mount-Street, Bethnal-Green, - is nearly op.

Collingwood-st.

Collingwood-Street, Mount-Street, Bethnal-Green, -the third on the L. in it, from 45, Church-st. or the first on the R. from Virginiast. behind Shoreditch-church.

Collingwood-Street, City-Road,is the first N. parallel to the Cityterrace, op. Fountain-place, extending from Providence-st. or Westmoreland - place to Trafal-

gar-st.

Collingwood-Street, Christ-Church,is the S. continuation of Greenwalk to Lambeth-marsh, and the first on the R. in it from Surreychapel.

Collitch-Place. Cross-Street. Newington,—the first on the R. a few yards from the church towards

Walworth.

Colonnade, Upper Guilford-Street, Foundling-Hospital,—is the first N. parallel to part of it, extending from 12, Grenville-st. to the Mews, leading into Bernard-st.

Colour-Court, Worcester-Street, Borough,—at 14, the first on the R.

from 10, Queen-st.

Colville - Court, Charlotte - Street, Rathbone-Place, -at 17, extending to 56, John-st. three doors S. from Goodge-street, Tottenham-courtroad.

Commerce-Row, Blackfriars-Road,is part of the W. side of it, about of a mile on the R. from the bridge, nearly op. Surrey-chapel.

Commercial - Chambers, Minories, at 13, that number of doors on the

L. from Aldgate High-st.

Commercial Chronicle Newspaper-Office, Fleet-Street, — at 151, about  $\frac{1}{6}$  of a mile on the R. from Fleet-market, by Bolt-court.

See Greenland. Dock.

Commercial - Hall, Skinner - Street, Snow-Hill, -at 9, the large house. a few doors on the R. from Fleetmarket, towards Newgate-st.

Commercial - Place, Commercial -Road,—part of the S. side of it, about I of a mile on the R. east from the Half-way-house, extending from Lucas - place to Johnstreet.

Commercial-Road, Whitechapel.the E. continuation of Church-st. or lane, to the West-India-Docks and Poplar, about two miles in length.

Commercial-Road-Office, Bucklersbury,-two doors on the L. from

the Mansion-house.

Commercial-Terrace, Commercial -Road, Limehouse, -- on the S. side the road, a few doors E. of the church, by the end of Gill-st.

Commissary-General's Office, Great George-Street, Westminster,—at 35, the third door on the L. from St. James's Park, towards Westminster-bridge.

Commons, House of, Westminster,is on the S. side of Westminster-

hall, facing the abbey.

Common-Pleas, Court of, -is held at Westminster-hall, and at Guildhall, King-street, Chcapside.

Common - Pleas - Office, --- King'sbench-walk, Temple, at the bottom of Mitre-court, from 41, Fleetstreet.

Compter-Court, Poultry,—at 30, a few doors on the R. from the Mansion-house, towards Cheapside, leading to the Compter.

Compton-Passage, Compton-Street, Clerkenwell,—the first on the R. from 198, St. John's street, leading

to Allen-st.

Compton-Street, Clerkenwell,—at 198, St. John's street, about 🗄 of a mile on the R. from Smithfield, extending Compton-Street (New), Broad-Street, St. Giles's,—is the first from the church, and first W. from Monmouth-street, extending to Crown-st.

Compton-Street (Little,)-the W. continuation of the last, from Crown-st. to Greek-st. Soho-sq.

Compton-Street (Old), the W. continuation of the last, from Greekst. to Princes-st. total length about of a mile.

Compton-Street, Bloomsbury.

Bury-Street.

Conduit-Court, Long-Acre, -at 17, near the W. end, leading to Hartst. Covent-garden.

Conduit-Street, Hanover-Square, extends from 100, Swallow-st. to

22, New Bond-st.

Connaught-Place, Edgeware-Road,a few yards on the L. from Tyburn-turnpike.

Constable-Row. See Five Ditto.

Constable's-Wharf, Horselydown,is the second E. from George's stairs, nearly facing Thomas-st. near 4 of a mile below Londonbridge.

Constitution-Hill, Green-Park, -the road rising between St. James's park and Hyde-park-corner.

Constitution-Row, Gray's Inn-Lane,on the E. side, about 3 of a mile on the R. from Holborn.

Contentment-Row, Hoxton,-N. continuation of Gloucesterterrace, op. Brit's buildings, about of a mile on the R. from Oldstreet-road, along Pitfield-st. and Haberdashers-walk.

Conway - Court, Paradise - Street, Marybone, — is between Paradise-street, and 49, Paddington-st. extending from Graftonst. to Burying-ground-passage.

Conway - Mews, Conway - Street, Fitzroy-Square, — at the S. end

by London-st.

extending to 107, Goswell-street. | Conway-Street, Fitzroy-Square,-at the S. W. corner, extending to 26. London-st.

Conway-Street (Upper), Fitzroy-Sq.at the N. W. corner of it, op. the last, extending to the New-road, and is the second on the L. in it from Tottenham-court-road.

Cook's Alms-Houses, Spring-Street, Shadwell,—is by 30, in the said street, on the S. side of Shadwell-

church-yard.

Cook's (Captain) Alms - Houses, Mile-End,—is about 2½ miles on the L. from Aldgate-pump, op. York-pl.

Cook's Buildings, Stoney-Lane, Gravel-Lane, Houndsditch,—the last but one on the L. in it, near Pet-

ticoat-lane.

Cook's Court, Primrose-street, Bishopsgate-without, -at 15, a few doors on the R. from 110, Bishopsgate, leading into Long-alley.

Cook's-Court, Carey-Street, Chancery-Lane,-at 36, the second on the R. from 99, Chancery-lane, leading to 11, Searl-st.

Cook's Passage, North - Row. Park-Lane,—at 12, a few yards on the L. from Park-st. towards Park-lane.

Cook's Row, St. Pancras,—is about fourteen doors N. from the church, on the R. towards Camden-town.

Cook's Wharf, Shadwell,—at the bottom of Gold's hill, about 2 miles below London-bridge, by the line of the river.

Coopers Alms-Houses. See Coopers-

Square.

Coopers Court, Great Windmill-Street, Haymarket,—at 10, the first on the R. from Piccadilly.

Coopers-Court, Portpool-Lane,—at 27, the first on the L. three doors from 64, Leather-lane, Holborn.

Coopers-Court, Steward-Street, Goswell-Street,-is three doors on the R. from 30, Brick-lane, St. Luke's. CoopersCoopers-Court, White-Cross-Street, St. Luke's-at 83, about twelve doors on the R. from Chiswellst. towards Old-st.

Coopers-Court, Blue-Anchor-Yard, Rosemary-Lane,—the last on the L. from 48, Rosemary-lane, and on the N. side New Martin-st. from 97, Upper East-Smithfield.

Coopers-Gardens, Hackney-Road,the second on the R. a few doors from Shoreditch-church, towards

Hackney.

Cooper's Hall, Basinghall-Street,at 71, about the middle of the W. side, adjoining the church.

Coopers-Place, Little York-Place, New-Road, Marybone,—is three doors on the L. from Great Quebecst. at the back of 9, Salisburyplace.

Coopers-Rents, St. Catherine's Square, Tower-Hill,—on the N.E. corner of it, entrance op. St. Catherine's

stairs.

Coopers-Row, Crutched-Friars,-the third on the R. in it, from 64, Mark-lane, extending to Great Tower-hill.

Coopers - Square, School - House -Lane, Ratcliffe,—is a few doors on the R. from Cockhill-towards Brook-st.

Coopers - Street, Orchard - Street, Westminster,—at 29, extending to 3, Dacre-st, a few doors W. from

New Tothill-st.

Copenhagen-Place, Limehouse,on the N. side of the New Cut, the entrance by the first on the R. in Salmon-lane, from the Commercial-road, towards Stepney.

Copper's Wharf,—the bottom of Salisbury-street or Cecil-st. from

77, Strand.

Copper - Wharf, Upper Thames-Street,—at 12, between Aderson's and Carron-wharf, about 5 of a mile E. from Blackfriars-bridge.

Coppice-Row, Clerkenwell,—

tends from Ray-st. at the N. W. corner of the Green, by the Sessions - house to Coldbath - fields, near the House of Correction.

Copthall - Buildings, Throgmorton-Street, - is the continuation of Copthall-chambers and court, ex-

tending to Bell-alley.

Copthall-Chambers, Throgmorton-Street,-is the continuation of Copthall-court, towards Bell-alley

and Moorfields.

Copthall-Court, Throgmorton-St.at 30, about ten doors on the L. from the N. E. corner of the Bank, leading towards Bell-alley and Moorfields.

Coram-Place, Little Coram-Street, Russel-Square,—the first on the R. from 54, Great Coram-street,

leading to Russel-place.

Coram-Street (Great), Brunswick-Square, -extends from the N. W. corner of it, to Wooburn-place. Russel-square.

Coram-Street (Little),—the first E. parallel to Wooburn-pl. extending from 54, Great Coram-st. to 10,

Tavistock-pl.

Corbets-Court, Gracechurch-Street,about seven doors on the R. from Cornhill, towards London-bridge.

Corbets-Court, Brown's Lanc, Spitalfields,-at 36, the third on the R. from op. 55, Brick-lane, it is continued by Grey-eagle-st.

Corbets-Court, Vine-Street. Spitalfields,-at 11, leading into the

last described.

Corder's Wharf, Horselydown,—the second E. from Pickle-herringstairs, about 3 of a mile from London-bridge.

Cordwainers - Charity-School, Old Change,—the corner of Watlingst. by St. Paul's Church-yard."

Cordwainers-Hall, Great Distaff-Lane, -at 16, four doors W. from 21, Friday-st. Cheapside.

Cordwells-Court, Marybone-Street, Piccadilly, end of Air-st.

Cork-Mews, Cork-Street,-at 12, five doors on the L. from Vigo-Lane.

Cork-Street, New Bond-Street,—the first E. parallel to part of it, extending from Vigo-lane to 13. Clifford-st.

Corn-Exchange (New), Mark-Lane,at 34, about eight doors on the L. from 68, Great Tower-st.

Corn-Exchange (Old), Mark-Lane,is opposite the last described.

Cornbury-Place, Kent-Road,—is a part of the S. W. side of it, extending from Swan-pl. to Ortfordrow, about # of a mile on the R. below the Bricklayers-arms.

Cornhill,—extends from the Mansion-house to Leadenhall-st, and 124, Bishopsgate-st. and is about

of a mile in length.

Cornycap-Alley, Bankside, Southwark,—the second on the L. west from Thames-st. towards Blackfriars-bridge.

Cornwall-Street, St. George's in the East,—the first N. parallel to Back-lane, a few yards behind Bath-terrace, near Cannon-streetturnpike.

Cornwall-Street (Lower), the E. end of the last, extending from Charles-st. to King David's Fort.

Corporation for working Mines in Scotland,—Office at the Sun Fire-Office, Cornhill.

Corporation - Court, Corporation row, Clerkenwell, -- is four or five doors on the L. in it, from the N. end of St. John's st.

Corporation-Lane, Corporation-Row, Clerkenwell.—is part of the W. end of it, by Rosamond-st.

Corporation-Row, St. John's Street, Clerkenwell,—at the N. end of it, being the last on the L. from Smithfield, it extends to Rosamondstreet.

Piccadilly, at 11, op. the N. Cottage-Lane, Dorrins-Row, Commercial-Road,—is the first on the L. in the Commercial-road, near ‡ of a mile E. from Cannon-st. road.

Cottage-Place, Chapel-Path, Sommers-Town,—is behind 16, about ten doors on the L. from Brill-row.

Cottage-Place, Poplar, -is about 4 a mile on the R. in the East-India Dock-road, from Limehouse, on the E. side the East-India almshouses.

Cottage-Place, Lion-Street, Kent-Road,-the first on the L. five doors from the said road; also the first on the R. a few doors from Gloucester - place, Walworth.

Cottage-Row, Bermondsey New-Road,-part of the E. side of it, extending from the Bricklayersarms, towards Bermondsey-church.

Cottage - Row, Poplar, --- extends from Cottage-place to Poplar High-st. or road.

Cottons-Gardens, Old Palace-Yard. Westminster,—is nearly op. the abbey, extending towards the Thames.

Cottons-Gardens, Hackney-Road,the extremity of Providence-gardens, being the third on the L. from Shoreditch-church.

Cotton-Street, Poplar,—is the first E. parallel to Bow-lane, leading towards the East - India Dock-

Cotton's Wharf, Tooley-Street,entrance at 17, being that number of doors on the L. from Londonbridge.

Cotton Yard, Poplar High-Street or Road,—is about \( \frac{1}{2} \) a mile E. from the Commercial-road, on the L. nearly op. the Charity-school and Town-hall.

High-Street, Bo-Counter-Alley, rough,—op. 66, about tof a mile on the R. from London-bridge, leading into Counter-street.

Counter-

Counter-Street, Borough,—extends from St. Margaret's-hill to the Borough-market, about \(\frac{1}{2}\) of a mile on the R. from London-bridge.

Counting-House-Yard, Christ's Hospital,—the first on the L. in Butcherhall-lane, from 82, New-

gate-street.

County-Chronicle Newspaper-Office,-18, Warwick-square, five doors on the L. in the square, from the middle of the W. side of Warwick-lane.

County Fire-Office, - 25, Southampton-street, Strand, three doors on the R. from Covent-garden.

County-Goal (for Surrey), —is a few yards on the L. in Newington-causeway, from Stones-end, towards the Elephant and Castle.

County Herald Newspaper-Office,-18, Warwick-square. See County

Chronicle-Office.

County Newspaper-Office,—at 5, Warwick-square, being that number of doors on the R. from Warwick-lane; here advertisements are taken in for every newspaper in the United Kingdom.

County-Row, Mill-Lane, Tooley-Street,—the first on the L. from 55, Tooley-st. leading to Hays's

wharf.

County - Strect, County - Terrace, Kent-Road,—is the first N. parallel to it or behind it, from the Kent-road.

County-Terrace, Kent-Road, ---- is about i of a mile on the L. from the Elephant and Castle, opposite

Rodney's buildings.

Courier D'Angleterre Newspaper-Office,—4, Crane-court, Fleetstreet, (Mr. Harpur's) four doors on the R. from 174, Fleet-st.

Courier Newspaper-Office, Strand,at 348, about six doors E. from

Exeter-change.

Courier De Londres, Newspaper-Office, - behind 73, Great Queenst. Lincoln's-Inn-Fields, and op. Little Queen-st. from 222, High-Holborn.

Court of Delegates, Doctors-Commons,—the fifth door on the L. under the Gateway from op. 14, Great Knight-rider-st.

Court of Requests, Osborn-Street, Whitechapel, -is five doors on the R. from Whitechapel, nearly

op. the church.

Court of Requests, Castle-Street, Leicester-Square,-at 30, twelve doors on the R. from Hemmingsrow, St. Martin's lane.

Court of Requests, Vine-Street, Piccadilly,-at 21, ten doors from the W. end of Brewer-st. Golden-

square.

Court of Requests, Fullwood's Rents, Holborn,—at 13, the last house on the L. from 34, Holborn.

Court of Requests, Guildhall,—the third door on the R. from 23,

King-st. Cheapside.

Weston-Court of Request-Office, Street, Maze, Borough,—at 17, about six doors on the L. from 35, Snow's fields.

Court-Street, Whitechapel-Road, at 110, nearly op. the Londonhospital, leading to Ducking-

pond-row.

Cousin-Lane, Upper Thames-St .at 84, op. Dowgate-hill, near 4 of a mile on the L. from Londonbridge.

Covent-Garden,—the N. end of Southampton-st. from 387, Strand, or the S. end of James-st. from

43, Long-acre.

Covent-Garden-Theatre,—at the N. E. corner of Covent-garden, extending through to Bow-st. and to Hart-st. where there are other entrances.

Covent-Garden-Workhouse, -at the N. end of Norfolk-street, Middlesex-Hospital, or the S. end of Cleveland-street, Fitzroy - square, facing м

Coventry - Court, Haymarket, at 29, leading to 6, Coventrystreet.

Coventry-Place, Willow-Walk, Bermondsey,—a few houses on the L. in it, from Page's-walk towards

the Grange-road.

Coventry-Street, Haymarket, — the last on the R. from Cockspur-st. Charing-cross, extending from the E. end of Piccadilly to Princesst. Soho.

Cow - Alley, Free - School - Street, Horselydown,—at 26, near \(\frac{1}{3}\) of a mile on the L. from Londonbridge along Tooley-st. it leads into Goat-yard,

Cow-Court, Old-Street, St. Luke's,at 122, the second on the L. a few

doors from Goswell-st.

Cow-Court, Hare-Street, Bethnal-Green,-at 80, the first on the R. a few doors from 108, Brick-lane.

Cow-Court, Rotherhithe,—near 333, Rotherhithe-st. by the S. E. cor-

ner of the church-yard.

Cow-Cross, St. John's Street, West Smithfield,—at 87, the second on the L. a few doors from Smithfield, it extends to Turnmill-st. by which it is continued to Clerkenwellgreen.

Cow-Lane, West Smithfield, — at 93, the third on the L. from Newgate-st. or from the Old Bailey, leading to Snow-hill and Fleet-

marker.

Cow-Lane, New Gravel-Lane,—at 97, the second on the L. and about nine doors from 23, High-st. Shadwell, leading into Farmer-street.

Cow-Lane, Stepney,—the first N. parallel to and a few yards from the church-yard, extending from the S. end of the green, towards Rhodes's wells and Eow-common.

Cow-Lane, Rotherhithe, is between Lower Queen street and Trinityst. op. Riches Wharf, near \(\frac{1}{2}\) a mile from Greenland-dock.

Cow - Yard, Liquorpond - Street, Gray's-Inn-Lane, — op. 42, the first on the R. a few yards from 68. Gray's-inn-lane.

Cowheel-Alley, White-Cross-Street, St. Luke's,—at 168, five doors Soon the R. from Banner-st. leading

to Golden-lane.

Cowley-Street, Wood-Street, Westminster,—the second on the R. a few doors from 64, Millbankst. leading to Barton-st. and College-st.

Cowper's Court, Cornhill,-at 32,

leading to 6, Birchin-lane.

Cox's Court, Aldersgate-Street, at 160, two doors S. from Westmoreland-buildings, about \( \frac{1}{3} \) of a mile on the L. from 66, Newgatestreet.

Cox's Court, Little Britain,—the second on the L. from St. Bartholomew's hospital, towards Alders-

gate-st.

Cox's Court, Green-Walk, Christ-Church, Surrey,—the first on the L. from Holland-st. by Blackfriars-bridge, behind the Falcoa glass-manufactory.

Cox's Court, Petricoat-Lane,-nearly op. Stoney-lane, about eight doors S. from Wentworth-st. and  $\frac{1}{8}$  of a mile on the R. north from 41, Ald-

gate

Cox's Gateway, Bermondsey-Street,at 221, about the middle of the W. side.

Cox's Rents City-Road,—a few doors on the L. from the Angel,

Islington.

Cox's Square, Spitalfields,—situate behind the corner formed by Wentworth-st. and Petticoat-lane, communicating to the former by Short's street, to the latter by Cohb's yard and Fisher's alley.

Cox-Street, Tavistock-Place, Tavistock-Square,—is the E. con-

tinuation

'Con's Quay, Lower Thames-Street,at 6, the second E. from London-

bridge.

Cox's Wharf, Fountain-Court, Cecil-Street, Strand, - beween Browning's and Winckworth's Whart's, about 1 of a mile W. from Somerset-house.

Crabtree - Row, Hackney - Road, Bethnal-Green,—the third on the R. about ; of a mile from Shoreditch-church, op. Union-st. extending to the Birdcage-walk.

Cradle-Court, St. Mary-Axe, - at 21, near Bury-court, that number of doors on the R. from 116,

Leadenhall-st.

Cradle-Court, Red - Cross - Street, Cripplegate,—at 51, the third on the L. ten or eleven doors from Barbican, leading to Bowlingalley and 20, White-cross-st.

Craigs-Court, Charing-Cross, - at 20, on the E. side, a few doors on the L. from the Strand, towards

Westminster-bridge.

Cranbourne-Alley, Cranbourne-St .at 10, the first on the L. from Castle-st. leading to Bear-st.

Cranbourne-Passage, Cranbourne-Street,—at 16, by the first house on the R. from Castle-st. extend-

ing to Little Newport-st.

Cranbourne-Street, Leicester-Sq.at the N. E. corner of the square, leading into Castle-st. or the first on the R. in Castle-st. from Great Newport-st. Long-acre.

Crane-Court, Fleet-Street,—at 174, five doors E. from Fetter-lane.

Crane-Court, Lambeth-Hill, Upper Thames-Street,—three doors on the R. from Old Fish-st. and the third court from 212, Upper Thames-st.

Cranes (Three). See Three Cranes. Crane (New) Dock, Wapping,-the first E. from New Crane-stairs. See Ditto.

tinuation of it from Marchmont-st. | Crane-Stairs (New), Wapping, at 198, op. the bottom of New Gravel-lane, from 22, High-st. Shadwell.

> Crane-Yard (Old), Leicester-Street, Swallow-Street,-at 21, three doors on the R. from 31, Swallow-st.

towards Warwick-st.

Craven-Buildings, Drury-Lane,-2t 94, two doors on the R. from Wych-st. towards Holborn.

Craven-Buildings, City-Road,-is the first on the R. north from Old-st. about fof a mile from Finsbury-sq. leading to Charles-square, Hoxton, the S. side of the street is called Brunswick-place.

Craven - Court, Craven - Street, Strand,—at 34, about the middle of the E. side, leading into Hun-

gerford-market.

Craven-Street, Strand,—at 10, ten doors on the R. from Charingcross, extending to the Thames.

Craven-Street, City-Road,-entrance by the first on the R. north from Old-st. about 1 of a mile from Finsbury-square, it extends from Craven-buildings to Charles-place.

Craven-Yard, Drury-Lane,—at 97, about four doors on the R. from Wych-st. towards Holborn.

Crawfords-Court, Rotherhithe, See Cow-Court.

Crawfords - Passage, Ray - Street, Clerkenwell,—the second on the R. from the Green by the Sessionshouse, leading to Coppice-row by the workhouse.

Creechurch-Lane, Leadenhall-street,at 87, the first on the R. from Aldgate, leading to Duke's place

and Houndsditch.

Creed - Lane, Ludgate - Street, -- at 15, the first on the L. five doors from St. Paul's church-yard, leading to Shoemakers-row, Blackfriars.

Crescent (North), Chenies - Street. Bedford-Square,—is two doors on

:1:0

the L. in it, from 209, Tottenham-court-road, facing Alfredplace.

Crescent (South), Great Store-Street, Bedford-Square, --- is two doors on the R. in it from Tottenhamcourt-road, facing Alfred-place.

Crescent, Sommers-Town,——the second on the L. in Brill-row, from the Brill, Weston-st. or the termination of Phœnix-st. from Clarendon-square.

Crescent, Temple-Bar. See Pickett-

Street.

Crescent, Jewin-Street, Cripplegate,two doors on the R. from 29, Redcross-street, leading to Alfred's court.

Crescent, Bridge-Street, Blackfriars,is part of the E. side of it, commencing about six doors on the L. from Ludgate-hill.

Crescent, Minories,—is behind 102, about thirteen doors on the L. from

Tower-hill.

Crescent-Place, Bridge-Street, Blackfriars,-is about eight doors on the L. from Ludgate-hill, towards the bridge.

Crescent-Place, Hackney-Road,—at 12, Clarence-pl. the third on the R. 5 of a mile from Shoreditch-

church.

Crescent-Place, Lambeth-Road, St. George's Fields,-part of the S. side, by St. George's Crescent, leading from the Obelisk towards -Lambeth.

Cripplegate-Buildings, Wood-Street, Cheapside,—is the N. continuation of it, extending from London-

wall to 11, Fore-street.

Cripplegate - Church - Yard, Fore-Street, Cripplegate,—is a few doors on the L. from the last described towards Red - cross street.

Crispin-Street, Spitalsields, - intersects Union-st. at 25, being the third from 69, Bishopsgate-without, extending from Artillery-pl. to Lamb-st. Spital-sq.

Crombies-Row, Commercial-Road.

See Doran's Row.

Cromers-Place, Marston-Street, Sommers-Town, - is eight or nine doors on the L. from Phillips's buildings, Willsted-st.

Crooked-Lane, Cannon-Street,—at 49, leading into Miles's lane, and on the L. to 18, Fish-street-hill, the second on the L. from London-Bridge in Fish-street-hill.

Crooker's Buildings, Charles-Square, Hoxton,-two doors on the L. from Pitfield-st. Old-street-road,

towards the square.

Crooket's Alley, High-Street, Lambeth, -the second on the L. from Broad-street, towards Lambethchurch, leading into Fore-street.

Crooked-Billet-Court, Long-Alley, Moorfields, --- about seven doors on the L. from Moorfields towards

Sun-street.

Crooked - Billet - Wharf, Milbank-Street, Westminster, -- is nearly op. 58, between Wallinger's wharf and Pearce's brewery.

Crooked - Billet - Yard, Kingsland-Road,-is the sixth on the L. about I of a mile from Shoreditchchurch, nearly op. Union-st.

Crosby-Row, Snow's Fields, Borough,—is the third on the R. down King-st. from 108, Borough High-st. leading to Long-lane, Bermondsey.

Crosby-Row, Walworth,-part of the E. side the main road, about I a mile on the L. from the Elephant and Castle, extending from York-pl. to East-st. about \( \frac{1}{8} \) of a mile in length.

Crosby-Square, Bishopsgate-Within,at 28, about ten doors on the R. from the City of London Tavern, leading to Crosby-st. and 61, St.

Mary Axe.

Crosby-Street, St. Mary Axe, -at 61,

61, the first on the L. from 117, Leadenhall-st. leading to Great St. Helens on the R. and to Crosbysquare on the L.

Cross-Alley, Shoe-Lane,—at 32, near the middle of the E. side, leading to George-alley and 70, Fleet-

market.

Cross-Alley, Gun-Alley, Wapping,two doors on the R. in it, from 105, Wapping-st. leading into Upper Well-alley.

Cross-Alley, King-Street, Rotherhithe,—the first on the L. from 375, Rotherhithe-street, leading

into Queen-st.

Cross-Alley, Salisbury-Street, Bermondsey or Rotherhithe-wall,—the first on the L. from Rotherhithe-wall, leading into Marigold-street.

Cross-Court, Broad-Court, Drury-Lane,—the first on the L. from 44, Drury - lane, leading into

Duke's-court.

Cross-Court, Cross-Street, Carnaby-Market,—is the continuation of it, from Carnaby-street to the market, leading to 17, Kingstreet.

Cross-Gun-Court, Rosemary-Lane, at 111, nearly op. Darby-street, about the middle of the N. side

of the said lane.

Cross-Key-Court, London-Wall,—is about the middle of the S. side of it, between Leathersellers-buildings and Black-swan-alley, op. Bethlem-hospital.

Cross-Key-Court, St. John's Street, West Smithfield, —two doors on the L. from Cow-cross, towards

St. John's lane.

Cross-Keys-Inn, Wood-Street, Cheapside,—at 128, three doors on the

L. from 122, Cheapside.

Cross-Keys-Inn, Gracechurch-St. at 16, six doors on the L. from Lombard-st. towards Cornhill.

Cross-Keys-Inn, St. John's Street,

West Smithfield,—at 109, about seventeen doors on the R. from Smithfield.

Cross-Key-Mews, Marybone-Lane, at 34, six doors on the L. from

High-st. near Bulstrode-st.

Cross-Key Square, Little Britain,—is eight doors on the R. from 75, Aldersgate-street, towards West Smithfield.

Cross-Key-Yard, Bermondsey-St. at 266, about sixteen doors on

the R. from Tooley-st.

Cross-Lane, Neat-Houses, Chelsea,—
is near ½ a mile from Pimlico, over
the bridge towards the Thames,
about the middle of Bakers-lane.

Cross-Lane, Long-Acre,—at 106, about the middle of the N. side, is continued by King-street to St.

Giles's.

Cross-Lane, Newton-Street, Holborn,—the continuation of it from 206, High Holborn, leading to Parker's lane and Lincoln's-innfields.

Cross-Lane, Bush-Lane, Cannon-Street,—at 27, eight doors on the L. from 23, Cannon-st. leading

into Suffolk-lanc.

Cross-Lane, St. Mary's Hill,—at 28, about eleven doors on the L. from Little Eastcheap, op. Rood-lane, Fenchurch - street, extending to Idol-lane.

Cross-Lane, St. Dunstan's Hill,—the second on the L. a few doors from 11, Tower-street, extending to

Harp-lane.

Cross-Row, Ratcliffe-Square,—is on the S. side of it, or the last on the L. in Periwinkle-street from

Brook-st.

Cross-Row, Stepney-Green,—the fourth on the R. about 5 of a mile from Mile-end-road, extending to Saville-buildings, S. end of Pleasant-row.

Cross-Street, New-Road, Hans-Town,—the first on the R. from North North-st. at the N. end of Sloane- I street, Knightsbridge.

Cross-Street, Hatton-Garden,-intersects it at 43, and is the second from Holborn, it extends from Kirby-st. to 33, Leather-lane.

Cross-Street, King-Street, Golden-Square, -at 17, the fifth on the L. 5 of a mile from 323, Oxfordstreet, leading to Cross-court and Carnaby-market.

Cross-Street, Queen's Square, Bloomsbury,—the first parallel to the S. side of it, extending from 32, De-

vonshire-st. to 23, Gloucester-st. Cross - Street, Wilderness - Row, Clerkenwell,-at 12, the first on the R. from 135, Goswell-street, extending to 16, Great Sutton-st.

Cross-Street, Finsbury-Place,—at 22, the first on the R. north from Moorfields, extending to Wilsonstreet, and is parallel to the S. side of Finsbury-square.

Cross-Street, Church-Street, Bethnal-Green,—at 17, the second on the L. from 65, Shoreditch, extending

to Old Nicol-st.

Cross-Street, Myrtle-Street, Hoxton,the first on the R. from Hoxtontown or High-st. extending to Gloucester-st.

Cross-Street, Leonard-Street, Shoreditch,—the second on the R. east from Paul-st. Finsbury, extend-

ing to Luke-st.

Cross-Street, Morgan-Street, Commercial-Road,-the first on the L. from the Commercial-road, extending to Humberston-st. a few yards W. of Cannon-street-road.

Cross-Street, Westminster-Bridge-Road, St. George's Fields.

Joiners-Place.

Cross-Street, Blackfriars-Road,about a of a mile on the R. from the bridge, extending to Broadwall.

Cross-Street, Newington or Walworth,—op, the church, the first on the L. from the Elephant and Castle, on the Kennington-road.

Cross-Street, Lock's Fields, Walworth,—the second on the R. and L. along Queen-street from Yorkst. towards East-lane.

Cross-Street, Brandon-Street, mondsey New-road,—the first on the L. from 17, in the New-road,

extending to Webb-st.

Cross-Street, Bermondsey (or Rotherhithe-Wall),—the first on the L. in Marigold-street, extending to Cherry-garden-st. about six doors from Cherry-garden-stairs.

Cross-Street, Fair-Street, Horselydown,-the first on the L. from the E. end of Tooley-st. nearly facing St. John's church, extend-

ing to Back-st.

Cross-Street, King-Street, Rotherhithe,—at 10, the second on the L. from 274, Rotherhithe-street, opposite King's stairs, extending to Queen-st.

Cross-Street, Green-Street, Bethnal-Green,—the third on the L. near 1 of a mile from the Green, leading towards Bonner's hall.

Cross-Street, Limehouse,—is situate between the church and the West-India-docks, extending from Rich-

street to Jamaica-place East. Cross-Street, Lower Cornwall-Street, St. George's in the East,—is nearly op. the Jolly Sailor, Back-lane, about \frac{1}{3} of a nile E. from Cannonst. turnpike, leading towards the Commercial-road.

Crown and Anchor, Strand,—at 189, the corner of Arundel-street, about k of a mile on the L. from Temple-

Crown-Brewery, Stanliope - Street, Drury-Lane,—at 45, three doors N. from Denzell-st.

Crown-Brewery, Golden-Lane, Barbican,—about the middle of the W. side by Ball-yard.

Crown-Court, Crown-Street, West-

minster,

minster.—is about the middle of I Crown-Court. the S. side, leading to 18, Charles-

Crown-Court, Fleet-Street,—at 72, on the S. side, between Salisbury-

square and Water-lane.

Crown - Court, Tudor - Street, Bridge-Street, Blackfriars, -is the W. continuation of it from 15, Bridge-street, extending to op. 63, Dorset-st. Salisbury-square.

Crown-Court, Russell-Street, Drurylane,-at 10, op. Drury - lane theatre, leading to 30, Bow-st.

Covent-garden.

Crown-Court, Strand,-is op. 218, the third on the R. about seventeen doors from Temple - bar, leading to Little Shire-lane.

Crown-Court, Chancery-Lane, - at 221, about ten doors on the L.

from Fleet-street.

Crown-Court, St. James's,—extends from 66, W. end of Pall-mall to

17, King-st.

Liquorpond-Street, Crown-Court, Leather-Lane,—at 5, a few doors on the R. from 67, Gray's-innlane, it adjoins Meux's brewery.

Crown - Court, Sherrard - Street, Golden - Square, — at 10, three doors on the L. from 35, Brewer-

street.

Crown-Court, Little Pultney-Street, Princes-Street, Solio, --- at 30 and 38, leading to Queen's headcourt, and 23, Great Windmill-st. Haymarket.

Crown-Court (Little), Princes-Street, Soho,—at 22, nearly op. Compton-Street, leading into the last

described.

Crown-Court, Dean-Street, Soho, at 68, the second on the R. about eleven doors from 397, Oxfordstreet, leading to 27, Chapel street.

Crown-Court, Portpool-Lane,-at 21, about six doors on the L. from 64, Leather-lane, Holborn.

Broad-Street. Giles's,-at 53, leading to Short's gardens, Drury-lane.

Crown-Court, West-Street, West Smithfield,-the second on the L. about seven or eight doors from 87, Smithfield, leading to St. John's court and Cow-lane.

Crown-Court, Butcherhall-Lane. - at 5, the first on the R. four doors

from 82, Newgate-st.

Crown-Court, High-Street, Islington,—the first on the R. a few yards from the City-road.

Crown-Court, Golden-Lane, Barbican,—the second on the L. eight doors from Barbican towards Old-st.

Crown - Court, Bell - Alley, St. Luke's, - the second on the I.. from 12, Goswell-st. leading into

French-alley.

Crown-Court, Grub-Street, Cripplegate,-the fourth on the L. about twelve doors from op. 69, Chiswell-st. leading into Type-street, Ropemakers-st. and Moorfields.

Crown - Court, Turnagain - Lane, Fleet-Market,-the first on the L. three doors from 36, Fleetmarket, towards Snow-hill.

Crown-Court, Warwick-Lane, Newgate-Street, -- the first on the L. three or four doors from 10, Newgate-st.

Crown-Court, Old Change,—at 10, behind the S. E. corner of St. Paul's Church-yard, op. Distaff-

lane.

Crown-Court, White-Cro s-Ctreet. St. Luke's,-at 153, the first on the R. five doors from op. the church, Old-street.

Crown-Court, Charter-House-Lane,at 26, the first on the L. from 100, St. John's street, towards Charter-

house-square.

Crown-Court, Aldersgate-Street,at 52, about six doors on the R. north from Jewin-st.

Crown-

Crown-Court, Cheapside,—at 64, on the S. side, about four or five doors W. from Queen-st.

Crown-Court, Trinity-Lane,—at 10, three doors on the L. west from Bow-lane, Cheapside.

Crown - Court, Holywell - Lane, Shoreditch,—at 26, the first on the L. five doors from the Curtainroad, or the last on the R. in it from 194, Shoreditch.

Crown-Court, White's Alley, Coleman-Street,—the first on the L. about six doors from 60, Cole-

man-street.

Crown-Court, Old Broad-Street, at 62, E. side the church, and nearly op. the Excise-office.

Crown-Court, Little Pearl-Street, Spitalfields,—is six doors S. on the L. from 10, Great Pearl-st.

op. Vine-place.

Crown-Court, Quaker-Street, Spitalfields,—the first on the L. about nine doors from 29, Wheeler-st. leading into Black's court and Phœnix-st.

Crown-Court, Threadneedle-Street,at 45, op. Merchant-Taylors-hall.

Crown-Court, White's Yard, Rose-mary-Lane,—the third on the R. from 57, Rosemary-lane, and the second on the L. from 97, Upper East Smithfield, leading into Blue-anchor-yard.

Crown-Court, Jewry-Street, Aldgate,—at 12, about the middle of the W. side, and the second on

the R. from Aldgate.

Crown-Court, Sun-Tavern-Fields, St. George's in the East,—is near \( \frac{1}{2} \) a mile on the L. from the turnpike at Cannon-st. towards Limehouse, by the Ship public-house.

Crown - Court, Cartwright - Street, Rosemary-Lane,—the fourth on the L. from 32, Rosemary-lane, towards Upper East Smithfield.

Crown-Court, Queen's Row, King-Street, Old Gravel-Lane,—is a few doors on the L. from Kingstreet, or the third on the R. along Prussian-island, from 188, Wapping-street.

Crown-Court, Wapping-Street,—at 30, about \( \frac{1}{3} \) of a mile below Hermitage-bridge on the L. leading to

10, Great Hermitage-st.

Crown-Court, Wentworth - Street, Whitechapel,—the first on the L. west from George-yard, entering at 89, Whitechapel High-st.

Crown-Court, Seething-Lane,—at 21, the first on the L. about five doors from 55, Great Tower-

street.

Crown-Court, Narrow-Wall, Lambeth,—is about ½ of a mile on the L. from Westminster-bridge, towards Blackfriars, and near ½ of a mile W. from Cuper's bridge, it leads towards Noble's Ironfoundry.

Crown-Court, Horselydown - Lane, Southwark,—at 26, the second on the R. from Broad-st. leading into

Boss-alley.

Crown-Court, Bankside, — about of a mile from Blackfriars – bridge, towards London-bridge, on the bank of the Thames, being the second E. from Moss's alley.

Crown-Court, Glean-Alley, St. Olaves,—the second on the R.

from 218, Tooley-st.

Crown-Court, Garlick-Hill, — two doors on the L. from 191, Upper Thames-st. towards Bow-lane.

Crown-Court, Foster-Lane, Cheapside,—at 19, nearly op. Maidenlane and Goldsmiths-hall.

Crown-Court, High-Street, Rorough,—at 269, about to a mile on the R. from Londonbridge, leading to the Boroughmarket.

Crown-Court (or Alley), Crown-Street, Finsbury,—the third on the L, from Finsbury-square, to-

wards

wards Sun-street and Bishopsgate. Crown-Court (or Alley), Curtain-Road,—the first on the R. about nine doors N. from Holywelllane, Shoreditch.

Crown and Cushion-Court, Smithfield,—at 1, the corner of Cow-lane, or the last on the R. in Cow-lane from Snow-hill.

Crown-Mews, Crown-Street, Westminster, -on the N. side of it. See Crown-Street.

Crown-Office, King's Bench-Walk, Temple,—at the bottom of Mitrecourt, from 44, Fleet-st.

Crown-Office, Chancery-Lane,—the back of 14, the second on the R. from 192, Fleet-st.

Crown - Office - Row, Temple,—is on the N. side of the Templegardens, the last turning on the L. in Temple - lane, from 4,

Fleet-st. by Temple-bar.

Crown-Place, Crown-Court, Temple-Bar,—the first on the R. from op. 218 in the Strand, near Temple-bar.

Crown-Row, Mile-End-Road, - is nearly 12 mile on the R. east from Aldgate-pump, op. the sign of the King Harry, and the Jews

hospital.

Crown-Row, Walworth, -is a part of the L. side of the main street or road, commencing near the Elephant and Castle and extending to Prospect-row.

Crown and Sceptre - Court, St. James's Street,—at 36, the third on the L. from 164, Piccadilly.

Crown and Shears-Place, Rosemary-Lane,—the first on the L. from the Minories, leading into Worley's court and to 78 in the Minories.

Crown-Street, Westminster, -the fourth on the R. about 1 of a mile from Charing-cross, towards the abbey, extending from King-st. to Duke-st.

Crown-Street (Upper), - the end of the last, next Duke-st. and St. James's park.

Crown-Street, Soho, -at 440, Oxford-st. by St. Giles's, extending to Compton-st. and Moor-st. Seven-Dials, about 5 of a mile in length.

Crown-Street, Hoxton-Square,-at the S. W. corner of it, leading

into Old-street-road.

Crown-Street, Finsbury-Square, -at the S. E. corner, it is continued by Sun-st. to 149, Bishopsgatewithout.

Crown and Thistle-Court, Swallow-Street,—at 46, near the middle of the N. side, two doors W. from

Beak-st.

Crown-Wharf, Bankside, -is about of a mile E. from Blackfriarsbridge, a few yards W. from Thames-st.

Crown-Yard-Mews, Swallow-St .at 112, near the middle of the W. side, nine doors N. from New Burlington-st.

Crown-Yard, Kent-Street, Borough,at 53, the third on the L. from St.

George's church.

Crucifix-Lane, Bermondsey-Street,at 50, about \$ of a mile on the L. from op. 64, Tooley-st. extending to Parish-st. and towards Dock-head.

Crutched-Friars, Mark-Lane, -at 64, the second on the L. from Fenchurch-street, extending to Jewry-

street, Aldgate.

Cuckolds-Court, Maid-Lane, Borough,—the third on the L. a few vards from Park-st. or Clink-st. towards Blackfriars-bridge, being also the first W. from Wilson-st.

Cuckold's Point, Rotherhithe, -is about a mile on the L. below the church, and near 3 of a mile above

Greenland-dock.

Cullum-Street, Fenchurch-Street,at 135, the second on the L. from GracechurchGracechurch-st. extending to 33, Lime-st.

Cumberland - Court, Tottenham -Street, Tottenham-Court-Road,at 20, two doors from Norfolk-st. Middlesex-hospital.

Cumberland-Court (Great), Blackman-Street, Borough, - at 52, near Stones-end and op. Suffolk-st.

Cumberland-Court (Little), Blackman-Street,—at 54, two doors S.

from the last.

Cumberland - Gardens, Vauxhall,at the back of the Royal-oak by the turnpike, extending to the Thames.

Cumberland - Mews, Edgware -Road,—is five doors on the R. from Tyburn - turnpike, leading

into Bryanstone-st.

Cumberland - Mews, Cumberland -Street, Marybone,—the fourth on the L. from 245, the W. end of Oxford-st. extending to Adamstreet.

Cumberland-Place. Marybone, -is about twelve doors N. in Great Cumberland-st. from 246, W. end of Oxford-st. extending from Upper Seymour-st. to Berkeley-st.

Cumberland - Place, New Road, Marybone,—is part of the S. side of it, extending from Salisburyplace to Queen Charlotte's row, near the Yorkshire Stingo.

Cumberland-Place, Kent-Road,—is part of the E. side, op. East-lane, near 1 of a mile on the L. below

the Bricklayers arms.

Cumberland' - Row, Kennington -Green,—at the back of 1, Brooksplace, the second on the L. from the White-hart, Kennington-cross, towards the Horns, Kenningtoncommon.

Cumberland-Row, Pentonville,-is part of the S. side the main street or road, extending from the turnpike, by the Bell, to Battle-bridge, the op. side of the road is called

Batchelors place.

Cumberland-Street (Great), Oxford-Street,-at 246, the W. end, the first on the L. from Tyburn-turnpike, extending to Cumberlandplace.

Cumberland - Street, New - Road, Marybone,-the third on the R. from the Yorkshire Stingo, towards Baker-street, extending to York-

street.

Cumberland-Street, Goodge-Street, Tottenham-Court-Road, -at 23, the third on the R. from 64, Tottenham-court-road, extending to 14, Tottenham-st.

Cumberland-Street, Curtain-Road,the first on the R. about five or six doors from Worship-st. Finsbury, leading into Plough-yard, King's - head-court, and to 212, Shoreditch.

Cumberland - Street, John - Street, Christ's Church, Surrey, -at 67, the first on the L. from Hollandstreet, Blackfriars-bridge, extending to Green-walk, op. Hopkins's alms-houses.

Cumberland-Wharf, Rotherhithe,is about  $\frac{1}{9}$  of a mile below the church, nearly op. Clarence-st. and the second W. from Hanoves-

stairs.

Cumming-Place, Pentonville, --- is part of the N. side the main street or road, extending from the chapel to Southampton-street.

Cumming-Street, Pentonville,—the sixth on the R. about 4 of a mile from Islington, extending from the W. side the chapel to Collier-st.

Cupers-Bridge, Narrow-Wall, Lambeth,—about I a mile on the L. from Westminster - bridge, and nearly the same distance from Black friars.

Cupers - Gardens, Narrow - Wall, -is opposite Cupers-bridge. See

the last described.

Cupid's

Cupid's Court, Golden-Lane, Barbican,—is about the middle of the W. side, opposite Georgeyard.

Curling's Dock, Limehouse-Hole,is between Limehouse-hole and the entrance to the West-Indiadocks.

Curriers-Hall-Court, London-Wall,is four doors on the R. from the N. end of Wood-st. Cheapside.

Currier's Row, Blackfriars, - the first W. parallel to St. Andrew'shill, extending from Bristow-st.

to Ireland's-yard.

Cursitor-Street, Chancery-Lane,—at 39, about the middle of the E. side, leading into Castle-st. and to 12, Holborn.

Curtis's Row, Broadwall, Christ's church,-is nearly op. Cross-st. from Blackfriars-road, leading to Neptune-place, through the Half-

penny-hatch.

Curzon-Street, Mayfair,-the first on the L. in Clarges-st. from Picextending to South cadilly, Audley-street, Grosvenor-square, about I of a mile in length.

Cushion-Court, Old Broad-Street,at 10, the second on the R. from

Threadneedle-st.

Custom-House, Lower Thames -Street,—is op. 60, about  $\frac{1}{4}$  of a mile on the R. from London-

bridge.

Custom-House-Court, Beer - Lane, Lower Thames-Street, -- at 8, the first on the R. from 37, Tower-st. or the first on the L. from the Custom-house.

Custom - House - Quay, Lower Thames-Street,—on the S. side of

the Custom-house.

See the last. Custom-House-Stairs. Custos-Brevium-Office, Elm-Court, Temple,-at 4, three doors on the L. from Middle Temple-lane

Cutlers-Hall, Cloak-Lane,—at 5,

the first on the L. from Dowgate-

Cutlers-Street, Houndsditch,-at 114, about the middle of the N. side, leading into Harrow-alley (Ragfair) and Petticoat-lane.

ACRE's Alms-Houses, Westminster. See Emanuel's Hospital.

Dacre-Street, New Tothill-Street, Westminster,-at 25, about the middle of the W. side, leading

into Great Chapel-st.

Daffey's Rents, Glean-Alley, St. Olave's, Borough, -is the continuation of Glean-alley, from Brown's buildings, entering by 218, Tooley-st.

Dagger-Court, Fore-Street, Cripplegate,-at 110, nearly op. the N. termination of Wood-st. from 122,

Cheapside.

Dagget's Court, Moorfields,-at the N. E. corner, between Long-alley and Broad-street-buildings.

Dalby-Terrace, City-Road,-forms part of the S.W. side of it, about I of a mile on the R. from Islington.

Dangle-Lane, Poplar High-Street or Road,-is nearly op. North-st. about I of a mile on the R. from the Commercial-road, it leads towards the West-India-docks.

Danish-Church, Wellcose-Square,the building which occupies the

centre of the square.

Darby-Street, Rosemary-Lane,—at 38, about 5 of a mile on the R. from the Minories or Tower-hill.

Darkhouse-Lane, Lower Thames-Street,-at 16, being that number of houses on the R. from Londonbridge, on the W. side of Billingsgate-market.

Dark-Entry, Lower East Smithfield,at 59, facing Butcher-row, leading

to Sun-yard and 27, Nightingalelane.

Darling-Place, Mile-End-Corner, Dog-Row, Bethnal-Green,---the second on the L. in Dog-row, and about seventeen doors from Mileend-turnpike.

Dartmouth-Row, Dartmouth-Street, Westminster,—at 36, the first on the R. from Tothill-st. extending to 22, Princes-st. near Great George-st. and St. James's park.

Dartmouth-Street, Westminster, the first on the L. in Queen-st. from 25, Princes-street, extending to Tothill-street, or the first on the R. in Tothill-st. from the abbey.

Darts-Alley, Whitechapel, -at 47, the fourth on the L. about twentyfive doors W. from the church.

David-Street, York-Place, Baker-Street, Marybone,-the first on the L. about six doors from the New-road, or the 6th on the R. from Portman-square, it leads into East-st.

Davies's Buildings, Penny - Fields, Poplar, -is a few houses N. from the High-street or road, near the

Commercial-road.

Davies - Court, Chequer - Square, Chequer-Alley, Bunhill-Row, St. Luke's,—at the N. W. corner, a few doors on the R. from 99, Bunhill-row.

Davies-Mews, Davies-Street, Berkeley-Square,—at 53, the second on the L. from 292, Oxford-st.

Davies-Street, Berkeley-Square,-at the N. W. corner, extending to 292, Oxford-st. about ½ a mile from Tyburn-turnpike, where the numbers begin and end, viz. 1 and 64,, it is about 1 of a mile in length.

Davis's Wharf, Horselydown, - is nearly op. Potters-fields by Stillstairs, about 4 a mile below Lon-

don-bridge.

Daws - Court, Gunpowder - Alley,

Shoe-Lane, -- is about seven-doors on the L. in it from 95, Shee-

Day Newspaper - Office, Pickett-Street, Strand,—at 5, about eleven doors on the R. from Temple-bar, towards St. Clement's church.

Deacon-Court, Quaker-Street, Spitalfields.—the second on the L. from 29, Wheeler-street, leading into Wood's yard, and Phœnix-st.

Deadman's Place, Park-Street, Borough,-the second on the L. from the Borough-market, leading to Barclay and Perkins's brewery.

Deal's Court, Flower and Dean-Street, Spitalfields,—the first on the L. about six doors from 200, near Whitechapel-Brick-lane, church.

Dean's Buildings Commercial-Read, Limehouse, -is about & of a mile on the L. below the church, the corner of Poplar High-st.

Dean's Buildings, Lock's Walworth,-the first on the L. in Flint-street from Apollo-buildings, East-lane.

Dean's Court, New Round-Court, Strand,—the first on the R. in it, a few yards from 447, Strand.

Dean's Court or Yard, Hatfield-Street, St. Luke's,—the first on the R. about sixteen doors from 25, Goswell-street towards Cherrytree-alley and Golden-lane.

Dean's Court, St. Martin's - le -Grand,-at 50, the third on the R. from 66, Newgate-st. leading to George-st. and 28, Fosterlane.

Dean's Court, Old-Bailey,-at 43, about the middle of the W. side, two doors N. from Fleet-lane.

Dean's Court, St. Paul's Church-Yard; -at 5, S. side, being the first on the R. from Ludgate-street, leading to 26, Great Carter-lane.

Dean's Court, Kingsland-Road,-the seventh on the L. about & of a

mile

mile from Shoreditch-church, six or seven doors S. from opposite Union-street.

Dean's Mews, Holywell-Lane, Shore-ditch,—at 22, the 4th on the R. from 193, Shoreditch, or ten or twelve doors on the L. from the Curtain-road in the opposite direction.

Dean's Place, Westminster-Bridge-Road,—forms part of the S. side, on the R. from the Asylum towards the Obelisk, nearly op. Tower-st.

Dean's Row, Walworth High-Street or Road,—forms part of the W. side of it, extending from Ameliastreet to Manor-row, about ½ a mile on the R. from the Elephant and Castle.

Dean-Street, Westminster,—the first on the L. west from the abbey, extending from Tothill-st. to Great

Smith-st.

Dean-Street, Scho,—is about 1 of a mile in length, and situate on the W. side Scho-Square, extending from King-street to 400, Oxfordst. in which it is the second on the L. from St. Giles's, the numbers begin and end here, viz. 1 and 77.

Dean-Street (Little), Soho,—at 44, in the last, four doors N. from Compton-street, leading into Milk-

alley and Wardour-st.

Dean-Street, South Audley-Street, Grosvenor-Square,—is opposite 9, extending from Hill-st. Berkeleysquare to Park-lane, facing Stanhope-gate.

Dean-Street, Fetter-Lane,—at 43, about the middle of the E. side,

extending to New-st.

Dean-Street, High-Holborn,—at 92, about \$\frac{5}{5}\$ of a mile on the R. from Fleet-market, it leads into Leigh-st, and Red-lion-sq.

Dean-Street, Finsbury-Square,—at the S. E. corner, extending to

Wilson-st. op. Crown-st.

Dean-Street, Pleasant-Row, Mile-End New-Town,—the fourth on the R. about ½ of a mile from 62, Brick-lane, Spitalfields, along Pelham-st. it extends to Church-st.

Dean-Street, Upper East-Smithfield, at 95, about  $\frac{1}{6}$  of a mile on the R. east from Tower-hill, leading

into Butcher-row.

Dean-Street, Shadwell,—is the first S. parallel to the High-st, from numbers 88 to 115, extending from Broad-bridge to Bell-wharf, Cock-hill.

Dean - Street, Tooley - Street, Borough, —at 200, about <sup>1</sup>/<sub>7</sub> of a mile on the R. from London-bridge, leading to Broad-way and St.

Thomas's street.

Dean's Yard, Westminster,—at the S. W. corner of the abbey, or the last on the R. in College.st. from 18, Abingdon-street, leading to Tothill-street.

Dean's Yard (Little),—is that part of the last-mentioned which com-

municates with College-st.

Dean's Yard, Dean-Street, South Audley-Street,—is seven doors on the L. in it, from op. 9, South Audley-st. towards Park-lane.

Dean's Yard, New Bond-Street,—at 130, about ¼ of a mile on the R. from 307, Oxford-st, eight doors

S. from Grosvenor-st.

Dear's Place, Sommers-Town,—the continuation of Brill-row, extending from Hamden-st. to the fields towards Camden-town.

Deaton's Euildings, White's Ground, Bermondsey,—is two doors on the

L. from Crucifix-lane.

Debtors Charity-School, Newington-Road, Surrey,—the third house on the R. from the King's-bench towards the Elephant and Castle.

Delahay-Street, Great George-Street, Westmin-ter,—at 31, the first on the R. from King-st. towards the Park, extending to Duke-st.

Delap-

Delap - Court, Broadway, Westminster,—is two doors E. from Queen-Square near the W. end of Tothill-st.

Denham-Court, Drury-Lane,—the first on the L. about six or reven doors from the New Church in the

Strand.

Denmark-Court, Strand,—at 382, or the last on the L. in Burleighstreet from the W. end of Exeter-Change

Change.

Denmark-Court, Denmark-Street, St.Giles's,—is behind 27, three doors on the R. from High-st. leading into Crown-street.

Denmark - Court, Golden - Lane, Cripplegate,—the first on the L. about three doors from Barbican.

Denmark-Street, St. Giles's,—the first on the R. from Oxford-street, rowards Holborn, it extends from the W. side the church, to Crownstreet, Scho.

Denmark-Street (Little), St. Giles's, the first on the L. in Denmark-street from High-st. leading by the W. side of the church to Lloyd's court and Stracey-st.

Denmark - Street, Rateliffe - Highway,—at 153, extending to 46. New-road or Back-lane, being the first W. parallel to Cannon-st.

Dennis - Court, Marigold - Court, Strand,—the first on the L. in it, from 370, in the Strand, W. side of Exeter-change.

Dennis or Dennets-Court, King-Street, Borough. See Tennis-

Court.

Dennis - Row, Willsted - Street, Sommers-Town,—the first on the L. from the New-read to Marybone towards Chapel-path.

Denton's Buildings, Chapel - Path, Sommers-Town, ——iscp. 22, between Brill-row and Middlesex-

street.

Denzell - Street, Stanhope - Street, Drury-Lane,—at 48, and is the continuation of White-horse-yard from 110, Drury-lane, leading to 9, Vere-street.

Deptford Lower - Road, Rotherhithe,—commences at Paradiserow, near Rotherhithe-church, and leads by China-hall to Deptford.

Derby-Court, Piccadilly,—at 208, near St. James's church, leading to

34, Jermyn-st.

Derby-Street, Curzon-Street, Mayfair,—at 22, three doors E. from SouthAudley-st. leading into Pitt's head-mews and Park-lane.

Derby - Street, Parliament - Street, Westminster,—at 46, the second on the L. from the Horse-guards towards Westminster-bridge, it leads into Cannon-row.

Derby-Street, Rosemary-Lane. See

Darby.

Dermer's-Passage, Fetter-Lane. See

Bartlet's Passage.

Devereux-Court, Strand,—at 218, the third on the L. about sixteen doors from Temple-bar, leading into Essex-st.

Devonshire - Buildings, Worship -Street, Finsbury,—the fourth on the L. from 249, Shoreditch, and is nearly facing the Curtain-road, it leads into Long-alley.

Devonshire - Court, Sutton - Street, Maze, Borough,—the first on the L. from New-st. at the back of Guy's hospital.

Devonshire-Court, Houndsditch. See

Cavendish-Court. Devonshire-House J

Devonshire-House, Piccadilly,—is near the middle of the N. side, between Stretton-st. and Berkeley-st. about ½ a mile on the R. from the Haymarket.

Devonshire - Mews, Devonshire -Street, Marybone,—at 5, four doors on the R. west from Char-

lotte-st.

Devonshire-Mews North, Devonshire - Street, Marybone,—at

19,

19, behind 13, Upper Wimpole- Devonshire-Street, Marybone,—the street.

Devonshire-Mews South, --- is parallel to and between Upper Wimpole-st. and Upper Harley-st. extending to Weymouth-st.

Devonshire-Mews East,—at 39 and 44, Devonshire-st. between Portland-place and Upper Harley-st.

Devonshire-Mews West, Devonshire-Street,-is situate between Devonshire-place and Upper Harleystreet.

Devonshire - Mews, Devonshire -Square, Bishopsgate,—at the S. E. corner of it, entering by 18,

Bishopsgate-within.

Devonshire - Place, Devonshire -Street, Marybone,-the second on the L. from 40, High-st. or the continuation of Upper Wimpolest. to the New-road.

Devonshire-Place, Old Nicol-Street, Bethnal-Green,—is a few yards on the R. from Cock-lane, Shore-

ditch.

Devonshire - Place, Cow - Lane, Stepney,—is about I of a mile on the L. from Stepney Old-square, and near the same distance from the church, by the World's-end public-house.

Devonshire-Place, Upper Kennington-Lane,—the first on the L. from the house called the Wind-

mill towards Vauxhall.

Devonshire-Place-Mews, Devonshire-Street, Marybone,—the first W. parallel to Devonshire-place, extending to High-st. or the first on the L. in High-st. from the Newroad.

Devonshire-Square, Bishopsgate,—at the E. end of Devonshire-street, leading to Aggat's pas. Cutler-st.

and 114, Houndsditch.

Devonshire-Street, Bishopsgate,—at 18, the first on the R. north from the church, extending to Devonshire-square.

last on the L. in Portland-road. entering by John-st. 101, Oxfordst. continuing N. about 4 a mile, it extends to 40. High-st. about 🗜 of a mile in length.

Devon hire-Street, Queen-Square. -at the S. E. corner, extending to 59, Theobalds-road; it is also the continuation of Drake-st. from the N. W. corner of Red-lionsquare.

Devonshire-Street, Upper Kennington-Lane,—the first on the R. two or three doors from Kenningtoncross towards Vauxhall, it extends from South-place towards Eliza-

beth-place.

Diamond Buildings, White-Hart-Row, Kennington,-the first on the R. in it, from Clayton-place

towards Kennington-lane.

Diamond-Court, Hosier-Lane, West Smithfield,—the first on the L. about sixteen doors from 24. West Smithfield, or about six doors on the R. from Cow-lane, Snow-hill.

Diamond-Court, Great Pearl-Street, Spitalfields,—at 21, the second on the L. from 20, Wheeler-street, three doors from Grey-eagle-st.

Diana-Place, Quickset-Row, New-Road, Marybone, is on the E. side the turnpike, op. Conway-st. Fitzroy-square, about 4 of a mile on the R. from Tottenham-courtroad.

Dibbles-Buildings, Upper East Smith-

field. See Sun-Court.

Dice-Quay, I.ower 'Thames-Street,at 23, on the E. side, of Billingsgate, op. St. Dunstan's hill.

Digby-Row, Bethnal-Green,—is the E. continuation of Digby-st.

Digby-Street, Globe Street, Bethnal-Green,—the first on the L. about thirteen doors from Green-street, towards Mile-end; it leads to Dighy-row.

St. Dionis

St. Dionis Back - Church, Street, -is behind 160, Fenchurchstreet, a few doors on the L. from Gracechurch-st.

Diot or Dyot-Street, Broad-Street, St. Giles's, -at 25, the fourth on the R. from the W. end of Holborn, or the first on the L. from the church, it extends to 29, Great Russell-st.

Dirty-Lane, Strand,-at 88, op. Southampton-st. about fof a mile on the R. from Charing-cross.

Dirty-Lane, Shoreditch,—at 73, by the turnpike, leading to Cock-lane and Old Nicol-street.

Dirty - Lane, Blackman - Sfreet, Borough. See Great Suffolk-Street.

Dispatch Newspaper-Office, -is behind 15, Fleet-st. fifteen doors on the R. from Temple bar.

Dispensary for Relieving the Sick Poor at their own Habitations,at 29. Aldermanbury, about twelve doors on the R. from London-wall.

Dissenters Library, Red-Cross-Street, Cripplegate, -at 49, about the

middle of the E. side.

Distaff-Lane (Great), Friday-Street,at 31, the second on the R. from 36. Cheapside, extends to 32, Old-Change, near the S. E. corner of St. Paul's church-yard.

Distaff-Lane (Little),—at 6, about the middle of the S. side of the last, extending to 22, Old Fish-

Ditchman's Gardens, Old - Street -Road,—the second on the L. from Shoreditch-church, or a few yards E. on the R. from the Curtainroad.

Dobney-Place, Penton-Street, Pentonville, -six doors on the R. behind 1, Winchester-place, it leads to Penton-grove and 36, Whitelion-st.

Doby-Court, Monkwell-Street, Falcon-Square, -four doors on the L. north from Barbers-hall, and about the same distance from Hartstreet, Wood-street.

Doby-Court, Maiden-Lane, Upper Thames-Street,—the first on the R. a few yards from 37, Queenstreet; Cheapside, op. the church.

Doctors-Commons, --- is situate on the S. side St. Paul's church-yard, entrance op. 14, Great Knightrider-street, and at 1, Bennett's hill.

Dock-Head, Horselydown, ----extends from the E. end of New-st: and Russell-st. Bermondsey, to Mill-st. and Hickman's Folly.

Dock-Side, Hermitage-Dock, Wapping, -is on the W. side of it, at the back of Goodwyn and Skinner's brewery, extending from Hermitage-bridge towards Nightingalelane.

Dock - Street, Upper East Smithfield,-at 87, extending to 68, Rosemary-lane, being the second W. from Wellclose-square. Late

Saltpetre-Bank.

Dock-Street, Commercial-Road, St. George's in the East, -the fourth on the R. about & of a mile from Cannon-street-road towards Limehouse, it is continued by Dukestreet and Union-st. to Blue-gatefields, Back-lane.

Deck-Yard, Hermitage-Dock, Wapping,-is on the E. side of it, extending from the bridge towards Charlotte-street and Nightingale-

lane.

Dod's Place, Hanover-Street, Rotherhithe,—the last on the R. from Hanover-stairs and Rotherhithe-st. about # of a mile below the church.

Dog and Bear-Inn, High - Street, Borough,—at 195. See the next

article.

Dog and Bear-Yard, High-Street, Borough,—at 196, about sixteen doors on the R, south from Union-

strect

street, and near 1/3 of a mile from London - bridge, it leads to 55, Red-cross-st.

Dog and Bear-Yard, Tooley-Street,at 127, about ½ of a mile on the R. from London-bridge, extending to Crucifix-lane.

Dog and Duck-Stairs, Greenland-Dock,—the first below the dock, between it and Matthew's dock.

Dog-Row, Bethnal-Green,—the S. continuation of the W. side of the green, extending to Mile - end turnpike, about ½ a mile in length.

Dolley's Court, Ropemakers-Street, Moorfields,—the fourth on the L. from the N.W. corner of Moorfields, nearly op. Type-st.

Dolphin-Court, High-Holborn,—at 289, between Chancery-lane and Great Turnstile, two doors from Fenwick-court.

Dolphin-Court, Ludgate-Hill,—at 12, the second on the R. from Flect-market, leading to Little Bridge-st. Blackfriars.

Dolphin-Court, Noble-Street, Foster-Lane, Cheapside,—at 40, about \(\frac{1}{8}\) of a mile on the L. from 148, Cheapside, and five doors from St. Ann's lane.

Dolphin - Court, Old - Street, St. Luke's,—at 135, the first on the L. about fourteen doors from Goswell-st.

Dolphin-Court, Rose and Crown-Court, Moorfields,—the second on the L. from the N. E. corner of Moorfields.

Dolphin-Court, Raven-Row, Artillery-Place, Spitalfields,—is situate between the S. end of Gun-st. and Crispin-st. three or four doors W. from the latter.

Dolphin-Lane, Poplar High-Street or Road,—the second lane on the R. from the Commercial-road.

Domingo - Street, Old - Street, St. Luke's,—at 14, the second on the R. fourteen doors from Goswell-st. it leads into Baltic-st. and Golden-lane.

Donaldson's Buildings, Tottenham-Court-Road,——at 3, about eight doors on the L. from Oxfordstreet.

Doran's Row, Commercial-Road,—
is part of the N. side, about \( \frac{1}{3} \) of
a mile on the L. from Cannonstreet-road towards Limehouse,
by the 1\( \frac{1}{2} \) mile-stone from the
Royal-Exchange.

Dorrington - Street, Leather - lane, Holborn,—at 87, the third on the L. from 129, Holborn, extending to Brook-st. and market.

Dorrington-Street, Coldbath-Fields,the S. W. continuation of Bayne's row by the Honse of Correction, extending towards Laystall-street, Leather-lane.

Dorset-Court, Dorset-Street, Salisbury-Square, Fleet-Street,—is op. 51, Dorset-st. about six doors on the L. from the square.

Dorset-Mews West, Dorset-Street, Portman-Square,—is parallel to and between part of Baker-st. and Spring-street, extending to Durweston-street.

Dorset-Mews East, Dorset-Street, Portman - Square,—near the E. end, parallel to and between part of Baker-st. and East-st. extending to Paddington-st.

Dorect-Place, St. Pancras,—leads from Church-row, near the church, to Back-lane and Vernon's buildings.

Dorset-Square (or Court), Cannon-Row, Westminster,—the first on the L. under the arch, three doors from Derby-st. entering from 46, Parliament-st. in which is the Transport-office.

Dorset - Street, Salisbury - Square, Fleet-Street,—is the continuation of the E. side of it, entering at 82, Fleet-st. it extends from Bell's buildings to the New-river-office.

O Dorset-

Dorset - Street, Manchester - Street, Manchester-Square,—at 28, the last on the L. from the square, extending across Baker-street and Gloucester - place towards the Edgware-road.

Dorset-Street, Spitalfields,—the first S. parallel to Paternoster-row, on the W. side the church, and the first N. parallel to White's row, extending from Crispin-st. to Red-

lion-st.

Dor et-Wharf, Whitefriars, -is on the E. side of Whitefriars-dock and on the W. side the New-riveroffice, at the bottom of Dorset-st. Salisbury-square, from 82; Fleetstreet.

Doublet's Wharf, Upper Thames-Street,—on the W. side of Coleharbour-stairs, about 5 of a mile above London-bridge, entrance by

89. Thames-st.

.Doughty - Street, Great Guilford -Street, Foundling-Hospital, -intersects it at about eight or ten doors distance from Gray's-innlane, and is continued by John-st. to the King's road.

Doughty-Mews, Doughty-Street,the first W. parallel to it, extending from 12, Guilford-st. to

Henry-st. and Robert-st.

Dove-Court, Leather-Lane, born,-at 34, op. Cross-st. about of a mile on the L. from 129, Holborn.

Dove - Court, Gunpowder - Alley, Shoe-Lane,—the second on the L. 95. Shoe-lane from towards

Gough-square

Dove-Court, St. Martin's-le-Grand,at 20, the third on the L. about fourteen doors from 66, Newgatestreet.

Dove Court, Old Jewry, -at 1, three doors on the R. from 12, Poultry, leading into Grocers-hall-court.

Dove-Court, Old Fish-Street-Hill,the first on the R. five doors from

204, Upper Thames-st. leading into Five-foot-lane.

Dove-Court, St. Swithin's-Lane .- the first on the R. from 10, Lombard-st. or by a narrow passage from 6, Lombard-st. leading to Bearbinder-lane.

Dove-Court, Pavement, Moorfields,at 5, four doors S. from Ropemakers st. the N. W. corner of

Moorfields.

Dove-Court, Dog-Row, Bethnal-Green,—the first on the R a few doors from Mile-end-turnpike

towards Bethnal-green.

Dove-Street, Poplar High-Street or Road,-is about 1 of a mile on the L. from the Commercial-road, op. the Black horse, on the W. side of Paradise-st. and Noble-st.

Dover-Place, Kent-Road,-part of the S. side, about  $\frac{1}{3}$  of a mile from the Elephant and Castle, it is the continuation of Rodney's buildings towards the Paragon.

Dover-Street, Piccadilly,—at 68, op. Arlington - st. St. James's, about \( \frac{3}{6} \) of a mile on the R. from the Haymarket, leading to Grafton-street and 156, New Bond-st.

Dover-Street, Blackfriars-Road, St. George's Field, ——is about  $\frac{1}{2}$  a mile on the L. from the bridge, nearly op. the Magdalen-hospital, and leads to Jamaica-row and York-place, Borough-road.

Dover-Yard, Dover-Street, dilly,—at 41, six doors on the L. from Piccadilly, leading to 7,

Berkeley-st.

Dowgate - Hill, Upper Thames -Street,-at 168, about 4 of a mile on the R. from London-bridge, extending to Cannon-street and Budge row, it is op. Walbrook from the Mansion-house.

Dowgate-Wharf, Dock, and Stairs, Upper Thames-Street,-op. Dowgate-Hill. See the last described. Down-Street, Piccadilly,—is near 3

of a mile on the R. from the Haymarket, the first E. from Parklane, it leads to Carrington-place and Hertford-st. Mayfair.

Downd's Yard, Rupert-Street, Haymarket,—at 36, the first on the L. in Rupert-st. from 7, Coventry-st. nearly op. Edmond's court.

Downing-street, Westminster,—on the S. side of the Treasury, by the N. end of King-st. or the second on the R. about ¼ of a mile from Charing-cross towards Westminster-abbey.

Downing and Mills's Wharf, Horselydown,—is nearly op. Thomas-st. the first E. from George-stairs, about  $\frac{2}{3}$  of a mile from London-

bridge.

Drake - Street, Red - Lion - Square, Holborn, at the N. W. corner of it, leading to Theobald's road, Devonshire-st. and Queen-sq.

Drapers-Alms-Houses, Kingsland-Road,—is about \( \frac{1}{4} \) of a mile on the R. from Shoreditch-church, nearly op. Huntingdon-st.

Drapers - Alms - Houses, Coopers-Row, Tower-Hill,—is about four doors on the R. in it, from Crutched-friars.

Drapers-Alms-Houses, Cross-Street, Newington,—by number 1, Cross-st. nearly op. Newingtonchurch.

Drapers-Alms-Houses, Beech-Lane, Barbican,—situate on the N. side, occupying nearly the whole of it.

Drapers-Alms-Houses, Whitechapel-Road,—at 160, forming part of the N. side, about eight or nine doors W. from the turnpike.

Drapers - Buildings, Old-Street,—is on the S. side, nearly op. the church, four or five doors E. from White-cross-st. late Well and Bucket-court.

Drapers-Buildings, London-Wall, at 62, op. Bethlem-hospital, the second on the L. and about ten or twelve doors from Winchester-st. towards Cripplegate.

Drapers-Gardens, London-Wall,—
is situate between Drapers-buildings and Drapers-hall, Throgmorton-st.

Drapers-Hall, Throgmorton-Street, at 27, about three doors on the R. west from Broad-st.

Drapers - Place, Old - Street, St. Luke's,—is op. 90, near the middle of the S. side, about eight doors E. from White-cross-st.

Drill-Place, Commercial-road, Lime-house,—is a few houses on the E. side the road, by the turnpike at the commencement of Poplar.

Drum - Court, Whitechapel High-Street,—at 50, the third on the L. about twenty-two doors from the church towards Aldgate.

Drury-Lane, Strand,—at 326, by the New Church, where the numbers begin and end, viz. 1 and 119, it extends to Broad-st. St. Giles's, and the W. end of Holborn, about of a mile in length.

Duchess-Street. See Dutchess-st.

Duck-Lane, Great Peter - Street, Westminster,—is about five doors on the L. east from Struttonground, and parallel to it, extending from Great Peter-street, to Orchard-st.

Duck-Lane, Edward-Street, Wardcur-Street, Soho,—at 10, about four doors on the L. from 95, Wardour-st.

Duck-Yard, Duck-Lane, Westminster,—at 44, the first on the R. in it, from Great Peter-st.

Ducksfoot-Lane, Upper Thames-Street.—at 145, the fourth on the R. about \( \frac{1}{8} \) of a mile from London-bridge.

Ducking - Pond - Mews, Shepperd's Market, Mayfair, - on the S.

side of the market.

Ducking-Pond-Row, Whitechapel-Road,—the first N. parallel to part part of it, viz. from 94 to 154, op. the London - hospital, extending from Bakers-row to North-row.

Dudley - Court, High - Street, St. Giles's,—at 22, near the church, leading into Denmark-court and Crown-St. Soho.

Dudley-Grove, Paddington,—is a short distance beyond the Green, on the Harrow-road.

Dudman's Court, Hunt's Row, Deptford,—near Dudman's yard, between Grove-st. and the Plough.

Dudman's Ship-Yard, Deptford,—on the S. side of George-stairs, about  $\frac{x}{5}$  of a mile below Greenland-dock.

Duffs - Court, Queen - Street, Borough,—at 99, the second on the L. from Union-st. towards Elackfriars-road.

Dufours-Place, Broad-Street, Carnaby-market or Golden Square, at 21, about eight doors W. from Poland-Street, Oxford-st.

Duke's Court (Little), Almonry, Westminster,—is the first on the L. about four or five doors from Dean-st.

Duke's Court, James-Street, Westminster,—at the E. end of it, a few yards on the R. from Castlelane facing York-st.

Duke's Court, St. Martin's Lane, Charing-Cross,—at 134, op. the church, the first on the L. from 487, in the Strand, leading into Castle-st. and the King's mews.

Duke's Court, Duke-Street, St. James's,—is about seven doors on the R. in it from 86, Jermyn-st. towards Pall-mall.

Duke's Court, Drury-Lane,—at 50, about nine doors S. from Longacre and about \( \frac{1}{4} \) of a mile from the New Church, Strand, in the op. direction, it extends to 27, Bow-street.

Duke's Court, Great Earl-Street, Seven Dials,—the first on the R. about seven doors from the Sevendials towards Castle-street, Longacre.

Duke's Court, Chick-Lane, West-Street, West-Smithfield,—is the second on the L. about twelve doors from Field-lane, Holbornhill, it leads to Sharp's alley and Cow-cross.

Duke's Court, Kingsland-Road,—
four doors on the R. north from
Union-st. about \( \frac{\tau}{5} \) of a mile from

Shoreditch-church.

Duke's Court, Crown-Street, Finsbury,—the first on the R. from Finsbury-sq. towards Sun-street and Bishopsgate.

Duke's Court, Fore-Street, Limehouse,—the first on the L. a few doors from the E. end of Narrow-st. op. Duke's shore, leading into Ropemakers-fields.

Duke's Court, Totterburn-Alley, Duke-Street, Borough,—the first on the R. in it from Duke-street, leading into Princes-rents and Lo-

man's pond.

Duke's Head - Passage, Ivy - Lane, Newgate-Street,—the second on the K. seven or eight doors from 30, Newgate-st. leading into Newgate-market.

Duke's Head-Court, White-Cross-Street, Cripplegate,—at 42, the third on the R. about fifteen or sixteen doors from 115, Fore-st.

Duke's Head-Court, Maze-Pond, Borough,—at 6, the first on the L. six doors from the corner of Guy's hospital, St. Thomas's street, leading into Steel's yard.

Duke's Place, Aldgate,—the termination of Duke-st. from 28, Houndsditch, or of King-st. and Creechurch-lane, from 87, Leadenhall-street.

Duke's Place (Little),—the termination of Mitre-court from 29, Aldgate by the pump, leading into the last described.

Duke's

Duke's Place, Duke's Row, Pimlico, —is a few doors from Queen's row, about ! of a mile on the L. from Buckingham-gate towards Chelsea.

Duke's Row, Pimlico High-Street or Road, --- is a part of the E. side of it, about \frac{1}{5} of a mile on the L. from Buckingham-gate towards Chelsea, extending from Princesstreet (opposite Arabella-row) to Brewer-st.

Duke's Row, New-Road, Sommers-Town,—is about 1 of a mile on the L. from the Turnpike, Battlebridge, towards Marybone, leading from op. Sommers-place West to the N. E. corner of Tavistocksquare.

Duke's Shore, Fore-Street, Limehouse,—the first on the R. about five doors from the E. end of

Narrow-st.

Duke-Street, Manchester-Square, about the middle of the S. side of it, extending to 171, Oxford-st. about 3 of a mile on the L. from Tyburn-turnpike.

Duke-Street, Grosvenor-Square,—at the N. E. corner of it, extending to 277, Oxford-street, opposite

the last.

Duke-Street, Portland-Chapel,—is on the W. side of it, and forms the first W. parallel to part of Great Portland-st. extending from 33, Queen Ann-street East to New Cavendish-st.

Duke-Street, Westminster.—the first W. parallel to part of King-st. extending from Crown-st. to Delahay-street and Great Georgestreet, three doors from St. James's

park.

Duke - Street, King - Street, St. James's,—the first on the R. five doors from the W. side of St. James's square, extending to 182, Piccadilly, opposite Burlingtonhouse.

Duke-Street, Adelphi,-the first S. parallel to part of the Strand, say from 32 to 50, or the second on the L. in Villers-st. seven or eight doors from 32, in the Strand, it leads into John-st.

Duke-Street, Lincoln's-Inn-Fields .at 52, on the W. side under the arch, extending to Great Wild-st. and leading by Princes-st. to 123,

Drury-lane.

Duke-Street, Great Russell-Street, Bloomsbury,—at 42, about the middle of the S. side, extending to Brewer-st. and leading to Bowstreet, and Broad-st. St Giles's.

Duke-Street, West Smithfield,-at 52, the S. E. corner, leading into Little-Britain and to 175, Alders-

Duke-Street, Worship-Street, Finsbury,—the first on the R. from Paul-st. towards the Curtain-

Road.

Duke-Street, Long - Alley, Moorfields,—the third on the R. in it from Worship-st. and nearly op-Primrose-st. from 110, Bishopsgate-without.

Duke-Street, Houndsditch,—at 27. the first on the L. from Aldgate,

extending to Duke's place.

Duke-Street, Aldgate High-Street,-19, four doors W. from Houndsditch, extending to the last described, and is continued by Bevis-marks and Cammomilest. to Bishopsgate-st.

Duke-Street, Old Artillery-Ground,intersects Union-st. nine doors from 69, Bishopsgate-without, extending from Artillery-lane to

Fort-st.

Duke-Street, Turk-Street, Bethnal-Green,—is about the middle of the E. side, forming the first S. parallel to King-st. and extending to Gibraltar-row.

Duke-Street, St. George's in the East,—the fifth E. parallel to part

of Cannon-st. New-road, extending from Upper Chapman-street to Lower Ditto, or the N. continuation of Union-st. from op. Blue-gate-fields, Back-lane, leading to Dock-st. and the Commercial-road.

Duke-Street, Westminster-Bridge-Road, St. George's Fields,—the first on the R. from the Obelisk towards the Asylum, leading to the middle of Tower-street.

Duke-Street, Borough,—the E. continuation of Charlotte - street, Elackfriars-read, extending from Gravel-lane, to Pepper-st. and is continued by Queen-street and Union-street, to 219, High-street, Borough.

Duke-Street, Mint-Street, Borough,the third on the R. from 156, High-st. op. St. George's church, leading into Peter-st. three doors

W. of Red-cross-st.

Duke of York's Passage, Royal Hospital-row, Chelsea, -the first on the R. in it from Little Sloane-st. towards the Hospital, leading to Turk's row.

Dulwich-Alms-Houses, Pesthouse-Row, St. Luke's,—by the N. W. corner of St. Luke's hospital.

Dulwich-Alms-Houses, Lamb-Alley, Bishopsgate-st. See Allen's.

Duncan-Place, Leicester-Place, Leicester-Square,—at 14, two doors from the N. E. corner of the square.

Duncan-Place, City-Road,—is part of the N. side of it, extending from the New-river towards Highst. Islington, about 1½ of a mile

from Finsbury-square.

Duncan - Street, Red - Lion - Street, Goodman's Fields,—at 6, the second on the R. about twelve doors from 30, Whitechapel Highstreet, it leads to Half - moon - alley.

Duncan-Terrace, City-Road,-ex-

tends from Duncan-place on the N. W. bank of the New-river towards Islington.

Duncomb-Court, Cock-Lane, Shoreditch,—the fourth on the L. from Church-st. or the first on the R. from Austin-st. behind Shoreditch-church, nearly facing Castlestreet.

Dundee-Arms-Wharf, Wapping, is about  $\frac{1}{8}$  of a mile below Wapping-church, and nearly op. 130,

Wapping-street.

Dundee-Wharf, Wapping,—a few doors on the R. below Hermitagebridge, between Smith's ways and Briant's wharf, near a mile E.

from London bridge.

Dunk-Street, Chapel-Street, Mile-End, New Town,—the first on the L. three or four doors from Great Garden-street, Whitechapelroad, it extends to 86, Church-st. being the first E. parallel to High-st.

Dunning's Alley, Bishopsgate-Without,—at 151, the first S. parallel to part of Sun-st. extending to

Peter-st.

St. Dunstan's Alley, St. Dunstan's Hill,—on the N. side the church, three doors on the R. from 10, Great Tower-st. leading to 10, 1dol-lane.

St. Dunstan's Church, St. Dunstan's Hill, Tower-Street,—on the S.

side the last described.

St. Dunstan's Church, Fleet-Street,at 185, about seventeen doors E.

from Temple-bar.

St. Dunstan's Church, Stepney,—
is about \( \frac{1}{4} \) of a mile N. from the
Commercial-road by White-horsestreet, Ratcliffe, and near \( \frac{1}{2} \) a ditto
from Mile-end, by Stepney-green.

St. Dunstan's Court, Fleet-Street, at 160, about the middle of the N. side, it leads to the Hole in the

Wall public-house.

St. Dunstan's Hill, Great Tower-Street, Street, -at 10, op, Mincing-lane, Durham-Row, Church-Row, Stepextending to 81, Lower Thamesstreet, being the first E. from Billingsgate.

St. Dunstan's Place, Stepney, -- is facing the W. side the Churchyard, by the Ship public-house.

St. Dunstan's Place, Brook-Street, Ratcliffe, -is op. 43. near Stepneycauseway, it leads into Schoolhouse-lane.

Dunster's Court, Old-Bailey,-the third on the R. from Snow-hill

towards Ludgate hill.

Dunster-Court, Mincing-Lane,-two doors on the L. from 42, Fenchurch-st.

Durand's Wharf, Rotherhithe, -is about 4 of a mile below Cuckold's Point and near 3 of a mile above Greenland-dock.

Durham-House, Chelsea,—the last house in Durham-place, Great Smith-st. towards Paradise-

Durham - House, Hackney - Road. See Durham-Place, Ditto.

Durham-Place, Chelsea, --- situate on the W. side the hospital, extending from Ormond-row, Paradise-row, towards Smith-st. and the King's road.

Durham-Place-Mews, Chelsea, -situate between Durham-place and Ormond-row, and is the N. W.

parallel to Paradise-row.

Durham-Place East, Hackney-Road, part of the S. side, about 3 of a mile on the R. from Shoreditchchurch, the continuation of Durham-place West.

Durham - Place West, Hackney -Road,-part of the S. side, extending from James - place to

Durham-place East.

Durham-Place, Wolsingham-Place, Lambeth, -extends from the house called the Three Stags to Wallersplace, leading towards the Obelisk.

ney, -is a part of it which adjoins the N. E. corner of the churchyard.

Durham-Street, Strand .- at 64, about fof a mile on the R. from Charingcross, extending to William-st. and leads by a dark passage to the Adelphi-wharfs.

Durham-Yard, West-Street, West-Smithfield,—the first on the R. about four doors from 86, the N.

W. corner of Smithfield.

Durweston - Street, Baker - Street, Marybone,-the fourth on the L. about 1 of a mile from the N. E. corner of Portman-sq. leading to Upper Durweston-st.

Durweston - street (Little), Marybone,—at 19, in the last described, opposite Montague-Mews North, about six doors on the R. from Gloucester - place, it leads to York-st.

Durweston-Street (Upper),—the E. continuation of John-st. from the Edgware - road, extending (at present) from Homer-row Homer-st.

Dutchess - Mews, Dutchess - Street, Mary bone, -near the W. end of it, extending to New Cavendish-st. is behind part of the W. side of Portland-place from 62 to 66.

Dutchess-Street, Marybone, -intersects Portland-place at 2, and extends from 17, Duke-st. by Portland-chapel, to 2, Mansfield-st.

Dutch-Church, Auslin-Friars, - is op. 25, about 4 or 5 doors on the R. from 67, Old Broad-st. under the archway.

Dutch - Prize - Office, Old Broad-Street,-at 55, about fifteen doors on the L. from Throgmorton-st. nearly op. the Excise office.

Dutsom's Ways, Wapping, -between King Edward's stairs and New Crane, about 14 mile below London-bridge.

Dyba!'s

Dybal's Buildings, Pear-Tree-Street, Lambeth Lower Marsh,—is behind Pear-tree-row about the middle of the N. side of the Marsh.

Dyers-Alms-Houses, City-Road, is by the Turnpike, near 1 mile on the L. from Finsbury-square,

op. Anderson's buildings.

Dyer's Buildings, Holborn-Hill, at 18, about eleven doors W.from Fetter-lane, it leads to Dyer's buildings passage and 40, Castle-st.

Dyer's Buildings Passage, ——leads from Dyer's buildings to 40,

Castle-street.

Dyer's Court, Noble-Street, Forster-Lane, Cheapside,—at 31, about nine doors on the L. from St. Ann's Lane.

Dyer's Court, Aldermanbury,—-at 10, the second on the R. ten

doors from Lad-lane.

Dyer's Court, James - Street, St. Luke's,—the first on the R. four or five doors from 37, Featherstone-street, City-road.

Dyer's Court, Whitechapel High-Street,—at 52, the second on the L. about twenty doors from Whitechapel-church towards Aldgate.

Dyers - Hall, Elbow - Lane, Upper Thames-Street,—is two doors on the R. from 14, Dowgate-hill.

Dyers-Hall-Wharf, Upper Thames-Street,—at 95, about  $\frac{1}{8}$  of a mile on the L. from London-bridge, called also the Steel-yard.

Dyer's Place, Sommers-Town,—is part of the N. side the New-road to Marybone, and is a few doors on the R. in it, from the Turnpike, Battle-bridge.

Dyer-Street, William-Street, Blackfriars-Road,—at 18, extending to Gravel-lane, or the first S. parallel to part of George-street, say from

numbers 16 to 30.

Dyers-Wharf, Stangate, Lambeth, the third wharf above Westminster-bridge, by Searls's, the boat-builder.

Dyot - Street, Broad - Street, St. Giles's. See Diot.

## E

RAGLE - COURT, St. John's Lane, Clerkenwell,—at 5, the first on the L. and five doors from St. John-st. West Smithfield, leading into Red-lion-st.

Eagle - Court, Eagle - Street, Red -Lion - Square,—at 7, Dean-st. about six doors on the R. from 92, High Holborn, leading into

Eagle-st.

Eagle-Court, White-Hart-Yard, Drury-Lane,—the second on the L. from 83. Drury-lane, leading into Angel-court and to 335, Strand.

Eagle & Child-Alley, Fleet-Market,at 61, the first on the R. about fifteen doors from Holborn-hill, extending to 39, Shoe-lane.

Eagle and Child - Court, Princes-Street, Lambeth,—the first on the R. about three or four doors from Broad-st. leading to Fore-st. and the side of the Thames.

Eagle Insurance-Office, —at 83, Cornhill, about the middle of the N. side, five or six doors E. from

the Royal-Exchange.

Eagle-Place, Mile-End-Road,—on the N. Ade, about ¼ of a mile on the L. below the Turnpike, op. 30, Assembly-row, it leads to Fuller's alms-houses.

Eagle-Street, Piccadilly,—at 212, the first on the L. about  $\frac{1}{8}$  of a mile from the Haymarket, extend-

ing to 28, Jermyn-st.

Eagle-Street, Red-Lion-Square,—at 65, Red-lion-st. the first on the L. about fourteen doors from 72, High-Holborn, extending to Kingsgate-st.

Earl's

Earl's Court, Little Newport-Street, Long-Acre, is about five doors on the L. from Castle-st. leading 19, Cranbourne-st. Leicestersquare.

Earl's Court, Great Earl - Street, Seven-Dials,—the second on the R. about ten doors from the Sevendials, leading to Castle-st. Langley-st. Long-acre.

Earl-Street (Great), Seven-Dials, St. Giles's,—extends from the E. side of the Seven-dials to Castle-st. by Gyfford's brewery, or is op. Cross-

lane from 106, Long-acre.

Earl-Street (Little), Seven-Dials, -is op. Great Ditto, extending to the W. end of Monmouth-st. and is continued by Mocr-st. to Greek-st. Soho.

Earl-Street, Blackfriars, --- the first on the R. north from the bridge, extending to St. Andrew's hill, is continued E. by Upper Thames-st.

to London-bridge.

Earl - Street, London - Road, George's Fields,—the first on the L. about sixteen doors from the Obelisk, towards the Elephant and Castle, it extends to Market-st. and is continued by Amelia-row towards the King's Bench.

Easley's Mews, Wigmore - Street, Marybone, - at 24, facing Marybone-lane from 158, Oxford-st.

East-Court, East-Street or Lane, Walworth, --- the first on the R. about three or four doors from Walworth high-st. or road.

Eastcheap (Great),—the E. continuation of Cannon-st. extending from Crooked-lane to Gracechurch-st. or the third on the L. in Fish-st. hill, N. from London-bridge.

Eastcheap (Little),-is op. Great Ditto, or the second on the R. in Fish-st. hill, N. from London-bridge, extending from 47, Gracechurch-st. to Little Tower-st.

Eastern Dispensary, Great Ayliffe- East-Lane, Bermondsey,-op. East-

Street, Goodman's Fields,-46, about six doors W. from Redlion-st. Whitechapel.

East-India Alms-Houses, Poplar,is about 1 of a mile on the L. in the High-st. or road, from the Commercial-road, nearly opposite Queen-st. and the Spotted-dog.

East-India - Chambers, Leadenhall-Street,-at 23, three doors on the R. east from Lime-st. or the India-house, and op. St. Mary

East-India-Dock, Blackwall,-at the E. end of Poplar high-st. or road, and on the N. side of Perry's dock, about a mile E. from Limehouse-church and 31 miles from

the Royal-Exchange.

East-India-Dock-Road, Limehouse,branches off to the L. from the Commercial-road, op. Gill-st. a few doors E. from Limehousechurch, and extends to the Dock gate, is near a mile in length.

East-India-Dock-Company's-House, Lime-Street-Square,—is number 3, facing the entrance from Lime-

street.

East - India - House, Leadenhall-Street,—the large stone building on the S. side, thirteen doors on the R. from Gracechurch-st. or from Cornhill, forming the corner of Lime-st.

East-India Military-Fund-Office,-

at 4, Lime-street-square.

East-India-Tavern, Blackwall,—on the N. side the Dock-gate, and N. end of Robin-hood-lane, from Poplar high-street or road.

East-Lane, Kent-Road,—is the sixth on the R. about 1 of a mile below the Bricklayers-arms, it leads into the Walworth high-st. road, at the distance of  $\frac{1}{2}$  a mile in that on the L. from the Elephant and Castle, it is nearly ? of a mile in length.

lane-

lane-stairs, about & of a mile below St. Saviour's dock, it leads to the Neckinger-turnpike, Parker's

row, &c.

East-Lane-Stairs, Bermondsey, - op. East-Lane, about a mile below London-bridge and & of a mile W. from Rotherhithe-church, nearly facing Union-stairs, Wapping.

East-London Water-Works-Office,at 14. St. Helen's Place, a few doors on the L. from 46, Bishops-

gate-within.

Eastman's Court, Wentworth-street, Spitalfields,—a few doors on the L. from Bell-lane, nearly facing Old Castle-st. from 120, Whitechapel high-st.

East-Mews, East-Street, Lambeth,the first on the R. from East-pl. Walcot-place, towards Lambeth-

walk.

East - Passage, Long - Lanc, Smithfield,—the first S. parallel to part of it, extending from King-street

towards Aldersgate-st.

East-Place, Lambeth,—a part of the W. side of the Surrey-road from Westminster - bridge, extending fromWalnut-tree-walk to Pownallterrace, about 3 of a mile on the R. from Westminster-bridge.

East-Place, East-Street, West-Square, St. George's Fields,—three or four doors on the L. from the

S. E. corner of the square.

East-Place, Poplar High-Street or Road,—is about 1 a mile on the R. from the Commercial-road, and the first E. from the Harrow Public-house, or the King's road.

East-Row, Winkworth's Buildings, City-Road,—the N. continuation of it on the L. extending Clack's buildings, and is about 🚦 of a mile N. from Finsburysquare.

East-Smithfield. See Smithfield.

East-Street, Manchester-Square,-the

street, extending from 4, Blandford-st. to David-st. leading to York-place and the New-road, it is about \( \frac{1}{4} \) of a mile in length.

East-Street, Red-Lion-Square, Holborn,—the sixth on the L. near 1 of a mile from 71, High-Holborn, along Red-lion-st. extending to New North-st.

East-Street, Spitalfields-Market,extends from the middle of the E. side of it, to 35, Red-lion-st.

East-Street, West-Square, St. George's Fields,—at the S. E. corner, or the continuation of the E. side of the said square, from West-st. Prospect-place.

East-Street, Walworth,—that part of East-lane which is next to Walworth High-street or road.

See East-lane.

East-Street, Lambeth,—is about ? of a mile on the R. from Westminster-bridge towards Kennington-cross, is nearly op. Chester-st. and Market-street, it extends to William-st, and leads to Gray's walk and Lambeth-walk.

Eaton-Lane, Pimlico High-Street or Road. See Little Eaton-Street.

Eaton-Place, Little Eaton-Street, Pimlico High-Street or Road,about the middle of the N. side, the first on the R. from Pimlico towards Ranelagh-st.

Eaton-Street, Pimlico,—the third on the R. and near i of a mile from Buckingham-gate towards Chelsea, it extends to Ranelagh-st.

Eaton-Street (Upper), Pimlico,—is op. the last, or the continuation of Grosvenor-place from Hyde-parkcorner, extending from the King's road to Ranelagh-st.

Eaton-Street (Little), Pimlico High-Street or Road,—the second on the R. near 1 of a mile from Buckingham-gate towards Chelsea, it extends to Ranelagh-st.

first E. parallel to part of Baker- Ebden - Court, Pearl - Row, St.

George's

George's Fields,—is op. 19, by the corner of New-st. on the L. from the N. E. fide the Obelisk.

Ebenezer-Chapel, Brill-Place, Sommers-Town,-is on the N. side of it, also behind 15, Chapelpath.

Ebenezer Chapel, Shadwell High-Street,—at 240, about ten doors

W. from Union-st.

Ehenezer - Chapel, Albion - Street, Rotherhithe.—is a few doors on the R. in it from Neptune-st. about is of a mile E. from the Lower-road to Deptford.

Ebenezer - Court, Ebenezer - Street, London-Road, St. George's Fields,is about six doors on the R. from 15, in the London-road by the

Philanthropic-reform.

Ebenezer-Place, Commercial Road, Limehouse,—is part of the S. side, about \( \frac{1}{5} \) of a mile on the R. below Limchouse-church, extending from Penson-pl. to Gun-lane.

Ebenezer-Place, London-Road,-19, the first on the R. fom the Obelisk, towards the Elephant and Castle, it is situate on the N. side the Philanthropic-reform and leads towards Lambeth.

Ebenezer-Place, Cherry-Tree Alley, St. Luke's,—the second on the R. from 118, Bunhill-row, or the second on the L. from 86, Whitecross-st. in the op. direction.

Ebenezer-Place, Kennington-Lane,part of the N. side, about \( \frac{1}{8} \) of a mile on the R. from the Plough and Harrow or from Church-row. Newington, towards Kenningtoncross.

Ebenezer-Row, Kennington-Lane,the first on the R. from the Plough and Harrow, extending from the E. end of Ebenezer-place to the

Ebenezer - Square, Gravel - Lane, Houndsditch, -is nearly facing Fireball-court, from 131, Hounds-

ditch, and leads into Stoney-lane and Petticoat-lane.

Ebenezer-Street, London-Road, St. George's Fields, -at 19, the first on the R. from the Obelisk by the Philanthropic-reform, being that end of Ebenezer-place which adjoins the London-road.

Ebenezer - Street, Plumbers - Street, City-Road,—the first on the L. from Caroline-place, extending to Trafalgar-st. it is near 1 a mile

N. from Finsbury-sq.

Ebury-House, Ebury-Street, Five-Fields, Chelsea,—at the S. end of the said street, between Grosve-

nor-row and Queen-st.

Ebury-Place or New Ranelagh-Street, Five-Fields, Chelsea, -is about the middle of the E. side of Fivefields-row, adjoining Ecclestonest. Belgrave-place.

Ebury-Place, Kemps-Row, Chelsea, or Pimlico, --- nearly op. Ranelagh-walk, about 2 of a mile from Buckingham - gate, it leads to Avery-farm-row or Flask-row.

Ebury-Street, Five-Fields, Chelsea,the continuation of Five-fieldsrow, extending from the path which leads to Five-fields-chapel, to Grosvenor-row, and Queen-st.

Ecclestone-Street, Lower Belgrave-Place, Pimlico,—the fourth on the R. ½ a mile from Buckinghamgate towards Chelsea, leading to the Five-fields.

Eden-Street, Hampstead-Road, the first on the L. a few doors from Tottenham - court - road, and the first S. from Henry-st.

Ede's Yard, Brompton High-Street or Road,—the second on the R. about i of a mile from Knightsbridge, nearly op. New-st.

Edgware-Road, Tyburn-Turnpike,at the W. end of Oxford-st. where the numbers begin and are continucd in succession to Chapel-st. Paddington, at the corner of which is 101, this extent is nearly  $\frac{3}{4}$  of a mile.

Edinburgh - Castle Coach - Office, Strand,—at 322, on the W. side the New-church, nearly opposite Somerset-place.

Edith - place, Bird - Cage - Walk, Hackney-Road,—the first on the L. a few doors from the Nag's head towards Shoreditch-church.

Edmonds - Court, Princes - Street, Soho,—at 27, three doors on the R.southfrom Compton-st. leading into Rupert-st. Coventry-st. and the Haymarket.

Edmonds-Place, Union-Street, St. George's Fields,—the first on the R. from the London-road towards

West-square.

Edmond-Street, Battle-Bridge, St. Pancras,—is situate on the N. side the Smallpox-hospital, entrance by the Maiden-head publichouse.

St. Edmond the King's Church, Lombard - Street,—by 60, two doors E. of Birchin-lane and nearly op. Clement's-lane.

Edward-Court, Edward-Street, Cavendish-square,—at 14, about four doors S. from Queen Ann-street East.

Edward's Court, Oxendon-Street, Haymarket,—at 29, about five doors on the L. from Coventry-st.

Edward's Court, New Round-Court, Strand,—about three doors on the L. from 417, Strand.

Edward's Mews, Duke Street, Manchester-Square,—at 35, the third on the L. about fifteen doors from 175, Oxford-st.

Edward-Place, Old-Street-Road, is a few yards on the R. from the Curtain-Road towardsShoreditchchurch.

Edward-Place, Hackney-Road, forms part of the S. side adjoining Brighton-place, a few doors on the R. east from Allport's nursery, and about \( \frac{1}{2} \) of a mile from Shoreditchchurch.

Edward-Place, Westminster-Bridge-Road, St. George's Fields. See Asylum-Buildings.

Edward-Street, Cavendish-Square, the N. continuation of Bolsoverstreet, from 113, Oxford-street, extending from Margaret-st. to Queen Ann-st. East.

Edward-Street, Manchester-Square, the first parallel to the S. side of it, or the third which intersects Duke-st. from 174, Oxford-st. it extends from Seymour-street to Wigmore-st.

Edward - Street, Wardour - Street, Soho,—at 95, the third on the R. from 381, Oxford-st. it extends to 86, Berwick-st. and is continued by Broad-st. to Carnaby-market.

Edward-Street, Church-Street, Bethnal-Green,—at 116, about <sup>1</sup>/<sub>3</sub> of a mile on the R. from 65, Shoreditch, being the second below Brick-lane.

Edward-Street, Mile-End, New-Town. See King Edward-st.

Edward-Street, Blackfriars-Road, the third on the L. about \(\frac{1}{3}\) of a mile from Blackfriars-bridge towards the Obelisk, leading to Union-st. and Bear-lane.

Edward-Street, Kennington-Lane,—
the N. parallel to a part of it, behind White-hart-place, extending from Market-st. to Golden's place.

Edward-Yard, Edward-Street, Cavendish-Square,—at 14, about four doors S. from Queen Ann-st. East, leading to Swan-passage and 99, Great Portland-st.

Egleton's Buildings, Paradise-Place, Paradise-Street, Marybone,—the first on the L. from 6, Paradise-st.

Egleton's Place, Twisters-Alley, Bunhill-Row, St. Luke's,—the first on the R. six doors from 102, Bunhill-row, towards Whitecrossstreet.

Eight-

Eight-Houses, Lower Road, Deptford,—a row near the three milestone from London-bridge, between China-hall and the half-wayhouse, about & of a mile from either.

Elbow-Lane, Upper Thames-Street,—
the first N. parallel to part of it,
near \( \frac{1}{4} \) of a mile W. from Londonbridge, extending from Dowgatehill to College-hill, or the third
on the R. from the Mansion-house,
continuing down Walbrook.

Elbow-Lane (Little), Upper Thames-Street,—at 175, leading into the

last above described.

Elbow-Lane, Shadwell High-Street,the first S. parallel to part of it, say from 23 to 38, extending from New Gravel-lane (four doors from High-st.) to Farmer-st.

Elbow-Row, City-Gardens, City-Road,—the first on the L. a few doors from the turnpike by An-

derson's Buildings.

Elder-Street, White-Lion-Street, Spitalfields,—the second on the L. about fourteen doors from 13, Shoreditch, being the first E. parallel to Blossom-st.

Eldon-Buildings, Bagnige-Wells, is the first row on the L. from the Wells towards Pentonville.

Eleazer-Place, Lambeth-Walk,—is part of the W. side, facing Chapman's Gardens or Union-st. from Walcot-place.

Elephant and Castle-Court, Kent-Street, Borough,—at 218, about 4 of a mile on the R. from St.

George's church.

Elephant and Castle, Newington,—about one mile nearly S. from London-bridge, continuing Highst. Blackmore-st. and the Causeway, and a little above \(\frac{1}{4}\) of a mile S. E. from the Obelisk, St. George's fields, along the Londonroad.

Elephant-Lane, Rotherhithe,—at

314, Rotherhithe-st. the first W. from the church, leading to Neptune-st. and the Lower Road to Deptford.

Elephant-Stairs, Rotherhithe,—op. Elephant-Lane, is near  $1\frac{1}{2}$  of a mile below London-bridge, and op. Execution-dock, Wapping.

Elgers-Place, Essex-Street, Whitechapel,—the N. end of Elgers-

square.

Elgers-Square, Essex-Street, Whitechapel,—the fourth on the L. from 105, Whitechapel High-st. near Wentworth-st. Spitalfields.

Elizabeth-Court, Whitecross-Street, St. Luke's,—at 146, the second on the L. about fifteen doors from op. the church, Old-st. also four doors N, from Banner-st.

Elizabeth - Court, Phoenix - Street, Spitalfields,—the second on the R. about fourteen doors from 162, Brick-lane, or the second on the L. from 38, Wheeler-st. leading into King-st.

Elizabeth-Court, Hickman's Folly, Dock-Head,—is near the E. end of it, and the last on the R. to-

wards Rotherhithe.

Elizabeth-Place, Great Peter-Street, Westminster,—is about six doors E. from New Peter-st. and the fourth on the R. from Struttonground, nearly op. Leg-court.

Elizabeth - Place, George - Street, Bethnal-Green,—is on the N. W. side of Patriot-square, near the

Green.

Elizabeth-Place, Brook-Street, Ratcliffe,—about six doors on the Lafrom Sun-tavern-fields, nearly

op. Love-lane.

Elizabeth-Place, Black Prince-Road, Lambeth,—part of the N. side, a few doors on the R. from Princesplace, Kennington-cross, leading to Workliouse-lane and Lambethbutts.

Elizabeth-Place, Westminster-Bridge-Road. Road, St. George's Fields,—a few houses on the N. side, near the Obelisk, extending from the Freemasons-school to Melina-place.

Elizabeth-Place, Webber-Row, St. George's Fields,—is about the middle of the N. side, between Ann's place and Duke-st.

Elizabeth - Place, Prospect - Row, Neckinger-Road, Bermondsev .- is two or three houses adjoining Richmond-hall on the E. side the Marine-crescent, nearly op. Printersplace, and about i of a mile on the L. from the turnpike towards Jamaica-row.

Elizabeth-Street, Hans-Place, Sloane-Street,—at 46, the N. W. corner, extending to North-st. and leading to Queen-st. and the High-

road, Brompton.

Elizabeth-Street, Hackney-Road,is about  $\frac{3}{4}$  of a mile on the R. from Shoreditch-church, situate between Durham-place West, and James's Place.

Elliott's Court, Old-Bailey, ——the fourth on the R. about ten or twelve doors from Snow-hill, or six doors N. from Fleet-lane in

the op. direction.

Elliott's Court, Elliott's Row, St. George's Fields,-the first on the R. about five or six doors from Prospect place towards Pleasant-

Elliott's Row, Prospect-Place, St. George's Fields,—the third on the L. from the Elephant and Castle towards West-square, ex-

tending to Pleasant-row.

Elliott's Row, Bethnal-Green-Road,the first S. parallel to a part of it, about 2 of a mile from 65, Shoreditch, extending from White-st. to Thoma-ist, and is behind the Admiral Cornwallis Public-house.

Ellis-Square, Penton - Street, Walworth, --- the second on the L. along Amelia-st. from Walworth High-st. or road, or a few doors on the R. from Penton-place in the op. direction.

Ellison-Street, Petticoat-Lane, -the third on the L. from 41, Aldgate High-st. a few doors N. from

Little Middlesex-st.

Elm-Court, Middle Temple-Lane, Temple-Bar,-the second on the L. from 6, Fleet-st. leading into Fig-tree-court and King's-benchwalk.

Elm-Court, Elm-Street, Gray's-Inn-Lane, -about three doors on the L. from 86, Gray's-inn-lane and near the same distance from Mount Pleasant, Coldbath-fields.

Elm-Court, Elm-Place, Fetter-Lane,about the middle of it, a few doors from 108, Fetter-lane.

Elm - Place, Fetter - Lane, Fleet -Street,-at 108, about the middle of the W. side, leading into Cursitor-st. & to 40, Chancery-lane.

Elm-Place, Walworth High-Street or Road,-about + of a mile on the L. from the Elephant and Castle, nearly op. the Terrace.

Elm-Street, Gray's-Inn-Lane,—at 85, near 1 of a mile on the R. from Middle-row, Holborn, leading into Mount Pleasant and Baynes-row, Coldbath-fields.

Elsworth-Place, Golden-Lane, Barbican. See Colliers-Court.

Ely-Chapel, Ely-Place, Holborn-Hill.—at 14, and is that number of doors on the L. from 102, Holborn-hill.

Ely-Court, Holborn-Hill,—at 117, about seven doors on the R. west

from Hatton-garden.

Elv-Place, Holborn-Hill,—at 101, the third on the R. about twentyfive doors from Fleet-market, nearly op. St. Andrew's church.

Elv-Place, West-Square, St. George's Fields,—at the N. W. corner of it, leading to Prospect-place, or the sixth on the L. along Prospect-

place,

place, about ‡ of a mile from the Elephant and Castle towards Lambeth.

Emanuel's Hospital, James-Street, Westminster,—is about ¼ of a mile on the R. from Buckinghamgate, also near the W. end of

gate, also near the W. end of York-st. from Tothill-st. and the Abbey in the op. direction (called also Lady Dacre's Alm-houses).

Embroiderers-Hall, Gutter-Lane, at 36, about ten or twelve doors on the L. from 132, Cheapside.

Emery-Hill's Alms-Houses, Rochester-Row, Tothill-Fields, Westminster,—is a part of the said row, near the middle, about \( \frac{1}{4} \) of a mile S. E. from James-st. bearing to the R. and nearly facing the W. end of the Grey-coat-school.

Emigrant-Office,—at 10, Queenstreet, Bloomsbury, five or six doors on the R. from the W. end

of Hart-st.

Engine-Street, Piccadilly, the fourth on the L. about \(\frac{1}{4}\) of a mile from Hyde-park-corner, and nearly \(\frac{2}{3}\) of a mile in the op. direction from the Haymarket, it leads into Sneads-court and Brick-st.

England-Row, Poplar High-Street or Road,—about  $\frac{1}{3}$  of a mile on the L. below the Commercial-road, nearly op. the Harrow Public-house or the King's road.

English-Copper-Company's - Wharf, Upper 'I hames-Street,——is between numbers 12 and 15, about is of a mile on the R. from Blackfriars-bridge, adjoining Horseshoe-wharf.

English-Wharf, Strand,—on the E. side of Arundel-stairs, entrance by Water-st. behind the Crown and Anchor, 192, in the Strand.

Englishman Newspaper-Office,—at 5, Hind-court, four doors on the L. from 147, Fleet-st.

Enoch - Court, Goodman's Yard, Goodman's-fields,—the second on or the third on the R. from 1, Mansel st. in the op. direction.

Epping-Place, Mile-End Road,—on the S. side, about a mile on the R. from Aldgate-pump, extending from the turnpike to Mileend-grove and leading towards Stepncy-green.

Equitable-Assurance-Office, Bridge-Street, Blackfriars,—the eighth house on the R. from the bridge, or the second on the L. from

Earl-st.

St. Ermin's Hill, Little Chapela Street, Westminster,—about the middle of it, op. St. Margaret's burying-ground, leading to Snow's Rents and the Broadway, op. Queen-square.

Essex-Alley, Essex-Street, Whitechapel,—the last on the L. from 105, Whitechapel High-st. leading into Wentworth-st. op. Rose-

lane.

Essex-Court, Essex-Street, Whitechapel,—the fourth on the L. from 105, Whitechapel High-st, or the second on the R. from Wentworth-st. in the op. direction.

Essex-Court, Middle Temple-Lane, Temple-Bar,—the western-side of Brick-court, being the first on the R. from 4, Fleet-st. leading to Devereux-court and Essex-st.

Essex-Place, Rotherhithe-Street,—at 170, about twelve doors on the Laabove the Horseferry and twenty-seven doors below Globe-stairs in

the op. direction.

Essex-Place, Workhouse-Lane, Lambeth,—is part of the S. side, adjoining the Workhouse, and the first row on the R. from Lambethbutts towards Kennington-cross.

Essex-Street, Strand,—at 210, the first on the L. about twenty-four doors from Temple-bar, extending to Essex-wharf and the Thames.

Essex-

Essex-Street (Little), Strand, -the! first on the R. in the last mentioned street, and about nine doors from 210, in the Strand, extending to Milford-lane.

Essex-Street, Bouverie-Street, Fleet-Street,—the second on the R. from 62. Fleet st. or at the S. end of Lombard-st. from 56, Fleetstreet, leading into Temple-lane.

Essex-Street, Kingsland-Road, -is op. the Ironmongers-alms-houses, and about 1 of a mile on the L. from Shoreditch-church, extending to Hoxton-town nearly opposite-Gloucester-st.

Essex - Street (Little), Kingsland -Road,—the first on the R. about six doors in the last mentioned street from Kingsland-road, leading

to Savannah-place.

Whitechapel High-Essex-Street, Street,—at 105, about 4 of a mile on the L. below Aldgatechurch, nearly opposite Red-lionstreet, it leads to Wentworth-st. nearly opposite Rose-lane, (late Catherine-wheel-alley).

Essex-Street, Mile-End Old-Town,the first W. parallel to part of Cannon-st. New-road, extending from 38, Charlotte-st. (four or five doors on the L. from the said road) to the Commercial-road.

Essex-Wharf, Essex-Street, Strand,at the botton of the street from 210, in the Strand.

St. Ethelburga's Church, Bishopsgate-Without, - behind 54, on the E. side of St. Helen's Place.

Europe-Place, St. John's Row, Ratcliffe-Row, St. Luke's, -is about the middle of the S. side, about fifteen doors on the R. from 41, Brick-lane.

Evangelist - Court, Little Bridge-Street, Blackfriars,-the first on the L. a few yards W. from Cockcourt, 18, Ludgate-hill.

Evans-Court, Basinghall-Street, -at

45, about six doors on the L. from London-wall, or the last on the R. from 29, Cateaton-st. in the op. direction.

Evan's Place, Star-Corner, Bermond. sey,-about 1 of a mile on the R. from Bermondsey-church towards the Bricklayers-arms, facing the Grange-road.

Evan's Rents, Turners-Square, Hoxton,-the N. W. corner of the said square, leading towards Ivy-

Evan's Row, Middlesex - Street, Sommers-Town,-is part of the E. side, about the middle, say between Chapel-path and Phœnixstreet.

Evan's Yard, Poplar High-Street, or Road,—near i of a mile on the L. from the Commercial-road, leading to Paradise-street, Noblestreet, and the East-India-dockroad.

Eve's Place, Adam-Street, Rotherhithe,—at 95, the second on the

L. from Neptune-st.

Evelyn's Court or Place, Oxford-Street,—at 27, being that number of doors on the R. from St. Giles's, three or four doors W. from Rathbone-place.

Evening - Mail Newspaper - Office, Printing - House - Square, Blackfriars,-at the N.E. corner, facing. Printing-house-lane from Water-

Evening-Post Newspaper-Office,—at 28, Paternoster-row, and 5, Hindcourt, five doors on the L. from 147, Fleet-st.

Everards - Buildings, Church - Lane, Whitechapel, part of the W. side of it, adjoining 66, Cable-st.

Wellclose-square.

Everards-Place, Church-Lane, Whitechapel,—the first on the L. about twelve doors from 66, Cable-st. behind the aforesaid buildings.

Everett-Street, Bernard-Street, Brunswickwiek-Square,—at 48, the middle of the N. side, or the second on the R. from the square, extending to Great Coram-st.

Evesham - Buildings, Sommers -Town,—the N. continuation of Chalton-st. extending from Chapelpath to Clarendon-sq.

Evesham-Buildings (Upper). See

Union-Street.

Ewer's Buildings, White-Hart-Row, Kennington-Lane,—is part of the S. W. side, about the middle of it.

Ewer-Street, Duke-Street, Borough,the first on the R. a few doors from Queen-street, extending to Gravel-lane.

Ewing's Buildings, Mile-End-Road,is part of the S. side, about  $\frac{1}{4}$  of a mile on the R. east from Bencroft's alms-houses, near two miles from Aldgate.

Examiner Newspaper-Office, -at 15, Beaufort-buildings, Strand, three doors on the R. from 95, in the

Exchange-Alley. See Change, Exchange (for Clothes), Rosemary-See Clothes. Lane.

Exchange (Coal), Thames-Street. See Coal.

Exchange (Corn), Mark-Lane. See Corn.

Exchange (Royal). See Royal. Exchange (Stock). See Stock.

Exchequer, New Palace-Yard, Westminster, —at the S. E. corner, between Westminster-hall and the Thames.

Exchequer - Office, Lincoln's Old Buildings,—at 9, the first door on the L. from op. Chancery-lane.

Exchequer-Office, Somerset-Place,the first door on the L. in the square, from under the archway which leads from the Strand.

Exchequer - Office, King's - Bench -Walk, Temple,—at the bottom of Mitre-court, from 44, Fleet-st. on the R. by Tanfield-court.

Excise-Office, Old Broad-Street,the large stone building on the E. side, occupying the space between numbers 22 and 33, there is another entrance at 103, Bishopsgatewithin.

Execution-Dock,—at 243, Wappingstreet, about a mile and a half below London - bridge, nearly facing Princes-stairs and Elephant-stairs, Rotherhithe.

Strand,—at 355, Exeter-Change, near the middle of the N. side, about \$ of a mile on the R. from Temple-bar, extending under the

archway to Burleigh-st.

Exeter - Court, Exeter - Change, Strand,-at 355, in the Strand, adjoining the E.side of Exeter-change.

Exeter - Street, Catherine - Street, Strand,—ten doors on the L. from 343, in the Strand, extending to Burleigh-st. about nine doors N. of Exeter-change.

Exeter-Street, Hans-Town,-at 32, Sloane-st. the second on the R. and about tof a mile from Knightsbridge, it leads to New-st. and 28, Queen's buildings, Brompton High-road.

Eye and Ear Infirmary. See London

Infirmary.

Eyre-Court, Eyre-Street, Leather-Lane, Holborn, - at 22, about eighteen doors on the L. from the N. end of Leather-lane and eight or ten doors on the R. in the op. direction from Great Warner-st. Coldbath-fields.

Eyre-Place, Eyre-Street, Leather-Lane, Holborn,—at 10, and is that number of doors on the R. from the N. end of Leather-lane.

Eyre-Street, Leather - Lane, Holborn,—is the N. continuation of it, extending from Back-hill to Warner-st. leading to Great Bath st. and Coldbath-fields.

FAIR-

TAIR-STREET, Horselydown,the eastern continuation of Tooley-st. on the R. extending from Parish-st. to New-st. Dock-

Faircloth-Court, High-Street, Lambeth.—the first on the L. about six doors from Broad-st. towards Lambeth-church, and op. Stonard and Watson's Starch - manufac-

Falcon-Brewery, Portpool-Lane, -at 10, being that number of doors on the R. from 52, Gray's-inn-lane.

Falcon Coal-Wharf, Bankside,—is near I of a mile below Blackfriars-bridge, opposite Gravel-lane, Southwark.

Falcon-Court, Fleet-Street, -at 32, op. St. Dunstan's church, being that number of doors on the R.

from Temple-bar.

Falcon-Court, Shoe-Lane,—at 84, about 1/8 of a mile on the L. from 129, Fleet-street and nearthesame distance in the op. direction from 65, Holborn-hill.

Falcon-Court, High-Street, rough,-it 178, on the W. side, near St. George's church, about 3 of a mile on the R. from Lon-

don - bridge.

Falcon-Court (Little), High-Street, Borough,-the W. continuation of the last described from 178, High-st. to 45, Red-cross-st. near the Mint.

Falcon - Court, White-Street, Borough,-at 40, the third on the R. from St. George's church towards Long-lane, Bermondsey.

Falcon-Court, Fishmongers-Alley, High-Street, Borough,-the first on the R. a few yards from 234, High-street by St. Margaret's hill.

Falcon-Place, Coppice-Row, Clerkenwell,—the first on the L. from Ray-st. at the N. W. corner of the Green, leading into Ray-st. again.

Falcon-Foundry, Bankside, - on the E. side Falcon Coal-wharf, op. Gravel-lane.

Falcon - Square, Noble - Street, Foster-Lane,—the termination of Noble-st. and Foster-lane, entering by 147, Cheapside, leading to Falcon-st. and 16, Aldersgate-st.

Falcon-Street, Aldersgate-Street,at 16, about 1 of a mile on the R. from 66, Newgate-st. leading

into Falcon-square.

Falcon-Yard, Portpool Lane, ---- at 15, being that number of houses from 53, Gray's-inn-lane, and is on the S. side of Meux's

brewery.

Falconbridge-Court, Crown-Street, Soho,—three doors on the R. from the E. end of Oxford-st. or from High-st. St. Gile.'s, leading into Little Sutton-st. and Sohosquare.

Fan-Alley, Fan-Street, Goswell-Street, St. Luke's,—at the E. end from 11, Goswell-st. and N. W. corner of Bridgewater-gardens.

Fan - Alley, Webb - Square, Shoreditch,—at the N. E. corner, entering at 47, Shoreditch, it leads to Cock-hill and to 47, Wheelerstreet, Spitalfields.

Fan - Court, Goswell - Street, St. Luke's-at 12, the third on the R. north from Barbican, leading into Bridgewater-gardens.

Fan-Court, Miles's Lane, Cannon-Street,—at 17, two doors on the L. from 131, Upper Thames-st. near London-bridge.

Fan-Court, Bakers-Row, chapel-Road,—the second on the L. from 93, in the said road, towards Mile-end Old-town.

Fan - Street, Goswell - Street, St. Luke's, --- between 106, Aldersgate-st. and 1, Goswell-st. a few doors on the R. north from Barbican, leading into Bridgewatergardens and Golden-lane.

Farm-

Farm-Mews, Hill-Street, Berkeley- | Farthing-Alley, Jacob-Street, Dock-Square, - is the first on the R. a few yards from the middle of the W. side of the said square, leading into Farm-st.

Farm-Street, Berkeley-Square,—the first N parallel to part of Hill-st. extending from Farm-Mews to

Union-st.

Farmer's Alms-Houses, Little Chapel-Street, Westminster,-adjoins the W. side of St. Margaret's burying-ground, about 4 of a mile from Buckingham-gate.

Farmers Journal Newspaper-Office,at 49, Watling-st. eight doors on the R. east from 75, Queen-st.

Cheapside.

Farmer's Rents, Crown-Street, Soho, or St. Giles's,—the first on the L. a few yards from the E. end of Oxford-street nearly op. Suttonstreet.

Farmer's Row, Salmon-Lane, Limehouse,-forms a part of the E. side, about  $\frac{1}{9}$  of a mile on the R. from the Commercial-road towards

Stepney.

Farmer-Street, High-Street, Shadwell,-at 38, under the archway, about seventeen or eighteen doors W. from Shadwell-church, extending towards Shadwell-dock.

Farrer's Rents, Bishopsgate-Street-Without,—at 163, about \frac{1}{8} of a mile on the L. north from the

church, op. Widegate-st.

Farrier - Buildings, Inner - Temple -Lane, Fleet-Street,—is a few doors on the R. from 15, Fleet-st. near Temple-bar.

Farringdon Within Charity-School, Bull and Mouth-Street,—at the W. end, nearly facing Butcherhall-lane, from 82, Newgate-st.

Farthing-Alley, Upper East-Smithfield,-is op. 97, about fourteen doors on the L. east from Butcherrow and 1 of a mile from Towerhill.

Head,—about the middle of the S. side, being the third on the R. from Mill-st. leading into Water-lane.

Farthing-Fields, New Gravel-Lane, Shadwell,—at 40, about the middle of the W. side, leading to-

wards Old Gravel-lane.

Farthing-Hill, Farthing-Street, Spitalfields,—is the N. continuation of it, to Sclater-st. and is nearly

op. Club-row.

Farthing-Street, Phoenix-Street, Spitalfields.—the first on the L. about sixteen doors from 39, Wheeler-st. or the third on the R. from 163. Brick-lane.

Fashion-Street, Brick-Lane, Spitalfields,—at 194, the fourth on the L. about i of a mile from Whitechapel, it leads into White's Row, Widegate-street, and Bishopsgatewithout.

Faulkner's Court, Cow-Cross, West-Smithfield,—the third on the R. from St. John-st. and two or three doors E. from Turnmill-st. leading into Benjamin-st.

Faulkner's Place, George-Passage, St. George's Market, St. George's Fields,—about four doors on the R. from the N. E. corner of the market.

Feathers-Court, Drury-Lane,-86, on the W. side, being the on the L. and about second eighteen or twenty doors from the New-church, or from 226, in the

Strand.

Feathers-Court, High-Holbern,—at 264, nearly op. Red-lion-st. leading into Whetston's park and Lincoln's-inn-fields.

Feathers-Court, Fox-Court, Gray's-Inn-Lane,—is about four or five doors on the L. from 10, Gray'sinn-lane, near Holborn.

Feathers-Court, Castle-Street, Bethnal-Green,-the first on the R.

from

from the back of Shoreditchchurch, about three or four doors from the N. end of Cock-lane.

Feathers-Mews, Old Millman-Street, James-Street, Bedford-Row, -is the N. continuation of it, on the L. leading into Long's-yard and to 38, Lamb's-conduit-st.

Featherbed-Lane, Fetter-Lane, -at 18, and is that number of doors on the R. from 180, Fleet-st. it is continued by Pemberton - row, leading into Gough-square.

Featherstone-Buildings, High-Holborn,—at 62, on the N. side, eight or nine doors E. from Redlion-street, leading into Bedford-

Featherstone - Buildings, Salmon -Lane, Limehouse,—the first E. parallel to a part of it, the entrance is a few doors on the R. from the Barge-river or from the Commercial-road.

Featherstone-Street, City-Road,-the first on the L. about 1 of a mile N. from Finsbury - square, extending to 60, Bunhill-row, twelve or fourteen doors S. from Oldstreet.

Felix - Street, Bridge - Road, Lambeth,—at 20, the second on the R. about twenty-eight doors from Westminster-bridge, it extends to Stangate-st.

Fell-Street, Wood-Street, Cheapside, -at 71, the sixth on the L. from 122, Cheapside, and seven or eight doors on the R. from London-wall in the opposite direction.

Fen-Court, Fenchurch-Street,-125, ten doors E. from Cullumstreet and nearly opposite Mincing-

Fen-Office, Tanfield-Court, Temple,—at 3, on the S. side, two doors on the R. from Lamb's Buildings.

Fenchurch - Buildings, Fenchurch -

Street,—between 107 and 108, the second on the R. about twenty-one doors from Aldgate, it leads to Sugar-loaf-court and 50, Leadenhall-st.

Fenchurch - Chambers, Fenchurch -Street,-at 66, about six or seven doors on the R. east from London-st.

Fenchurch - Street, Gracechurch -Street,—the third on the R. about of a mile from London-bridge, extending from opposite Lombardstreet to Aldgate.

Fendal-Street, Grange-Road, Bermondsey,-the second on the L. about 5 of a mile from Star-corner, or from Bermondsey New-road, op. Alscot-place, and leads to the Grange-walk.

Fenwick-Court, High-Holborn,at 291, about seventeen or eighteen doors on the L. west from

Chancery-lane.

Ferguson's Rents, Snow's Fields, Bermondsey,—the first on the L. from 238, Bermondsey-st. towards the Borough, about three doors E. from Palmer's Rents.

Ferry-Street, Lambeth,-the first S. parallel to the church and churchyard, a few doors distance, extending from High-street to Forest. by the Thames.

Fetter-Lane, Fleet-Street,—at 180, five or six doors E. from St. Dunstan's church, where the numbers being and end, viz. 1 and 144, it extends to 34, Holborn-hill.

Field-Buildings, Battle-Bridge, St. Pancras,—the E. end of Fifteenfoot-lane, also behind the Public-house, by the Turnpike, Pentonville.

Field-Court, Gray's-Inn-Square,-at the S. W. corner, leading towards Bedford-row, also the N. end of Fullwood's rents from 34, High Holborn.

Field-Court, Field-Lane, Holborn,-

the first on the R. a few doors from 83, Holborn-Hill, or a few doors S. from Saffron-hill or from Chick-lane.

Field-Court, Ducking-Pond-Row, Whitechapel-Road,—the fourth on the R. from Court-st. 110, Whitechapel-road, or the third on the L. from North-st. in the op. direction.

Field-Lane, Holborn-Hill,—at 83, about six doors on the R. from Fleet-market, extending to Chicklane and Saffron-hill.

Field-Place, Battle-Bridge, Pentonville,—forms part of the W. side the road to Clerkenwell by Field-

street.

Field-Street, Battle-Bridge, Pentonville,—the first on the R. from the Turnpike, by the Bell Publichouse, towards Clerkenwell.

Field-Street, Poplar High-Street or Road,—is about ½ a mile on the L. from the Commercial-road, and the second below the East-India alms-houses, leading to Fowler's Rents and the East-India Dock-road.

Fieldgate-Street, Whitechapel-Road, the second on the R. about seventeen doors E. from the church, it leads to Charlotte-st, and Cannonstreet-road.

Fife's Court, Fleet-Street, Spitalfields,—near the middle of the S. side, between Black-bird-alley and Ram-alley, about ten doors on the R. from George-st.

Fife's Gardens, Granby-Place, Lambeth Lower Marsh,—extends from Granby-pl. to Vine-st, Nar-

row-wall.

Fifteen - Foot - Lane, White - Hart-Row, Gray's-Inn-Lane,—the first on the L. from the Turnpike, Battlebridge by Chad's-wells.

Fig-Tree-Court, Temple,—the third on the L. in Temple-lane from 6, Fleet-st. by Temple-bar, leading to King's-bench-walk and Templestreet.

Fig-Tree-Court, Barbican,—at 15, on the S. side, being that number of doors on the L. from 77, Aldersgate-st.

Filacer, Court of,—at 4, Elm-Court, Temple, the second door on the R. from op. Fountain - court, Middle Temple-lane, Fleet-st.

Finch-Buildings, Ewer-Street, Borough,—at the E. end of it, about three or four doors on the L. from Duke-st. or from the W. end of Queen-st.

Finch-Court, Poplar High-Street or Road,—the first on the L. east from the terrace, or below the East-India alms-houses, about ½ a mile from the Commercial-road.

Finch-Lane, Cornhill,—at 80, the N. side, about ten doors on the L. east from the Royal-Exchange, leading to Threadneedle-st.

Finch-Yard, Poplar High-Street or Road,—the second on the L. below North-st. op. the Town-hall.

Findall-Street, Grange-Road, Bermondsey. See Fendal.

Finmore-Court, Blue-Anchor-Yard, Rosemary-Lane,—the second on the R. from 48, Rosemary-lane, towards Upper East-Smithfield.

Finnemore-Court or Rents, Artillery-Street, Borough,—about & of a mile on the R. from 50, Bermondsey-st. along Crucifix-lane, and is nearly op. the S. side of St. John's church.

Finnemore-Place or Gardens, Russell-Street, Bermondsey,—near \(\frac{1}{8}\) of a mile on the L. from 90, Bermondsey-st. or the first on the R. a few doors W. from Church-st.

Finsbury-Court, Providence-Row, Finsbury-Square,—at 28, the first on the L. four doors from Wilsonst. or from Worship-st.

Finsbury-Dispensary,—at 210, St. John-st.

John-st, by New-court, near 1/2 a mile on the L. from Smithfield, and about fourteen doors on the R.

from Corporation-Row.

Finsbury-Dispensary. (New), Giltspur-Street,—at 15, a few doors on the R. from Newgate-st. or from the Old-Bailey towards Smithfield.

Finsbury-Market, --- at the W. end of Skinner-st. from 119, Bishopsgate-without, the E. side of Cliftonstreet from Worship-st. and of Christopher-st. from the N. E. corner of Finsbury-square.

Finsbury - Passage, Wilson - Street, Moorfields, -at 62, op. Princes-st. about four doors on the L. from the N. E. corner of Finsbury-sq.

Finsbury-Place, Moorfields,—at the N. W. corner, extending from Moorfields to Finsbury - square and Chiswell-st.

Finsbury-Repository,—at 45, Chiswell-st. about three doors on the R. west from Finsbury-sq.

Finsbury-Square,—on the N. side of Moorfields, about 1/4 of a mile W. from 148, Bishopsgate along Sunstreet and Crown-st. 1/2 a mile E. from 77, Aldersgate-street along Barbican, Beech st. and Chiswell. street.

Finsbury - Street, Chiswell - Street, Finsbury-Square,—at 36, the first on the L. about fourteen doors from the S. W. corner of the said square, extending to Rope-

makers-st.

Finshury-Terrace, City-Road, -- part of the E. side of it, commencing about 1 of a mile on the R. from the N. W. corner of Finsbury-sq. it extends from Tabernacle-row to Old-st.

Fire-Ball-Court, Houndsditch,-131, about the middle of the N. side, extending to Gravel-lane and leading to Harrow-alley and Petti-

coat-lane.

First-Fruits-Office, Inner Temple-Lane,—at 10, on the W. side, eight doors on the R. from 15. Fleet-st.

Fish-Street (Old), Upper Thames-Street,—is the first N. parallel to part of it, say from numbers 201 to 212, extending from Breadstreet-hill to Lambeth-hill, or is at the S. end of the Old-change from 10, Cheapside.

Fish - Street - Hill (Old), Thames-Street, late Labour-invain-Hill, -at 204, about 3 of a mile on the L. from Blackfriars. bridge, it extends to 6, Old Fish-st.

by the church.

Fish - Street - Hill, Gracechurch -Street,—the S. continuation of it on the W. side the Monument, it extends from Eastcheap to London-bridge.

Fisher's Alms-Houses, Dog-Row. Mile-End,-two or three doors on the L. from the Turnpike towards

Bethnal-green.

Fisher's Alley, Dorset-Street, Salisbury-Square, Fleet-Street,—at 62, the second on the R. from 82. Fleet-st. passing Salisbury-square on the R. it extends to Whitefriarsdock and Water-lane.

Fisher's Alley, Petricoat-Lane, Spitalfields,—the third on the R. a few doors N. from Wentworth. street, leading into Cox's square.

Fisher's Court, Eagle-Street, Red-Lion-Square,—is nearly op. 27, about seven doors on the L. from 65, Red-lion-st. Holborn.

Fisher-Street, Red-Lion-Square,—at the S. W. corner, extending to Kingsgate-st. and is about ten doors on the R. in the said street from 116, High Holborn.

Fishmongers-Alley, High-Street, Borough,—is about nine doors on the R. south from St. Margaret's hill, and tof a mile from London-bridge, extending to 76, Red-cross-st.

Fishmongers

Fishmongers Alms-Houses, Newington,—on the W. side the Highroad, about a mile on the R. from London-bridge, opposite the Elephant and Castle.

Fishmongers-Hall, Upper Thames-Street,—at 112, about ten doors on the L. west from London-bridge.

Fishmongers - Passage, Fenchurch-Street,—at 118, about \( \frac{1}{3} \) of a mile on the l. from Gracechurchstreet, nearly op. Mark-lane, it leads to Billiter-square.

Fitzroy-Market, Hertford-Street, Fitzroy-Square,—occupies part of the E. side of it, between Grafton-Street and Warren-st. it communicates with Tottenhamcourt-road at 126, by Holebrookbuildings near the New-road.

Fitzroy - Mews, Hertford - Street, Fitzroy-Square,—on the W. side, three doors on the L. from London-st. towards Grafton-st.

Fitzroy-Place, New-Road, Fitzroy-Square,—on the N. side, about  $\frac{1}{8}$  of a mile on the R. from Hampstead-road, and op. Fitzroy-st. from the square.

Fitzroy-Place (Upper), the N. continuation of the last from Henry-

street.

Fitzroy-Row, Fitzroy-Place, New-Road,—the first on the L. a few yards from the New-road.

Fitzroy-Square,-is about ½ a mile N. from 24, E. end of Oxford-street along Rathbone-place, Charlottest. &c. or about seventeen doors from 119, Tottenham-court-road along Grafton-st.

Fitzroy-Street, Fitzroy-Square,—the second on the R. about seventeen doors in London-st. from 108, Tottenham-court-road, leading to the S. E. corner of the square.

Fitzroy-Street (Upper), Fitzroy-Square,—is op. the last, extending from the N. E. corner of the square to the New-road.

Fives-Court, St. Martin's Street Leicester-Square,—behind 26, four doors on the R. from Whitcomb-st, the wall of the Upper King's Mews, is the eastern boundary of it.

Fives-Court, Mansel-Street, Goodman's Fields,—at 13, about the middle of the W, side, two or three doors N, from Swan-st.

Five-Bell - Court, Wheeler-Street, Spitalfields,—at 43, nearly facing Webb-square from Shoreditch, about five doors N. from Phænixstreet, it extends to Farthing-st.

Five-Bell-Place, 3, Colt-Street, Limehouse,—is op. the E. side, of the church by the Five-Bells Public-

house.

Five-Constable-Row, Mile-End,—is part of the N. side, commencing by Dog-row, a few yards on the L. east from the Turnpike, about a mile from Aldgate-pump.

Five-Fields, Chelsea,—situate between Grosvenor-place at the back of the Queen's Gardens, and Sloane-st. through which passes the King's Road.

Five - Field - Row, Pimlico. See

Ebury-street.

Five-Foot-Lane, Upper Thames-Street,—at 203, about  $\frac{3}{8}$  of a mile on the L. from Blackfriarsbridge, nearly op. Broken-wharf, leading to 7, Old Fish-st.

Five-Foot-Lane, Bermondsey. See

Russell-st.

Five-Garden-Row, Artillery-Street, St. John's, Borough. See Finnemore-Court.

Five-Hou es-Corner, Tyson-Street, Bethnal-Green,—at 10, the first on the L. ten doors from 52, Church-st. op. Brick-lane.

Five-Inkhorn-Court, Whitechapel, at 91, about ¼ of a mile on the L. below Aldgate - church, or eighteen doors on the R. from Osborn-st.

Flask-

Flask-Row or Lane, Five-Field-Row, Chelsea, -extends from the Old Red-lion, or N. end of Ebury-

st. to Avery-row.

Fleet - Gardens, Marsham - Street, Westminster,—at the back of 37, on the W. side, near the Horseferry-road.

Fleet-Lane, Fleet-Market,-at 16, the first on the R. from Ludgatehill, on the N. side the Fleetprison, extending to 46, Old-

bailey, op. Newgate.

Fleet-Market,-situate between Ludgate-hill and Fleet-st. where the numbers begin and end, viz. 1 and 98, it extends to Holborn-

bridge, Snow-hill.

Fleet-Prison, Fleet-Market,-about four doors on the R. from Ludgate-hill, occupying the space between numbers 3 and 16, it extends back to the Bell Savageyard.

Fleet-Row, Eyre-Street, Leatherlane, Holborn,-is op. 21, two or three doors N. from Summerstreet and about ten doors on the L. from Warner street, Clerken-

well.

Fleet-Street, Temple-Bar, ---- commences on the E. side, where the numbers begin and end, viz. 1 and 206, it extends to Bridge-street, Blackfriars, and Fleet-market.

Fleet-Street, Spitalfields or Bethnal-Green,—the first S. parallel to part of St. John-st. Brick-lane, extending from George-st. to Fleet-

street-hill.

Fleet-Street-Hill, St. John-Street, Spitalfields or Bethnal-Green,the fourth on the R. about \( \frac{1}{6} \) of a mile from 105, Brick-lane, it leads to Fleet-st. and extends to Weavers-st.

Flemings or Flemish-Church-Yard, Tower-Hill. See the following. Flemish-Street, Tower-Hill,-on the E. side, and the second on the R. about ten doors from Iron's gate, it extends to St. Catherine's lane.

Fletcher - Row, Vineyard - Gardens, Clerkenwell, -the second on the R. from Bowling - green - lane,

towards Spa-fields.

Fletcher's Ways, Shadwell, about 13/4 of a mile below London-bridge, by the line of the river, the first E. of Shadwell-dock, and nearly opposite the Surrey-canal, Rotherhithe.

Flint - Street, Higlers - Street, George's Fields,—the fourth on the R. from Blackfriars.road, extending to King-street, Belvedereplace, by the King's Bench.

Flint - Street, London - Road, George's Fields,—the first on the L. in Gaywood-street, from the middle of the W. side the Londonroad, or the first on the R. from

Prospect-place.

Flint-Street, East-Lane, Walworth,the fourth on the R. about 1 of a mile from the Kent-road, and near 1 a mile on the L. from Walworth High-st. it extends to Parkplace, Locks-fields.

Floating-Dock, Rotherhithe, --- is about 12 of a mile below Londonbridge, by the line of the river, and I of a mile E. of Rotherhithechurch, op. King Edward-stairs, Wapping.

Flower and Dean-Street, fields,-at 200, Brick-Lane. the third on the L. from 74, Whitechapel High-st. it extends to Rose-

lane.

Flower-de-Luce-Court, Gray's-Inn-Lane,—at 85, about 1 of a mile on the R. from Middle-row, Holborn, it leads to Mount-pleasant and Coldbath-fields.

Flower-de-Luce-Court, Fleet-Street,at 179, behind the houses on the E. side Fetter-lane, from numbers

1 to 16.

Flower-

Flower - de-Lis - Court, Shoemakers-Row, Blackfriars,—is two doors on the R. from Broadway or from Water-lane, and the third on the L. from Creed-lane, Ludgate-st.

Flower - de-Lis - Court, Turnmil!-Street, Clerkenwell, -the second on the L. a few doors from Cowcross, West Smithfield, towards Clerkenwell-green.

Flower-de-Lis-Court, Shoreditch,at 10, about eighteen doors on the R. north from White-lion-st. & of a mile from Cornhill, it leads to Blossom-st, and Flower-de-Lis-st.

Flower-de-Lis-Street, Spitalfields, the E. continuation of the last, from 10, Shoreditch, extending to 72, Wheeler-st. op. Great Pearl-st. Flower-Pot, Coach-Office, -at 115,

Bishopsgate-within, the corner of Threadneedle-st.

Fludver-Street, Westminster, --- the third on the R. about \frac{1}{2} of a mile from Charing-cross towards the Abbey, or the third on the L. from Great George-st. it leads to St. James's Park.

Flushing - Court, St. Catherine's Street,—about 1/3 of a mile on the L. below Tower-hill, a few doors W. from Hermitage-bridge and nearly op. Hawley's wharf.

Flying-Horse-Court, Maiden-Lane, four doors on the R. from 110, Wood-st. and the same distance E. of Haberdashers-hall.

Flying-Horse-Court, Grub-Street, Cripplegate,—the third on the R. about thirteen doors from 97, Fore-street, three doors N. from Honey-uckle-court.

Flying-Hor-e-Yard, Rose & Crown-Court, Moorfields,-the second on the R. from the N. E. corner of Moorfields, it is also called

Half-moon-st.

Flying-Horse-Yard, Crown-Street, Finsbury,—the first on the L. a few doors from Wilson-st. the S. E. corner of Finsbury-square.

Flying - Horse - Yard, Half-Moon-Street, Bishopsgate-Without,-the first on the L. a few doors from

170, Bishopsgate-st.

Flying-Horse-Yard, Camomile-St. Bishopsgate,-at 25, the first on the L. five doors from 1, Bishopsgate-st. without, nearly opposite the church.

Flying - Horse - Yard, Brick - Lane, Spitalfields—at 31, about ; of a mile on the R. from 74, Whitechapel and 10 or 12 doors on the L. from Church-st. Spitalfields.

Foley-House, Chandos-Street, Cavendish-Square, -about the middle of the E. side, a few yards on the R. from the N.E. corner of the square.

Foley-Place, Queen-Ann-Street East. Marybone,—a part of the W. end of it by Portland-chapel, or the sixth on the L. about \(\frac{1}{4}\) of a mile from 102, Oxford-street, along John-st. and Great-Portland-st.

Fore-Street, Cripplegate,-the last on both the R. and the L. from 122, Cheapside, along Wood-st. it extends from the S. W. corner of Moorfields to Red-cross-street, where the numbers begin and end, viz. 1 and 123.

Wood-Street, Cheapside, -about Fore-Street, Limehouse, -the E. continuation of Narrow-st. and first parallel to the Thames, extending from the second Draw-

bridge to Three-colt-st.

Fore Street, Lambeth, -commences by the S. side of the church, and extends along the side of the Thames to New-st. near Vauxhall, about 孝 of a mile in length.

Fore and Aft-Dock, Rotherhithe or Bermondsey-Wall,—is about mile below London-bridge, by the line of the river, on the E. side of East-lane-stairs and nearly opposite Union-stairs, Wapping.

Fort-

Fort - Place, South - Street, West- 1 Square, St. George's Fields,—the corner formed by Bird-st. South-st. facing the square.

Fort - Place, Grange - Road, Bermondsey,—a part of the S. side, about 3 of a mile on the R. from Bermondsey New-road, near the Turnpike and Blue-anchor-road.

Fort-Street, Spitalfields or Old Artillery-ground, —the N. end of Duke-st. from 38, Union-street,

leading to Spital-square.

Foster's Buildings, White - cross-Street, St. Luke's—at 123, about six doors on the L. south from Banner-st. and near ½ of a mile on the R. north from Chiswell-st.

Foster's Buildings, Shoreditch, - at 183, by the Turnpike, about \frac{1}{2} a mile on the left. N. from Bishopsgate-church, it leads into King

John's court.

Foster-Lane, Cheapside,—at 148, the first on the L. about eight doors from Newgate-st. it extends to St. Ann's lane.

Foster-Street, Peter-Street, Sun-Street, Bishopsgate,—the first W. parallel to a part of Peter-st. extending from Merrits - buildings to Half-moon-st.

Foulk's Buildings, Bethnal-Green-Road,—behind the George on the N. side of Wilmot-sq. near \(\frac{2}{4}\) of a mile on the L. from 65, Shore-

Founders-Court, Lothbury,-is about 10 doors on the L. east from Coleman-st. facing the N. front of the Bank of England.

Founders-Hall-Chapel, Lothbury, at the N. end of Founders-court, the building which was formerly

Founders-hall.

Foundry-Row, Bowling-Green-Row, Hoxton,—the second on the L. from opposite Haberdashers-almshouses, extending to Royal-oakwalk.

Foundling-Hospital, Guilford-Street. Gray's-Inn-Lane, --- on the R. from the said lane, and on the L. from Russell-sq. facing Lamb'sconduit-st.

Fountain-Court, Strand, -- at 101, about 3 of a mile on the R. from Charing-cross, four doors W. from the Savoy, the entrance is

by a flight of steps.

Fountain - Court, Middle Temple-Lane,—the second on the R, from 4. Fleet-st. by Temple-bar, leading into Garden-court on the L. and to New-court and Essex-st. on the R.

Fountain-Court, Cheapside, -- at 30, the third on the R. being that number of houses from St. Paul'schurch-yard, nearly op. Gutter-

Fountain-Court, Aldermanbury, ---two doors on the R. from Cateaton-st. or from Milk-st. Cheapside, it leads to the Baptist-Head Coffee-house.

Fountain-Court, Old Bethlem,-at 36, the first on the L. about fifteen doors from 199, Bishopsgate-without, or six doors on the R. from New Broad-st.

Fountain - Court, Virginia - Street, Bethnal-Green,—about the middle of the N. side, at the back of the Fountain Public-house, leading to Crabtree-row, Hackney-road.

Fountain-Court, Minories,-at 20, the third on the L. being that number of houses from Aldgate.

Fountain-Court, New-Street, Dock-Head,-near the middle of the N. side, about fourteen doors on the L. from the bottom of Fair-st. and Tooley-st.

Fountain-Place, City-Road, - part of the S. W. side, about 3 of a mile on the L. from Finsbury-sq. extending from Peerless-row to Upper Fountain-place.

Fountain-Place (Upper), City-Road,-

the

the continuation of the last, extending to New-st. and Union-row.

Fountain-Stairs, Rotherhithe or Bermondsey-Wall,—at the N. end of Salisbury-st. from Jamaica-row, and the first W. from Cherry-gardens, is near 1½ of a mile below London-bridge, facing Bell-dock, Wapping.

Four Swans-Inn, Bishopsgate-Within,—at 83, near <sup>1</sup>/<sub>3</sub> of a mile on

the L. from Cornhill.

Fowk's Buildings, Great Tower-Street,—at 25, nearly op. Marklane, two doors W. from Waterlane.

Fowlers-Rents, Poplar,—is about ½ a mile on the L. from the Commercial - road, the second row below the East-India alms-houses, it extends from Field-st. to the East-India-dock-road.

Fox - Alley, Princes - Street, Lambeth,—about the middle of the W. side nearly op. Messrs. Randall and Suter's manufactory, it leads to the Fox public-house, Fore-st.

by the Thames.

Fox - Buildings, Kent - Street, Borough,—at 37, the second on the L. about \( \frac{1}{8} \) of a mile from St. George's church, and is thirty-seven doors from White-st.

Fox-Court, St. James's Street,—at 30, the fourth on the L. being that number of houses from 164, Pic-

cadilly.

Fox-Court, Gray's-Inn-Lane,—the first on the R. ten doors from Middle-row, Holborn, leading to

28, Brook-st.

Fox-Court, Ray-Street, Clerkenwell,—about ten doors on the L. from the N. W. corner of Clerkenwell - green towards Coldbathfields.

Fox-Court, Long-Lane, West Smithfield,—the first on the L. about eleven doors from 60, E. side of Smithfield-market, towards Alders.

gate-st.

Fox-Court, Petticoat-Lane,—on the E. side, about nine doors S. from Wentworth-st. nearly op. Stoneylane, <sup>1</sup>/<sub>B</sub> of a mile on the R. from 41, Aldgate High-st.

Fox-Court, Gun-Alley, Wapping, the first on the R. a few doors from Green-bank, at the back of

Wapping-church.

Fox's Lane, Shadwell High-Street, at 55, on the E. side Shadwellchurch, extending to the Newroad, to Shadwell-dock, and to

Wapping-wall.

Fox and Goose - Yard, Coleman-Street, Shadwell,—is about three doors on the R. from behind 23, Wapping - wall, the corner of Star-st.

Fox and Hounds-Yard, Bishopsgate-Street-Without,—three doors S. from Union-st. near of a mile on the R. north from Bishopsgate-

church.

Fox and Knot-Court, Cow-Lane, West-Smithfield,—at 42, opposite the end of Hosier-lane, about ten doors on the L. from Snow-hill.

Fox and Knot-Yard, Cow-Lane, West Smithfield,—at the bottom of the last described, towards

Chick-lane or West-st.

Fox - Ordinary - Court, Nicholas-Lane,—at 12, that number of houses on the R. from 24, Lombard-st. or six doors on the L. from 60, Cannon-st.

Frame-Work-Knitters Alms-Houses, Kingsland-Road.—on the E. side, about  $\frac{3}{2}$  of a mile on the R. from

Shoreditch-church.

Frances or Francis-Court, Maiden-Lane, Covent-Garden,—at 33, about the middle of the N. side, and op. Bullen-court from 407 in the Strand.

Frances - Court, Lambeth - Walk, Lambeth, -- is about the middle

of

of the E. side, viz. between King- ! street and Union-street, Walcot-

place.

Francis-Place, Francis-Street, Tottenham - Court - Road,-at 11, about nine doors on the R. from Tottenham-court-road.

Francis-Place, Princes-Row, Mile-End New-Town,—the second on the L. a few doors W. from Baker's row, entering at 94,

Whitechapel-road.

Tottenham-Court-Francis-Street, Road,—the sixth on the R. about of a mile from Oxford-st. or St. Giles's, is nearly op. Whitfield's Chapel and leads to Upper Gowerstreet.

Francis-Street, Golden-Square,—the - N. continuation of Air-st. entering by 27, Piccadilly, it extends from Marybone-st. to 28, Brewerstreet.

Francis - Street, Berkeley - Street, Clerkenwell,-four doors on the L. from St. John's lane, or the second on the R. from 19, Red-lion-st.

Francis-Street, High-Street, Newington,—about 1 of a mile on the L. from the Elephant and Castle, and a few doors S. from the church. it leads to Church-st. and Manorplace, Walworth.

Francis-Stone-Yard, Princes-Street, Lambeth,—the third on the R. from Broad-st. leading to Fore-

street and the Thames.

Franklin's-Row, Chelsea,-on the E. side the Hospital, extending from Royal Hospital-row Turks-row by the Hospital-wall.

Frazer's Court, Green-Walk, Blackfriars-Road,—the first on the R. a few yards from the said road, on the S. side of Christ-church.

Frederick Place, Hampstead-Road,is part of the W. side, about \frac{1}{5} of a mile on the L. from Tottenham-court-road, extending from Frederick-st. towards the chapel.

Frederick - Place, Goswell - Street-Road, -a part of the E. side, op. Owens-place, near the City-road, extending from the New-road towards Sidney-st.

Frederick-Place, Old-Jewry,---the first on the L. about, four doors from 81, Cheapside or from the commencement of the Poultry.

Frederick-Place, Newington High-Street or Road,—about & of a mile on the L. from the Elephant and Castle, and the second S. from the church, it leads to Hodgson's Buildings and Francis-st.

Frederick - Place, Walworth - Common, -a few houses between the Paul's head and the Hour-glass, op. the chapel, and about 1 of a mile on the R. from Surrey-sq.

Frederick-Street, Hampstead-Road,the fifth on the L. about 1 of a mile from Tottenham-court-road, at the N. end of Solls-row.

Free-Court, Princes-Street, Lambeth, - the fifth on the R. a few doors from Broad-street towards Vauxhall, it extends to Fore-st. by the Thames.

Free-Passage-Alley, Cock-Hill, Ratcliffe,—the first on the R. from High-street, Shadwell, nearly op.

School-house-lane.

Freeman's Court, Cheapside, -at 102, N. side, nearly op. Bow-church, leading into Honey-lane-market.

Freeman's Court, Cornhill, -at 83, N. side, about fix doors on the L. from the Royal-Exchange towards Leadenhall-st.

Freeman's Lane, Back-Street, Horselydown,—the second on the L. from the E. end of Tooley-st. about 4 a mile from Londonbridge, leading to Webster's and Hartley's wharfs.

Walworth-Com-Freeman's Row, mon,-nearly op. Villa-place and the Paul's head, about  $\frac{1}{R}$  of a mile on the R. from Westmoreland-

academy

academy towards the Camberwell-

Freeman's Wharf, Horselydown,—is about  $\frac{2}{8}$  of a mile below London-bridge, on the W. side of Stillstairs, entrance by Potter's fields,

E. end of Tooley-st.

Freeman's Wharf, Millbank-Street, Westminster,—between Fairbrother's and Hadley's whatfs, about \(\frac{3}{8}\) of a mile above Westminsterbridge, entrance op. Vine-st.

Freemasons Charity-School, Westminster-Bridge-Road, St. George's Fields,—between Duke-st. and Charles-st. a few doors on the R. from the Obelisk towards West-

minster-bridge.

Freemasons Tavern and Hall,—at 62, Great Queen-st, Lincoln's-inn-fields, about sixteen doors on the L. from the N. W. corner of Lincoln's-inn-fields.

Free-School-Street, Horselydown, the E. continuation of Tooley-st. keeping the centre, viz. between Back-st. and Fair-st. and extends to New-st. Dock-head.

French-Alley, Goswell - Street,—at 21, about fifteen doors S. from Old-st. leading into Bember's

Rents and Golden-lane.

French-Alley, Pesthouse-Row, St. Luke's,-the third on the L. a few doors from the W. side St. Luke's hospital, extending from op. Peerle-s-pool to Ironmenger-row.

French-Alley, Shoreditch,—at 150, nearly op. the Jane Shore, it leads to Norfolk-Place and the Curtain-

road.

French-Chapel, Threadneedle-St. between numbers 51 and 53, near Broad-st. and facing Finch-lane.

French-Chapel, St. John-Street, Spitalfields,—at 14, on the N. side, that number of houses on the L. from 105, Brick-lane.

French-Chapel, Brick-Lane, Spitalfields,—on the W. side, the corner of Church-st. about \( \frac{1}{4} \) of a mile on the L. from Whitechapel.

French-Court, Threadneedle-Street,is between 51, Threadneedle-st. and 84, Old Broad-st. about seven or eight doors on the L. from the Royal-Exchange.

French - Court, Great Hermitage-Street, Wapping,—at 47, about

the middle of the N. side.

French - Hospital, Pesthouse - Row, Old-Street, St. Luke's,—a few doors on the L. from the W. end of St. Luke's hospital, and op. Peerless-pool.

French-Row, Bethnal-Green,—the second N. parallel to part of Green-st. about  $\frac{\tau}{3}$  of a mile E. from the Green, it extends from Bonner-st. to Cross-st..

French-Row, City-Road. See Bath-

Street and Ratcliffe-Row.

French-Yard, Bowling-Green-Lane, Clerkenwell,—the second on the R. from op. the workhouse, Coppice-row, towards Corporationrow, St. John-st.

French – Horn – Yard, Crutched-Friars,—at 26, a few doors on the R. from 64, Mark-lane, or about sixdoors W. from Savage-gardens.

Fresh-Wharf, Lower Thames-St. two doors on the R. from the church, at the end of London-bridge.

Friar's Alley, Upper Thames-Street, at 82, nearly op. Dowgate-hill, about \( \frac{1}{4} \) of a mile on the L. from London-bridge, leading to Dowgate-wharf and the Thames.

Friars-Street and Courts. See Fryer. Friars-Street, Blackfriars-Road. See

Higglers-Lane.

Friary, St. James's Palace,—the E. end, being a few yards on the R. from Pall-mall towards St. James's Park.

Friday-Street, Cheapside, at 37, the second on the R. from St. Paul's church-yard, it extends to Old Fishst. two doors from Bread-st. hill.

Friday-

Friday-Street (Little),—at 42 in the last, the second on the L. from Cheapside, it extends to 22, Bread-st.

Friend's Place, King's Bench-Walk, Bennett's Row, Blackfriars-Road, a few houses on the W. side ad-

joining Bennett's Row.

Friendly-Institution for the cure of Cancers, &c. Kent-Road,—about 1 of a mile on the L. from the Elephant and Castle, nearly op. Rodney's Buildings.

Friendly-Place, Castle-Street, Finsbury-Square,—is two doors on the R. from Paul-st. towards the City-road, extending to Paradise-

street.

Friendly-Place, Vine-Street, Narrow-Wall, Lambeth,—about 10 of a mile on the R. from Belvedere-brewery, towards Neptune-place, Curtis's halfpenny-hatch, and the New-cut, Lambeth-marsh.

Friendly-Place, Kent-Road,—forms a part of the S. side, about  $\frac{1}{3}$  of a mile on the R. below the Brick-

layers-arms.

Friendly-Place, Chapel-Street, St. George's in the East,—is near the E. end of it, between Mary-st. and Duke-ct.

Friendly-Row, 'Old Gravel-Lane, St. George's in the East,—at 104, the second on the R. a few doors from 66, Ratcliffe-highway.

Frith-Street, Soho,—at the S. W. corner of Soho-square, it intersects Old Compton-st., at 48, and extends to 52, King-st.

Frog Island, Nightingale-lane, Limehouse,—is at the N. end, near the New-cut on the N. side Pool's

rope walk.

Frogwell - Court, Charterhouse-Lane,—the first on the R. a few doors from 100, St. John-street, West Smithfield, it leads to 3, Fox-court, and Long-Lane.

Frost's Alley, Old Montague-Street,

Whitechapel,—is a few doors on the L. east from Osborn-st. late Pipemakers-alley.

Fryer's Alley, Upper Thames-

Street. See Friar.

Fry's Alley, Middle Turning, Shadwell,—the first on the R. about seven doors from 67, Shakespear's walk, or a few yards on the L. from 10, Spring-st.

Fryers-Court, Fryers-Hill, Great Hermitage-Street, Wapping,—is a few doors on the R. from 41, Great Hermitage-st. or two doors

from Redmaid-lane.

Fryers-Court, Great Tower-Hill, or Trinity-Square,—at 48, the E. side, two or three doors S. from Coopers-row.

Fryers Hill, Great Hermitage-Street, Wapping,—at 41, about the middle of the N. side, it leads to Redmaid-lane, by the London-dock.

Fryer's Street, Shoemakers - Row, Blackfriars,—the first on the L. about seven doors from Creedlane, Ludgate-st. extending to Ireland-yard.

Frying-Pan-Alley, Turnmill-Street, Clerkenwell,—the second on the L, a few doors from Clerkenwell-

green towards Cow-cross.

Frying-Pan-Alley, Petticoat-Lane, the first on the L. from Widegatest. Bishop-gate, or about six doors S. from Artillery-place, (Smockalley) extending to Bell-lane.

Frying - Pan - Alley, Princes-Street, Lambeth,—the second on the R. about twelve doors from Broadst. towards Vauxhall, it extends to Fore-street.

Frying-Pan-Alley, Maze, Borough, the third on the L. about ten doors from 195, Tooley-st. leading into King's-head-yard.

Frying-Pan-Alley, High-Street, Borough—at 287, the third on the R.a few doors from London-bridge, it leads to Green-dragon-yard.

Fullbrook's

Fullbrook's Buildings, North-Street, Pentonville, -is about ten doors on the R. from the Turnpike, at the bottom of the hill towards the fields.

Fuller's Alms-Houses. Mile-End-Road,--on the N. side, about eighteen doors below Red-cowlane, or 1 of a mile on the L. east from the Turopike, nearly op. Stepney-green.

Fuller's Alms - Houses, Hoxton-Town,—on the W. side, about I of a mile on the L. from Old-

street-road.

Fuller's Alms - Houses, Gloucester-Street, Hoxton, -about the middle of the S. side of the said street.

Fuller's-Court, Upper East Smithfield,—at 35, about twenty-one doors on the L. from the New Mint, E. side of Tower-hill.

Fuller's-Rents, Princes-Street, Westminster,—is five doors on the L. from Tothill-st. by the Abbey to-

wards St. James's Park.

Fuller's-Rents, Poplar. See Fowler. Fuller-Street, Church-Street Bethnal-Green,—at 115, about 3 of a mile on the R. from 65, Shoreditch.

Fuller-Street, Hare-Street, Bethnal-Green,-at 37, the third on the L. about \frac{1}{2} of a mile from 110,

Brick-lane.

Fullwood's Rents, High Holborn,at 33, nearly op. Chancery-lane, leading into Field-court and Gray'sinn-square.

Furnival's Inn. Holborn, -at 135, N. side, about six doors W. from Leather-lane and near 1 of a mile on the R. from Fleet-market.

Furnival's-Inn-Court, Holborn,—at 137, on the W. side Furnival's-inn, two doors from Brock-st.

Furnival's-Inn-Gardens, Holborn,on the N. side of Furnival's-Inn.

Fye - Foot - Lane, Upper Thames-Street. See Five-Foot.

AINSFORD-STREET. Horselydown,-at 34, Horselydown-lane, about ten doors on the R. from Back-st. E. end of Tooley-st. it extends to Shad-Thames, St. Saviour's dock.

Galley - Quay, Lower Thames-Street.—the first E. from the Custom-house or the third W. from Tower-hill, it is about  $\frac{3}{10}$  of a mile below London-bridge.

Gardens, Webb-Street, Maze, Borough,—the first on the R. a few doors from 249, Bermond-

sey-street.

Garden - Court, Middle Temple-Lane, Fleet-Street,-the third on the R. from 6, Fleet-st. by Temple-bar towards the Thames, being on the S. side of Fountain-court.

Garden-Court, Baldwin's Gardens, Leather-Lane, Holborn,-at 15, about the middle of the S. side, viz. between 77, Leather - lane, and 31, Gray's-inn-lane.

Garden - Court, Great Turnstile, Holborn,—at 10, on the E. side, nine doors on the L. from 283, High Holborn, by the N. E. corner of Lincoln's-inn-fields.

Garden - Court, Hull-Street, John's Row or Ratcliffe-Row, St. Luke's,—at the N. end on the R. behind Garden-terrace.

Garden-Court, Petticoat-Lane,the second on the L. about fourteen doors from 41, Aldgate Highstreet, leading to Gravel-lane and 148, Houndsditch.

Garden-Court, Risby's Rope-Walk, Limehouse,—about the middle of the N. side, entering from Narrow-st, about three doors on the L. below Mr. Turner's house.

Garden-Court, George-Yard, Whitechapel,—the first on the R. a few doors from 88, Whitechapel Highstreet, or the first on the L. from Wentworth-st. in the op. direction.

Garden-

Garden-Court, Hare-Court, Aldersgate-Street,-the first on the L. from 62, Aldersgate-st. towards Paul's alley and Red-cross-st.

Garden-Court, Lee's Court, St. Catherine's Lane, -on the N. side, leading to Garden-st. Helmetcourt, and to 30, Butcher-Row, Lower East Smithfield.

Garden-Court or Row, Mason-Street. Lambeth,—the first on the L. a few doors from 30, Bridge-road, about to of a mile on the R. from Westminster-bridge.

Garden-Court, Garden-Row, London-Road, St. George's Fields,at 10, about the middle of the E. side, leading into Union-st.

Garden - Place, Chicksand - Street, Mile-End New-Town,—the first on the L. a few yards from 16, High-st. entering by 50, White-

chapel-road.

Garden-Place, Vine-Street, Narrow-Wall, Lambeth,—is a few yards on the L. from the S. end of Vine-st. by the Belvedere-brewery, towards Curtis's halfpenny-hatch.

Garden-Place, Blackman-Street, Borough,-at 59, by the Stones-end, nearly op. the King's Bench, about # of a mile on the L. from

London-bridge.

Garden-Place, Newington or St. George's Fields,—at the back or W. side of the Fishmongers almshouses, op. the Elephant and Castle, entering by Temple-street, Prospect place.

Garden - Place, Walworth High-Street or Road,—forms part of the W. side, about i of a mile on the R. from the Elephant and Castle, and is situate between Cross-st. and Hampton-st.

Garden-Row, Chelsea,—on the E. side the Hospital-wall, being the continuation of Franklin's-row, extending from Turks-row towards the King's Road.

Garden - Row, Hoopers - Courts Brompton, --- is a few doors on , the R. from 2, Queen's buildings, near Knightsbridge.

Garden-kow, Vineyard - Gardens, Clerkenwell,—the first on the R. from Bowling-green-lane, Coppice-row, it leads to 20, Rosamond-st. through the Red-lion public-house.

Garden - Row, Brick - Lane, St. Luke's -at 43, about 1 of a mile on the R. from 113, Old-street, three or four doors S. from St.

John's road.

Garden - Row, Old-Street-Road,forms part of the S. side, between St. Agnes-le-Clair and the Curtain-road, about to of a mile on the L. from Shoreditch-church.

Garden-Row, Stangate-Street, Lambeth, -at 12, about the middle of the S. side, nearly op. Mason-st.

from 30, Bridge-road.

Garden - Row, Duke - Street, St. George's Fields,-the second on the R. a few doors from Westminster - bridge - road, near the Obelisk.

Garden-Row, London-Road, George's Fields,-the second on the R. about sixteen doors from the Obelisk towards the Elephant and Castle, it leads on the E. side the Philanthropic-reform to Prospect-place.

Garden-Row, Walworth High-Street or Road,—at the back of Gardenplace, two or three doors N. from Hampton-st. near & of a mile on the R. from the Elephant and Castle.

Garden-Row, Snow's Fields, Borough,—the third on the L. from 138, Bermondsey-st. it leads into

Palmer's Reuts.

Garden-Street (Great), St. Catherine's Lane,—is the fourth or fifth on the L. from 50, Upper East Smithfield by Tower-hill, lead-

ing

Butcher-row.

Garden-Street (Great), Whitechapel-Road,—at 50, on the N. side, being the fourth on the L. and near 1 of a mile below Whitechapel-church, it leads to Highstreet.

Garden - Terrace, Hull - Street, St. John's Row or Ratcliffe-Row, St. Luke's,—at the N. end, on the R. from St. John's Row, facing

the Market-garden.

Garden-Walk, Willow-Walk, Curtain-Road, Shoreditch,-the first on the R. a few doors from Charlotte-st. it returns to Willowwalk again, near Tabernacle-sq.

Gardner's Lane, York-Street, Westminster,—the third on the L. from Queen-square, extending to Little Chapel-st. on the W. side St. Margaret's burying-ground.

Gardner's Lane, King-Street, Westminster,—the fifth on the R. 3 of a mile from Charing-cross towards the Abbey, it extends to 3, Duke-st. and is the first S. parallel to Charles-st.

Gardner's Lane, High-Timber-Street. Upper Thames-Street,—about the middle of the S. side, entering by 42, Upper Thames-st. about 3 of a mile on the R. from Blackfriarsbridge.

Garlick-Hill, Upper Thames-Street,at 190, about the middle of the N. side, it is also the continuation of Bow-lane from 48, Cheapside.

Garmouth-Row, Rodney-Row, Kent-Road, -is the S. end of it, leading into Locks-fields, Walworth, entering by the fifth on the R. 1 of a mile from the Elephant and Ca tle.

Garter-Court, Barbican,—at 36, about four or five doors on the R. from Red-cross-st. or from Golden-lane towards Aldersgate-

street.

ing to Helmet-court and 30, Gascoigne - Place, Crabtree - Rows Bethnal-Green,—the first on the R. about fourteen doors from Hackney - road, it extends to Castle-street behind Shoreditchchurch.

> Gate-Street, Lincoln's-Inn-Fields, at the N. W. corner by Great Queen-street, it extends to Little Turnstile and to 210, High

Holborn.

Gate-Yard, America-Square, Minories,-is behind 8, the S. E. corner of America-square, facing Hanover-court from 109 on the W. side the Minories.

Gatward's Buildings, Hill-Street, Finsbury,—is on the S. side, and the first on the R. about six doors

from 9, Windmill-st.

Gaywood-Street, London-Road, St. George's Fields,—the second on the L. from the Elephant and Castle towards the Obelisk, it extends to Prospect-pl. West-sq.

Gazette-Office, Printer-Street, New-Street, Shoe-Lane,—the eleventh door on the L. from 88, Shoe-lane, along New-st. or the first house from Goldsmiths-row, in the op. direction.

Gee - Street, Goswell - Street, St. Luke's,—at 52, the first on the R. about seventeen doors N. from Old-st. it extends to Brick-lane.

General-Agency-Office,—at 34, Great George st. Westminster, the fourth door on the L. from the Park towards the Bridge.

General - Dispensary, Aldersgate-Street,-op. 150, in the said street, about eight or ten doors S. from lewin-st.

General-Evening-Post, Newspaper-Office,—at 28, Paternoster-Row. a few doors on the L. from Ave. Maria-lane towards Cheapside.

George-Alley, Field-Lane, Holborn,the first on the L. from 81, Holborn-hill, & nearly op. Chick-lane,

it leads into Union-court or yard. George-Alley, Fleet-Market,-70, about the middle of the W. side extending to 28, Shre-lane.

George-Alley, Lombard-Street,-at 52, on the N. side, about eleven doors on the R. from Gracechurchstreet.

St. George's Buildings, Hoxton-Square, at the N. W. corner. between numbers 13 and 14, in the said square.

St. George's Chapel, George-Street, Chelsea,—a few doors from the S. E. corner of Sloane-square towards Royal Hospital-row.

St. George's Church, Hanover-Square, -about twelve doors on the L. in George-st. from the S. side of the square, towards Picca-

dilly.

St. George's Church, Hart-Street, Ploomsbury,—is near  $\frac{1}{8}$  of a mile on the R. from the S. side of Bloomsbury - square towards St. Giles's.

St. George the Martyr's Church, Queen - Square, — at the S. W. corner or the N. end of Gloucester-st. from Theobalds-road.

St. George's Church, Botolph-Lane,a few doors on the R. from 16, Little Eastelleap, or twelve doors on the L. from 111, Lower Thames-st.

St. George's Church in the East,about eight doors on the R. in Cannon-st. from 143, Ratcliffe-

highway.

St. George's Church, High-Street, Borough,—is near  $\frac{1}{2}$  a mile on the L. from London-bridge, and rather more from the Elephant and Castle in the op. direction.

George - Court, Perkin's Rents. Great Peter-Street, Westminster,about the middle of the E. side, six doors on the L. from 48, Old Pye-st.

George-Court, Great St. Street or Lane. Westminster, -about the middle of the E. side, facing Old Pve-st.

Georgie-Court Strand,—at 50, about of a mile on the R. being that number of houses from Charingcross, it is about twelve doors E. from Buckingham-at, and leads into Duke-st. Adelphi.

George-Court, Piccadilly,-at 40, about 4 of a mile on the R. and that number of houses from the Haymarket, it is nearly op. St.

Jame 's church.

George-Court, South Molton-Street, Grosvenor-Square, --- at 55, the first on the L. from 204, Oxfordst. leading into Haunch of Venison - yard, Brook-st. and New Bond-st.

George-Court, Dorset-Street, Whitefriars,—at 66, the last on the R. from 82, Fleet-st. a few yards N. from the New River-office.

George-Court, Water-Lane, Fleet-Street,-the fourth on the R. from 67, Fleet-st. a few yards N. from Whitefriars-dock.

George-Court, Crown Street, Soho,the third on the R. from the E. end of Oxford-st. or from St. Giles's, it is nearly op. Denmarkcourt.

George-Court, George-Yard, Hatton-Wall,—at the N. E. corner, behind 9, Little Saffron-hill.

George-Court, Rupert-Street, Coventry-Street, Haymarket,-at 14, on the E. side, the first on the R. from 6, Coventry-st. extending to Princes-st. Soho.

George-Court, Cross-Street, Carnaby-Market,—four doors on the L. from 18, King-st. Golden-sq. the rame distance on the R. from 13, Carnaby-st.

George-Court, George-Alley, Field-Lane, Holborn-Bridge,-the middle of the S. side of it. George-Alley.

George-

George-Court, Bennett's Hill, Doctors-Commons,—at 5. about the middle of the W. side, viz. between 217, Upper Thames-st. and Godliman-st. St. Paul's-church-

yand.

George-Court, Old Fish-Street-Hill, Upper Thames-Street,—is behind 204, Upper Thames-st. about 3 of a mile on the L. from Black-

friars-bridge.

George - Court, St. John's Lane, West Smithfield,—the second on the L. ten doors from St. John's st. it leads to Red-lionist. Benjaminst. and Turnmill st. Clerkenwell.

George-Court, Stoney-Lane, Petticoar-lane, Whitechapel,-is two or three doors on the R. from nearly op. Wentworth-st. Petti-

coat-lane.

St. George's Court, John-Street, Cannon-Street-Road, St. George's in the hast,—the second the R. from op. Upper Chapman-st. it is two or three doors E. of Samuel-st. and extends to William-st.

George-Court, George-Street, Mile-End New-Town,—is two or three doors on the L. south from Chicksand-st. towards Black-lion-yard,

Whitechapel.

George-Court, White-Street, Borough,-at 35, the fourth on the R. about \( \frac{1}{2} \) of a mile from St. George's church, two or three doors from

Long-lane, Bermondsey.

George-Court, Shad-Thames, Horselydown,-is two or three doors W. from George-stairs and Thomas-st. about 4 of a mile below Londonbridge.

St. George's Fields, Southwark,—a large district in the parish of St. George, about \frac{1}{2} a mile square, of which the Obelisk, Blackfriarsroad, is nearly in the centre.

St. George's Gardens, Webber-Row, St. George's Fields, - a part of the S. side, adjoining Duke-st. say the last on the R. in Duke-street from Westminster - bridge - road, near the Obelisk.

George's Hospital, Knightsbridge,-the first house on the L. a few yards from the turnpike, Hyde-park-corner, on the Knightsbridge-road.

George-Inn, Haymarket,—at 67, about nine doors on the L. from

the Opera-house.

George & Blue-Boar-Inn, Holborn,at 270, High-Holborn, about 3 a mile on the L. from Fleet-market, nearly op. Red-lion-st.

George-Inn, West Smithfield,—behind 16, on the W. side, about eight doors N. from Hosier-lane.

George-Inn, Aldermanbury, -behind 22, about eighteen doors on the L. from London-wall, op. Addle-st.

George Inn, Borough High-Street,behind 70, that number of doors on the L. about \frac{1}{5} of a mile from London-bridge.

George-Inn, Snow-Hill, --- behind 82, about six doors from Fleetmarket towards Smithfield.

George Coach-Office, Old Bailey,on the W. side, about twelve doors on the R. from Skinner-st. or Snow-hill.

George and Gate Coach-Office,-at 15, Gracechurch-st. eight doors on the L. north from Lombard-st.

St. George's Crescent, St. George's Fields,—is six houses on the S. side the Obelisk, facing Blackfriars-road, uniting the Londonroad with the Lambeth-road.

George-Lane, Pudding-Lane, Eastcheap,-about five doors on the L. from 5, Little Eastcheap, it

leads to S, Botolph-lane.

George's Mall, Westminster-Bridge-Road, St. George's Fields,the second on the L. about 🕹 of a mile from the Obelisk towards

place.

St. George's Market, St. George's Fields,-the third on the R. in the London-road from the Elephant and Castle towards the Obelisk, or the second on the R. in Market-st. from the Boroughroad.

George's New - Town, George's Fields, -situate between the London-road, and Prospect-pl. facing the Elephant and Castle.

St. George's Parade (Old), North Audley-St. Grosvenor-Square,at 12,op. Green-st. seven doors on the L. from 263, Oxford-st.

St. George's Passage, St. George's Market, St. George's Fields,-at the N. E. corner, leading to Brick-st. and the Borough-road.

George Passage, Pelham-Street, Spitalfields,—at 30, about the middle of the N. side, or nine doors on the

L. from 62, Brick-lane.

George-Place, George-Row, Neat-Houses, Chelsea,-the first turning under the archway from the bridge at Pimlico near Ranelagh-walk.

St. George's Place, New-Road, St. George's in the East,—a part of the S. side, commencing at Cannon-st. by the turnpike, and ex-

tending to Back-lane.

George's Place, Blackfriars-Road,—forms part of the E. side, extending from Surrey-chapel to Surrey-row, near 1 of a mile on

the L. from the bridge.

St. George's Place, Duke-Street, St. George's Fields,—at the N. end of it, from Westminster-bridgeroad by the Obelisk, or the continuation of Barons-buildings to Tower-st.

George - Place, White - Street, Borough, -at 37, N. side, about } of a mile on the L. from St. George's church, by Long-lane,

Bermondsey.

the Bridge, it extends to Waller- | St. George's Place, Walworth High-Street or Road,—on the W. side, about 3 of a mile on the R. from the Elephant and Castle, by Amelia-st.

> George-Place, Paradise-Row, Chelsea,-nearly op. the Physic-gardens, or the first on the L. from Chevne-walk towards the hos-

pital.

St. George's Road, St. George's Fields, -commences at the Elephant and Castle, leads by Westsquare, to Waller-place and Lambeth-chapel, near ½ a mile in length.

St. George's Row, Neat-Houses, Chelsea,-the first row of houses over the bridge, at Pimlico, by Ranelagh-walk, leading towards

the Thames.

George-Row, City-Road,-on the S. side, about \( \frac{5}{8} \) of a mile on the L. from Finsbury-sq. entering by Nelson-st. or it is a few doors on the L. in Ratcliffe-Row from Pitman's buildings.

St. George's Row, Uxbridge-Road,forms part of the N. side, about 🕹 of a mile on the R. from Tyburn-

turnpike.

George's Row, St. Blackfriars-Road,—the fifth on the R. about of a mile from Blackfriarsbridge, it leads to the Pleasantretreat.

St. George's Row, Westminster-Bridge-Road, St. George's Fields.

See Tower-Street.

George's Row, Bermondsey,—the first on the R. below Mill-stairs, Dock head, about 7 of a mile from London-bridge, it leads to the Neckinger-turnpike, Parker's row.

George's Row, York Street, Locks-Fields, Walworth,-the first on the L. from the S. end of Pitt-street, Kent-road, towards East-lane.

George's - Row - Buildings, City-

Road.

Road,—is on the W. side of George's row, and E. side of Pitman's buildings, Ratcliffe-row.

St. George's Square, St. George's Mall, St. George's Fields,—on the E. side, between Waller's place, Lambeth-road, and Melina-place, Westminster-bridge-road.

George-Stairs, Shad-Thames, Horse-lydown,—at the N. end of Thomas-st entering by Gainsfordst. or Three-Oak lane, is near \(\frac{1}{4}\) of a mile below London-bridge, and

op. St. Catherine's.

George-Stairs, Greenland-Dock,—is about  $\frac{1}{6}$  of a mile below the said dock, adjoining the N. side of Dudman's yard, near  $3\frac{1}{2}$  miles below London-bridge by the line of the river.

George-St. (Upper), Sloane-Square, Chelsea,—at the N. E. corner, leading to Sloane-st. about  $\frac{5}{8}$  of a mile on the L. from Knightsbridge.

George - Street (Lower), Sloane-Square, Chelsea,—at the S. E. corner, facing the last described, and leading to Royal Hospitalrow.

George-Street (Little), Lower Sloane-Street, Chelsea,—the first on the L. about eighteen doors S. from Sloane-square, extending to Lower George-st.

George-Street, James-Street, Westminster,—at the E. end of it, the first S. parallel to the W. end of York-street, leading into Little

Chapel-st.

George-Street (Great), Westminster,the fifth street on the R. from Charing-cross towards the Abbey, or the continuation of Bridge-st. extending from King-st. to St. James's Park.

George-Street (Little), Westminster,at 12, Great George-st. being that number of houses on the R.

from St. James's Park.

George-Street, Adelphi, Strand,-the

continuation of George - court from 50, in the Strand, extending from Duke-st. to the Thames.

George-Street, St. James's Square, at the S. W. corner, between numbers 43 and 41, N. side Pallmall.

George - Street (Upper), Edgware-Road,—at 60, the fourth on the R. about <sup>1</sup>/<sub>4</sub> of a mile from Tyburnturnpike, being the W. continuation of George-st. Portman-sq.

George-Street, Portman-Square,—is parallel to the N. side of it, or is the W. continuation of Charlesst. Manchester-sq. leading by Upper George-st. to the Edgware-road.

George - Street (Little), Portman-Square,—at 32, in the last described, between Gloucester-street or place and Baker-st. it extends

to King-st.

George-Street, Great Portland-St. Marybone,—the first E. parallel to part of it, viz. from 34 to 53, it extends from 28, Queen Ann-st. East, to 23, Upper Marybone-st.

George - Street, Oxford - Street or Grosvenor-Square,—at 276, Oxford-st. the third on the R. ½ of a mile from Park-lane and near a mile on the L. from St. Giles's in the op. direction.

George-Street, Hanover-Square, about the middle of the S. side, extending to 25, Conduit-street, about six doors from 22, New

Bond-st.

George - Street, Tottenham - Court, Tottenham-Court-Road,—on the E. side the turnpike, being the first on the L. from Hampsteadroad towards Sommers-town.

George - Street or Queen - Street, Hart-Street, Bloomsbury,—at 43, W. end of Hart-st. extending to

Little Russel-st.

George - Street, Britannia - Street, Gray's - Inn - Lane,—about six doors on the R. from 7, Constitution-Row, near  $\frac{3}{4}$  of a mile on the R. from Holborn, leading to Pentonville.

George-Street, Foster-Lane, Cheapside,—at 28, the first on the L. about twelve doors from 148, Cheapside, it leads to Dean's court and to 50, St. Martin's-le-Grand.

George - Street, Mansion - House, on the E. side, extending from Lombard-st. to Bearbinder-lane.

George-Street, Shoreditch High-Street,—at 208, W. side, about \$\frac{3}{4}\$ of a mile on the L. north from Cornhill, and fifteen doors S. from Holywell-lane, it leads to Three-cup-alley.

George - Street (Little), Bethnal-Green,—at the N. W. corner of the Green, near Patriot-square, about 1½ of a mile from 63,

Shoreditch.

George - Street (Great), Bethnal-Green,—extends from Little George-st. towards Hackney-road.

See the last described.

George - Street, Bethnal - Green, or Spitalfields,—the first E. parallel to part 'of Brick-lane, say from 67 to 105, it extends from Carterst. op. Hanbury's brewery to St. John-st.

George-Street, Spitalfields,—the first W. parallel to part of Brick-lane, say from 200 to 213, or the first on the R. in Wentworth-st. from Osborn-st. Whitechapel, extending

to Flower and Dean-st.

George-Street, Great Tower-hill or Trinity-Square,—on the N. side, being the street behind Posternrow, leading towards the Minories.

George-Street, Minories,—at 142, W. side, the first on the R. about twenty doors from Aldgate-church, extending to 25, Jewry st.

George - Street, Mile - End New . Town, - the first W. parallel to

High-st, intersecting Chicksand-st. or it is op. Black-lion-yard from 38, Whitechapel-road.

St. George's Street, St. George's

Fields. See Tower-st.

George-Street, Blackfriars-Road, the sixth on the L. ½ of a mile from Blackfriars-bridge, or the second on the R. a few doors from Surrey-chapel.

George-Street (New), Blackfriars-R.ad,—the E. end of the last

described.

George-Street, Great Suffolk-Street, Borough,—the fourth on the R. & of a mile from 80, Blackmanst. near the King's Bench, it leads to Cannon-st. Lombard-st. and the Mint.

George-Street, Greenland-Dock,—
on the N. side Dudman's yard,
about ½ of a mile-below Greenland - dock, extending from
George-stairs to Grove-st.

St. George's Terrace, Commercial, Road,—the third on the L. a few doors from Cannon-street-road towards Whitechapel, and the first W. from Humberston-st.

St. George's (Hanover - Square).
Workhou e,—hetween 101 and
102. on the S. side of Mount-st.
Berkeley-sq. nearly op. Charles-st.
from the S. E. corner of Grosvenor-sq.

St. George's Workhouse, Princes-Street, Old Gravel - Lane, St. George's in the East,—on the E. side, at the back of the Ironfoundry, near 27, Old Gravel-lane.

George-Yard, Dake-Street, Grosvenor-Square,—at 39, the third on the R. from 276, Oxford-st. three doors from the square, it leads into George--st.

George-Yard or Court, Haymarket, at 68, W. side, about nine doors on the L. from the Opera-house.

George - Yard, Titchhorne - Street, Haymarket or Piccadilly,—is

four

four doors on the R. from Great Windmill-st. or from Coventry st.

George-Yard, Piecadilly .- at 32, two doors W. from Engine-st. about 5 of a mile on the R. from the Havmarket.

George-Yard, Princes-Street, Soho,at 14, E. side, between King-st. and Gerrard-st. leading to Mac-

clesfield-st.

George-Yard, Coal-Yard, Drury-Lane.—a few doors on the L. from 185, near Broad st. St. Giles's,

and High-Holborn.

George-Yard, Little Queen-Street, Lincoln's - Inn - Fields, -at 30, a few doors on the L. from 223,

High-Holborn.

George-Yard, Leather-Lane, Holborn, -- at 80, four doors S. from Baldwin's Gardens and about # of a mile on the L. from 129, Hol-

George-Yard, Hatton-Wall, Hatton-Garden, Holborn, -is two doors on the L. east from Hatton-garden, leading to 9, Little Saffron-hill.

George-Yard, High-Street, Islington,—the second on the R. a few doors from the City-road, nearly

op. the Angel-Inn.

George-Yard, Upper Thames-Street,at 37, about \(\frac{1}{4}\) of a mile on the R. from Blackfriars-bridge, nearly op. Lambeth-hill.

George-Yard, Seacoal-Lane, Fleet Lane,—the first on the L. about nine doors from 40, Fleet-lane,

towards Snow-hill.

George-Yard, Old-St. St. Luke's,at 108, about twelve doors W. from the church and nearly op. Golden-lane.

George-Yard, Golden-Lane, Luke's,-a few doors on the R. from Barbican, or six door. S. from Playhouse-yard and nearly op. Cupid's court.

George-Yard, Bow-Lane, Cheapside,—at 47, by the church, eight doors on the L. from 59, Cheapside, it leads to Well-court and Queen-st.

George-Yard, Lombard-Street,-at 56, N. side, about fourteen doors on the R. from 23, Gracechurchstreet, it leads to St. Michael's alley and 41, Cornhill.

George-Yard, Coleman-Street, Lothbury,-at 56, E. side, adjoining Great Bell-alley, twelve doors on the R. from the N. end of the Old Jewry.

Whitechapel High-George-Yard, Street,—at 88, nearly op. the church, or the second W. from Osborn-st., it extends to Went-

worth-st. Spitalfields.

George-Yard, Fore-Street, Lambeth,-about twelve doors on the L. south from the church and three or four doors N. from Harpur's walk.

George-Yard (Little), Red-cross-Street, Borough,-at 47, on the E. side, about six doors S. from Adam's place and about the same distance N. from Peter-st. Mint.

George-Yard (Old), Kent-Street, Borough,-at the back of 241. about  $\frac{1}{4}$  of a mile on the R. from St. George's church, nearly op. Woolpack-yard.

George-Yard (New), Kent-Street, Borough, -at the back of the last described from 211, Kent-st.

George and Catherine-Wheel-Yard, Bishopsgate-Without, — at 80, ten doors on the R. north from Union-st. leading into Mason's court, Montague-court, and Spi-

tal-square. George and Catherine-Wheel-Inn, Bishopsgate. See the last article.

German-Chapel, Savoy, Strand, on the S. side, by the Thames, entrance by 125, in the Strand. op. Exeter-change.

German-Chapel, Trinity-Lane,about six doors on the L. west

from Bow-lane, Cheapside, being the corner of Little Trinity-Jane.

German - Chapel, Little Ayliffe-Street, Goodman's Fields,—the second door on the L. from Red-

lion-st. Whitechapel.

German - Chapel, Brown's Lane, Spitalfields,—between numbers 8 and 9, three doors E. from Woodst. and about eight ditto on the L. from op.55, Brick-lane.

German - School, Savoy,—a few yards S. from behind 124, in the Strand, nearly op. Exeter-change,

towards the Thames.

German and English-School, Little Ayliffe-Street, Goodman's Fields, at 26, a few doors on the L. east from Red-lion-st. or from Lemanstreet.

Gerrard's-Hall-Inn, Basing-Lane, on the S. side, the third door on the R. from 40, Bread-st. Cheap-

side.

Gerrard-Street, Princes-Street, Soho, at 13, the second on the R. about thirteen doors N. from Coventryst. it extends to Little Newportst. and Grafton-st. Seven-dials.

Gibh's Yard, Mount-Street, Berkeley-Square,—at 111, about eighteen doors on the L. from the N. W. corner of the square, it

leads into Farm-st.

Gibbon's Court, New-Lane, Horselydown,—aboutseven doors on the L. from 32, E. end of Gainsfordst. towards Horselydown-stairs.

Gibbon's Rents, Bermondsey-St. at 26, being that number of houses on the L. from Tooleyst. it leads to Magdalen-st. and 149, Tooley-st.

Gibraltar-Fields, Bethnal-Green,—a district now chiefly built upon, situate between the middle of Church-st. and Birdcage-walk.

Gibraltar-Place, Gibraltar-Row, St. George's Fields,—at 20, the second on the L. a few doors from Prospect-place towards Pleasant-row.

Gibraltar-Row, Prospect-place, St. George's Fields,—the fourth on the L. <sup>1</sup>/<sub>7</sub> of a mile from the Elephant and Castle, towards Lambeth, or the first E. from West-sq. it leads to Pleasant-row.

Gibraltar - Walk, Church - Street, Bethnal-Green,—entrance at 73, the fifth on the L. near \(\frac{1}{3}\) of a mile from 65, Shoreditch, it extends to Birdcage-walk.

Gibson's Court, Marybone-Street, Piccadilly,—at 39, the second on the L. from the Haymarket, it leads to Castle-st. and Air-st.

Gibson's Court, Horselydown. See

Gibbon's.

Gilbert's Buildings, Vauxhall, nearly op, Messrs. Fasset and Burnett's, Vinegar-manufactory, extending to the W. side of the

gardens.

Gilbert's Buildings, Westminster-Eridge-Road, Lambeth,—on the N. side, about \( \frac{1}{4} \) of a mile on the R. from the Obelisk, extending from Tower-st, to nearly op. the Asylum.

Gilbert's Buildings, Baron's Buildings, St. George's Fields,—the continuation of the said buildings

on the R. to Tower-st.

Gilbert's Court, 'Tower-Street, St. George's Fields,—at 29, N. side, nearly op. Duke-st. it leads to Apollo-buildings and Gloucester-st.

Gilbert's Passage, Clare-Market, about the middle of the N.E. side, leading to Portugal-st. Lincoln's-

inn-fields.

Gilbert-Street, Clare-Market,—is the row of houses which forms the N. E. side of the said market.

Gilbert-Street, Bloomsbury,—the first S. parallel to part of Great Russellst. say from 49 to 65, extending from Queen-st. to Bury-st.

St. Giles's

St. Giles's Alms-Houses, Smart's Buildings, Drury-Lane, -the continuation of the said buildings from 183, High Holborn.

St. Giles's Church, High-Street, St.

Giles's,—on the S. side, about of a mile on the L. from High Holborn towards Oxford-st.

St. Giles's Church, Cripplegate,near the N. end of Wood-st. from 122. Cheapside or the W. end of Fore-st. from Moorfields.

St. Giles's Workhouse,—at 55, Broad-st. St. Giles's, about ten doors on the L. from Drury-lane or from the W. end of Holborn.

Gilham's Court, Hickman's Folly, Dock-Head,—the second on the L. from Mill-st. or from Dockhead towards Rotherhithe, it leads into London-st.

Gilham's Court, Rotherhithe,-the second on the R. a few doors below Cherry-garden-stairs, it leads to Mill-pond-bridge, about six doors from West-lane.

Gilham's Fields, Worship - Street, Finsbury,—on the N. side, the first on the R. about six doors from the Curtain-road towards Paul-st.

Gill - Street, Commercial - Road, Limehouse,—the second on the R. a few doors below the church. or the first E. parallel to Threecolt-st. extending to Gun-lane.

Giltspur-Street, Newgate-Street,the last on the R. from Cheapside, or the N. continuation of the Old Bailey, extending from Snow-hill to West Smithfield.

Giltspur-Street-Compter, -- the large stone-fronted building on the R. from Newgate-st. towards Smithfield.

Gimber's Rents, Snow's Fields, Borough,—about the middle of the N. side of that part of it which is between Weston-st, and 239, Bermondsey-st.

Gingerbread-Alley, Queen-Street, Ratcliffe,—the first on the R. a few doors below London-st. it leads into Narrow-st.

Gingerbread-Court, Lamb's Alley, Bishopsgate - Without, -the first on the R. a few yards from 144, Bishopsgate-st. on the N. side of Sun-st.

Girdler's Alms-Houses, Pesthouse-Row, St. Luke's,-about eight doors on the L. from Old-street, by St. Luke's hospital.

Girdler's Hall, Basinghall-Street,between 38 and 40, on the E. side, about twelve doors on the L. from London-wall.

Glasgow-Wharf, Lower East Smithfield,—a few doors E. from Hermitage-bridge, op. Burr-st. and near 4 of a mile below Londonbridge by the line of the river.

Temple-Street, Glasshouse-Alley, Whitefriars,—the first on the R. a few yards W. from Whitefriars. dock, or at the back of the houses which form the W. side of Waterlane, Fleet-st.

Glasshouse - Court. Mutton - lane. Clerkenwell,--is two or three doors on the R. from the N. W. corner of Clerkenwell-green near the Sessions-house.

Glasshouse-Court, Glasshouse-Yard, Goodman's Yard, Minories,—at the entrance of the said yard. See Glasshouse-yard.

Glasshouse - Court, Glasshouse-Street, Vauxhall,-at 17, the first on the R. two or three doors from the Terrace, Vauxhall-walk towards the Thames.

Glasshouse-Street, Swallow-Street, Piccadilly,—at 20, the second on the R. and that number from 43. Piccadilly, it extends to Marybone-st. and Brewer-st.

Glasshouse-Street, Vauxhall,-is situate near the N. side the Gardens, extending from the Terrace, T VauxhallVauxhall-walk, to Princes-st. by the Thames.

Glasshouse-Wharf, Cock-Hill, Ratcliffe,—is nearly op. Glasshouseyard, two or three doors on the R. from High-st. Shadwell, about two miles below London-bridge, by the line of the river.

Glasshouse-Yard, Blackfriars,—on the E. side of Apothecaries-hall, between Playhouse-yard, Water-

lane, and Church-entry.

Glasshouse-Yard, Goswell-Street, is the N. parallel to a part of it, entrance by 108, nearly op. Fan-st.

Glasshouse-Yard, Goodman's Yard, Minories,—the first on the R. a few doors from 60, in the Minories, it leads to Princes-st, and Rosemary-lane.

Glasshouse Yard, Sampson's Gardens, Wapping,—the second on the R. in Redmaid's lane from Hermitage - yard towards the

London-dock.

Glasshouse-Yard, Gravel-Lane, Borough,—the second on the R. a few doors N. from Duke-st. and nearly op. George-st. from Blackfriars-road.

Glasshouse-Yard, Borough-Marketthe first on the R. from the W. end of York st. towards St. Sa-

viour's Church.

Glasshouse-Yard, Cock-Hill, Ratcliffe,—the first on the L. a few doors E. from High-st. Shadwell, or from Bell-wharf, it leads to Brook-st.

Glean-Alley, Tooley-Street,—at 218, the fifth on the R. about  $\frac{1}{8}$  of a mile from the bridge, it leads to Crown-court and Daffey's Rents.

Globe-Court, Fish-Street-Hill,—at 22, op. the Monument, about four doors on the L. from Upper Thames-st.

Globe-Court, Wapping-Street,—at 57, is about \( \frac{1}{2} \) of a mile on the L. and fifty-seven doors below Her-

mitage-bridge, or two doors W. from Globe-st.

Globe-Court, King-Street, Lambeth-Walk,—at the bottom of King-st. on the R. leading into Gray's walk.

Globe-Court or Alley, Narrow-St. Limchouse,—at 54, the second on the L. below the Draw-bridge, it leads to Pleasant-row, and the New-cut.

Globe-Court, Maid-Lane, Borough, the fourth on the L. from Bankend or from the Clink, it leads to Globe-walk, and Barclay and Per-

kins's brewery.

Globe-House, Globe-Place, Bethnal-Green,—a few doors on the L. from Green-street towards Cambridge-heath, Hackney-road.

Globe-Insurance-Company's-Office, Cornhill,—five doors on the R. from the Mansion-house, extending through to Lombard-st. also at 106, Pall-mall, about six doors W. of Carlton-house.

Globe-Lane, Mile-End-Road,—is near  $\frac{1}{2}$  a mile on the L. below the turnpike, it extends to Green-st. Bethnal-Green, and is near  $\frac{1}{2}$  a mile in length.

Globe-Newspaper-Office,—on the N. side of St. Clement's church in the Strand, about  $\frac{1}{6}$  of a mile on the R. west from Temple-bar,

it adjoins the Angel-Inn.

Globe-Place, Bethnal-Green,—the N. continuation of Globe-st. on the L. leading towards Hackneyroad, being a part of the W. side of Back-lane.

Globe - Place, Westminster, Bridge-Road, Lambeth, -part of the R. side, commencing near the Marsh-gate, and extending towards the bridge.

Globe-Stairs, Rotherhithe,—by 192, Rotherhithe-st. about 2½ of a mile below London-bridge, by the line of the river and ½ of a mile E. from Rotherhithe-church, it is op. Ratcliffe-Cross.

Globc-

Globe-Stairs-Alley, Rotherhithe,about ! of a mile on the R. below the King and Queen, op. the stairs last described.

Globe-Street, Bethnal-Green, -is the N. continuation of Globelane from Mile-end, or is the first on the R. about 1 of a mile E. from the Green.

Globe-Street, Wapping, -- at 60, Wapping-st. about  $\frac{1}{6}$  of a mile on the L. below Hermitage-bridge, or the first street on the R. west from the London-dock.

Globe-Tavern, Fleet-Street, at 132, N. side, about twenty-two doors on the R. from Fleet-market.

Globe-Walk, Globe-Court, Maid-Lane, Borough,—is the continuation of the said court to Barclay

and Perkins's brewery.

Globe-Yard, Lower Thames-Street,at 58, op. the Custom-house, about \frac{1}{3} of a mile on the L. from London-bridge, it is now occupied as a King's warehouse.

Gloucester - Buildings, Brompton High-Street or Road, --- forms part of the S. side, extending from Sloane-st. to Hooper's court

or Queen's buildings.

Gloucester-Buildings, Albion-Place, Walworth, -at the E. end, extending to Gloucester-place or the continuation of Weymouth-street, from the Kent-road.

Gloucester - Coffee - House, Piccadilly, -at 76, about the middle of the N. side, and the corner of

Berkeley-st.

Gloucester-Court, St. James's Street, St. James's,—at 9, on the E. side, and is that number on the R. from the Palace, it extends to Crowncourt.

Gloucester-Court, Whitecross-Street, St. Luke's,—at 114, about the middle of the E. side, it leads into Pump-court, Coleman-street, and Bunhill-row.

Gloucester-Court (Little), Whitecross-Street, St. Luke's,-at the E. end of the last described.

Gloucester - Court, Curriers - Row, Blackfriars,—the third on the R. from Bristow-st. by St. Andrew's hill, towards Ireland-yard.

Gloucester-House, Upper Grosvenor-Street, Grosvenor-Square, -at 33, eight doors on the R. from

Park-lane.

Gloucester-Mews West, George-Street, Portman-Square, -two or three doors on the R. west from Gloucester-place and about the same distance E. from Montague-Square.

Gloucester - Mews North, New-Road, Marybone, behind 24, Gloucester-place, on the S. side Jenkins's nursery, and Lord's

cricket-ground.

Gloucester-Mews East, King-Street, Portman-Square,—the second on the R. about fourteen doors W. from Baker-st. extending to Dorset-st.

Gloucester - Mews, George - Street, Portman - Square. See Little

Gloucester-st.

Glouce ter - Place, New - Road, Marybone,—forms part of the N. side, extending from Alsop's buildings towards Lisson-green, and op. Salisbury-place and Cumberland-place.

Gloucester-Place, Portman-Square,the N. continuation of Gloucester-st. from the N. W. corner of the square commencing at Georgest. and leading towards the Newroad.

Gloucester-Place, Holborn,—at 147, N. side, about six doors E. from Gray's-inn-lane, nearly opposite Middle-row, it leads into Fox-

Gloucester-Place, Vauxhall-Walk, Lambeth, -a few houses on the W. side of the said walk, adjoin-

ing

ing Glasshouse-st. and the terrace, near Vauxhall-gardens.

Gloucester-Place, Walworth or Newington-Butts,—the E. continuation of Prospect-row, from Walworth High-st. or road, or the last on the L. in Weymouth-st. from the Kent-road.

Gloucester-Place, Walworth-Common,—at the W. end of Westmoreland-row, and the corner of Providence-place, about  $\frac{1}{8}$  of a mile on the R. from Surrey-sq. towards Camberwell-road.

Gloucester-Row, Gloucester-Street, Hoxton,—is parallel to the N. side of it, the entrance is by 1, at the W. end of the said street.

Gloucester - Row, Curtain - Road, Shoreditch,—the second on the R. from Hog-lane or Worship-st. and about eight or nine doors'S. from Holywell-lane.

Gloucester-Street, Portman-Square, at the N. W. corner of the square, extending to George-st. it is continued by Gloucester-place towards the New-road.

Gloucester-Street (Little), George-Street, Portman-Square,—at 32, about fifteen doors on the R. from Baker-st. it extends to King-

street.

Gloucester-Street, New-Road, Marybone,—the sixth on the R. about ¼ of a mile E. from the Yorkshire-stingo or the N. continuation of Gloucester-place, Portman-square, being the first W. parallel to Baker-st.

Gloucester-Street, (Upper), New-Road, Marybone,—is op. the last described or the first on the R. west from Baker-st. North.

Gloucester - Street North, New-Road, Marybone,—at 16, Gloucester-place, op. Quebec-st. the first street on the L. from the Yorkshire-stingo, or the second W. from Baker-st. North.

Gloucester-Street, Queen - Square, Bloomsbury,—at 43, the S. W. corner, extending to the W. end of Theobald's road, and leading to Kingsgate-st. Holborn.

Gloucester-Street, Hoxton-Town,—
is about \( \frac{1}{3} \) of a mile on the L. from
Old-st-road, extending to Gloucester-terrace, Haberdashers-walk.

Gloucester-Street, Mile-End Old-Town,—the third W. parallel to part of Cannon-street-road, extending from 59, Charlotte-st. to the Commercial-road.

Gloucester-Street, Vauxhall-Walk, Lambeth,—about  $\frac{1}{5}$  of a mile on the R. from Lambeth-butts toward, Vauxhall - gardens, and about  $\frac{1}{8}$  of a mile on the L. from the N. side of the gardens.

Gloucester - Street, Oakley - Street, Lambeth,—the first on the R. from Westminster - bridge - road, nearly op. the Asylum, leading to Union-st. and Tower-st.

Gloucester-Terrace, Hoxton,—the N. continuation of Haberdashers-walk, on the R. about \(\frac{1}{4}\) of a mile from Old-st. road, entering by Pitfield-st.

Gloucester-Terrace, Cannon-Street-Road,—forms part of the W. side, it extends from the Commercialroad to Charlotte-st. Whitechapel.

Glovers-Hall-Court, Beech-Lane, Barbican,—at 7, that number of doors on the L. from 3, Whitecross-st. near Chiswell-st.

Goat - Street, Free-School - Street, Horselydown,—the second on the L. a few doors from the E. end of Tooley-st. it leads to Broad-st. it also branches off to the R. leading to John-st. and Queen-st.

Goat-Yard, Whitecross-Street, St. Luke's,—at 163, the third on the R. about sixteen doors from op. the church, Old-st. and facing Banner-st.

Goat-Yard, White-Street, Borough,-

at

at 11, the second on the L. twelve doors from behind St. George's church towards Long-lane, Berdon both the

mondsey.

Goat-Yard, Blackman-Street, Borough,—at 25, nearly op. Old Lant-st. being the third on the L. and that number from the S. side of St. George's church.

Godalmin or Godliman - Street, Doctors-Commons,—the continuation of St. Paul's chain from 14, the S. side St. Paul's-churchyard, leading to Bennet's hill and to 217, Upper Thames-st.

Goddards - Rents, Webb - Square, Shoreditch,—the continuation of the N. side of it, entering by 47, Shoreditch, it leads to 48, Wheeler-

street.

Godfrey's Court, Milk - Street, Cheapside,—at 24, the second on the L. about fourteen doors from

117, Cheapside.

Godfrey's Row, Mason - Street, Lambeth,—the second on the L. about ten or twelve doors from 30, Bridge-road, and near the same distance from Stangate-st.

Godwins-Court, St. Martin's Lane, Charing-Cross,—at 55, three doors S. from New-st. it leads to

23, Bedfordbury.

Goff's Coal-Wharf, Whitehall, near the bottom of Northumberland-st. from the Strand, the entrance is by Great Scotland-yard, op. the Admiralty.

Gold or Gould's Hill, Shadwell High-Street,—at 97, about  $\frac{1}{8}$  of a mile on the R. below Shadwell-church, it extends to Lower Shadwell by the side of the Thames.

Gold or Gould - Square, Coopers-Row, Tower-Hill,—the first on the L. from Jewry-st. or from Crutched-friars towards Tower-hill, and immediately behind the houses on the S. side of John-st. America-sq.

Gold - Street, King - Street, St. George's in the East,—the first on both the R. and L. about twenty doors from 30, New Gravel - lane, it extends from Boarded-entry to Pearl-st.

W. from Surrey-st.

Golden-Court, Golden-Lane, St. Luke's,—on the W. side, four or five doors on the L. north from Turk's-head-court, and the fourth on the R. about twenty - four doors from Old-st.

Golden-Cross-Inn, Charing-Cross,on the N. side, two or three doors W. from St. Martin's lane.

Golden-Lanc, St. Luke's or Cripplegate,—the second on the L. in Barbican from 77, Aldersgate-st. it is op. Red-cross-st. and extends to Old-st.

Golden-Place, Drury-Lane,—at 138, about the middle of the E. side, op. Duke's court, it leads

into Great Wild-st.

Golden-Place, Kennington-Lane,—
is parallel to and immediately behind the houses in Chester-place,
extending from Market-st. to
White Hart-place by Kenningtoncross.

Golden-Square,—is about 7 of a mile N. from 28, Piccadilly, along Air-st. Francis-st. and John-st. or is 1/4 of a mile S. from 323, Oxford-st. along Kingst. and Upper John-st.

Golden-Fleece-Court, Minories, the second door on the L. from Aldgate High-st, a few yards S.

from Aldgate-church.

Golden-Fleece-Yard, Tothill-Street, Westminster,—the fourth on the R. from the Abbey, or about 10 or 12 doors S. from Dartmouthst. in the op. direction.

Golden-

Golden-Hart-Wharf, Upper Thames-Street, at the bottom of Joinershall-lane, from 79, in the said street.

Golden-Leg-Court, Cheapside, at 66, three doors W. of Queenst. or about seven ditto E. from

Bow-church.

Golden-Lion-Inn, St. John-Street, Clerkenwell,—behind 111, on the E. side, the second inn and about ten doors on the R. north from Smithfield.

Golden-Lion-Yard, Gravel-Lane, Borough,—about the middle of the E. side, between Duke-st. and Maid-lane, and facing Pricesplace, Edward-street, Blackfriarsroad.

Golden - Mine - Court, Aldersgate-Street,—at 20, about four doors on the R, north from Falcon-sq.

Goldsmiths-Alley, Charles-Street,
Deury-Lane,—a small narrow
passage about eight doors on the
R. from Newton-st. Holborn, it
leads into Coal-yard and Smart's
buildings.

Goldsmiths-Alms-Houses, Hackney-Road,—on the W. or left side the foot-way, from the Nag's head to London-field, about ½ of a mile on the L. from Shoreditch-church.

Goldsmith-Court, Great New-Street, Fetter-Lane,-at 20, about twelve or fourteen doors on the L. from 20, Fetter-lane along West-Harding-st.

Goldsmiths - Hall, Foster - Lane, Cheapside, — adjoins 16, and is that number on the R. from 147.

Cheapside.

Goldsmiths-Place, Hackney-Road,on the N. side, about 4 of a mile on the L. from Shoreditch-church, op. Birdcage-walk, and leading towards London-field, Hackney.

Goldsmith - Row, East Harding Street, Fetter-Lane.—is the S. side of the said street, extending from 9, Great New-st, to Gunpowder-alley, Shoe-lane.

Goldsmith-Street, Gough-Square,
Flect-Street,—at the N. W. corner, entrance by 145, Fleet-st.
it extends to East Harding-st.
three doors E. from Great Newst. Fetter-lane.

Goldsmith - Street, Wood - Street, Cheapside,—at 124, about ten doors on the L. from 123, Cheapside, it extends to 7, Gutter-lane.

Goldsworthy-Row, Deptford Lower-Road, -about \( \frac{1}{4} \) of a mile on the R. from Paradise-row, a little beyond the two mile-stone from Londonbridge, nearly op. China-hall.

Goodge-Street, Tottenham-Court-Road,—at 64, the third coachturning on the L. from Oxford-st. it extends to Newman-st. Middle-

sex-hospital.

Goodman's Fields, Whitechapel, a large district situate E. of the Minories, W. of Church-lane, N. of Rosemary lane, and S. of Whitechapel High-street.

Goodman's Gardens, Palmer's Village, Westminster,—the second on the L. from op. Artillery-place, or from the N. side of Bridewell,

Goodman's Gardens, Hackney -Read,—is at the back of Middlesex place, about \(\frac{1}{4}\) of a mile on the L. from Shoreditch-church.

Goodman's Stile, Church - Street, Whitechapel,—the second on the R. 5 few doors from 72, Whitechapel High-street, extending to Lambert-st. and Little-Ayliffe-st.

Goodman's Yard Minories,—at 60, on the E. side about twenty-two doors on the R. from Sparrowcorner, Tower-hill, it extends to Mansel-st. and Prescot-st.

Goodwin and Powell's Wharf, Bermondsey or Rotherhithe-wall, on the E. side of Fountain-stairs, about 1½ of a mile from Londonbridge, by the line of the river.

Goose

St. Paul's Church-Yard, -behind 74, on the N. side, the corner of

London House-yard.

Goswell - Place, Goswell - Street-Road,-about 3 of a mile on the R. from Old-street, and near the same distance on the L. from Islington, it leads to Charles-street, Northampton - terrace, and the City-road.

Goswell Street, St. Luke's or Clerkenwell,-is the N. continuation of Aldersgate st. and St. Martin's le-grand, entering by 66, Newgate-street, it extends to Perceval-

street.

Goswell Street-Road,-the N. continuation of Goswell-street, extending from Perceval-street to the City-road, I-lington,

Gough-House, Paradise-Row, Chelsea, - op. 10, a few yards on the L. from the Ho pital towards Bat-

tercea-bridge.

Gough-Square, Fleet-Street,-is behind the middle of the N. side, entrance by 145 and 151, it leads to 20, Fetter-lane, by West Harding-street.

Gould's Court, Lambeth Upper-Marsh,—is about twenty-four doors on the L. west from the turnpike nearly op. Stangate-st.

Goulston-Court, Goulston-Square, Whitechapel, on the E. side

leading to Old Castle-st.

Goul ton-Square, Whitechapel,about twelve doors on both the R. and the L. from 140, Whitechapel, along Goulston-st.

Goulston-Street, Whitechapel, High-Street,—at 110, about # of a mile on the L. east from Aldgatechurch, it leads to Goulston-squ.

and Wentworth-street.

Gower-Mews, Gower-Street, Bedford-Square,—at 82, five doors on the L. from the N. E. corner of Bedford-square.

Good and Gridiron Coach-Office, Gower - Mews (Upper), Gower-Street, Bedford-Square,-the first E. parallel to it, or the first on the L. in Francis-steeet, from Gower-street, towards Tavistocksquarc.

> Gower-Street, Pedford-Square, -at the N. E. corner, extending to rancis-st. Tottenham-court-rd.

Gower - Street (Upper), Bedford-Square, --- the continuation of Gower-street from Francis-street. Tottenham-court-road.

Gower's Walk, Whitechapel, -is parallel to and between Lambethstreet and Lower Church-lane, commencing about three doors E. of Goodman's stile, and leading to Well-yard and 82, Lemon-st.

Govey's Place, Mile - End - High-Road, -is situate between the Three Mackerel and the Mackerel and Bell public houses, near two miles on the L. from Aldgatepump.

Graces-Alley, Wellclose-Square,at the N. W. corner leading to Well-street, by the Royalty theatre, or three doors on the L. in Well-street from 4, Cable-st.

Graces-Yard, Minories,—at 46, about the middle of the E. side, two doors N. from Swan-st.

Gracechurch-Street,—the N. continuation of Fish-street-hill from London-bridge, extending from Eastcheap to Leadenhall-street, or to Cornhill.

Grafton - Court, Paradise - Street, Marylebone,—ten doors on the R. from 82, High-st. it leads to Conway-court, Burying-groundpassage, and Paddington-st.

Grafton - Mews, Grafton - Street, Fitzroy-Square, -at 20, thirteen doors on the R. from 120, Tottenham-Court-road, towards the sq. it extends to 20, Warren-st.

Grafton-Street, Tottenham Court-Road,—at 120, about \(\frac{1}{2}\) a mile

on

on the L. from Oxford-street, or the second on the R, from the Newroad, it extends to the S. side of

Fitzroy-square.

Grafton-Street (East), Tottenham-Court-Road,—is op. Grafton-st. and 120, Tottenham-court-road. See the last described.

Grafton-Street (Upper), Fitzroy-Square,-the W. continuation of the S. side the said square, extending from Conway-st. to Cleveland-street.

Grafton-Street, Soho,—the N. continuation of Gerrard-street, from Princes-street, or of Little Newport-street, from Long-Acre, it leads to Monmouth-st.

Grafton-Street, Dover-Street, Piccadilly,—the N. continuation of it, entering by 68, Piccadilly, extends from Hay-hill, to 156,

New-Bond-st.

Grafton-Yard, Tottenham-Court,behind the houses on the E. side the Hampstead-road, op. Totten-

ham-court-road.

Graham's Buildings, Blue-Anchor-Alley, Bunhill-Row, St. Luke's,the first on the R. a few doors from 108, Bunhill-row, towards 98, Whitecross-st.

Granby's-Buildings, Drury-Lane,at 111, about  $\frac{1}{8}$  of a mile on the R. from the New church in the Strand, and two doors N. from

Whitehorse-yard.

Granby's Buildings, Vauxhall-Walk, Lambeth,—the first on the R. through Queen's court or yard, from Lambeth-butts.

Granby-Gardens, Artichoke-Yard, Lambeth-Marsh,—a few doors on the R. in the said yard, from 18,

Lambeth-marsh.

Granby - Place, Artichoke - Yard, Lambeth-Marsh, the N. continuation of the said yard, towards Narrow-wall, from 18, Lambethmarsh.

Granby-Row, Bethnal-Green-Road. is the first S. parallel to part of it, say from 73 to 92, it extends from Abbey-st. to White-st.

Granby-Row, Granby-Street, Bethnal-Green,-about three doors on the L. from James-st. and near the same distance on the R. from Oakley's - row, leading Busby-st.

Granby-Street, James-Street, Bethnal-Green,-the first on the R. eight doors from 124, Church-st. it leads to Oakley's-row, Thomas-

st. and Brick-lane.

Grand - Junction - Wharf, friars, - (Messrs. Harvey and Napier's) at the bottom of Waterlane from 68, Fleet-st. bearing to the R. on the W. side Whitefriars-dock, a of a mile W. from Blackfriars-bridge.

Grange-Court, Carey-Street, Lincoln's-inn-fields,—at 27, five or six doors on the R. from Portugal-st. it leads to Clement's

lane and Clare-market.

Grange-House-Lodge, Michael's-Grove, Brompton,—at the end of the said grove from Brompton high-road, about  $\frac{1}{2}$  a mile on the

L. from Knightsbridge.

Grange-Road, Bermondsey,—commences at Star-corner, by Bermondsey New-road, and extends E. to what was lately called the Grange, about 4 of a mile in length, it then branches off on the R. by Fort-place to the green man Kent-road, and on the L. by Bermondsey-spa to Printer's place, Jamaica-row, say \frac{1}{2} a mile each

Grange-Terrace, Grange-Road .--Sec Anderson's Buildings.

Grange-Walk, Bermondsey-Square,at the S. E. corner, extending to what was lately called the Grange, about 1 of a mile in length, and leads to the Neckinger-road.

Grange-

Grange-Yard, Carey-Street, Lin- | Gray's-Inn-Gardens, -on the W. side coln's-Inn-Fields, -at 31, four doors on the L. from Grangecourt, behind St. Clement's workhouse, Portugal-Street.

Grantham-Place, Park-Lane,—about ten or twelve doors on the R. from Piccadilly, leading into

Brick-street.

Whitecross -Grasshopper - Court, Street, St. Luke's,-at 217, three doors on the L. north from Beechst, or from Chiswell-st.

Gravel-Lane, Houndsditch,—at 148, about ten doors on the R. from Aldgate-church, it leads to Harrow-alley (Rag - fair), and the middle of Petticoat-lane.

Gravel-Lane (Old), Ratcliffe-Highway, at 65, nearly op. St. George's - church, it extends to Newmarket-street, by which it is continued to 157, Wapping-st.

Gravel-Lane (New), Shadwell High-Street,—at 23, about  $\frac{1}{8}$  of a mile W. from the church, or is the first E. parallel to Old Gravel-lane, it extends to 197, Wapping-street,

by New-crane.

Gravel-Lane, Southwark, --- about of a mile on both the R. and L. from 216, High-street, along Union-st. Queen-st. and Duke-st. or the first coach-turning on both the R. and L. from Surrey-chapel, Blackfriars-road.

Gravel-Walk, Blue-Anchor-Alley, Bunhill-Row, St. Luke's,—is about the middle of the S. side of it, viz. between 109, Bunhill-row,

and 99, Whitecross st.

Duke - Street, Gray's Buildings, Manchester-Square,—at 38, the second on the L. about twelve doors from 174, Oxford-st.

Gray's-Inn,—is on the N. side of Holborn, op. Middle-row and on the W. side of Gray's-inn-lane, principal entrance at Holborncourt. .

of part of Gray's-inn-lane, extending N. to the King's road, the principal entrance is at the N. end of Fullwood's rents, from 34, Holborn.

Gray's-Inn-Lane, Holborn,--the fifth coach-turning on the R. about 1 of a mile W. from Fleet-market. it extends from Middle-row to Battle-bridge, St. Pancras, about

a mile in length.

Gray's-Inn-Lane (Little),—at 73, on the E. side of the last described, about \( \frac{1}{4} \) of a mile on the R. from Middle-row, it leads to Tothillstreet, Laystall-street, and Mountpleasant.

Gray's - Inn - Passage, Red - Lion-Street,—at 18, the second on the R. being that number of houses from 71, Holborn, it leads to

Bedford-row.

Gray's - Inn-Gray's - Inn - Place, Square, -at the S. W. corner, or at the N. end of Warwick-court, from 40, High-Holborn, op. Chancery-lane.

Gray's-Inn-Square,—on the W. side of Gray's-inn-lane, entrance op. 30, in the said lane, or from 20, (opposite Middle-row), Holborn,

through Holborn-court.

Gray-Street, Duke-Street, Manchester-Square, --- the second on the R. about fourteen doors from 174, Oxford-street, and near the same distance on the L. from the square.

Gray-Street, George's Row, Blackfriars-Road,-is the continuation of it on the N. side, the S. side being called Pleasant-retreat, it extends from the John o'Groats house to Baron's buildings.

Gray's Walk, East-Street, Walcot-Place, Lambeth,—commences at the W. end of it, about a mile on the R. from Westminster-bridge, extending to Lambeth - walk.

Graystock-

Gravstock-Place, Fetter-Lane. See !

Grevstock-Place.

Great-Yard, Gun-Alley, Wapping,the second on the R. from 101. Wapping-street, or a few doors from Green-b. nk, on the E. side of Wapping-church.

Great-Yard, Parish-Street, Horselydown,—the second on the R. from the bottom of Tooley-street, leading to Dog and Bear-yard.

Greek's Court, Bermondsey-Street,at 39, that number of doors on the L. from Tooley-street, and

nearly op. Webb-st.

Greek-Street, Soho,—at the S. E. corner of Soho-square, extending to the W. end of Litchfield-street, or the E. end of King-street, from Princes-st.

Green-Bank, Wapping,-below the London docks, extending from the N. side of Wapping-church to 160, Old Gravel-lane, about 3 of a mile on the R. from Ratcliffehighway.

Green-Bank, Tooley-Street, -at 81, about 4 of a mile on the L. being that number of houses from Lon don-bridge and two or three doors

below Morgan's lane.

Green's Buildings, Lambeth Lower-Marsh,—the first on the R. about I of a mile from the turnpike, (near Westminster-bridge) towards Surrey-chapel, Blackfriars-road.

Green-Church-Yard, St. Catherine's Court, St. Catherine's,—the first on the R. in the said court, entering from St. Catherine's street, or at the bottom of St. Catherine's lane, from 50, Upper East-Smithfield.

Green-Court, Tothill-Fields, Westminster,-at the back of the Horseguards - ho pital, Rochester - row, about \( \frac{2}{3} \) of a mile from Buckingham-gate.

Green-Court, Coleman-Street, London-Wail,-about nine doors on

the R. from London - wall, or about \( \frac{1}{6} \) of a mile on the L. north from the Old-lewry.

Green-Court, Green-Street, Blackfriars-Road, --- is two or three doors S. from Hopton's almshouses, or is nearly op. Church-st. from Blackfriars-road.

Green-Park, St. James's Park, -on the W, side the Stable-yard, extending from St. James's Park to

Piccadilly.

Green-Place, Green-Street, Bethnal-Green.—the first on the R. below Globe-st about 4 of a mile

E. from the Green.

Green's Row, Chelsea,—is op. the Hospital-wall, being the second on the L. along Smith-st. from the King's road, or the first on the R. from Paradise-row.

Green's Row, Bermondsey New-Road,—the fourth on the L. a few doors from the Bricklayersarms, Kent-road towards Bermondsey - church, it leads to Green's Rope-walk.

Green-Street, Leicester-Square, -at the S. E. corner, extending to 6, Castle-street, and nearly opposite Hemining's row from 118, St.

Martin's lane.

Green-Street, Theobald's Road, Red-Lion-Square, - opposite 30, about three doors on the R. west from Great James-st. and Bedford-row. and near the same distance E. from Red-lion-st, and Lamb's-conduit-

Green-Street, North Audley-Street, Grosvenor - Square, -- at 27, the second on the R. about twelve doors from 262, Oxford-st. it extends to Park-lane.

Green - Street or Court, Pultency-Street, Golden-Square,at 10, that number of doors on the R. from Wardour-st. or from Princes-st. Soho, it extends to 20. Peter-street.

Green-

Green-Street, Bethnal-Green, — at the S. E. corner of the Green, extending east towards Bow-common, about \( \frac{1}{2} \) of a mile in length.

Green-Street, Blackfriars-Road, or Christ-Church,—the first on the R. about eight doors from that part of the said road which is op. Christ-church, it leads to Bearlane and Green-walk.

Green-Street, Bennet's Row, Blackfriars - Road or St. George's Fields,—the third on the R. from the said road, about ½ a mile from Blackfriars-bridge, it extends to

Higlers-lane.

Green-Street (New), Higlers-Lane, St. George's Fields,—nearly opthe last, or the 6th on the R. from Blackfriars-road, it leads into King-st. and Belvedere-buildings

by the King's Bench.

Green - Walk, Buckingham - Row,
James - Street, Westminster,
- about 4 of a mile on the R. from
Buckingham-gate, along James-st.
and on the E. side of Lady Dacre's alms-houses.

Green - Walk, Christ - Church, Surrey,—the second on the R. in Holland-st. entering from Blackfriars-road by the bridge, it ex-

tends to Church-st.

Green-Walk, Christ-Church, Surrey, or Blackfriars-Road,—the third on the R. in the said road, about \$\frac{1}{6}\$ of a mile from the bridge, it extends from the S. side of the church to Collingwood-st.

Green-Walk, St. George's Fields.

See Green-Street.

Green-Yard (for the City), White-Cross-Street, Cripplegate,—at 34, the first on the R. about nine doors N. from 115, Fore-st.

Green-Yard, Pepper-Alley, High-Street, Borough,—the first on the L. about three or four doors from 214, High - street by Londonbridge.

Green - Yard, Upper East - Smithfield,—at the back of 110, op. Nightingale-lane, or the fifth on the R. in Blue-anchor-yard from 48, Rosemary-lane.

Green - Dragon - Yard, Swallow-Street,—at 37, about \( \frac{1}{3} \) of a mile on the L. from 322, Oxford-st.

and nearly op. Conduit-st.

Green - Dragon - Court, Cow - Lane, West Smithfield,—at 43, about twenty-one doors on the L. east from Fleet-market and nearly op. Hosier-lane.

Green-Dragon Court, St. Andrew's Hill, Elackfriars,—at 10, the first on the L. about eight doors from Earl-st. and is nearly op. the church.

Green-Dragon-Yard, Worship-Street or Hog-Lane, Shoreditch,—the first on the L. a few doors from 21, Norton-falgate towards the Curtain-road.

Curtain-road

Green - Dragon - Court or Yard, Whitechapel-Road,—ten doors on the L. east from Osborn-st. it extends from op. the church to Montaguelsr.

Green-Dragon-Alley, Wapping,—at 191, Wapping-st. two door W. from New Gravel-lane, nearly op.

New Crane-stairs.

Green-Dragon-Alley, Narrow-Street, Limehouse,—the second on the L. about nine doors from Mr. Turner's wharf, leading into Risby's rope-walk.

Green-Dragon-Court, High-Street, Borough,—the first W parallel to part of it, say from 276 to 287, or the first on the R. in York-st.

Green-Dragon-Inn, Bishopsgate, behind 85, Bishopsgate-streetwithin, on the W. ide, about twenty doors S. from the church.

Green-Dragon-Inn, Giltspur-St. at the N. end of the Compter, or the first gateway on the R. a few yards from Newgate-st. towards Smithfield.

Green-

Green-Dragon-Coach-Office,-at 56, Fleet--st. about the middle of the S. side, seven doors E. from Serjeants-inn.

Greenfield-Street, Mile-End Old-Town,—the third on the R. from 266, Whitechapel - road along Fieldgate-street, extending to the Commercial-road, or the sixth on the R. in the Commercial-road. W. from Cannon-st. road.

Green-Gate-Court or Yard, Hampstead-Road,—is about \( \frac{1}{4} \) of a mile on the L. from the New-road or from Tottenham-court-road and a few doors N. of the chapel.

Green - Gate - Gardens, Hackney-Road,—is about 1 of a mile on the R. from Shoreditch-church, behind the Green-gate Publichouse.

Green-Gate-Court or Yard, Curtain-Road, Holywell - Mount, --- the first on the L. a few doors from Worship-st. or a few doors on the R. from Chapelist.

Green-Arbour or Green-Harbour-Lambeth - Hill, Upper Thames-Street,—the second on the L. a few doors from 212. Upper Thames-st. or five doors on the R. from Old Fish-st.

Green-Arbour or Green-Harbour-Court, Old-Bailey, -about four or five doors on the R. from Snowhill, nearly op. Newgate-st. it leads by a flight of steps to Seacoal-la ne.

Green-Harbour-Court, Little Moorfields,-about six doors on the L. from 62, Fore-st. pear the W. side of Moorfields.

Green-Harbour-Court, Golden-Lane, St. Luke's,—about ten doors on the R. in Turk's-head-court from the W.side of Golden-lane, it leads to French-alley and 21, Goswellstreet.

Greenhill's Rents, St. John-Street, West Smithfield,—about fourteen doors on the L. from 75, on the N. side of Smithfield: it leads to Red-lion-court and Cow-cross.

Green-House - Row, Westminster-Bridge-Road, St. George's Fields,forms part of the N. side, a few doors on the R. from the Obelisk towards the bridge.

Greenland or Commercial-Dock,at the lower part of Rotherhithe, about 31 miles from Londonbridge by the the line of the river, and near 1 of a mile from the Victualling-office, Deptford, in the op. direction.

Green-Lettuce-Court. Fore-Street. Cripplegate,—at 106, about six doors on the L. from Cripplegate buildings towards Moorfields.

Green-Lettuce-Lane, Cannon-St. at 30, nearly op. Abchurch-lane, it leads to Lawrence-pountneyhill, Duck's-foot-lane, and 145, Upper Thames-st.

Green-Man and Still Waggon-Office, Oxford-Street,—at 321, the corner of Swallow-st. Note, the Coach-office is nearly opposite.

Greenwich (Little), 43, Aldersgate-See Horn-alley.

Greenwood's Court, Nightingale-Lane,—at 25, the fifth on the R. from 110, Upper East Smithfield and between Angel-alley and Sunyard.

Greenwood's Rents, Slade's Buildings, Angel-Square, Bishopsgate-Without,—the W. continuation of it, entering by 137, Bishopsgatestreet, about six doors N. from Sun-street.

Gregg's Alley, Essex-Street, Whitechapel,—the third on the R. from 105, Whitechapel High-st. two or three doors from Wentworth-st.

Gregg or Grigg's Court, Goodman's Yard, Minories,—the second on the L. from 60, in the Minories, or the first on the R. in Swan-st. from 48, Minories.

Gregg's

Gregg's or Grieg's Gardens, Commercial-Road, St. George's in the East,—on the N. ide by Doran's Row, about  $\frac{1}{4}$  of a mile on the L. below Cannon-st. road.

Gregories or Gregory's Court, Corporation-Row, Clerkenwell,-the first on the L. three or four doors from the N. end of St. John-st.

West Smithfield.

Gregory's Place, Half-Moon-Alley, Aldersgate-Street,-the first on the R. a few yards from 138, Aldersgate-st. towards Bartholomewclose.

Gregory's Place, New-Way, Maze, Borough,—about ten doors on the L. from 30, in the Maze towards St. Thomas's hospital, or is facing the S. end of Dean-st. from 201,

Tooley-st.

Gregory's Terrace, Hull-Street, St. Luke's,—at the N. end of facing the Market-garden, entering by John's row.

Grendon's Court, Tabernacle-Walk, Moorfields,—the second on the R. a few doors from the Taber-

naele towards Old-st.

Grenville-Street Brunswick-Square, at the S. W. corner, extending to 83, Upper Guilford-st. and the second W. in it, from the Foundling-hospital.

Grenville-Street, Sommers-Town,the first parallel to the N. side of Clarendon-square or Polygon.

Grenville-Mews, Grenville-Street, Sommers-Town,-is parallel to and between the S. side of the said street and the N. side of Clarendon-square.

Gresham-Alms-Houses. See the City-Green-Yard behind 31, White-

cross-ct. Cripplegate.

Gresse-Mews, Gresse-Street, Rathbone-Place,—at the S. end of the said st. behind numbers 21 & 22.

Gresse-Street, Rathbone-Place,—at 22, that number of doors on the

R. from 24, Oxford-st. it leads to Stephen-st. and to Black-horseyard, Tottenham-court-road.

Greville - Street, Brook - Street, Brook's-Market, Holborn, -the first on the R. about ten or twelve doors from 140, Holborn-hill, it extends to Leather-lane.

Greville - Court, Greville - Street, aforesaid, -at 9, on the N. side. leading into Beauchamp-st. and

Brook's-market.

Grey - Coat - Place, Tothill - Fields, Westminster,—on the W. side of the Grey-coat-school, nearly op. Rochester-row.

Grey-Coat-School, Tothill-Fields, Westminster,—at the W. end of Great Peter-st. and S. end of Strutton-ground, extending on the L. towards Rochester-row.

Grey-Eagle-Street, Spitalfields,-the first on the R. in Phœnix-st. about twenty - seven doors from Wheeler-st. it extends to Blackeagle-st. leading to Brick-lane, by Hanbury's brewery.

Grey-Friars, Newgate-Street,--at 108, on the N. side, nearly op. Warwick-lane, leading to Christ's

hospital.

Greyhound-Alley, St. Mary-Axe, about six doors on the R. from 116. Leadenhall-st. leading into Bury-st.

Greyhound-Court, Millford-Lane, Strand,—the first on the R. a few doors from 200, in the Strand, leading to Water-st. and Arundelstreet.

Greyhound - Court, Chick - Lane, West Smithfield,—about six doors on the R. from Field-lane or from Saffron-hill, or the last on the L. from West-st. West Smithfield.

Greyhound - Court, St. Catherine's Lane, Tower-Hill,—the second on the L. a few doors from 49, Upper East-Smithfield, it leads to Back-alley.

Greyhound-

Greyhound-Inn, West Smithfield, between 12 and 13, on the W. side, about twelve doors N. from Hosier-lane.

Greyhound - Lane, Whitechapel-Road,—at 106, op. the Londonhospital, about \(\frac{3}{2}\) of a mile on the

hospital, about 3 of a mile on the L. below Aldgate - church, it extends to Ducking-pond-row.

Greyhound-Yard, High-Holborn, at 82, about ½ a mile on the R. from Fleet-market and ten doors W. from Red-lion-st.

Greystock-Place, Fetter-Lane,—at 101, nearly op. Dean-st. the third on the R. from 33, Holborn-hill, leading to Cursitor-st. Chancery-lane.

Grievson's Rents, Melior - Street, Snow's Fields, Borough,—about the middle of the N. side between John-st. and Marble-court.

Griffin - Inn, Church - Street, St. George's, Borough,—facing the S. side of the church, a few yards on the R. from Blackman-st. towards Kent-st. about ½ a mile from London-bridge.

Griffin-Passage, Half-Moon-Street, Piccadilly,—at 28, the first on the L. nineteen doors from Piccadilly, leading to Shepherd's market.

Griffin-Place, Dog-Row, Berhnal-Green,—the first on the R. a few doors from Mile-end-turnpike towards Bethnal-green.

Griffin-St:eet, Shadwell,—the continuation of Peal alley from 61, Shadwell High-st, or the first E. parallel to Fox's lane, extending from Shadwell-market to Shadwell-dock.

Griffin's Wharf, Tooley-Street,—at the bottom of Morgan's lane, from 80, Tooley-st. about \( \frac{1}{4} \) of a mile below London-bridge.

Griffith's Rents, Bermondsey-Street, at 34, and is that number of houses on the L. from Tooley-st. it leads by a narrow passage to Magdalen-st.

Grimson's Rents, 'Melior - Street, Snow's Fields, Borough.—about the middle of the, N. side, between John-street and Weston-st.

Greeer-Court, Shoreditch,—at 83, the fourth on the R. a few doors from the turnpike towards Shoreditch-church.

Grocer-Court, Kingsland-Road, at 55, on the N. side of Sanders's Gardens, a few doors on the L. from Shoreditch-church.

Grocer-Court, Upper Well-Alley, Wapping,—the second on the L. a few doors from 110, Wappingst. on the E. side the church.

Grocers-Hall-Court, Poultry,—at 35, about ten or twelve doors on the R. west from the Mansionhouse and leads to Grocers-hall.

Grog - Court, Nightingale - Lane, Limehouse,—at the N. end of it by the New-cut.

Grosvenor-Gate, Park-Lane,—near ½ a mile on the L. from Piccadilly, or about ¼ of a mile on the R. from Oxford-st. in the op. direction, leading into Hyde-park.

Grosvenor-Market, Davies-Street,
Oxford-Street,—the first on the
L. about six doors from 202,
Oxford-st. it communicates with
South Molton-st. at 23.

Grosvenor-Mews, Grosvenor-Street, Grosvenor-Square,—at 77, three or four doors on the L. from 123, New Eond-st. leading to Daviesst. Berkeley-square.

Grosvenor-Place, Hyde-Park-Corner,—on the S. side the turnpike where the numbers begin, it extends to the King's road, and is continued by Lower Grosvenor-place to Arabella.row, Pimlico.

Grosvenor-Place (Lower), Pimiico,extends from the King's road to Ranelagh-st. and is about \(\frac{1}{4}\) of a mile on the R. from Buckingham-gate. See the last article.

Grosvenor-Row, Chelsea,—the E.

continuation of Royal Hospitalrow, extending from George-st. to

Ebury-st, and Queen-st.

Grosvenor-Place, Borough-Road, St. George's Fields,-a part of the S. side, extending from Mansfield-place on the R. from the Obelisk towards the Stones-end and Newington-causeway.

Grosvenor-Square,—at the S. end of Duke-st. from 277, Oxford st. or the third on the R, in Grosvenorst. from 123, New Bond-st. also at the N. end of South Audleyst. ! of a mile from Stanhope-st.

Park-line.

Grosvenor-Street, New Bond-Street,at 123, the fourth on the L. about of a mile from 58, Piccadilly, or the third on the R. & of a mile from 307, Oxford-st. it extends to Grosvenor-square.

Grosvenor-Street (Upper),—the W. continuation of the last described, extending from the S. W. corner of the square to Park-lane.

Grosvenor-Street (Little), Berkeley-Square, -at 63, Grosvenor-st. nine doors E. from Davies-st. it leads to Grosvenor-mews, Johnst. and Berkeley-square.

Grosvenor-Street, Pimlico,-forms part of the E. side of the King's road, extending from Upper Eatonstreet, or from Grosvenor-place

towards Chelsea.

Millbank-Row. Grosvenor-Street, Westminster,—at 6, under the archway, about seventeen doors on the bank of the Thames from the Horseferry -road.

Grove, Great Guildford - Street, Borough,—is op. New-street, and is the first on the L. about fifteen

doors from 35, Queen-st.

Grove (New), Mile-End-Road,forms part of the S. side, viz. between the Plough and Thompson's nursery, about 21 miles from Aldgate-pump.

Grove's Court. White-Horse-street. Ratcliffe, -at the E. end of Brookstreet, nearly op. Butcher-row, by

Bull or Ball-yard.

Grove-House, Mile-End-Road,about 1 of a mile on the L. below the Plough, towards Thompson's nursery and Bow, near 25 miles from Aldgate.

Grove-Piace, Northampton-Terrace, City-Road,—is about \( \frac{1}{4} \) of a mile on the L. from Finsbury-square, and is near the turnpike, op. the City - gardens and Anderson's buildings, it leads to Goswellstreet-road.

Grove-Place, Mile-End-Road,is parallel to part of the south side of it, viz. from the turnpike to Assembly - row, it extends from Epping-place to Redman's row, leading towards Stepney-green.

Grove-Place, Deptford,—the continuation of Victualling-office-row, on the W. side the King's Dockyard, leading towards Butt-lane.

Grove - Row, Cambridge - Heath, Hackney-Road,—behind the Hare Public-house by the turnpike, about a mile from Shoreditchchurch.

Grove-Road, Mile-End-Road,—a few yards on the L. below the Plough, about 11 of a mile E. from Mile-end turnpike, and 21

from Aldgate.

Grove-Street, Greenland-Dock,-is parallel to the Thames on the W. side of Dudman's yard, it extends from George-street or Hunt's row, (about I of a mile below Greenland-dock) to Victualling-office-

Grove-Street, Commercial-Road,the fourth on the L. west from Cannon-street-road, nearly op. Thomas-street, and the first E. of King street.

Grot's Gardens, Cannon - Row, Mint-Street, Borough, -- a few

doors W. from the S. end of Lombard-st. or from Little Suffolk-st.

Grub-Street, Westminster,—at 33, Vine-st. about eight doors on the L. from 43, Millbank-street, extending to the Horse-ferry-rd.

Grub-Street, Cripplegate,—at 97, Fore-street, the third on the R-from Moorfields, or fifteen doors on the L. from the N. end of Wood-street, Cheapside, it extends to Chiswell-st.

Grub's Yard, Castle-Lane, Borough, two or three doors on the L. north from Morris's-walk, or a few doors on the R. from Maid-lane.

Guilford - Mews, Great Guilford -Street, Russell-Square, — at 87, about five doors W. from Lansdownplace, and the same distance E. from Grenville-st.

Guilford-Place, Great Guilford-Street, Russell-square,—about the middle of the S. side, op. the Foundling-hospital, or the N. termination of Lamb's Conduit-st. and Red-Lion-st. from 71, High Holborn.

Guilford-Street (Great), Russell-Square,—on the E. side, extending to Gray's-inn-lane, or is the fourth on the L. in Gray's-inn-lane, near I a mile from Middle - row, Holborn.

Guilford-Street Upper,—the W. end of the last described is so called.

Guilford-Street (Little), Russell-Square,—at 49, Bernard-st. under the archway, the first on the L. a few doors from Russell-sq. it extends to Great Coram-st.

Guildford-Street (Great), Queen-Street, Borough,—at 35, the third on the R. about 4 of a mile from 214, High-street, it extends to Maid-lane.

Guildford-Street (Little), Qneen-Street, Borough,—at 71, op. the last described, it leads to Lombard-street and the Mint. Guildhall, King-Street, Cheapside,—at the N. end of it, from 92, Cheapside, it communicates with 76, Basinghall-st.

Guinea-Mews, Bruton-Place, Berkeley-Square. See Bruton-Mews.

Gullan's-Yard, Princes-Street, Westminster,—is behind 1, Great George-st. nearly facing the S. E. corner of St. James's-park.

Gullan's Yard, New Bond-Street, at 52, between Maddox-street and Brook-street, about \(\frac{3}{8}\) of a mile on the R. from 58, Piccadilly, and \(\frac{1}{8}\) ditto from 307, Oxfordstreet.

Gullman's Mews or Yard, Bruton-Street, Berkeley-Square,—the second on the L. about five or six doors from 146, New Bond-st.

Gun-Alley (Little), Moorfields, at 27, about the middle of the W. side, the fourth on the L. from 61, Fore-street, four or five doors from Tenter-alley.

Gun-Alley (Upper), Wapping,—at 104, Wapping-street, op. Gundock, about seven doors on the L. below the London-docks.

Gun-Alley (Lower), Green-Bank, Wapping,—about seven doors on the L. east from the London-docks, nearly op. Wapping-church and the last described.

Gun-Alley, Bermondsey-Street,—at 84, about the middle of the E. side or six doors N. from Russellst. it leads to White's grounds.

Gun-Court, St. John-Street, Clerkenwell,—at 161, two doors S. from Wilderness-row, about \(\frac{1}{4}\) of a mile on the R. from West Smithfield.

Gun-Court, Cable-Street, Wellclose-Square,—at 58, two or three doors on the L. east from Church-lane.

Gun-Dock, Wapping,—nearly op. 101, Wapping - street, two or three doors E. from the London-docks, and about 1½ of a mile below

below London-bridge by the line of the river.

Gun-Lane, Limehouse, at 23, Three-colt-street, about twelve doors on the R. north from Ropemakers-fields, it extends to the Commercial-road.

Gun-Square, Houndsditch, -at 150, seven doors on the R. from Aldgate-church, and two doors from

Gravel-lane.

Gun-Street, Spitalfields or Old Artillery-Ground, -- the third on both the R. and the L. in Union-st. from 69, Bishopsgate-without, it extends from Artillery-st. to Fort-st.

Gun-Street, Higlers-Lane or Friar-Street, St. George's Fields,—the third on the R. from that part of Blackfriars-road which is nearly op. the Magdalen hospital, it leads to James-st. and the Borough-road.

Gun-Yard, Pepper - Alley, High-Street, Borough,—the first on the L. a few yards from 314, High-

st. by London-bridge.

Gunhill - Court, Cherry - Garden-Street, Rotherhithe or Bermondsey,—the second on the L. a few doors from Cherry-garden-stairs.

Gun-House-Alley and Stairs, Lambeth. See Bomb-house-alley.

Gunpowder-Alley, Shoe-Lane,at 95, about eighteen doors on the L. from 130, Fleet-st. it is continued by East Harding-st. to Great New-st. leading to Fetter-lane.

Gunpowder-Court, Crutched-Friars, or Jewry - Street, -two or three doors on the R. from John-st. America-square, towards Aldgate.

Gunand Shot Wharf, Tooley-Street,at the bottom of Morgan's-lane on the R. from 80, Tooley-street, about i of a mile below-Londonbridge.

Gut-Lane, Poplar. See Dolphin-

Gutter-Lane, Cheapside,—at 132, the second on the L. from St. Paul'-church-yard, it extends to Maiden-lane, and is on the E. side of Goldsmith's-hall.

Guy's Ho pital, St. Thomas's Street, Borough,—a few doors on the R. from 43, High-st. about i of a mile from London bridge.

Gwyn's or Gwin's Buildings, Goswell-Street-Road, -- part of the W. side, adjoining the Cityroad by the New-river near Isling-

Gynn's-Place, Lisson-Grove, Lisson-Green,—is about  $\frac{1}{4}$  of a mile on the R. north from the Yorkshirestingo, passing the White-leadmanufactory.

## H

TABERDASHERS - ALMS -Houses, Hoxton,—at the N. end of Pitfield-st. about To of a inile on the L. from the part of Old-st. road which is op. Paul-st.

Haberdashers-Court, Snow-Hill, at 62, on the N. side of Skinnerst. two or three doors S. of Cock-

lane.

Haberdashers - Hall, Maiden - Lane, Wood-Street, Cheapside, -about eight doors on the R. from 110, Wood-st. forming the corner of Staining-lane.

Haberdashers-Place, Hoxton,-forms a part of the W. side of Haberdashers-walk, extending from the alms-houses to op. Gloucester-

terrace.

Haberdashers-School, Bunhill-Row,at 103, about 5 of a mile on the L. from 63, Chiswell-st.

Finsbury-square.

Haberdashers-Square, Grub-Street, Cripplegate,—the first on the R. about fourteen doors from op. 70, Chiswell-st. or the last on the L. from 97, Fore-st.

Haberdashers-Street, Haberdashers-Place. Place, Hoxton, -about eight doors N. from the alms-houses, near f of a mile on the L. from Oldstreet-road along Pitfield-st.

Haberdashers-Walk, Hoxton,—the N. continuation of Pitfield-st. entering by Old-street-road, of which Haberdashers - place and almshouses form part of the W. side.

Hackney-Coach-Office, Essex-Street, Strand,—at the S. end by the Thames, entering op. St. Clement's church, by 210, in the Strand.

Hackney - Road, --- commences at Shoreditch-church on the R. its extent from thence to Hackney-

church is about 2 miles.

Hackney-New-Road, Mile-End,commences nearly op. the Plough, Mile-end-road, about 21 miles on the L. below Aldgate-pump, leading to Hackney.

Hackney-Road-Crescent, ——forms part of the E. side of the road, about 4 of a mile on the R. from Shoreditch-church, op. Middlesex-

place.

Haddon's Old-Street-Gardens, Road, -on the S. side, the first on the R. a few doors from the N. end of Paul-st. towards the Curtain-road.

Hadley's Wharf, Millbank-Street, Westminster,—between Freeman's and Turner's Wharfs, entrance nearly op. Vine-st. about 3 of a mile above Westminster-bridge.

Hagley-Place, Kent-Road, --- forms part of the R. side, about in of a mile from the Elephant and Castle, extending from Lion-st. towards

the Bricklayers-arms.

Haglins or Eglin's Gateway, Tooley-Street,—at 41, being that number of houses on the L. from London-bridge and op. Dean-st. it leads to Hays's wharf.

Hairhrain-Street or Court, Blue-Anchor-Yard, Rosemary-Lane,-

the second on the R. four or five doors from 48, in the said lane, towards 110, Upper East-Smithfield.

Half-Farthing-Alley, Jacob-Street,

Dock-Head, Bermondsey, --- the third on the R. from Dock-headtowards Rotherhithe.

Half - Moon - Alley, Aldersgate-Street,—at 138, about the middle of the W. side, leading to Bartholomew-close and Smithfield.

Half-Moon-Alley, Whitecross-Street, Cripplegate,—at 46, on the E. side, about twenty doors from 115, Fore-st. it leads to Chapel-

st. and Grub-st.

Half-Moon-Alley, Little Moorfields, -at 16, on the W. side, being the second on the L. about six doors from 61, Fore-st.

Half - Moon - Alley, Whitechapel High Street, at 18, on the S. side, about eighteen doors E. from Somerset-st. or Aldgate High-st. it leads to 35, Great Ayliffe-st.

Half-Moon-Court, Stanhope-Street, Clare-Market,-at 32, four doors on the R. from Princes-st. Drurylane, towards Newcastle-st. Strand.

Half-Moon-Court, Portpool-Lane, Gray's-Inn-Lane,—at 20, about twelve doors on the L. from 61, Leather-lane, and near the same distance from 54, Gray's-inn-lane.

Half-Moon-Court, Wapping-Street,at 8, the first on the L. eight doors E. from Hermitage-bridge, about i of a mile below the

Tower.

Half-Moon-Inn, High-Street, Borough, -at 130, about twentytwo doors on the R. from Sr. George's church and near  $\frac{3}{6}$  of a mile on the L. from London-bridge.

Half-Moon-Street, Piccadilly, -the: sixth on the R. west from St. James's Street, or about 3 of a mile on the L. from Hyde-park-corner, it leads to Curzon-st.

Half-

Half - Moon - Street, Bishopsgate-Without,-at 170, under the archway, about 1 of a mile on the L. north from the church, it leads to Rose and Crown-court, N. E. corner of Moorfields.

Half-Nicol-Street, Bethnal-Green.

See Nicol.

Half-Paved-Court. Dorset-Street, Salisbury-Square, -op. 50, in the said street, about fourteen doors on the L. from 82, Fleet-st.

Halifax - Street, Mile - End New-Town,-the second on the R. from 50, Whitechapel-road, along Great Garden-st. it extends from 48, High-street to King Edwardstreet.

Halkin - Street, Grosvenor - Place, Hvde-Park-Corner,-at 10, the first on the R. ten doors from the turnpike towards Pimlico and

Buckingham-gate.

Hall's Court, Great Garden-Street, St. Catherine's, - at the E. end of it, on the R. or the first on the L. in Helmet-court from 30, Butcherrow, Upper East-Smithfield.

Ham-Yard, Great Windmill-Street, Haymarket,-at 37, op. Archer-st. the third on the L. twenty doors

from Piccadilly.

Ham - Yard, North - Row, Park-Lane,—at 6, about ten or twelve doors on the L. west from 56, Park-st. near Oxford-st.

Hambro' Wharf, Upper Thames-Street,—the first W. from Threecranes, or the bottom of Queen-st.

from 70, Cheapside.

Hamden-Street, Sommers Town,at the N. E. corner of Clarendonsq. and the third on the R. along Chalton-st. from the New Road, extending towards St. Pancras.

Hamilton-Buildings or Court, Hamilton-Place, Pentonville, - the first on the R. a few doors from York-st. towards the turnpike, Battle-bridge.

Hamilton-Place, Pentonville-Road, Clerkenwell,-forms part of the R. side commencing at Weston-st. near 3 of a mile from Clerkenwell-green, leading to the turnpike, Battle-bridge.

Hamilton-Place or Street, Piccadilly,—the first on the L. a few doors from Hyde-park corner.

Hammer-Alley (Three), Glean-Alley, Tooley-Street,-is the continuation of it, bearing to the L. from 218, Tooley-st. leading to Broadway, St. Thomas's st.

Hammer and Crown-Court, Broad-Street, Ratcliffe,—at 79, about fifteen doors on the R. west from Ratcliffe-cross, it leads to the Orchard and Brook-st.

Hammet-Street, Minories,-at 102, the second on the L. about twelve doors from Little Tower-hill, it

extends to the Crescent.

Hammond-Court, Haymarket,-at 47, W. side, about eight doors on the R. from Piccadilly, leading to

Jermyn-st.

Hammond-Court, Mincing-Lane, at 23, about four doors on the R. from 82, Tower-st. or about eighteen doors on the L. from 42, Fenchurch-st

Hampshire - Hog - Court, chapel-Road, -at 237, about & of a mile on the R. below the church.

Hampshire-Hog-Yard, High-Street, St. Giles's,—at 10, nearly op. the church, leading to Churchlane.

Hampstead-Road, Tottenham-Court-Road,-is the N. continuation of it, commencing at the New-road. Note, those houses on the E. side, are as yet distinguished by no other name.

Hampton-Street, Walworth or Newington,—the second on the R. about i of a mile from the Elephant and Castle, along the Wal-

worth

worth High-road or street, ex-

tending to Francis-st.

Hand-Alley, Long-Alley, Moorfields,—the seventh on the L. from the N. side of Moorfields, or the third on the R. about twelve doors from Crown-st. it leads to Mulberry-court.

Hand - Court, High - Holborn, -at 57, nearly op. Great Turnstile, about \frac{1}{2} of a mile on the R. from Fleet-market, it leads to Bedford-

row.

Hand - Court, Golden - Lane, Luke's,-near the middle of the E. side, op. Golden-court, about nine doors N. from Rose-alley.

Hand-Court, Upper Thames-Street,at 160, two doors W. of Bushlane, about 1 of a mile on the R. from London-bridge, it leads to Chequer-yard and Dowgate-hill.

Hand-Court, New-Street, Bishopsgate, -at the E. end of the said street by the East-India-Company's warehouses, entering by 29, Bishopsgate-without.

Hand-Court (Three), Creechurch-Lane, Leadenhall-Street,—the first on the R. three doors from the church by 87, Leadenhallstreet.

Hand in Hand Fire-Office, New Bridge-Street,—the first house on the R. from Fleet-st. towards the bridge.

Hand and Pen-Court, Leadenhall-Street,-at 60, op. Creechurch, about twelve doors on the L. from

Aldgate.

Hand and Pen-Court, Great Tower-Hill or Trinity-Square, -at 36, on the E. side, between Steelyard and Coopers-row.

Hanserd's Place, Burrow's Buildings, Blackfriars-Road,-at 12, the first on the R. from Surreychapel, towards the Obelisk.

Hanging-Sword-Alley, Water-Lane, Flect-Street,—the first on the L.

two doors from 68, Fleet-st. leading to the bottom of Waterlane and Whitefriars-dock.

Hanks-Court, Robin-Hood-Lane. Blackwall,—the first on the R. a few doors from the East-India Dock-gate.

Hanley's Buildings, Chequer-Alley, Bunhill-Row, St. Luke's, -a few doors on the L. from 99, Bunhillrow towards 109, Whitecross-st.

Hanover-Court, Grub-Street, Cripplegate,-about the middle of the E. side, op. the City-chapel, leading to Butler's alley and Ropemakers-st. Moorfields.

Hanover-Court, Houndsditch, - four doors on the L. from 14, Aldgate, op. the church, or about 1 of a mile on the R. from op. Bi-

shopsgate-church.

Hanover - Court, Minories,-108, about twenty doors on the L. from Tower-hill, it leads to America-sq. on the R. and to the Crescent on the L.

Hanover-Court, Brick-Lane, Spitalfields,—at 10, the third on the R. about 1 of a mile from 74, Whitechapel High-st. along Osborn-st.

Hanover-Court, Hanover-Street, Rotherhithe, -at 23, at the S. end of it, on the R. from Hanover-stairs.

Hanover-Square,—nearly op. 132, Oxford-st. about 5 of a mile on the L. from St. Giles's, or a few doors E. from 58, New Bond-st.

Hanover-Street, Hanover-Square,at the S. E. corner, extending to 92. Swallow-st. and is the second on the R. in it from Oxford-st.

Hanover-Street, Long-Acre,—at 96, the second on the R. from 40, Drury-lane, extending to Castlest. and is continued by Belton-st. to Broad-st. St. Giles's.

Rotherhithe,-the Hanover-Stairs, first stairs E. about f of a mile from Rotherhithe-church and 13 of a mile below London-bridge

Crane. Wapping.

Hanover-Street, Rotherhithe, —the second street on the R. below the church and op. Hanover-stairs.

Hanover-Street, Walworth or Newington,—the third on the R. about 4 of a mile from the Elephant and Castle along Walworth Highst. or road, it extends to Francisstreet.

Hans-Place, Hans-Town, Street, Chelsea,—the square at the W. end of Hans-st. from 63, Sloane-st. or the termination of Elizabeth-st. from Queen-st.

Hans-Street, Sloane-Street, Chelsea,at 63, being that number of houses 4 of a mileon the R. from Knightsbridge, it extends to Hans-place.

Hans-Town, Chelsea. See Hans-

Place.

Hanson's Gains, New - Street, St. Catherine's,-a few doors on the L. from St. Catherine's lane, towards 50, Upper East-Smithfield.

Hanway-Street, Oxford-Street,—at 22, the first on the R. twenty-two doors from St. Giles's, leading to 5, Tottenham - court - road, op. Great Russell-street.

Harbour-Masters-Office,-at 2, Little Thomas-st. between St.Catherine's street and Lower East-Smithfield, about & of a mile below Towerhill.

Harden - Rents, Meeting - House-Walk, Snow's Fields,—is behind the fourth house on the R. in Snow's fields from the E. end of King-street, Borough.

Harding-Street (East), Great New-Street, Fetter-Lane,-the first on the R. nine doors from West Harding-street leading to Gunpowder-alley and 9-1, Shoe-lane.

Harding-Street (West), Fetter-Lane,at 20, the first on the R. twenty doors from 179, Fleet-st. it extends to Great New-st.

by the line of the river, op. New [Hare-Alley, Shoreditch, -at 80, about twelve doors on the R. north from the turnpike, leading to Cock-lane and Old Nicol-st.

Hare-Alley, Hare-Street, fields or Bethnal-Green,-at 58, a few doors W. from the Workhouse, or the third on the R. from 109, Brick-lane.

Hare-Court, Temple-Lane, Fleet-Street,-the first on the R. a few yards from 15, Fleet-st. near

Temple-bar.

Hare - Court - Buildings, Temple-Gardens,—on the W. side of the said Gardens, or the fourth on the L. in Middle Temple-lane, from 5. Fleet-st.

Hare-Court, Aldersgate-Street,-at 62, about fifteen doors N. from Jewin-st. leading into Paul's alley

and Redcross-st.

Hare-Court, Hare-Street, Spital\_ fields or Bethnal-Green, -on the N. side, the first on the L. a few doors from 110, Brick-lane.

Hare-Marsh. Hare-Street, Spitalfields or Bethnal-Green,—at 61, the second on the R. from 109, Brick-lane, it extends to St. Johnstreet.

Hare - Row, Cambridge - Heath, Hackney-Road, - between Hare Public-house and Cambridge-house academy, near the turnpike.

Hare-Street, Hoxton-Town,-on the E. side, by the Hare Public-house, about \(\frac{1}{3}\) of a mile on the R. from

Old-street-road.

Hare-Street, Brick-Lane, fields or Bethnal-Green, -at 110, the second on the L. from 144, Church-st. it extends from op. Sclater - street to Bethnal - green workhouse.

Hare-Street, Poplar High-Street or Road,—the first W. from the East-India alms-houses and nearly op. the Queen's head, about  $\frac{1}{2}$  a

mile on the L. from the Commer-

cial-road.

Hare-Walk, Hoxton-Town, --- on the E. side, by the Hare Publichouse, about 1 of a mile on the R. from Old-street-road, leading to Kingsland-road.

Harewood Place, Oxford-Street,nearly op. 132, about  $\frac{5}{8}$  of a mile on the L. from St. Giles's, and near the same distance on the R. from Hyde-park, it extends to Hanover-square.

Harford-Place, Walworth,continuation of West-lane, entering op. East-st. about <sup>2</sup>/<sub>3</sub> of a mile on the R. from the Elephant

and Castle.

Harford-Place, Drury-Lane,--at 116, about 3 of a mile on the R. from the New-church in the Strand towards Holborn.

Harley-Mews, Wigmore-Street, Cavendish-Square, - a few yards on the R. from the N. W. corner of

the square.

Harley-Mews North, Harley-Street, Cavendish-Square,—at 58, the second on the L. about # of a mile from the N. W. corner of Ca-

vendish-square.

Harley-Place, New-Road, Marybone,—a few houses on the S. side, op. Hastings's Nursery, nearly adjoining the E. side of Devonshire-place, about  $\frac{1}{2}$  a mile on the L. from Tottenham-courtroad.

Harley-Place, Kent-Road,—forms part of the L. side, a few doors below the Bricklayers-arms, it is continued by Kent-place

Nelson's place.

Harley-Street, Cavendish-Square,at the N.W. corner of the square, where the numbers begin and end, viz. 1 and 79, it extends to Weymouth-st. about 1 of a mile in length.

Harley-Street (Upper),—the N. con-

tinuation of the last described, extending from Weymouth-st. to the fields.

Harleyford-Place, Kennington,-on the W. side the Clapham-road, op. Kennington-common, a few doors on the R. south from the Horns.

Harleyford-Street, Harleyford-Place, Kennington-Road, --- the second on the R. from the Horns towards Clapham, it extends to the Oval.

Harlow-Place, Mile-End-Road,--the second on the R. about fifteen doors below the turnpike, extend-

ing to Grove-place.

Harod's Place or Alley, Wellclose-Square, -at the S. W. corner leading to Well-street, Parsons-street, and Upper East-Smithfield.

Harp-Alley, Fleet-Market,-at 82, about sixteen doors on the L. from Fleet-street, it extends to 14,

Shoe-lane.

Harp - Court. Black - Horse - Alley, Fleet-Street,—at the N. end from 98, Fleet-street, it also communicates with Fleet-market at 90.

Harp-Court, Grub-Street, Cripplegate,—about six doors on the R. north from 97, Fore-st. or the last on the L. from 15, Chiswell-st.

Harp-Lane, Lower-Thames-Street, at 77, the sixth on the L. about of a mile from London-bridge, it extends to 19, Great Tower-st.

Harpur's Fields, Edgware-Road,nearly op. King-street, about \frac{1}{3} of a mile on the L. from Tyburn

turnpike.

Harpur's Mews, East-Street, Red-Lion-Square,—at 13, about three doors on the L. from Lamb's Conduit-street, it leads to 42, Theobald's road.

Harpur - Street, Theobald's Road, Red-Lion-Square, -at 47, about nine doors on the R. from Red-Lion-st. it extends to 7, East-st.

Harpur's Walk, High-Street, Lambeth, - the second on the R. about twenty leads to Fore-st. and the Thames.

Harrel's Row, Green-Bank, St. George's in the East,—the second on the L. from Wapping-church, towards Gravel-lane, it leads to Knight's court and Tench-st.

Harriot's Place, Fashion-Street, Spitalfields,-at 56, about eight or nine doors E. from Rose-lane, or the fourth on the R. from 194,

Brick-lane.

Harris's Buildings, Whitechapel -Road, -- at 132, about 1 of a mile on the L. below Whitechapelchurch, nearly op. the Londonhospital.

Harris's Court, Ratcliffe-Highway, -at 122, op. Old Gravel-lane, or a few doors on the L. east from

St. George's church.

Harris's Place, Oxford-Street,-at 364, about 4 of a mile on the L. from St. Giles's, between Polandstreet and the Pantheon.

Harris's Place, White-Bear-Gardens, Hackney-road,—is a few yards N. from Harris's-row. See Harris's row.

Harris's Row, White-Bear-Gardens, Hackney-Road, the first on the R. from the N. end of Union-walk, Union-street.

Harrison's Wharf, St. Catherine's-Street,—between Allen's and Davis's, a few doors E. from St. Catherine's stairs, about  $\frac{5}{8}$  of a mile below London-bridge.

Harrow-Alley, White-Street, Cutler-Street, Houndsditch,—the second on the L. a few doors from Cutlerst. entering by 114, Houndsditch, it leads to that part of Petticoatlane which is nearly op. Wentworth-street.

Harrow - Alley, Aldgate - High -Street,-about-eighteen doors on the R. below the Minories, it leads to Little Somerset-st. and Mansel-

st. Goodman's fields.

twenty doors from the church, it | Harrow-Court, St. Peter's-Hill. Doctors-Commons, -about six doors on the L. from 216, Upper Thames-st. or a few doors on the R. from 4, Little Knight-riderst. Doctors-commons.

Harrow-Court, Harrow-Street, Mint-Street, Borough, --- about the middle of the S. side, or N. end of Vine court, from 115, Black-

man-street.

Harrow-Lane, Poplar. See King's

Harrow - Road, Paddington, --- on the L. about 5 of a mile from Tyburn turnpike along the Edgware-road.

Harrow'-Street, Mint'-Street, rough,-the second on the L. about twenty doors from 156, High-st. or from op. St. George's-church, it extends to Lant-st.

Harrow-Street (Little), Mint-Street, Borough,—the first on the R. from 156, High-st. leading into Birdcage-alley and Redcross-st.

Harts-Lane, Bethnal-Green-Road, the first on the L. a few doors below the turnpike, near \frac{1}{2} a mile from 65, Shoreditch.

Harts-Row, Marsh-Wall, Poplar, or Isle of Dogs,-is near a mile below the entrance to the West-India docks by the side of the river, about 4 of a mile E. of the King's arms.

Hart-Street, Duke-Street, Grosvenor-Square,—the first on the R. about twelve doors from 276, Oxfordstreet, and near the same distance from the N. E. corner of Grosve-

nor-square.

Hart-Street, Bloomsbury,—the first on the L. in King-street, from 120, High-Holborn, part of it forms the S. side of Bloomsburysquare and it extends to Peter-st.

Hart-Street, Covent-Garden,-the first on the L. in Bow-street, from Great Russell-street, it extends

from

den-theatre to Conduit-court,

Long-acre.

Hart-Street, Wood-Street, Cripplegate,-at 63, op. London-wall, about 4 of a mile on the L. from 122, Cheapside, it extends to Monkwell-st.

Hart-Street, Crutched-Friars,--at 64. Mark-lane, the first on the L. about sixteen doors from 55, Fenchurch-st. it leads towards America-sq. and the Minories.

Hart-Street, Weymouth-Street, Kent-Road,—the second on the R. from Brighton-place, Kent-road, by the Elephant and Castle, it leads to White-hart-court and Crown-row,

Walworth High-road.

Hartley's Wharf, Horselydown,—on the W. side, of Horselydown Old-Stairs, about 4 a mile below London-bridge by the river, entrance by Freeman's lane near the E. end of Tooley-st.

Hartshorn - Court, Moor - Lane, Moorfields,—at 17, the fifth on

the R. from 86, Fore st.

Hartshorn-Court, Leadenhall-Street,at 66, about eight doors on the L. from Aldgate-pump, it leads to 94, Fenchurch-st.

Hartshorn-Court or Street, Golden-Lane, St. Luke's,—the third on the L. about eighteen doors from Old-st. it leads to Cowheel alley and 168, Whitecross-st.

Hartshorn-Wharf, Lower East-Smithfield,-between the Army Victualling-Office and Glasgow-wharf.

Harvey's Buildings, Strand,—at 426, three doors W. from Bedford-st. and about \frac{1}{2} of a mile on the L.

from Charing-cross.

Hasley - Court, Blackman - Street, Borough, -at 101, about six doors S. from Lant-st. or the third on the right  $\frac{1}{8}$  of a mile S. from op. St. George's church, it is also called Nelson's place.

from the N. side of Covent-gar- Hat and Mitre-Court, St. John-Street, Clerkenwell, -at 150, nearly op. Passing-alley, about 3 of a mile on the R. north from 74. West Smithfield.

> Hatch-Row, Broad-Wall, Lambeth,is nearly op. Cross-street, from

Blackfriars-road.

Hatchet-Court, Little Trinity-Lane,at 20, three doors on the R. from 199, Upper Thames-st. it leads to Sugar-loaf-court and Garlickhill.

Hatfield-Place, Westminster-Bridge-Road, St. George's Fields, -is on the W. side the Obelisk, and is the first row of houses on the L. from it towards the Asylum.

Hatfield-Place, Cross-Street, Christ-Church, Surrey,-the third on the R. a few doors from Blackfriarsroad, it leads into Hatfield-st.

Hatfield - Street, Stamford - Street, Christ-Charch, Surrey, ---- the second st. which intersects it from Blackfriars-road, near the bridge, it extends from Upper-ground to Broadwall.

Hatfield-Street, Goswell-Street, St. Luke's,-at 25, under the arch, the third on the L. a few doors S. from Old-st. it leads to Cherrytree-court and Golden-lane.

Hatfield-Yard, Gray's Walk, Lambeth, -at the E. end from Lambethwalk, or at the W. end of East-st.

from op. Walcot-place.

Hatton - Court, Threadneedle -Street,-at 49, about ten doors on the R. from Bishopsgate, two doors E. from the church.

Hatton-Court, Saffron-Hill, -at 139, on the W. side, about twelve doors on the L. from Field-lane, Holborn-bridge, or eight doors on the R. from Charles-street, Hattongarden.

Hatton-Garden, Holborn-Hill,-at 106, the second coach-turning on the R. west from Fleet-market,

here

viz. 1 and 108, it extends to Hatton-wall.

Hatton-Wall, Hatton-Garden, Holborn,—at the N. end, extending from 42, Leather-lane to 76, Saffron-hill.

Hatton-Yard, Hatton-Wall, --- two or three doors on the L. west from 77, Saffron-bill, and five or six doors E. from 57, Hatton-garden, it leads into Kirby-st.

Haughton-Street, Clare-Market,-the second on the R. in Nwcastle-st. from 309, in the Strand, by the New-church, it leads into the said

market.

Haunch of Venison-Yard, Grosvenor-Street, Grosvenor-Square,four doors on the R. from 103, New Bond-st. it leads to 55, South-Molton-st.

Hawkers Office, Somerset - Place, Strand,—the first door on the R. in the square, through the archway, from between 151 and 152, in the Strand.

Hawkins's Court, Miles's Lane, Cannon-Street,—the first on the R. about twelve doors from 19, Cannon-st. and about the same distance on the L. from 131, Up. Thames-st.

Hawkins's Court, Rosemary-Lane,at 82, seven doors W. from White-Lion-st. and about  $\frac{1}{4}$  of a mile on the L. cast from the Minories.

Hawksbury-Place, Lock's Fields, Walworth, -the E. continuation of Salisbury-place, leading towards

Park-place and East-lane.

Hawley and Downe's Wharf, Lower East-Smithfield, -on the W. side of Hermitage-dock, near the hottom of Nightingale-lane, about 4 of a mile below London-bridge.

Hav's Court, Gerrard-Street, Soho,at the E. end by I, extending to King-st. or the continuation of Greek-st. from Soho-square, leading towards Newport-market.

here the numbers begin and end, Hay's Court, White's Yard, Rosemary-Lane,—the first on the L. a few doors from 58, Rosemarylane, or the last on the R. from 97, Upper East-Smithfield.

> Hay-Hill, Berkeley-Street, Berkeley-Square,—four or five doors on the L. from the S. E. corner of the square, or the first on the R. 4 of a mile from 76, Piccadilly, it

extends to Dover-st.

Hay's Lane, Tooley-Street, -nearly op. Dean-st. about \( \frac{1}{6} \) of a mile on the L. from London-bridge, leading to Hay's wharf.

Hay's Mews, Charles-Street, Berkeley-Square,—entrance about five doors on the R. from the S. W.

corner of the said square.

Hay's Row, Pari-Place, Chapel-Street, Lisson-Green, Paddington,—a few yards on the L. from Chapel-street near the Edgware-

Hay's Wharf, Tooley-Street,entrance about 1 of a mile on the L. below London-bridge by Hay's lane.

Haydon - Passage, Mansel - Street, Goodman's Fields,—at 21, about nine doors on the R. from Somerset-st. W hitechapel, it leads to the N. E. corner of Haydon-square.

Haydon-Square, Minories,—the last on the R. in Church-st. from 26, in the Minories, or at the E. end of Haydon-yard.

Haydon-Square (Little), Minories,entrance at the N. side of the last

described.

Havdon-Yard, Minories,-at 40, about the middle of the E. side leading into Paydon-square, from whence there is a passage to Mansel-street.

Haymarket,-extends from the E. end of Piccadilly to Pall-Mall, from whence it is continued by Cockspur-street to Charing-cross. Note, a market for hay is also held

Smithfield, Whitechapel, Stones-

End, Borough, &c.

Havmer - Court, Maid - Lane, Borough, -on the S. side, about 1 of a mile on the L. west from Park-st. nearly op. Rose-alley, Bankside.

Hazlewood-Court, Twisters-Alley, St. Luke's-the first on the L. a few doors from 103, Bunhillrow, leading to Blue-anchoralley.

Heath-Court, Strand,—at 412, nearly op. Adam-st. Adelphi, dof a mile on the L. from

Charing-cross.

Heath-Place, Hackney-Road,-about a mile on the L. from Shoreditchchurch, situate between the turnpike and the Hare public-house.

Heddon-Court, Swallow-Street, Piccadilly,-at 131, the fourth on the L. about \frac{1}{2} of a mile from 41, Piccadilly, it leads into Heddon-st.

Heddon - Street, Leicester - Street, Swallow-Street,-three or four doors on the R. from 139, Swallow-st. it leads to Heddon-court, and 131. Swallow-st.

Hedger's Court. Webber-Row, St. George's Fields,—the first on the L. from behind the Magdalenhospital, and near the Jolly Miller

public-house.

St. Helena, Lower-Road to Deptford,-about 3 of a mile on the R. south from China hall, i of a mile W. from the Halfway-house and 24 miles from London-bridge.

St. Helen's (Great), Bishopsgate. Street,—at 35, Bishop gate-within under the arch, about fifteen doors N. from the City of London Tavern, it leads to 61, St. Mary-Axe.

St. Helen's (Little) or St. Helen's Place, Bishopsgate-Street, --- the first on the L. a few doors N. from Great St. Helen's.

held at several other places, viz. St. Helen's - Chambers, Great St. Helen's, Bishopsgate-Within, -behind the houses which form the E. side, entrance by 33.

> St. Helen's Church,—is nearly in the centre of Great St. Helen's, entrance by 35, Bishopsgate-st.

within.

Helmet-Court, Strand,—at 337, opposite Somerset-house, about 👍 of a mile on the R. from Temple-

Helmet-Court, Helmet-Row, Old-Street, St. Luke's,-the first on the L. from Old-st. on the N. side

St. Luke's church.

Helmet Court, London-Wall,-at 25, on the S. side, about six doors E. from Basinghall-st. and near the same distance W. from Coleman-st.

Helmet - Court, Upper Thames-Street,-at 230, three doors E. from Addle-hill, about 1/4 of a mile on the L. from Blackfriarsbridge.

Helmet-Court, Wormwood-Street, Bishopsgate,-at 13, about seven doors on the L. from 65, Bishops-

gate, near the church.

Helmet-Court, Butcher-Row, Upper East Smithfield,—at 31, a few the R. from Upper doors on East-Smithfield, leading to Great Garden-street and St. Catherine's lane.

Helmet - Row, Old - Street, St. Luke's,-at 97, on the W. side the church, and nearly op. Whitecross-st. it extends to Wenlock-st.

Hemlock - - Court, Carey - Street, Chancery-Lane,—at 12, the third on the 1. about fifteen doors from 99, Chancery-lane, it leads to Ship-yard and the Strand.

Hemming's Row, St. Martin's Lane, Charing-Cross,—at 119, the first coach-turning on the L. from Charing-cross, it extends to Castle-

st. Leicester-square.

Hemus-

Hemus-Place or Terrace, Chelsea, is situate between the Hospital and the King's road, on the E. side Smith-st.

Hen and Chickens-Court, Fleet-St.— 184, between St. Dunstan's church and Fetter-lane, near \(\frac{1}{4}\) of a mile on the R. from Fleet-market.

Heneage or Innage-Lane, Duke's Place, Aldgate,—the third on the R. in Creechurch-lane from 87, Leadenhall-st. it extends to op. 17, Bevis-marks.

Henrietta-Mews, Henrietta-Street, Brunswick - Square,—at the E. end of it by the Foundling-hospital

burying-ground.

Henrietta-Passage, Henrietta-Street, Cavendish-Square,—at 22, about five doors on the L. from the S. W. corner of the square near Oxford-

chapel.

Henrietta-Street, Cavendish-Square, at the S. W. corner, extending to Marybone-lane or the first N. parallel to part of Oxford-st. say from 131 to 156.

Henrietta-St. Manchester-Square, the first N. parallel to part of Oxford-st. say from 161 to 171, or the third on the L. in Duke-st.

from the square.

Henrietta-Street, Covent-Garden, the W. continuation of the S. side of the market, extending to 34, Bedford-st.

Henrietta-Street, Brunswick-Square, the first on both the R. and the L. in Hunter-st. from the N. W. corner of the said square.

Henrietta-Street, Hackney-Road, on the S. side, nearly op. Great Cambridge - street, about  $\frac{1}{2}$  a mile on the R. from Shoreditchchurch.

Henry-Court or Passage, Henry-Street, Hampstead-Road,—the second on the R. in Henry-st. from the Hampstead-road, it leads into Little Brook-st. Henry-Place, Castle-Lane, Westminster,—the first on the R. in the said lane, from the Stag or Elliott's brewery towards Jamesstreet.

Henry - Place, Monmouth - Place, Walworth - Common,—near the S. end of Surrey-square from the Kent-road, it leads to Phillips's

buildings.

Henry-Street, Hampstead-Road, the second on the L. a few doors from Tottenham-court or from the New-road, leading to Brookst. and Fitzroy-place.

Henry-Street, Gray's-Inn-Lane,—
about  $\frac{2}{8}$  of a mile on the L. from
Middle-row, Helborn, or the first
S. from Great Guilford-st. it ex-

tends to Robert-st.

Henry-Street, Pentonville,—the first N. parallel to part of the High-street or road, say from op. the New-river-reservoir to the chapel, it extends from White-Lion-st. to Rodney-st.

Henry - Street, Old - Street, St. Luke's,—at 80, the second on the R. west from St. Luke's hospital, it extends to Old - street-

square.

Heralds - College, Doctors - Commons,—at 15, Bennet's hill, sixteen doors on the L. from 15, St. Paul's - church - yard, along Paul's chain, it extends to St. Peter's hill.

Herbert's Passage, Strand,—the first S. parallel to part of it, say from 89 to 103, nearly op. Southamp-

ton-st. Covent-garden.

Hercules-Buildings, Lambeth,—the S. side of the broad-turning, nearly op. the Asylum, about \(\frac{3}{3}\) of a mile on the R. from Westminsterbridge, it leads towards Lambeth-church.

Hercules Coach-Office, Leadenhall-Street,—at 119, nearly op. Limest, and the East-India-house.

Hercules-

Hercules Tavern and Coffee House, 4 at 79, Old Broad-street, near Threadneedle-st. about ten doors on the L. from the N. side of the Royal-Exchange.

Hereford-Street, Park-Street, Grosvenor-Square,—at 53, the first on the R. from 248, Oxford-st. leading towards Hyde-park.

Hermes-Street, Pentonville,—the third on the R. in the High-street or road from Islington, and nearly op. the New-river-reservoir.

Hermitage – Bridge, Hermitage-Dock,—about \( \frac{1}{3} \) of a mile below the Tower, and near \( \frac{7}{8} \) of a mile from London-bridge by the side of the Thames, it leads from St. Catherine's st. to Wapping,

Hermitage Dock,—divides St. Catherine's street and the parish of Aldgate, from Wapping. See

the last article.

Hermitage-Stairs, Wapping,—op. 14, Wapping-st. a few yards on the R. below Hermitage-bridge, facing Mill-stairs, St. Saviour's

dock, Southwark.

Hermitage-Street (Great),—the first N. parallel to part of Wapping-st. say from number 15 to 72, commencing on the E. side Hermitage-bridge, and extends to the London-docks.

Hermitage-Street (Little),—at 11, Wapping-st. the first on the Lebelow Hermitage-bridge, extending to Great Hermitage-st.

Hermitage-Yard, Hermitage-Street. Wapping,—the continuation of Little Hermitage-st. from 14, Wapping-st. leading to Redmaid's lare by the side of the Londondock.

Hern's Euildings, Upper East-Smith field, is cp. 98, about % of a mile on the U. from Little Tower-hill.

Hern's Court, Dock-Street, Upper East Smithfield,—the first on the L. a few doors from 88, Upper East-Smithfield, or a few doors on the R. from 68, Rosemary-lane.

Hertford-Row, near Pentonville,—
op. the S. end of Weston-st.
and Hamilton-place, about <sup>3</sup>/<sub>4</sub> of
a mile on the L. from Clerkenwell-green towards Battle-bridge
and Sommers-town.

Hertford-Street, Fitzroy, Square,—is parallel to the E. side, or is the first on the R. in London-st. about eight doors from 108, Tottenham-

court-road.

Hertford-Street, Mayfair,—the continuation of Chapel-st. from 35, Curzon-st. or the third on the R. in Park-lane from Piccadilly.

Hertford-Street, Skinner-Street, Sommers-Town,—about six doors on the L. from the Brill public-house, or twenty doors on the R. from 15, Judd's Place East.

Hewet's Court, Strand,—at 461, about  $\frac{1}{8}$  of a mile on the L. from Charing-cross, it leads to Churchlane and St. Martin's-church-yard.

Hickman's-Folly, Dock-Head, Bermondsey,—the E. continuation of Dock-head, extending from Millst. to George's row.

Hickman's Rents, Russell-Street, Bermondsey. See Hillman's Rents.

High-Row, Knightsbridge,—on the N. side the High-road, about  $\frac{3}{8}$  of a mile on the R. from Hyde-park-corner towards the barracks.

High-Street, Marybone,—the continuation of Thayer-st. on the E. side of Manchester-sq. or the N. end of Marybone-Iane, from 158, Oxford-st. it extends to the New Road.

High-Street, St. Giles's, -the W. continuation of Broad-st. commencing by the church and extending to Oxford-st. and Tottenham-court-road.

High-Street, Islington,—commences at the Angel-inn, and extends towards the church.

High,

High-Street, Mile-End New-Town,the continuation of Great Gardenstreet, entering by 50, Whitechapel-road, leading to Well-st. and Spitalfields.

High-Street, Stepney,—on the W. side the church-yard, extending from the Ship public - house

towards the Green.

High-Street, Lambeth,—the second E. parallel to the Thames, extending from op. the church, to Broad-st.

High-Street, Borough,—commences at London-bridge where the numbers begin and end, viz. 1 and 325, and extends to St. George's church, near 1 a mile in length, from whence it is continued by Blackman-st.

High-Street, Newington,—on the E. side the High-road, commencing op, the church, and extending to the Horse and Groom, opposite

Kennington-lane.

High-Timber-Street, Upper Thames-Street,—is parallel to part of the S. side of it, say from 40 to 51, it extends from Broken-wharf to Brook's wharf.

Higlers - Lane, Lambeth - Marsh or New-Cut,—the second on the L. near 1 of a mile from Surreychapel, it leads to Webber-st.

Highers-Lane or Friar-Street, Blackfriars-Road,—the third on the L. from Surrey-chapel towards the Obelisk, about I a mile from the bridge, it leads to Great Suffolkstreet.

Hill's Alms-Houses, Westminster.

See Emery-Hill's.

Hill's Buildings, Ebury-Place, Pimlico,—a few doors on the R. from Kemp's row, op. Ranelagh-walk, about 2 of a mile from Buckingham-gate.

Hill-Court, Hill-Street, Finsbury-Square,—the first on the L. about two or three doors from Paul-st. or a few doors on the R. from 10. Windmill-st.

Hill-Court, Shoreditch High-Street,at 51, about 1 a mile on the R. from Bishopsgate-church and near ! of a mile on the L. from Shoreditch-church.

Hill-Mews, Hill-Street, Berkeley-Square,—at 35, a few yards on the L. from the W. side the square, extending to 6, Charles-st.

Hill-Street, Berkeley-Square,-at the middle of the W. side, leading to 9, South Audley-st. to Dean-st.

and Park-Lane.

Hill-Street, Finsbury-Square, --- the second parallel to the N. side, extending from Paul-st. to 10, Windmill-st.

Hill-Street, Little Tower-Hill,-that part of the E. side of the said hill which extends from the Minories to Victualling-office-square by the

New-Mint.

Hilliard's Court, Old Gravel-Lanc, St. George's in the East,—at 15, the second on the R. from 157, Wapping st. two doors S. from King-st.

Hillman's Rents, Russell-Street, Permondsey,—the first on the R. from Dock-head, or about \(\frac{1}{2}\) of a mile on the L. from 90, Bermond-

Hind-Court, Fleet-Street,—at 147, about  $\frac{1}{8}$  of a mile on the R. from Fleet-market, it leads to Goughsquare and New-st, Fetter-lane.

Hind-Court, Noble-Street, Falcon-Square, -at 19, two or three doorson the L. from the said square, or about 4 of a mile on the R. from 117, Cheapside along Foster-lane.

Hind-Mews, Hind-Street, Manchester-Square,—the first S. parallel to and about four doors from it, or at 61. Marybone-lane.

Hind-Street, Manchester-Square, extends from the E. side to Bentinck-st. or is the third on the L.

- Q

s of a mile from 158, Oxford-st.

along Marybone-lane.

Hinton's Alms - Houses, Plough-Alley, Barbican,—a few yards on the R. from nearly op. Redcross-st.

Hobson's Place, Pleasant - Row, Mile-End New-Town,—-about the middle of the S. side, and is between Lombard-st. and Dean-

street.

Hodge's Buildings, Ratcliffe-Row, St. Luke's—about the middle of the S. side, viz. between Pittman's buildings and Bath-st. by the City-road.

City-road.

Hodge's or Hodson's Court, Ratcliffe-Row, St. Luke's,—the first on the R. a few doors E. from Orchardst. and nearly op. George's Row

from the City-road.

Hodge's Court, Denmark-Street, St. George's in the East,—the first on the R. a few doors from 153, Ratcliffe-Highway towards Backlane or New-road.

Hodge's Place, Gill-Street, Limehouse,—the E. side of the said

street. See Gill-st.

Hodgson's or Hodson's Buildings, Arnold-Place, Walworth,—nearly op. Hanover-st. from Walworth High-st. or road.

Hodgson's or Hudson's Court, Strand,—at 481, op. Northumberland-st. a few doors on the

L. from Charing-cross.

Hodgson's Place, Lock's Fields, Walworth,—a few houses on the W. side the Obelisk, between Salisbury-place and Paragon-place.

Hodgson - Street, Francis - Street, Walworth,—the first on the R. from op. Newington-church, or it is nearly op. Hanover-st. from Walworth High-st. or road.

Hog-Lane, Shoreditch. See Worship-

Street.

Hog-Yard, White's Yard, Rosemary-lane,—a few doors on the L. Ifrom 58, Rosemary-lane, and near the same distance from 97, Upper East-Smithfield.

Hog-Yard, Castle-Lane, Borough, the first on the R. about three doors from Castle-st. towards Maid-lane and Bankside.

Holborn, Bars, Holborn,—the boundary of the city, by Middle-row,

op. Gray's-inn-lane.

Holborn-Bridge, Fleet-Market,—at the N. end, the space between Snow-hill and Holborn-hill.

Holborn-Court, Gray's Inn,—entrance by 20, High-holborn, under the arch, being that number of houses W. of Gray's-inn-lane, it leads to Gray's-inn-square and Bedford-row.

Holborn-Hill,—at the N. end of Fleet-market, extending to Middle-row and within three doors of Gray's-inn-lane, where the numbers begin and end, viz. 1 and 149, it is about ¼ of a mile in

length.

Holborn (High),—the W. continuation of the last described, extending from Middle-row, where the numbers begin and end, viz. 1 and 320, to Drury-lane and Broad-st. St. Giles's, about \( \frac{2}{3} \) of a mile in length.

Holbrook - Buildings, 'Tottenham-Court-Road,—at 127, about & of a mile on the L. from Oxford-st.

it leads/to Fitzroy-market.

Holbrook-Court, Holbrook-Ruildings, Tottenham-Court-Road, the first on the R. three doors from 127, Tottenham - courtroad.

Holden's Yard, Crown-Street, Soho, or St. Giles's,—a few yards on the L. from Oxford-st. or from Tottenham-court-road, towards Denmark-street.

Holding's Rents, Rotherhithe-St.—
on the W. side the Surrey-canaldock, '3 of a mile on the R. below
the church.

Hole

Hole in the Wall-Court, 60, Fleet-Street. See St. Dunstan's Court.

Hole in the Wall-Passage or Alley, Baldwin's Gardens, Leather-Lane, at 21, about twelve doors on the L. from 77, Leather-lane, it leads to Dorrington-st.

Holland-Street Christ-Church, or Blackfriars-Road,—the second on the L. a few yards from the bridge, leading to Gravel-lane, or

to Bankside.

Hollen - Street, Wardour - Street, Soho,—about nine doors on the L. from 382, Oxford-st. extending to Great Chapel-st. and leading towards Soho-square.

Holles-Street, Cavendish-Square, at 123, Oxford-st. about \(\frac{5}{6}\) of a mile on the R. from St. Giles's, it extends to the S. side of the said

square.

Holles-Street, Stanhope-Street, Clare-Market,—at 58, the third on the R. from the New-church in the Strand along Newcastle-st. it leads to the W. side of the said market.

Holliday-Yard, Creed-Lane, Doctors-Commons,—the first on the R. a few yards from 14, Ludgatest. by St. Paul's-church-yard.

Hollow - Place or the Hollow, Mitchell-Street, St. Luke's,—on the W. side of Helmet-row, by St.

Luke's church.

Holloway-Street (Great), Mile-End Old-Town, Stepney,—the second on the L. in Union-st. from 281, Whitechapel - road, it is a few doors S. of Sion-chapel and extends to Mulberry-st.

Holloway-Street (Little), Mile-End Old-Town,—the E. continuation of the last described, it extends from Mulberry-st, to Plumbers-

row.

Holyfield - Row, Elizabeth - Place, Lambeth,—is op. 28, about ½ of a mile on the L. from Kennington - cross towards Lambeth Workhouse.

Holywell-Lane, Shoreditch High-Street,—at 194, near the turnpike, about \( \frac{1}{2} \) of a mile on the R. south from the church, it extends to the Curtain-road.

Holywell-Mount, Shoreditch,-there is no particular pile of buildings distinguished by this name, but the neighbourhood around Chapel-st. and Holywell-row is still called so.

Holywell - Row, Worship - Street, Shoreditch,—the second coachturning on the R. from Shoreditch, or the first on the L. from Paulst, it leads to Chapel-st, and the Curtain-road.

Holywell-Street, Shoreditch,—a part of the High-st. particularly on the W. side, is distinguished by this name, say from numbers 194 to

219.

Holywell - Street, Strand,—on the W. side, of St. Clement's church, about  $\frac{1}{8}$  of a mile from Templebar, extending to Newcastle-st. by the New-church.

Homer - Place, Winchester - Row, Edgware-Road,— the continuation of the said row, towards Lisson-green and the Yorkshire-

stingo.

Homer - Row, Winchester - Row, Edgware-Road,—the first on the R. about ½ of a mile from the Edgware-road towards the Yorkshire-stingo, it extends to Upper Durweston-st.

Homer-Street, Homer-Place, Marybone,—the first E. parallel to the last described, near the Yorkshire-

stingo.

Honduras - Street, Old - Street, St. Luke's,—at 23, the fourth on the R. twenty-three doors from Goswell-st. it leads into Baltic-st. and Golden-Lane.

Honduras - Wharf, Willow - Street, Bankside,—on the E. side the Falcon Falcon Glass-house, about  $\frac{1}{8}$  of a mile below Blackfriars-bridge.

Honey-Lane, Clicapside,—at 110, op. Bow-church, extending to Honey-lane-market.

Fromey-rane-market.

Honey-Lane-Market, Cheapside, the first on the R. in Milk-street from 116, Cheapside. See the last article.

Honeysuckle - Court, Moor - Lane, Moorfields,—the first on the L. about seven or eight doors from 87, Fore-street, it leads to Grubstreet.

Hood's Place, Paradise-Row, St. Paneras,—at the back or N. W. side the Small-pox hospital, Battle-bridge, near Sommers-town.

Hook's Gardens or Buildings. Silver-Street, Canterbury-Square, Tooley-Street.—the first on the L. a few doors from under the arch, on the W. side of the said square.

Hooper's Court, Queen's Buildings, Brompton High-Road,—the first on the L. a few doors from Knightsbridge, it leads to North-

st. and Sloane-st.

Hooper's Court or Street, Great Sutton-Street, Clerkenwell,—the first on the R. a few doors from 128, Goswell-st. it extends to Little Sutton-st.

Hooper's Court, Pleasant - Row, Mile-End New-Town,—near the middle of the S. side, about six doors W. from Dean-st. and near the same distance E. from Lombard-st.

Hooper's Court, Upper East-Smithfield,—at 28, the second on the L. a few doors from Tower-hill, or a few doors on the R. from

Butcher-Row.

Hooper's Court or Square, Goodman's Fields, —at 82, I emon-st. op. Prescott-st. leading into Lambethst. and Rupert-st.

Hooper - Street, Apollo - Gardens, Westmin ter-Bridge-Road, Lambeth,—near ½ a mile on the L<sub>d</sub> from Westminster - bridge, is nearly op. the Asylum, and leads into Gloucester-st.

Hope Coach-Office, Charing-Cross,nearly op. the gate of the King's Mews, two doors W. from the

Phœnix Fire-office.

Hope-Court, Angel-Street, Broadwall, Christ-Church or Lambeth, the first on the L. a few doors from Charlotte-st. nearly op. the

Mitre public-house.

Hope-Gardens, St. Martin's Lane, Charing-Cross,—at 50, about \$\frac{1}{5}\$ of a mile on the R. from Charing-cross and eight doors S. from New-st. it extends to 20, Bedford-bury.

Hope Insurance - Office, Ludgate-Hill,—ten doors on the R. from New Bridge-st. or from Fleetmarket towards St. Paul's-church-

yard.

Hope-Place, Whitechapel-Road, at 131, nearly op. the Londonhospital, leading to Ducking-

pond-row.

Hope-Street, Quaker-Street, Spitalfields,—the second on the R. a few doors from 173, Brick-lane, N. side Hanbury's brewery, or the second on the L. from 29, Wheeler-st.

Hope-Town, Bethnal-Green-Road, on the N. side, a few doors W. of the turnpike, near ½ a mile on the L. from 65, Shoreditch.

Hopkins-Street, Broad-Street, Carnaby-Market,—at 51, four doors on the L. from 81, Berwick-st. it extends to Peter-st.

Hopton's Alms - Houses, Green-Walk, Chri-t - Church,—a few doors on the L. from Holland-st. or op. Cumberland-st. from 67, John-st.

Hore's Wharf, Wapping,—on the E. side of Hermitage-stairs, near a mile below London-bridge, and

nearly

nearly op. Mill-stairs, Dock-head, 1 or Bermondsey-wall.

Horham's Court, Ratcliffe-Square, Ratcliffe, -at the back of the S. E. corner of the said square, by Paradise-court.

Horn-Alley, Liquor - Pond - Street, Leather-Lane, Holborn,-at 30, the first on the R. a few doors from the N. end of Leather-lane. extending to Tothill-st.

Horn-Alley, Aldersgate-Street,—at 43, four doors S. from Jewin-st. about \( \frac{1}{4} \) of a mile on the R. from 66, Newgate-st. along St. Martin's-le-Grand.

Horn-Brewery, Lambeth-Marsh,entrance by the third on the R. about 1 of a mile from Surrey-

chapel.

Horn-Court, Shoreditch,-on the N. side the church, facing Shoreditch High st. between the commencement of the Kingsland and

Hackney roads.

Horse-Row, King-Street, Borough,behind 59, about fourteen doors on the R. from 109, Borough High-st. leading to Chapman's Buildings and King-st. again.

Horse and Dolphin-Yard, Macclesfield-Street, Soho, about the middle of the E. side, viz. between King-st. and Gerrard-st.

Hor: e-Ferry- Rotherhithe-Street,at 118, about  $\frac{3}{4}$  of a mile below the church and 21 miles from London-bridge by the line of the river, op. Mr. Turner's-wharf, Narrow-st. Limehouse.

Horse Ferry-Road, Millbank-Street, Westminster,—the fifth on the R. about \frac{1}{2} of a mile from the Abbey, extending from the Thames to Great Peter-st. or to Struttonground, near 1/2 a mile in length.

Horse and Groom-Yard, Holborn-Hill,—at 129, nearly op. Fetterlane, about & of a mile on the R.

from Fleet-market,

Horse and Groom-Yard, Wood-Westminster,-two or three doors on the L. from 63, Millbank-st. it leads to Church-st.

Horse and Groom-Yard, Chiswell-Street,—at 30, about twenty doors on the L. from the S. W.

corner of Finsbury-square.

Horse and Groom-Yard, Curtain-Road, Shoreditch,—a few doors on the R. from Worship-st. or on the L. from Holywell-lane.

Horse and Groom-Yard, Newington High-Street or Road,—about i of a mile on the L. south from the church, nearly op. the Plough and Harrow, and Kennington-lane.

Horse-Guards, Whitehall,-about & of a mile on the R. from Charingcross towards Westminster-abbey, entering to St. James's park.

Horse - Shoe - Alley, York - Street, Westminster, -the second on the R. a few doors from James-st. it leads to Little Chapel-st. by the Blue-coat-school.

Horse-Shoe-Alley, Old-Street, St. Luke's,—at 99, three doors W. from the church, it is also called

Anchor-alley.

Horse-Shoe-Alley, Petticoat-Lane, Whitechapel,—the sixth on the R. about thirty-two doors from 41, Aldgate High-st. leading to Goulston-square.

Horse - Shoe - Alley, Bankside, Southwark,—the first on the L. about fourteen doors from Clinkst. or from Bank-end, it leads

into Maid-lane.

Horse-Shoe-Alley-Stairs,—the N end of the said alley, about 1 of a mile above London bridge, and opposite Three-crane-stairs, Upper -Thames-st.

Horse-Shoe-Alley, Wilson-Street, Finsbury,—the second on the R. about twelve doors from the N. side of Moorfields, leading into Mulberry-court and Long-alley.

 $\mathbf{Z}$ HorseHorse-Shoe-Court, St. Clement's Lane, Temple-Bar,—about the middle of the W. side, nearly op. Yeates's-Court from Carey-st. it leads to Clement's inn.

Horse-Shoe-Court, Ludgate-Hill, at 32, about five doors W. from the Old-Bailey and fifteen doors on the L. from Fleet-market.

Horse-Shoe-Inn, Stones - End, Borough,—about  $\frac{5}{6}$  of a mile on the L. from London-bridge, nearly op. the King's Bench.

Horse-Shoe-Inn, Goswell-Street,—at 7, about thirty-seven doors on the

R. from Barbican.

Horse-Shoe-Passage, Newgate-St. at 60, three doors on the R. from Cheapside, it leads to Round-court and St. Martin's-le-Grand.

Horse-Shoe-Yard, Brook-Street, Grosvenor-Square,—at 56, two doors on the L. from 104, New Bond-st.

Horse-Shoe-Yard, James-Street, Grosvenor-Square,—at 42, the first on the R. from 28, Brook-st. or the second on the L. from 287, Oxford-st.

Horse and Trumpet-Yard, Jewry-Street, Aldgate,—at 18, the second on the R. a few doors from John-st. America-square, or from

Crutched-friars.

Horselydown, Southwark. There is no particular pile of buildings distinguished by this name, but the neighbourhood from the E. end of Tooley-st. to Dock-head is called Horselydown.

Horselydown-Lane,—the third coachturning from the E. end of Tooleyst. bearing to the L. it extends to Horselydown Old-stairs.

Horselydown Old-Stairs,—about ½ a mile below London-bridge by the line of the river, and op. Irongate. See the last article.

Horselydown New - Stairs, Shad-Thames,—on the W. side St. Saviour's Dock, near \( \frac{3}{4} \) of \( \text{a} \) mile below London-bridge, op. Parson's stairs, Lower East-Smithfield.

Horselydown-Wharf, Shad-'I hames, a few yards on the L. below King's row, and on the W. side of Georgestairs, about  $\frac{1}{8}$  of a mile from

London-bridge.

Horsemonger - Lane, Stones - End, Borough,—is nearly op. the King's Bench, and is the first on the L. from Blackman-st. towards the Elephant and Castle.

Hosier-Lane, West Smithfield,—at 25, the second on the L. from Newgate-st. it extends to 7, Cow-

lane by Snow-hill.

Houndsditch,—commences at 7, Bishopsgate-without, op. the church, and extends to Aldgatechurch, here the numbers begin and end, viz. 1 and 157.

House of Correction for Middlesex, Coldbath-Fields,—about ¼ of a mile on the L. from Clerkenwell-Green towards Pentonville.

Howard's Court, Risby's Rope-Walk, Limehouse,—about the middle of the N. side, or the second on the L. from Narrow-st. along Tites-alley.

Howard-Place, Hackney-Road,— forms part of the N. side, by the turnpike, Cambridge-heath, about a mile on the L. from Shoreditch-

church.

Howard - Street, Arundel - Street, Strand,—the first on the R. about ten doors from 187, in the Strand, by the Crown and Anchor, it extends to Surrey-st.

Howard's or Howe's Rents, Chigwell-Street, Ratcliffe-Highway,three doors on the R. from 51, Ratcliffe - highway towards the

London-docks.

Howford-Court, Fenchurch-Street, at 148, nearly op. Rood-lane, about twenty-five doors on the L. from Gracechurch-st.

Howland-

Howland-Mews, Howland-Street,
Tottenham-Court-Road,—three
doors on the L. from 94, Totten-

ham court-road.

Howland-Street, Tottenham-Court-Road,—at 94, the first N. from Whitfield's chapel, near ½ a mile on the L. from Oxford-st. it extends to Upper Marybone-st.

Howland-Street (Little), Howland-Street, Tottenham-court-road,-at 52, three doors on the R. from 94, Tottenham-court-road, it extends

to London-st.

Hoxton-Market,—on the N. side of Old - street - road, entrance by Boot-st. five or six doors on the L. in Pitfield-st. from op. Paul-st.

Hoxton-Square, Hoxton, two doors on the L. from that part of Old-street-road, which is op. the Curtain-road, about  $\frac{1}{7}$  of a mile W. from Shoreditch-church.

Hoxton-Town, High-Street or Road, the first W. parallel to Kings-land-road, or the first on the R. in Old-street-road, about  $\frac{1}{9}$  of a mile from Shoreditch-church.

Hudson's-Bay-House, Fenchurch-Street,—entrance between 3 and 4, under the gateway, three doors on the R. from Gracechurch-st.

Hudson's Court, Wheeler-Street, Spitalfields,—at 58, about & of a mile on the L. from Lamb-st. Spital-sq. and nearly op. Quakerst. from 173, Brick-lane.

Hudson's Court, Strand. SeeHodgson. Hudson's Wharf, Upper Thames-Street,—about five doors on the R. from Earl-st. ½ of a mile below

Blackfriars-bridge.

Huggin-Lane, Wood-Street, Cheapside,—at 115, the second on the L. about twenty doors from 122, Cheapside, it extends to 22, Gutter-lane.

Hugging-Lane, Upper Thames-St.at 200, about the middle of the N. side, it extends to 4, Great Trinity-lane, three doors E. from Bread-st. Cheapside.

Hugging - Court, Hugging - Lane, Upper Thames-Street,—about the middle of the E. side, leading to 10, Little Trinity-lane.

Hugh's Court, Newington-Causeway,—about  $\frac{1}{0}$  of a mile on the L. from Stones-end, twelve or fifteen doors from the opening to the Sessions-house towards the Elephant and Castle.

Huish-Court, Water-Lane, Blackfriars,—the first on the R. from Earl-st. by the bridge, it leads to Bristow-street and St. Andrew's

hill.

Hull's Place, St. John's Row, Ratcliffe-Row, St. Luke's,—the second on the L. a few doors from the N. end of Brick-lane, entering by 113, Old-st.

Hull-Street, St. John's Row, Ratcliffe-Row, St. Luke's,—the third on the L. a few doors from the N. end of Brick-lane, entering by

113, Old-st.

Hull's Terrace, Hull-Street, St. John's Row, Ratcliffe-Row, St. Luke's,—at the N. end of it, facing the Market-garden.

Humberston - Street. Commercial-Road, St. George's in the East, the second on the L. from Cannon-street-toad towards Whitechapel, and nearly op. York-st.

Humphrey's Wharf, Limehouse, the first below Limehouse-holestairs, about 2<sup>3</sup>/<sub>4</sub> miles from London-bridge by the line of the river.

Hungerford-Market, Hungerford-Street, Strand,—a few doors on the L. from 20, in the Strand towards the Thames.

Hungerford-Stairs, Strand,—at the bottom of Hungerford-st. from 20, in the Strand, about \( \frac{1}{3} \) of a mile below Westminster-bridge and op. Lambeth-water-works.

Hungerford-Street, Strand,-at 20,

the

the third on the R. being that number of houses from Charingcross, it leads to Hungerfordmarket and stairs.

Hunt's Court, Castle-Street, Leicester-Square,—at 20, three doors S. from Bear-st. or it is op. Cecil-court from 93, St. Martin's lane.

Hunt's Court, Hunt-Street, Spitalfields or Mile-End New-Town, ten doors on the L. from Spicer-st. and near the same distance from Pleasant-row.

Hunt's Court, Queen - Street, Horselydown,—a few doors on the R. from the E. end of Free-school-st.

towards Gainsford-st.

Hunt's Row, Greenland-Dock,—by George-stairs and Dudman's yard, about 6 of a mile below the said dock.

Hunt-Street, Spitalfields or Mile-End New-Town,—the third on the R. in Spicer-st. from 82, Brick-lane, leading to Pleasant-row and Whitechapel.

Hunter - Mews, Henrietta - Street, Brunswick - Square,—the first on the L. a few doors from Hunter-

st. towards Kenton-st.

Hunter's Museum, Portugal-Street, Lincoln's-Inn-Fields,—the stonefronted building which is nearly

op. Carey-st.

Hunter-Street, Brunswick-Square, the N. continuation of the W. side of the said square, extending towards Sommers-town.

Hunter-Street (North),—the N. end

of the last described.

Huntingdon-St. Kingsland-Road, the first street on the L. about <sup>1</sup>/<sub>4</sub> of a mile from Shoreditch-church, ir extends to Hoxton-town.

Hupts-Court, St. Martin's Lane, Charing-Cross,—at 13, the first on the R. thirteen doors from Charing-cross, or four or five doors S. from the church.

Hurle's Buildings, Garlick-Hill,-three

doors on the R. from 190, Upper Thames-st. or about six doors on the L. from Bow-lane, Cheapside,

Hurst's Place or Buildings, New-Street, Kent-Road,—part of the E. side of the said street, nearly op. Rockingham-row.

Husband-Street, New Street, Broad-Street, Carnaby-Market,—at the E. end from 46, Broad-st. it leads to Hopkins-st. Peter-st. and War-

dour-st.

Hyde-Park,—at the W. end of Piccadilly on the R. and of Oxfordst. on the L. it extends to Kensington-gardens.

Hyde-Park-Corner,—the corner which embraces the W. end of Piccadilly and Knightsbridge by

the turnpike.

Hyde-Park, Walworth-Common, the second on the R. in Thurlowpl. from Apollo-buildings, Eastlane.

Hyde-Street, Bloomsbury,—the first on the L. a few yards N. from or behind 144, High Holborn, it extends from Lyon-st, to Bow-st. op. Drury-lane.

Hylord's Court, Crutched-Friars, at 46, op. Savage-gardens from Tower-hill, and about  $\frac{1}{3}$  of a mile on the L. from 64, Mark-lane.

## J

JACKSON'S BUILDINGS, Paul's Alley, Redcross-Street, Cripplegate,—the first on the L. from 13, Redcross-st.towards Harecourt and 62, Aldersgate-st.

Jackson's Buildings, Vine-Yard,
'Tooley-Street,—the second on
the R. a few doors from 110,

Tooley-st.

Jackson's Court, Curriers-Row, Blackfriars,—about three doors on the R. from Bristow-st. by St. Andrew's hill.

Jackson's

Jackson's Island, Willow-Walk, Bermondsey,—about six houses on the S. side, over the ditch, near \frac{1}{9} of a mile on the R. from Page's walk.

Jackson's Place, Long-Alley, Moorfields,—about eleven doors on the L. from 29, Sun-street, towards

Moorfields.

Jackson's Wharf, Horselydown, is nearly op. King's row, about 5 of a mile below London-bridge.

Jacob's Court, Turnmill - Street, Clerkenwell,—the tirst on the L. a few doors from Cow-cross.

Jacob's Mews, Charles-Street, Manchester-Square,—on the E. side of the Chapel by Spanish-place, from the N. E. corner of the said square.

Jacob - Street, Dock-Head, Bermondsey,—the second S. parallel to the Thames, or about twentysix doors on the R. in Mill-st.

from Dock-head.

Jacob's Well's Court, Barbican,—at 20, about the middle of the S. side,

leading to Paul's alley.

Jamaica-Coffee-House, St. Michael's Alley,—adjoins the church, a few yards on the L. from 13, Cornhill.

Jamaica-Level, Bermondsey,—is a few houses situate E. from the Blue-anchor, but near it, and about ½ a mile from Fort-place towards the Mill-pond.

Jamaica-Place, Commercial-Road, Limehouse,—is situate between Gill-st. and Rich-st. a few doors from the church towards the West-

India docks.

Jamaica-Place East, Limehouse, extends from the last described to

Gun-lane.

Jamaica-Place or Street, Borough-Road, St. George's Fields,—the second on the L. a few doors from the Obelisk towards the King's Bench.

Jamaica-Row, Bermondsey,—the E.

continuation of Parker's row, Prospect-row, and Printers-place, it commences near the Gregorianarms and extends to Mill-pond-st.

Jamaica New - Wharf, Upper - Ground, Christ - Church,—between Lukin's iron foundry and Bull-stairs, about \(\frac{1}{8}\) of a mile above Blackfriars-bridge.

St. James's Buildings, Rosamond-Street, Clerkenwell,—at 51, about five doors on the R. from Corpo-

ration-row, St. John-st.

St. James's Chapel, Hampstead -Road,—about & of a mile on the R. from Tottenham-court-road.

St. James's Chapel, Clerkenwell, on the N. side the High-st. or road, about  $\frac{3}{6}$  of a mile on the R. from Islington.

St. James's Chronicle Newspaper-Office,—the first door on the R. in Union-st. from 36, New Bridge-

st. Blackfriars.

St. James's Church, Piccadilly,—behind 200, about to f a mile on the L. from the Haymarket.

St. James's Church, Clerkenwell, on the N. side of Clerkenwell-

green

St. James's Church, Garlick-Hill, — behind 190, Upper Thames-st, and about \( \frac{1}{5} \) of a mile on the L. from 59, Cheapside, along Bowlane.

St. James's Church, Little Duke's Place, Aldgate,—about five doors on the R. from 32, Aldgate, along

Mitre-court.

James - Court, James - Street, St., Luke's,—about three doors on the L. from 38, Featherstone-st. and eleven doors on the R. from Old-st.

St. James's Court, Duke's Place, Aldgate,—on the W. side of Heneage-lane, or the fourth on the R. along Creechurch-lane from 87, Leadenhall-st.

James - Court, James - Street, St. George's in the East,—on the S.

side,

Cannon-st. road.

James Court, Union - Street, St. George's Fields,-the second on the L. a few doors from Prospectplace, towards the London-rd.

James - Court, Golden - Lane, St. Luke's, -at 103, three doors N. from Cherry-tree-court, and near the same distance from Old-st.

St. James's Infirmary, Poland-Street, Oxford-Street,—entrance between 48 and 49, about seventeen doors on the R. from 365, Oxford-st.

St. James's Market, St. James's,the W. end of Norris-st. from 56, Haymarket, or N. end of St. Alban's st. from 3, Pall-Mall.

St. James's Palace,—the W. end of Pall-Mall, on the L. about \(\frac{1}{3}\) of a mile from the Haymarket, or the S. end of St. James's st. near \( \frac{1}{4} \) of a mile from 163, Piccadilly.

St. James's Park,—situate between Charing-cross and Buckinghamgate, about 5 of a mile in length and 3 in breadth.

St. James's Place, St. James's Street, at 66, the third on the R. from 162, Piccadilly, and about nineteen doors

on the L. from the Palace. St. James's Place, Clerkenwell-Green,-on the E. side of the church, leading from Aylesburyst. towards the New-Prison, Rosa-

James's-Place, Hackney-Road,forms part of the S. side, nearly op. Thurlow-place, about ½ of a mile on the R. from Shoreditch-church, extending to Durham-place.

mond-st. and Spa-fields.

James - Piace, Silver - Street, Old Gravel-lane, St. George's in the East,—the second on the R. a few doors from King-st. and nearly op. Raine's hospital.

James-Place, Salisbury-Street, Bermondsey,—the first on the L. a few yards from the Admiral Hawk public-house, Jamaica-row.

side, a few doors on the L. from I James's Rents, Kingsland-Road.the first on the R. a few doors from Shoreditch-church.

> St. James's Rew, Great Suffolk-Street, Mint,-the continuation of it (entering by 80, Blackmanst.) to Gravel-lane.

> St. James's Square, St. James's, --the third on the R. twenty-nine doors from the Haymarket, along Pall-Mail, it is also nearly S. from St. James's church, from which there is a way to it, entrance by 200, Piccadilly.

James-Street, Westminster, --- commences at Buckingham-gare, and leads by the side of the park to York-st. on the I., and Little Chapel-st. on the R.

St. James's Street, St. James's,—at 163, Piccadilly,—the third st. on the L. about \frac{1}{3} of a mile from the Haymarket, it extends to the Palace.

St. James's Street (Little), St. James's Street,—about eleven doors on the L. from the Palace towards Piccadilly.

James-Street, Haymarket,-at 17, about the middle of the E. side, two doors from the theatre, it extends to Whitcomb-st.

James-Street, Grosvenor-Square,-at 29, Brook-st. five doors on the L. from the N. E. corner of the said square, it extends to 287, Oxford-sr.

James-Street, Manchester-Square,at 163, Oxford-st. op. the last described, it extends to Hinde-Mews, near the S.E. corner of the said square.

(Upper), Golden -James - Street Square,—at the N. E. corner, leading to 33, Silver-st. about five doors E. from Carnaby-st.

James - Street (Lower), Golden -Square,—at the S. E. corner, extending to 12, Brewer-st.

James-Street, Lisson-Green, Paddington, Paddington,—at the back of Lisson-grove, op. the Yorkshire-stingo,—or the continuation of Bell-st. towards the White-lead manufactory.

James-Street (Little), Lisson-Green,the continuation of Lisson-st. from

Bell-st. to the Nursery.

James-Street, Adelphi,—the W. end of William-st. entering by 65, in the Strand, it leads to Duke-st.

James-Street, Covent-Garden, about the middle of the N. side, extending to 43, Long-acre.

James - Street (Great), Bedford -Row,—is the N. continuation of it, extending from the King's road to Chapel-st. and Milman-st.

James - Street (Little), Bedford -Row,—at 16, in the last described, the first on the R. from the King's rd. it extends to Gray's-inn-lane.

James-Street, Skinner-Street, Sommers-Town,—the first on the L. a few doors from Judd's-place, E. New-road, it extends to West-st.

St. James's Street, Clerkenwell, on the N. side of the church, leading from St. James's row to

Clerkenwell-close.

James-Street, Featherstone-Street, St. Luke's,—at 37, nine doors on the R. from the City-road, it extends to Old-st. op. St. Luke's hospital.

James-Street, Church-Street, Bethnal-green,—at 124, the first E. of Brick-lane and about \( \frac{1}{3} \) of a mile on the R. from 65, Shore-

ditch

James-Street, Leonard-Street, Shoreditch,—at 51, the first E. parallel to part of Paul-st. it extends to Luke-st.

James-Street, Cannon-Street-Road, St. George's in the East,—the first on the R. about ½ of a mile from the Commercial-road towards Cannon-st. it extends to Samuel-st. James-Street, Borough-Road, St. Georgs's Fields,—is at the S. end of Dover-st. entrance the first on the L. from the obelisk towards the King's Bench.

James-Street, Lambeth-Marsh, or New-Cut,—the third on the L. about <sup>1</sup>/<sub>8</sub> of a mile from the Marsh turnpike, towards Surrey-chapel,

Blackfriars-road.

St. James's Walk, Clerkenwell,—on the N. side the church by the New Prison, or the first on the R. in St. James's place from Aylesbury-street.

Jane-Court, Little-York-Place, Marybone,—the first on the R. a few doors from 10, Upper Baker-

st. near the New-road.

Jane-Court, Jane-Street, Commercial-Road,—the first on the R. a few doors from the said road.

Jane-Place, Kent-Road,—the third on the L. a few doors E. from or below the Bricklayers-arms.

Jane-Street, Commercial-Road, St. George's in the East,—the second on the R. east from Cannon-st. road, extending to Lower Chapman-st.

Jane-Shore-Alley, 101, Shoreditch.

See Wilkies-Court.

Idol-Lane, Tower-Street,—the fifth on the R. about ½ of a mile from Fish-st. hill, along Little Eastcheap, it extends to St. Dunstan's hill, and 81, Lower Thames-st.

Jealous - Row, New - Road, St. George's in the East,—a part of the N. side, nearly op. Betts-st. from 164, Ratcliffe-highway.

Jees-Court, Oxford-Street,—at 163, near  $\frac{7}{8}$  of a mile on the R. from St. Giles's, about three doors E.

from James-st.

Jeffries or Jeffreys-Buildings, Great Almonry, Westminster,—at the W. end of it, entering by Deanst, six doors from Tothill-st.

Jeffries-Square, St. Mary-Axe,—at 16, on the E. side, about twelve

doors

. enhall-st.

Jenkin's Court, Ropemakers-Fields. Limehouse,—at 49, the first on the L. a few doors from the E. end of Narrow-st.

Jennerian-Society's Central-House,at 14. Salisbury - Square, being that number of houses on the R.

from 81, Fleet-st.

Jermyn-Court, Jermyn Street, --- at 14, E. end, pearly op. Market-st.

St. lames's market.

Jermyn-Street, St. James's,---the first S. parallel to part of Piccadilly, being the continuation of Hammond-Court, from 47, Haymarket, leading to St. James'sstreet.

Jermyn-Street (Little),-the W. end of the last described, extending from Bury-st. to 41, St. James's st.

Jersey-Court, White's Yard, Rosemary-Lane,—the first on the L.a. few yards from 58, Rosemarylane, or the last on the R. from 98, Upper East-Smithfield.

Jerusalem-Coffee-House,—at 32, Cornhill, nearly op. the Royal-

Exchange.

Jerusalem-Court, Gracechurch-St.at 58, about six doors on the L. from Fenchurch-st. towards London-bridge.

Jerusalem-Court, St. John-Street, Clerkenwell, -about i of a mile on the L. from Smithfield and six doors N. of Albemarle-st.

Jerusaleni-Passage, St. John-Square,at the N. side, leading to 16, Aylesbury-st. near Clerkenwell-

green.

Jersom-Street, Bennet's Row, St. George's Fields,—the second on the R. from Blackfriars-road, it extends to Higlers-lane or Friar-st.

Jewin-Court, Jewin-Street, Cripplegate,--at 11, the first on the R. ten doors from 46, Aldersgate-st.

doors on the R. from 116, Lead- | Jewin-Street, Cripplegate, at 46, Aldersgate-st. the third street on the R. from 66, Newgate-st. along St. Martin's-le-Grand, it extends to 30, Redeross-st.

Iewin-Street-Crescent. See Crescent. Jewry (Old), Cheapside,—the first coach-turning on the R. from the Mansion-house towards St. Paul's-church-yard.

Jewry (Old) Chapel, Jewin-Stree, Cripplegate, -about twelve doors on the R. from 29, Redcross-st.

Jewry-Street, Aldgate, - the first on the R. about ten doors from the E. end of Fenchurch-st. or of Leadenhall-street, it extends to Crutched-friars.

Jews - Row, Chelsea. See Royal

Hospital-row.

lews-Walk, Bethnal-Green,---the N. side of the Green, about \(\frac{1}{a}\) of a mile N. from the Salmon and

Ball public-house.

Jews - Harp - Court, Angel - Alley, Long - Alley, Moorfields, --- the second on the R. a few doors from Long-alley near Skinnerstreet.

Imperial Gazette-Office, at 45, Old Bailey, the corner of Fleet-

lane, op. Newgate-prison.

Imperial Insurance-Office,-at 6, St. lames's st. that number of doors on the R. from the Palace towards Piccadilly; also in Cornhill, entrance seven doors on the R. from Bishopsgate-st.

India-House, Dock, &c. See East-

India.

Ingram-Court, Fenchurch-Street,at 167, the first on the L. about eight doors from 69, Gracechurchstreet.

Little Elbow-Innholders - Hall, Lane,—behind 175, Upper Thames-st. about 1 of a mile on the R. from London-bridge.

Inkhorn-Court (Five), Whitechapel High-Street, -at 91, about 4 of a

mile on the L. below Aldgatepump, and eighteen or twenty doors W. from Osborn-st.

Innage-Lane, Creechurch-Lane. See

Hencage-Lane.

Inrolment-Office, Chancery-Lane,the fourth house on the R. from

310, High-Holborn.

Jobbing or Jobb's Court, Knightsbridge,-about 1/2 a mile on the R. from Hyde-park-corner, or the third on the L. a few doors from the Barracks.

Tockey-Fields, Bedford-Row, \_\_\_\_is parallel to and between the E. side of it and Gray's-inn-gardens, extending from Warwick-place to

the King's road.

John's Buildings, Great Peter-Street, Westminster,—the first N. parallel to part of it, viz. between Great St. Ann's Lane and Little St. Ann's Lane, about six doors S. from Old Pye-st.

St. John's Chapel, Great James-st. Bedford-Row,—at the N. end, being the corner of Chapel-st. from 25, Lamb's-conduit-st.

St. John's Chapel, St. John-Street, Spitalfields or Bethnal-Green,about eighteen doors on the L. from 105, Brick-lane.

St. John's Chapel, West-lane, Walworth,—a few doors on the R.

from op. East-lane.

St. John the Evangelist's Church, Westininster,—op. 18, Millbankst. entering by the third on the R. about 4 of a mile from Abbey.

St. John the Baptist's Church, Savoy, Strand,-behind 125, in the Strand, nearly op. Exeter-change.

John's Church, St. John's Square, Clerkenwell,—on the E. side, near St. John's Gate.

St. John's Church, Wapping,-a few yards N. from 98, Wappingst. on the E. side the Londondocks.

St. John's Church, Fair-Street, Horselydown,-about the middle of the S. side,  $\frac{1}{2}$  a mile on the R. from London-bridge, along Tooley-st.

John's Court, Edward-Street, Manchester-Square, -at 1, the E. end of it, or W. end of Wigmore-st. it leads to 65, Marybone-lane.

John's Court, Hanway-Street, Oxford-Street,-three or four doors on the R. from 6, Tottenhamcourt-road.

John's Court, Farm-Street, Berkeley-Square, --- two or three doors on the L. from South-st. and nearly op. John-st.

John's Court, John-Street, Golden-Square,—at 7, two doors from the S. W. corner of the square.

St. John's Court, Corporation-Row, Clerkenwell,—is a door or two on the L. from St. John's st. towards Rosamond-st.

John's Court, St. Martin's-le-Grand,at 30, the first on the L. five doors from 66, Newgate-st. near Cheap-

side.

John's Court, Chalton-Street, Sommers-Town,—about eleven doors on the R. from the New-road towards the Polygon or Clarendon-square.

Court, Somerset - Street, John's Goodman's Fields,—at 16, being that number of doors on the L. from Whitechapel or from

Aldgate High-st.

John's Court, Upper East - Smithfield,—at 54, the second on the R. a few doors from the E. side of Tower-hill.

John's Court, New-Walk, Horselydown,—the first on the La a few doors from Shad-Thames towards Thomas-st.

St. John's Gate, St. John's Square, Clerkenwell, - is at the S. entrance of it, viz. from St. John's lane.

St. John's Lane, St. John-Street, Clerkenwell,—at 68, about \( \frac{1}{8} \) of a mile John's Hill, Ratcliffe-Highway. See

John-st.

John's Mews, John-Street, Edgware-Road,—at 6, under the archway, or the first N. from Cato-st.

John's Mews, Little James-Street, Bedford-Row,—on the S. side, between John-st. and James-st. or is the third on the L. from Gray's-inn-lane.

St. John's Passage, Smith-Square, or St. John's-Church-Yard, Westminster,-at the S. W. corner,

leading to Vine-st.

St. John's Place, Robert's Place, Bedford-Row,—on the E. side, or the third on the L. in Henry-st. from

Gray's-inn-lane.

St. John's Place, St. John's Row, St. Luke's,—the first on the L. about seven doors from Pittman's buildings, or from Orchard-st. towards Brick-lane.

St. John's Place, Lock's Fields, Walworth,-at the back or N. side of Salisbury-place, leading towards Pitt-st. and the Kent-road.

John's Rents, Silver-Street, Old Gravel-Lane,—at the N. end of it,

behind Raine's hospital.

John's Row, Tottenham-Court, -is at the E. end of Phillips's gardens and by the N. E. corner of Tottenham-place from Tottenhamcourt-road.

St. John's Row, St. Luke's, -at 42, the N. end of Brick-lane, being the third on the R. about 4 of a mile

from 113, Old-st.

St. John's Square, Clerkenwell,-at the N. end of St. John's lane from 68, St. John's st. it leads to Aylesbury-st. and Clerkenwellgreen.

John's Square, Church-Lane, Whitechapel,-about the middle of the E. side, viz. between the Commercial-road and Cable-st.

a mile on the L. from the N. side | John-Street, Wood-Street, Westminster,-the second street on the L. a few doors from 63, Millbank-st. extending to the N. W. corner of St. John's-church-yard.

> John-Street, Adam-Street, Adelphi,three doors on the R. from 72, Strand, it is continued by Duke-st.

to Villiers-st.

John-Street, St. James's Square, -at the S. E. corner of the said square, or at 29, Pall-mall.

John-Street, New-Road, Paddington, -the fourth on the R. about 3 of a mile E. from the Yorkshirestingo, extending to York-st.

John-Street, Oxford-Street,—at 101, near half a mile on the R. from St. Giles's, it extends to Margaret-st. and is continued by Great Portland-st.

John - Street, Tottenham - Court-Road,—the first W. parallel to part of it, extending from 31, Windmill-st. to 7, Howland-st.

John - Street (Upper), Tottenham-Court-Road,—the continuation of the last, extending from 47, Howland-st. to 52, London-st.

John-Street, King's Road, Gray's-Inn-Lane,—the second on the R. about ten doors from op. 69, Gray's - inn - lane, it leads into Doughty-st.

John-Street, Edgware-Road, -at 77, the seventh on the R. near half a mile from Tyburn-turnpike, towards Winchester-row, it extends to Homer-row.

John-Street, Berkeley-Square, -- behind the N. E. corner of it, or at the S. end of Little Grosvenor-st.

from 62, Grosvenor-st.

John-Street, Hill-Street, Berkeley-Square, -intersects it at 15 and 24, and is the second on both the R. and the L. from the west side of Berkeley-square.

John - Street (Lower), Golden -Square,—at the S. W. corner, ex-

tending

continuation of Francis-st. and Air-st. from 27, Piccadilly.

(Upper), John - Street Golden-Square, -at 31, the N. W. corner, facing the last described, it ex-

tends to 30, Silver-st.

St. John-Street, West-Smithfield, or Clerkenwell,—at 74, on the N. side of Smithfield-market, it extends to Corporation-row and Perceval-st. about \frac{1}{2} a mile in length. St. John-Street-Road, Clerkenwell,-

the N. continuation of the last described, extending to Islington,

near ! a mile in length.

St. John-Street, Brick-Lane, Spitalfields, or Bethnal-Green,—at 106, the third on the L. I of a mile from 145, Church-st. it extends to Bethnal-green-workhouse.

John - Street, Curtain - Road, -the first on the R. about eighteen doors from Old-st.-road, and nearly op. William-st. from 136,

Shoreditch.

John-Street, Leonard-Street, Shoreditch,—at the E. end on the R. from Paul-st, or the first on the L. in Susannah-row, from the Curtain-road.

John-Street, Brown's-Lane, Spitalfields,—at 30, being the continuation of Wood-st. from the church. it extends to Grey-Eagle-st.

John-Street, America-Square,-is on the N. side the said square, and forms part of it, it extends from 122, in the Minories, to Crutchedfriars.

John-Street, (Little),—two doors on the R. in the last described, from 122, in the Minories, leading from America-square to New-

square.

John-Street, Cannon-Street-Road, St. George's in the East,—the first on the L. from the turnpike, Cannonstreet, towards Whitechapel, and nearly op. Chapman-st.

tending to 20, Brewer-st. or is the | John's Street or Hill, Ratcliffe-Highway,—at 31, about 1 of a mile E. from Wellclose-square, extending to 110, Pennington-st.

> John-Street, Ducking - Pond - Row, Whitechapel-Road,—on the W. side of Liptrap's distillery, and nearly op. Court-st. from 110.

Whitechapel-road.

John - Street, Charles - Street, St. George's in the East,—the fourth on the R. from Lower Cornwellst. Back-lane, and nearly op. Lower Chapman-st. from Cannonst. New-road.

John-Street, Lucas-Place, Commercial-Road,—the second on the R. a few doors below the Halfwayhouse, near 1/4 a mile E. from

Cannon-st. road.

John-Street, Union-Street, Lambeth,at 16, the second on the L. a few doors from Walcot-place, towards

Lambeth-walk.

John-Street, Burrow's Buildings, Blackfriars-Road,—the first on the R. from Surrey-chapel, about \$ of a mile from the Bridge towards the Obelisk.

John-Street, Christ-Church, Blackfriars-Road,—the first E. parallel to part of it, viz. from Holland-

st. to Church-st.

John-Street, East-Lane, Kent-Road or Walworth,—the third on the R. about & of a mile from the Kent-road, it leads to York-st. and Pitt-st.

John-Street, Webb-Street, Maze, Borough,—about the middle of the S. side, a few doors on the L. from 248, Bermondsey-st.

John-Street, Kent-Road,—the second on the L. a few doors E. from or below the Bricklayers-

arnis.

Hickman's John - Street, Dock-Head, Bermondsey,—the third on the R. about  $\frac{1}{8}$  of a mile below St. Saviour's Dock, being the first E. parallel to Parker's | Johnson's Place, Marsham-Street,

John - Street, Free - School - Street, Horselydown,—at 27, the third on the L. from Tooley-st. it extends to Gainsford-st.

John-Street (Little), Free-School-Street,—the S. end of the last described, adjoining Free-School-

street.

John-Street, Mint, Borough,—the first on the L. about  $\frac{1}{8}$  of a mile 108, Blackman-st. along Old Lant-st. it leads to Great Suffolk-st.

John's Yard, Royal Hospital-Row, Chelsea, - a narrow passage, situate between the Duke of York's passage and Anderson's yard.

Buildings, Rosemarylohnson's Lane,—behind 138, about  $\frac{1}{8}$  of a mile on the L. from the Minories.

Johnson's Buildings, Church-Street, Lambeth, -at the W. end by the church, extending from Fore-st. to the Thames.

Johnson's Buildings, Westminster-Bridge-Road, St. George's Fields,on the N. side by the Obelisk, or

behind the Circus.

Johnson's Change, Rosemary-Lane,at the back of 128, about I of a mile on the L. from the Minories. Johnson's Court, Charing-Cross.

See Angel-Court.

Johnson's Court, Great Peter-Street, Westminster,-is two doors W. from Great St. Ann's lanc.

Johnson's Court, Fleet-Street, -- at 166, about the middle of the N. side, it leads to Great New-st. and Fetter-lane.

Johnson's Court, Rupert - Street, Goodman's Fields,—about the middle of the E. side, leading to

76, Lambert-st.

Johnson's Court, Shakespear's Walk, Shadwell, at 62, the third on the L. from 18, High-st, near the W. side the church.

Westminster,-behind 48, about seven doors on the L. from the Horseferry-road.

Johnson's Row, Duke-Street, St. George's Fields, -a few doors on the R. from Westminster-bridge-

road, near the Ohelisk.

Joiner's Court, Jacob-Street, Dock-Head,-about the middle of the N. side, viz. between Mill-st. and George's-row.

Joiners - Hall - Buildings, Upper Thames-street, - at 79, nearly op. Dowgate-hill, about 1/4 of a mile on the L. above London-bridge.

Joiners-Place, Curtain-Road, Shoreditch,—at 9, the first on the L. about nine doors from Old-st.

road.

Joiners - Place, Bridge - Road, St. George's Fields,—the first on the L. about  $\frac{1}{8}$  of a mile from the Obelisk, towards the Asylum.

Joiner-Street, Tooley - Street,-at 240, op. St. Olave's church, about fourteen doors on the R. from

London-bridge.

Jolly - Gardener - Court, Lambeth-Butts,—behind the Jolly-Gardener public-house, facing Lambethwalk, and leading to Vauxhallwalk.

Jones's Court, Bainbridge-Street, St. Giles's,—the third on the R. a few doors from Oxford-st. it leads

to Buckbridge-st.

Jones's Court, Jacob-Street, Dock-Head, Bermondsey,—two or three doors on the left E. from Mill-st.

over the Bridge.

Jones's Court, Mile-End-Road,about a mile on the L. below Whitechapel-church, and a few doors W. of the Old Globe publichouse.

Joseph's Alley, Gravel-Lane, Borough,-on the W. side, nearly

op. Zoar-st.

Ipswich-Arms-Inn, Cullum-Street, FenchurchFenchurch-Street,—four doors on Island - Row. the R. from 135, Fenchurch-st.

Ipswich - Arms, Lower Thames-Street,—at 22, about 4 of a mile on the R. from London-bridge.

Ireland-Row, Mile-End-Road,part of the L. side, near the Eagle public-house, about 4 of a mile E. from the turnpike.

Ireland-Yard, Blackfriars,—at 6. St. Andrew's hill, or the S. end of New-st. and Creed-lane, from 14,

Ludgate-st.

Irish-Court, Glasshouse-yard, Goodman's Yard, Minories,-the second on the R. a few doors from Goodman's yard, entering by 61, in the Minories.

Irish - Court, Whitechapel Street,—two or three doors E. from Somerset-st. about 🗓 of a mile on the R. from Aldgare.

Irongate-Stairs and Wharf, Towerhill,—on the E. side, at the commencement of St. Catherine's-st. near ½ a mile below Londonbridge.

Ironmongers - Alms - Houses, Kingsland-Road,—about 1 of a mile on the R. from Shoreditch-church.

Ironmongers-Hall, Fenchurch-St.between 117 and 118, nearly op. Mark-lane.

Ironmonger-Lane, Cheapside,-at 90, two doors E. from King-st. about \( \frac{1}{2} \) of a mile on the L. from St. Paul's-church-yard.

Ironmonger-Row, Old-Street, St. Luke's,—at 97, on the E. side the church, it is continued by Pittman's buildings towards the City-road.

Isaac's Place, Willsted-Street, Sommers-Town,-at 13, being that number of doors on the R. from Judd's place, New-road.

Isabella-Row, Castle-Lane, Westminster,—on the E. side of Elliott's brewery, or behind 22, Williamstreet.

Commercial - Road. Limehouse,—on the S. side, about of a mile W. from the church, it leads to Richardson's timber-yard and Risby's rope-walk.

Isle of Dogs, or Poplar-Marshes, the ground on the S. side of Poplar High-st. extending from Limehouse to Black wall, across which are now the West-India-docks and canal.

Islington-Road. See St. John-Street-Road.

Islington-Spa,—on the S. side of Sadler's Wells, by the New Riverhead.

Judd's - Alms - Houses, Great St. Helen's,—a few yards on the L. from 36, Bishopsgate-within.

Judd's Place East, Sommers-Town,forms part of the N. side the Newroad to Marybone, it commences a few doors on the R. from the turnpike, Battle-bridge, and extends to Skinner-st.

Judd's Place West, Sommers-Town,the continuation of the last described, extending to Sommersplace.

Judson's Row, St. George's Fields. See Jetsom-Street.

Juniper-Court, Chigwell-Street, Ratclife-Highway,-three doors on the R. from 51, Ratcliffe-Highway.

Jurstone - Street, Apollo - Gardens, Lambeth, or St. George's Fields,the first E. parallel to Hooper-st. nearly op. the Asylum, it leads to Union-st. and Tower-st.

Ivy-Court, Ivy-Street, St. Gile,'s,on the S. side, the first on the L. a few yards from Dyot-st.

Ivy-Lane, Newgate-Street,-at 30, about the middle of the S. side, it extends to 22, Paternoster-row.

Ivy-Lane, Hoxton,-op. Renton's garden, near 1/2 a mile from Oldst. along Pitfield-st. and Haberdashers-walk, it extends to Hoxton town.

Ivy-

Ivy-Place, Hoxton,—on the N. side the Ivy-house, on the R. nearly adjoining to the last described.

Ivy-Street, Dyot-Street, St. Giles's, the second on the L. from 25, Broad-st., leading into Carrierst. and Buckbridge-st.

Ivy-Terrace, Hoxton, -op. Ivy-place, and on the L. side the road, which

leads towards Kingsland.

## K

K EATE-STREET, Spitalfields, the continuation of Thrawl-st. entering by 208, Brick-lane, it extends from George-st. to Flower and Dean-st.

Keate-Court, Keate-Street, Spitalfields,—at the W. end of it from Thrawl-st. entering by 208, Brick-

lane.

Keen's Row, Walworth High-Street or Road,—forms part of the R. side, about ½ a mile from the Elephant and Castle, and nearly op. East-lane.

Kemp's Court, Berwick-Street, Oxford-Street, at 89, three doors E.

from Broad-st.

Kemp's Row, Chelsea or Pimiico, about <sup>3</sup>/<sub>4</sub> of a mile on the R. from Buckingham-gate, nearly facing Ranelagh-walk.

Kendal's Court, Stangate - Street, Lambeth,—the first on the R. from behind Astley's Amphitheatre, and

nearly op. Felix-st.

Kendal's Farm, Marybone, on the N. side the New-road, nearly op.

Fitzroy-square.

Kendal's Mews, George-Street, Portman-Square,—at 18, five doors on the left E. from Baker-st. it extends to 16, Blandford-st.

Kendrick-Place, Chénies-Street, Tottenham-Court-Road,—at 4, a few doors on the R. from the said road, and nearly op. Thornhaugh. street.

Kennet's Wharf, Upper Thames Street,—at 66, op. Garlick-hill, about \(\frac{1}{3}\) of a mile on the L. from London-bridge.

Kennington-Common,—the open space fronting the Horns tavern,

in the road to Clapham.

Kennington - Cross, Kennington, between Upper and Lower Kennington-lane, by the White-hart public-house, about 1½ of a mile from Westminster-bridge.

Kennington - Gardens, Kennington-Green,—at the back of 18, on the E. side, leading to the back of

the Horns tavern.

Kennington-Green, Kennington, commences by Kennington cross, on both sides the High Surreyroad, extending towards the Horns tavern.

Kennington-Lane (Lower),-branches off to the R, from the Plough and Harrow, about  $\frac{1}{8}$  of a mile S, from Newington-church, it extends to Kennington-cross.

Kennington-Lane (Upper),—is opthe last described, or is the continuation of it to Vauxhall.

Kennington-Place, Upper Kennington-Lane,—forms part of the S. side, commencing near the Windmill tavern, extending towards Vauxhall.

Kennington - Piace, Kennington -Green,—behind the Horns tavern, or the first on the R. from the Common towards Kennington-cross.

Kennington-Row, Kennington,—is facing the Common, extending from the Horns Tavern to Queen's Place, on the High-road to Newington.

Kent- Place, Kent-Road,—forms part of the L. side, about  $\frac{1}{8}$  of a mile below the Bricklayers-arms, and open the Asylum for the Deaf

and Dumb.

Kent-

Kent-Road,—commences at the Elephant and Castle, about a mile S. from London - bridge, and leads to Elackheath, Greenwich, &c.

Kent-Street, Borough,—commences a few doors on the R. east from St. George's church, and leads to

the Bricklayers-arms.

Kent-Street-Road,—the E. continuation of Kent-street, extending from the turnpike to the Bricklayers-arms.

Kentish - Buildings, High - Street, Borough,—at 94, about 4 of a mile on the L. from London-

bridge.

Kenton-Street, Brunswick-Square, the N. continuation of Wilmot-st. from 36, Bernard-st. being parallel to and between Hunter-st. and Marchmont-st.

Kepple-Mews North, Kepple-Street, Bedford-Square,—a few yards on the L. from 11, Gower-st. to-

wards Russell-square.

Keppel-Mews South, Keppel-Street, Bedford-Square,—the first on the R. a few yards from 10, Gowerst. towards Russell-square.

Keppel's Row, New-Road, Marybone,—on the S. side, about ½ of a mile on the L. from Tottenhamcourt-road, near the N. W. corner

of Fitzroy-square.

Keppel-Street, Russell-Square,—at 30, on the W. side, extending to 10, Gower-st. Bedford-square, and is continued by Great Store-st. to Tottenham-court-road.

Keppel-Street, Old Gravel-Lane, at 71, the second on the L. about \frac{1}{8} of a mile from 66, Rateliffe-

highway.

Keppel - Street, Great Guildford-Street, Borough,—about ten doors on the R. from 35, Queen-st. leading to America-place.

Key - Court, Little St. Thomas Apostles,-behind the fourth house on the R. from 34, Bow-lane, Cheapside.

Kidney-Stairs, Narrow-Street, Limehouse,—a few doors W. of the Draw-bridge, about  $2\frac{\pi}{3}$  miles below London-bridge by the line of the river.

Kilvinton's Coal-Wharf, Bankside, on the E. side of Honduras-wharf, about <sup>1</sup>/<sub>6</sub> of a mile below Black-

friars-bridge.

King's Buildings, Marybone-Lane, at 67, the first on the L. about <sup>1</sup>/<sub>8</sub> of a mile from 158, Oxford-st.

King's Court, King's Row, Pimlico,the first on the R. from Arabella-

row towards Chelsea.

King's Court, Blue-Anchor-Alley, Bunhill-Row,—the second on the L. a few yards from 99, Whitecross-st. towards 99, Bunhill-row.

King's Court, King-Street, Spitalfields or Bethnal-Green,—about the middle of the N. side, viz. between 158, Brick-lane and

Farthing-st.

King's Court, Broadwall, Christ-Church or Lambeth,—the second on the L. from Charlotte-st. or

the New-cut.

King's Court, Great Suffolk-Street,
Mint, Borough,—is the last on the
R. about <sup>1</sup>/<sub>4</sub> of a mile from 80,
Blackman-st. and near Grayellane.

King - Court (Three), Whitecross-Street, Cripplegate,—at 9, about six doors on the R. south from

Beech-lane.

King - Court (Three), Lombard-Street,—at 33, four doors E. from Clement's lane, it leads to Nag'shead-court, and 33, Gracechurchstreet.

King - Court (Three), Minories, at 10, the second on the L. ten doors from op. the Church, Ald-

gate.

King's Mews, Charing-Cross,-a few yards on the R. from the Strand, towards. towards the Haymarket, the principal entrance is op. the Phænix Fire-office.

King's Mews (Upper),—on the N. side of the last described, from whence it leads to Castle-street, Leicester-sq.

King's Mews (Back),—on the W. side the King's mews, entrance the

corner of Whitcomb-st.

King's Mews or King-Street-Mews, Park-Lane, Grosvenor-Square, the fifth on the L. from Oxfordst. it leads to King-st.

King's Mews, King's Road, Gray's-Inn-Lane,—the first on the R. a few yards from the said lane.

King's Mill, Rotherhithe-Street, about ¼ of a mile below the church, and op. King James's stairs, Wapping-wall.

King's Place, Pall-Mall,—at 58, about thirteen doors on the L. from St. James's street, it leads to

King-st.

King's Place, Church-Row, St. Pancras,—about <sup>1</sup>/<sub>4</sub> of a mile on the R. from Battle-bridge towards Camden-town, it leads to Back-lane.

King's Place, Commercial-Road,—
forms part of the S. side, viz. between Batty-st, and King-street,
about-\frac{1}{4} of a mile from Whitechapel-church.

King's Place, Blackman-Street, Borough.—at 63, nearly op. the

King's Bench.

King's Place, Belvedere-Place, Borough-Road,—the first W. parallel to part of it, at the back of 45, nearly op. the King's Bench.

corner.

King's-Road-Terrace, Chelsea,—-a part of the King's road by Manorplace, and nearly op. Smith-st. about <sup>3</sup>/<sub>6</sub> of a mile from Sloane-st. King's Road, Gray's-Inn-Lane,—the first on the L. about  $\frac{\pi}{4}$  of a mile from Middle-row, Holborn, it extends to Bedford-row and Theobald's road.

King's Road, Poplar (late Harrow-Lane),—by the Harrow publichouse, about ½ a mile on the R. from the Commercial-road.

King's Row, Brompton,—forms a part of the R. side the High-st. or road, adjoining Knightsbridge.

King's Row, Pimlico,—forms part of the R. side the High-st. or road, near \(\frac{1}{4}\) of a mile from Buckingham gate, extending from Arabella-row to Eaton-st.

King's Row, Palmer's Village, Westminster,—the first on the L. from Brewer's Row, or from the Bride-

well.

King's Row, Pentonville,—part of the N. side the High-st. or road, nearly op. the New-river reservoir, it extends from Penton-st. to the chapel.

King's Row, Dog-Row, Bethnal-Green,—forms part of the W. side, nearly op. Red-cow-lane, about \( \frac{1}{4} \) of a mile on the L. from

Mile-end-turnpike.

King's Row, Walworth High-Street or Road,—about \( \frac{1}{4} \) of a mile on the L. from the Elephant and Castle, nearly op, the Montpellier-gardens.

King's Row, Newington High-Street or Road,--part of the E. side, a few doors on the L. from the Elephant and Castle, and

nearly op. the church.

King's Row, Horselydown. See

King-st.

King's Square, Brick-Lane, Spitalfields,—at 162, two doors N. from Phœnix-st.

King's Square, Horseshoe - Alley, Moorfields,—the first on the L. a few yards from Wilson-st.

King's Square-Court, Chapel-Street, Oxford-Street,-is the continuation

οi

of it, entering by 396, Oxford-st. it leads to Carlisle-st. and Soho-sq.

King's Stairs, Rotherhithe-Street, at 18, op. King-st. about \( \frac{1}{2} \) of a mile W. from the church, facing Wapping New-stairs.

King-Street, Ebury-Street, Chelsea,the first on the R. a few doors from the Watch-house towards

Five-fields.

King-Street, Edgware-Road,—at 53, the fifth on the R. near  $\frac{1}{3}$  of a mile from Tyburn-turnpike.

King-Street, Baker-Street, Portman-Square,—the second street on the L. <sup>1</sup>/<sub>8</sub> of a mile from the N. E. corner of the square, it extends to Gloucester-place.

King-Street, Park-Street, Grosvenor-Square,—at 28, the fifth on the L. 3 of a mile from 218, Ox-

ford-st.

King-Street, Golden-Square, or Carnaby-Market,—at 27, Silver-st. near the N.W. corner of the square, where the numbers begin and end, viz. 1 and 101, it extends to 332, Oxford-st.

King-Street, St. James's Square,—on the W. side, leading to Little King-st. and 12, St. James's st.

near the Palace.

King-Street (Little), St. James's St. at 12, being that number of houses on the R. from the Palace.

King-Street, Westminster,—the S. continuation of Whitehall, bearing to the R. and leading to the Abbey, being the W. parallel to Parliament-st.

King-Street, Covent-Garden,—at the N. W. corner, leading to Newst. and to 59, St. Martin's lane.

King-Street, Drury-Lane,—at 165, the second N. parallel to part of Great Queen-st. Lincoln's-innfields, it leads to Cross-st. and Newton-st. Holborn.

King-Street, Princes-Street, Soho, at 18, on the E. side the church, between Gerrard-st. and Comptonstreet.

King - Street, Broad - Street, St. Giles's,—the first street on the L. from Holborn, or from Drurylane, it leads to Cross-lane and 106, Long-acre.

King-Street, High-Holborn,—at 120, about  $\frac{5}{8}$  of a mile on the Refrom Fleet-market, it extends to Hart-st. Bloomsbury-square.

King-Street (Upper), Bloomsbury, the continuation of the last described, extending from Hart-st. to Southampton-row.

King-Street, Snow-Hill,—the continuation of it on the L. from Fleet-market towards Smithfield.

King-Street, Goswell-Street,—near the N. end, about ½ a mile on the L. from Barbican, it leads to Compton-st. and St. John-st.

King-Street, Long-Lane, West-Smithfield,—about the middle of the S. side, op. Charter-house-st. it leads into Bartholomew-close.

King-Street, Cheapside,—berween 92 and 93, near 4 of a mile on the L. from St. Paul's-church-yard, it extends to Guildhall.

King-Street, Wilson-Street, Finsbury - Square,—at 45, nearly opposite the N. E. corner of the

square.

King-Street, Old-Street-Square, St. Luke's,—at the S. E. corner, leading to Pesthouse-Row, W. side of St. Luke's hospital.

King-Street, Old-Street-Road,—the second on the R. about  $\frac{\tau}{8}$  of a mile from Shoreditch-church, ir leads

to Hoxton-square.

King-Street, Turk-Street, Eethnal-Green,—the first on the L. a few doors from Virginia-row behind Shoreditch-church.

King - Street, Brick - Lane, Spitalfields,—at 158, the fourth on the R. from 155, Church-st, it extends to Farthing-st.

Вb

King-

King-Street, Creechurch-lane,-the continuation of it on the R. from 87, Leadenhall-st. it leads to Duke's place.

King-Street, Tower-Hill, -- behind the houses which form Little Hillst. on the E. side of Little Tower-

hill, by Rosemary-lane.

King-Street, Church-Street, Mile-End New-Town, --- at 60, the first on the L. a few doors from Baker's row, entering by 94, Whitechapel-road.

King-Street, Commercial-Road,the third on the R. from Church-

lane and nearly op. Gloucester-st. about f of a mile from Whitechapel-church.

King - Street, Sampson's Gardens, Wapping,-the continuation of

Globe-st. from 60, Wapping-st. King-Street, Old Gravel-lane, St. George's in the East, -at 17, the second on the R. from 157, Wapping-st. it extends to 29, New Gravel-lane.

King-Street, Lambeth-Walk,-about the middle of the E. side, nearly op. Paradise - row, it leads to Globe-court and Gray's walk!

King-Street, Belvedere-Place, Borough-Road,—the second on the L. from behind 45, on the W. side the King's Bench.

King-Street, Mint-Street, Borough,the fourth on the R. from op. St.

George's church.

King-Street, High-Street, Borough,at 109, about 4 of a mile on the L. from London-bridge, leading to Snow's fields.

King-Street or Row, Horselydown,the continuation of Queen-street from the E. end of Free-School-st. to Shad-Thames.

King - Street, Bermondsey New-Road,—the third on the R. from the Bricklayers arms. Kent road, towards Bermondsey-church.

King-Street, East-Lane, Walworth,-

the first on the L. about 1 of 2 mile from Walworth High-st. or road, it leads to Queen-st.

King-Street, Rotherhithe-Street,—at 375, op. King's stairs, about 1 of a mile above or W. of the church, it-extends to Paradise-st. near Mill-pond-bridge.

King's - Arms - Buildings, Wood-Street, Cheapside, -at 10, that number of doors on the R. from

122, Cheap ide.

King's - Arms - Buildings, Change-Alley,-behind numbers, 24 and 28, Cornhill, op. the Royal-Exchange.

King's - Arms - Court, Windmill-Street, Finsbury-Square, -- about seventeen doors on the R. from the N. W. corner of the square.

King's-Arms-Court, Whitechapel-Road,—at 29, a few doors on the

L. east from the church.

King's Arms-Gardens, Sun-Tavern-Fields, St. George's in the East,a few doors E. from King Davidlane, Shadwell.

King's-Arms-Inn, Holborn-Bridge,facing the N. end of Fleet-merket, between Snow-hill and Hol-

born-hill.

King's - Arms - Inn, Leadenhall -Street,—is behind 121, nearly op. the India-House.

King's-Arms-Coach-Office, Bishopsgate-Within,-at 106, about ten d ors N. of Threadneedle-st.

King's-Arms-Stair:, College-Street, Narrow-Wall, Lambeth, -on the S. side Martineau's brewery, about of a mile below Westminsterbridge.

King's - Arms - Stairs, Mill - Wall, Poplar,—about 3 of a mile below the entrance to the West-Indiadocks, nearly opposite Greenland-

dock.

King's-Arms-Yard, Drury-Lane,at 180, the third on the L. about fourteen doors from the W. end

of Holborn, it leads into Smart's

Buildings.

King's-Arms-Yard, Queen-Street, Golden-Square, -about seven doors on the R. from 46, Great Wind-

mill-st. Haymarket.

King's-Arms-Yard, Whitecross-St. Cripplegate,-at 40, the second on the R. about twelve doors from 115, Fore st. there is another of the same name two doors further N. -

King's-Arms-Yard, Coleman-Street,at 51, about nine or ten doors en the R. from Lothbury, or from

the Old Jewry.

King's-Arms-Yard or Court, Princes-Street, Lambeth,—a few yards on the R. from Vauxhall-row, and mearly op. New-st.

King's tench (Courts of). See Westminster-Hall and Guildhall.

King's-Bench-Office, Temple, -- on the S. side of King's-Bench-walk, near the hottom of Mitre-court, from -14, bleet-st.

King's - Bench - Prison, Stones - End. Borough,-the corner of the Borough-road, about 2 of a mile on the R. from London-bridge.

King's-Bench-Row, Borough-Road,the first on the R. from Stones-end, leading by the S. side the King's Bench to Belvedere place.

King's-Bench-Walk, Temple,—the open space on the N. side the Temple gardens, entrance at 44,

Figet-st. by Mitre-court.

King's-Bench-Walk, Bennet's Row, St. George's Fields,—the fourth on the R. about  $\frac{1}{8}$  of a mile from Blackfriars road, it extends to Higler-lanc.

King David-Fort, Back-lane, St. George's in the Ea t,—about \( \frac{1}{3} \) of a mile on the L. below Cannonst. turnpike, and op. King David-

King David-Lane, Shadwell High-Street,—at 198, nearly op. the W. side of Shadwell-church-yard, it leads to Back-lane and Sun-tavernfield.

King David-Street, King David-Lane, Shadwell,—the first on the L. from 199, High-st. extending to Mercerstreet.

King Edward's-Stairs, Wapping,—at 221, Wapping-st. nearly op. Rotherhithe-church, about 1 of a mile below the London-docks.

King Edward-Street, New Bridge-Street, Blackfriars,—the first on the R. in William-street, by the bridge, extending to Tudor-ct.

King Edward-Street, Mile-End New-Town,—the second on the L. in Chapel-st. or Princes-row, from Great Garden-st. entering by 50, Whitechapel-road.

King Edward-Street, Wapping,-at 172, Wapping-st. op. King Edward-stairs, it extends to Cinna-

mon-st.

King's-Head-Alley, Rose-Lane, Spitalfields,—at the back or S. side of King's-head-court, a few doors on the L. from Wentworth-st.

King's-Head-Alley, Virginia-Street, Parson's Street, Upper East-Smithfield,—about ten doors on the R. from 47, Parson's-st. and is op. Pennington-st.

King's-Head-Court, John-Street, Westminster,—on the E. side, being the third on the L. in Wood-

st. from 63, Millbank-st.

King's - Head - Court, Broadway, Westminster,—on the N. side, about ix doors on the R. from Tothill-st. towards Queen-square.

King's-Head-Court, Shoe-Lane,at 98, the first on the L. about fifteen doors from 130, Fleet-st.

it leads to Gough-square.

King's - Head - Court, 326, High-Holborn. See Middle-Row-Place. King's-Head-Court, Holborn Hill.-

at 40, about  $\frac{1}{6}$  of a mile on the L. from Fleet-market, it leads to 63.

Fetter-lane.

King's

King's - Head - Court, Gray's - Inn-Lane, -about twenty-four doors on the R. from Middle-row, Holborn (late Plough-court or yard).

King's-Head-Court, St. Martin's-le-Grand,—at 17, the fourth on the L. seventeen doors from 66, New-

King's-Head-Court, Beech-Street, Barbican,—at 42, about eight doors E. from Golden-lane.

King's - Head - Court, St. Paul's-Church - Yard, -at 27, S. side, leading into Little Carter-lane.

King's - Head - Court, Shoreditch-High-Street,—at 244, about six doors N. from Worship-st. it leads to Cumberland-st.

King's-Head-Court, Long-Alley, Moorfields,—the third on the L. a few doors from Crown-st. to-

wards Worship-st.

King's-Head-Court, Gutter-Lane,at 14, the second on the R. fourteen doors from 132, Cheapside.

King's - Head - Court, Fish - Street-Hill, -at 34, about five doors on the R. from London-bridge, it leads into Pudding-lane.

King's Head-Court, Rose-Lane, Spitalfields,—the first on the L. a few doors from Wentworth st.

King's-Head-Court, Petricoat-lane, Spitalfields,—the second on the L. a few doors from Widegate-street, Bishopsgate, and is nearly op. Catherine-wheel-allev.

King's-Head-Court, Red-Lion-St. Spitalfields,—a few doors on the L. from the W. side of the church.

or from Paternoster-row. King's - Head - Court, Gravel - Lane,

Borough,—on the W. side, nearly op. Zoar-st. or a few doors N.

from Price's st.

King's - Head - Gardens, Holywell-Row, Holywell-Mount,—the first on the L. from Worship-square, towards Chapel-st.

King's-Head-Inn, Old-Change,-at

17, about ten doors on the R. from the S. E. corner of St. Paul'schurch-yard.

King's-Head-Inn, High-Street, Borough,-at 53, about 5 of a mile on the L. from London-bridge.

King's-Head-Yard, Duke-Street, Lincoln's-Inn-Fields.—the first on the R. a few doors from 52. W. side of Lincoln's-inn-fields.

King's-Head-Yard, Charles-Street. Hatton-Garden,—at 14, about six doors on the R. from 24, Hattongarden, towards Saffron-hill.

King's - Head - Yard, Duke - Street, Bloomsbury,—about three doors on the L. from 43, Great Russell-st.

King's-Head-Yard, High-Street, Lambeth,—the third on the R. a few doors from the church.

King's-Head-Yard, Tooley-Street,behind 178, being the corner of

Bermondsey-st.

King Henry-Court, King-Street, St. George's in the East,—the first on the R. a few doors from 29, New Gravel-lane.

King Henry - Yard, Nightingale-Lane, East-Smithfield,—about 1/8 of a mile on the R. from Upper East-Smithfield, and two or three doors N. from Burr-st.

King James's Stairs, Wapping-Wall,at 70, op. Star-st. Shadwell, about 14 of a mile below London-bridge, and nearly op, the King's Mills, Rotherhithe.

King John's Court, Holywell-Lane, Shoreditch,-at 13, being that number of houses on the R. from

93, Shoreditch.

King John's Court (Little), Holywell-Lane, Shoreditch,-the first on the L. in the last described, from 13, Holywell-lane, it leads to Wood's buildings.

King John's Court, Lime-Kilns, Limehouse-Causeway,—is facing the Lime-kilns-dock, at the E. end

of Fore-st.

King

King John's Palace, Tottenham-Court,—on the E. side the corner formed by the Hampstead-road and the new road, facing Tottenham-court.

King and Key Coach-Office, Fleetstreet,—at 142, about twelve

doors W. from Shoe-lane.

King and Queen-Stairs, Rotherhithe, on the E. side the Surrey Canal, about ½ a mile below the church, and op. Cole-stairs, Shadwell.

Kinning's Buildings, Swan-Lane, Rotherhithe,—a few doors on the R. from Rotherhithe-st, and near

the E. end of Adam-st.

Kirhy-Court, West-street, W. Smithfield,—a few doors on the R. from the N. W. corner of Smithfield, towards Saffron hill.

Kirby Street, Charles-Street, Hatton-Garden,—at 33, four doors on the L. from 25, Hatton-garden, it extends to Cross-st.

Kirk's Place, Pitt-Street, Prospect-Place, St. George's Fields,—a few doors on the L. from Pro pectplace, being a part of the E. side the said et.

Kirkman's Place, Tottenham-Court-Road,—at 54, between Windmill-street and Goodge-street, about \(\frac{1}{4}\) of a mile on the L. from Oxford-

Kittsford-Place, Hackney-Road,—forms part of the L. side, adjoining the chapel, about '3 of a mile from Shoreditch-church.

Kittleby-Court, Blue-Anchor-Yard, Rosemary-Lane,—the fifth on the R. a few doors from 48, Rose-

mary-lane.

Kingsgate-Street, High-Holborn, at 180, about  $\frac{5}{8}$  of a mile on the R. from Fleet-market, between Red-Lion-square and Bloomsburysquare, it leads to Gloucester-st. and Queen-square.

Kingsland - Road,—commences at Shoreditch-church, on the L. and

leads to Kingsland, Dalston, and Stoke-Newington.

Kingsland-Row, Old Gravel-Lane, at 114, about ten doors on the R. from 65, Ratcliffe-highway.

Knightsbridge,—commences by the turnpike at Hyde-park-corner, and includes both sides the high-road, towards Kensington, say about a mile in length.

Knightsbridge - Green, Knightsbridge,—about ½ a mile on the L. from Hyde-park-corner, nearly op. the Barracks, leading to the

Brompton high-road.

Knight's Court, Green-Bank, Wapping,-the continuation of Harrel's court, bearing to the R. it leads to Tench-st.

Knight's Court, Green-Walk, Christchurch, Surrey,—the second on the L. a few doors from Hollandst. near Blackfriars-bridge.

Knight-Rider-Court, Little Knight-Rider-Street, Doctors-Commons, at 15, a few doors on the R. from the Old-Change, or from Old Fishstreet.

Knight-Rider-Street (Great), Doctors-Commons, about ten doors on the R. from 14, on the S. side St. Paul's - church - yard, along Paul's Chain and Godliman-st.

Knight-Rider-Street (Little), Doctors-Commons,—is op. the last,

entering by Paul's Chain.

Knowle's Court, Little Carter-Lane, Doctors-Commons,—at 10, the second on the L. a few doors from 14, Old Change.

## L

AROUR-IN-VAIN-COURT,
Old Fish-Street-Hill, Upper
Thames-Street,—a few doors on
the L. from 204, Upper Thamesst. it leads to 10, Lambeth-hill.

Labour-

Labour-in-Vain-Hill, Upper Thames-Street. See Old Fish-Street-Hill.

Labour-in-Vain-Street, Shadwell-Market, -at the S. E. corner, being a few doors S. from 66, Shadwell High-st.

Labour-in-Vain-Street (Little), Shadwell,-on the S. side Shadwellwater-works, and about three doors

from Lower Shadwell.

Lad-Court, White-Hind-Alley, Bankside, Southwark, - about the middle of the E. side, viz. between Bankside and Maid-lane.

Lad-Lane, Wood-Street, Cheapside,at 19, the first on the R. from 122, Cheapside, it extends to 17,

Milk-st.

Lamb-Alley, Bishop gate-Without,at 144. W. side, being parallel to, or behind the houses which form the N. side of Sun-st.

Lamb-Alley, Blackman-Street, Borough,—at 31, the fourth on the L. about that number of doors from St. George's church towards the Stone -end.

Lamb-Alley (Little), Blackman-St.at 7, being that number of doors from St. George's church.

Lamb-Alley, Bermondsey-Street,at 185, the fourth on the L. from the church towards Tooley-st.

Lamb's Buildings, Inner Temple-Lane,—the:econd on the L. a few doors from 16, Fleet-st. it leads 'Fanfield-court and King's-Bench-walk.

Lamb's Buildings, Cherry - Tree-Alley, Bunhill-Row, St./Luke's,the first on the R. a few yards from 117, Bunhill-row, leading to Blue-anchor-alley,

Lamb's Court or Square, Clerkenwell Green,—at 2.3, on the S. side

the Sessions-house.

Lamb-Court, Lamb-Alley, Eishop-gate-Without, -the first on the R. from 144, Bishopsgate-st.

Lamb's Court, Red-Lion-Court, Spi-

talfields, - about the middle of the N. side, viz. between 19, Redlion-st. and 22. Wood-st.

Lamb's Court, Whitechapel-Road,at 65, N. side, about & of a mile on the L. below the church.

Lamb Green, Bermondsey,—the termination of Lamb-alley, from 185,

Bermondsey-street.

Lamb's Passage, Chiswell-Street,at 71, the third on the R. about 1 of a mile from the S. W. corner of Finsbury-square.

Lamb-Row, Wilmot-Street, Bethnal-Green,-at the S. end on the L. by the Lamb public-house, leading

towards Dog-row.

Lamb-Street, Spitalfields,-the E. continuation of Spital-square, entering by 103, Bishopsgate-without, it leads to Brown's lane and Brick-lane.

Lamb's Yard, Lamb's - Conduit-Street, Red-Lion-Square,—at 41, about eight doors on the L. from op. the Foundling-hospital.

Lamb's-Conduit-Passage, Red-Lion-Square,—at 25, the N. E. corner, extending to 13, Red-lion-st.

Lamb's-Conduit-Street, Red-Lion-Street, Holborn,—-the N. continuation of it, entering by 71, High - Holborn, leading to the-Foundling hospital.

Lambeth-Butts, Lambeth,-that part which divides Vauxhall-walk from Lambeth-walk, being the E. con-

tinuation of Broad-st.

Lambeth Chapel, Lambeth, --- is a few doors on the R. south from the Asylum, nearly op. the Three Stags, about \( \frac{1}{2} \) a mile from Westminster-bridge.

Lambeth - Hill, Upper Thames-Street,—at 212, about \frac{1}{3} of a mile on the L. from Blackfriars-bridge, leading to the Old-Change.

Lambeth - Marsh, Westminster-Bridge-Road, - the second on the L. about \( \frac{1}{4} \) of a mile from the bridge, bridge, leading from the turnpike

to Blackfriars-road.

Lambeth-Upper - Marsh, Westminster-Bridge-Road,—is op. the last, about 4 of a mile on the R. from the bridge, it extends to Stangatestreet.

Lambeth - Mews, Clarges - Street, Piccadilly,—at the N. end of it, leading to Queen-st. and Charles-

st. Berkeley-square.

Lambeth-Palace, Lambeth,—on the N. side of Lambeth-church, by the River-Thames, about \( \frac{1}{3} \) of a mile above Westminster-bridge.

Lambeth-Place, West-Square, St. George's Fields,—at the S. end of Gibraltar-row, near the Ele-

pliant and Castle.

Lambeth-Road, St. George's Fields, on the S. side the Obelisk, facing Blackfriars-road and leading towards Lambeth-church.

Lambeth Stairs, Lambeth,—on the W. side Lambeth-church, near ½ a mile above Westminster-bridge.

Lambeth or Lambert-Street, Goodman's Fields,—the second on the L. from behind 82, Lemon-st. it extends to Little Ayliffe-st.

Lambeth-Terrace, Lambeth,—the first on the R. in the High-road S. from the Asylum, and nearly op. the New-chapel, it extends to-

wards Lambeth-church.

Lambeth Walk, Lambeth, entrance by the first on the L. a few doors from the New - chapel towards Lambeth-church, it extends to Lambeth-butts.

Lambeth-Water-Works, Narrow-Wall, Lambeth,—a few doors below Coad's Artificial-stone-manufactory, and about \frac{1}{3} of a mile from Westminster-bridge.

Lambeth (South), Water-Works,-at the back of Kennington-place, Upper Kennington - lane, near

Vauxhall-gardens.

Lambeth-Workhouse, Workhouse-

Lane,—on the L. side, near Lambeth-walk, about 4 of a mile from Kennington-cross.

Lancashire-Court, New Bond-st. at 115, the third on the R. about \(^{1}\_{6}\) of a mile from 307, Oxford-st.

Lanc ster-Court, Strand,—at 474, a few doors on the L. from Charing-cross, it leads to St. Martin's-church-yard.

Lancaster-Court, Bankside, Southwark,—between Smith's Rents and Rose-alley, about 4 of a mile

above London-bridge.

Land-Revenue-Office, Whitehall, the second door on the L. from nearly op. the Admiralty towards Middle Scotland-yard.

Land of Promise, Hoxton-Town,—
is nearly op. Workhouse-lane,
about ½ a mile on the R. from

Old-st. road.

Langadale - Street, Cannon - Street-Road, St. George's in the East, the first W. parallel to part of it, extending from William-st. to James-street.

Langbourn - Ward - Tavern, Fenchurch - Street,—about ten or twelve doors on the L. from

Gracechurch-st.

Langbourn - Ward - School, Lime-Street,—-is by the church, two doors on the L. from 160, Fenchurch-st.

Langley-Buildings, Walworth-Common,—on the S. side of Surreysquare, by the Hen and Chickens public house, near East-lane.

Langley-Place, Commercial-Road, Mile-End Old-Town,-forms part of the N. side, between Greenfield-st. and Gloucester-st. near tof a mile on the L. from White-chapel-church.

Langley-Street, Long-Acre, -at 115, the fourth on the R.  $\frac{1}{0}$  of a mile from 40, Drury-lane, it extends

to Castle-st.

Langthorn-Court, Little Bell-Alley, LondonLondon-Wall, -- on the S. side Leathersellers-buildings, entering op. Bethlem-hospital.

Lansdown-House, Berkeley-Square,is on the S. side the said square.

Lansdown - Mews, Upper Guilford-Street, Russell - Square, -at 33, about i of a mile on the L. from Gray's-inn-lane, and nearly op. Lansdown-place.

Lansdown-Mews, Clarges-Street, Piccadilly, between 25 and 26, about seven doors on the R. north

from Boiton-row.

Lansdown-Passage, Berkeley-Street, Berkeley-Square, -a few yards on the R. from the square, leading to Bolton-row.

Lansdown - Place, Great Guilford-Street, Russell-Square,—the third on the R. about & of a mile from Gray's - inn - lane, extending to

Brunswick-square.

Lant-Street (Old), Blackman-Street, Borough,—at 109, the first on the R. about twenty doors from St. George's church towards King's Bench.

Lant-Street (New), Borough,—the W. continuation of the last de-

scribed.

Lant-Street (Little), Borough,—entrance by the second on the R. in Lant-st. from 109, Blackman-st. it extends from Blue-Ball-court to Lombard-st.

Lascell's Court, Broad-Street, St. Giles's,—at 42, about  $\frac{1}{8}$  of a mile on the R. east from the church, and nearly op. Plumbtree-

street.

Lascell's Place, Broad - Street, St. Giles's,-at 50, about fourteen doors on the L. west from Drurylane.

Latham's Place, Church-Way, Sommers-Town, -a few small houses behind 1, Sommers-Place West, New-road, to which there is a communication by a gateway.

Laudable Society for the Benefit of Widows,-held at 4, Crane-court, Fleet-st.

Laundry-Yard, Great Peter Street, Westminster,—the first on the L. about six doors from Marsham-st.

Lavender-Lane, Rotherhithe-Street,is op. 118, by the Horseferry, about 3 of a mile on the R. below the church.

Lavender-Wharf, Rotherhithe-St .-is nearly cp. 140, by the Pageants, about 21 miles below London-

bridge.

Lawn, South Lambeth, - is about 1 of a mile on the L. from Vauxhall-turnpike, towards Stockwellcommon.

St. Lawrence Jewry-Church, Catcaton-Street, --- the N. end of King-st. Cheapside, on the L. by the entrance to Guildhall.

Lawrence-Lane, Cheapside, -at 96, three doors W. of King-st. or the fourth on the R. from the Man-

sion house.

Lawrence-Pountney-Hill, Cannon-Street,-at the bottom of Green-Lettuce-lane, from 30, Cannon-st. or the top of Ducksfoot-lane, from 144, Upper Thames-st.

Lawrence-Pountney-Lane, Cannon-Street,-at 38, the third on the L. from Gracechurch-st. it extends to

141, Upper Thames-st.

Laxton - Court, Long - Lane, Bermondsey,—about five doors W. from the Halfpenny-hatch, and near  $\frac{1}{8}$  of a mile on the L. from St. George's church.

Laystall-Street, Leather-Lane, Holborn,—the N. continuation of it, bearing to the L. it extends from Meux's brewery to Mount-plea-

Layton's Grove, High-Street, Borough,——at 138, about sixteen doors on the R. from St. George's church towards London-bridge.

Layton's Yard, High - Street, Bo-

rough,

from the last described.

Lazenby - Court, Conduit - Court, Long-Acre,—is behind 7, the W. end of Long-acre, near the W. end of Hart-st.

Lead-Company's Office, St. Martin's Lane, Cannon-Street,—is behind 9, under the gateway, about six doors on the L. from 133,

Upper Thames-st.

Lead-Yard, Kingsland-Road,—-the third on the R. from Shoreditchchurch, and about ten doors S. from Union-st.

Lead-Yard, Plough-Street, Goodman's Fields,-the second on the L. a few doors from 45, White-

chapel High-st.

Leadenhall-Buildings, Gracechurch-Street,—at 80, about ten doors on the R. from Fenchurch-st, leading into Leadenhall-market.

Leadenhall-Market. See the last article; it communicates also with Leadenhall-st. at 6, and with Lime-st. at various places.

Leadenhall-Street, Gracechurch-St.at 98, op. Cornhill, where the numbers begin and end, viz. 1 and 158, it extends to Aldgate.

Leading-Street, Fox's Lane, Shadwell,—the first on the L. a few doors from 56, Shadwell High-st. on the E. side the church.

Leather-Lane, Holborn,—at 129, the fifth on the R. about 5 of a mile from Fleet-market, it extends to Back-lane, Clerkenwell.

Leathersellers-Alms-Houses,—on the N. side of Hart-st, facing Londonwall, or behind 63, Wood-street,

Cheapside.

Leathersellers - Buildings, London-Wall,—is nearly op. the centre of the S. side of Bethlem-hospital, it leads to Little Bell-alley.

Leathersellers - Hall, St. Helen's Place,—at the E. end of it on the L. from 46, Bishopsgate-st. within.

rough, --- at 142, four doors S. | Leaves-Court or Square, Fore-Street; Lambeth, -is between Free-court and Francis's Stone-yard, about 4 of a mile on the L. from the church.

Leblond's Buildings, William-Street, Shoreditch,—at 19, the last on the R. from 137, Shoreditch, about four doors from the Curtain road. Lce's Court, St. Catherine's Lane,

St. Catherine's,—the second on the R. from St. Catherine's church towards Upper East-Smithfield.

Lee's Mews, North Audley-Street, Grosvenor-Square,—a few yards on the L. from the N. W. corner of the square, or the third on the R. from 262, Oxford-st.

Lee's Row, St. George's Fields,—is behind Hatfield place, a few doors on the L. from the Obelisk towards Westminster-bridge.

Leg-Alley, Long-Acre, -at 31, ten doors W. from James-st. it extends

to Hart-st.

Leg-Alley, Shoreditch, -at 240, about ten doors on the L. north from Worship -- st.

Leg-Court, Oxford-Street,—at 417, about twenty-four doors on the

L. from St. Giles's.

Leg-Court (Three), Whitecross-St. St. Luke's,-at 207, about thirteen doors on the L. from Beechst. or from Chiswell-st.

Leg of Mutton-Gardens, Kingsland-Road,—at the back of Tyler's buildings, about ; of a mile on the L. from Shoreditch-church.

Leghern-Alley, Rotherhithe-Street,at 215, near Globe-stairs, about 3 of a mile below the church.

Leicester-Court, Castle-Street, Leicester-Square,—at 10, the first on the L. a few doors from Green-st. or from Hemming's Row.

Leicester-Place, Leicester-Square,between 9 and 10, the N. E. corner of the square, it extends to the middle of Lisle-st.

Leicester-Square,—is op. the E. end

of Panton-st. from 25, in the Haymarket, communicates with St. Martin's lane at 88, by Cranbourne-st. and St. Martin's court.

Leicester-Street, Leicester-Square, at the N. W. corner of the square,

extending to Li le-st.

Leicester-Street, Swallow-Street, intersects it at 31, being that number of houses from 13, Piecadilly, it extends from Heddon-st. to Warwick-st.

Leigh-Street, Red-Lion-Square,—at 13, the middle of the S. side, leading to Dean-st. and 93, High-

Holborn.

Leith & Berwick-Wharf, Lower East-Smithfield,—nearly op. Eurr-st. about \( \frac{1}{2} \) of a mile below the Tower.

Lemon - Court, Old Nicol - Street, Bethnal-Green,—the second on the L.ea t from Cross-st. entering by 17, Church-st.

Lemon - Court or Row, Lemon-Street, Goodman's Fields,—at 1, the S. end of it, leading into Abel's buildings and Rosemary-lane.

Lemon-Court (Great), Princes-St.
Lambeth,—the second on the L.
about twenty doors from Broadst. towards Vauxhall.

Lemon-Court (Little), Princes St.

Lambeth —on the S. side the last

described.

Lemon-Street, Goodman's Fields, the continuation of Red-1 i n-st. from 3.), Whitechapel High-st. extending to White-Lien-st. Rosemary-lane.

Lemon-Street, Loman's Pond, Eorough,—at the E. end of it, from Gravel-lane, and on the W. side St. Saviour's Workhou e, near

Little Guildford-st.

Lemon-Tree-Yard, Bedfordbury, St. Mar-in's Lane,—three doors on the L. from 53, Chandos-st. Covent-garden.

Lenham's Buildings, Mount-Street, Bethnal-Green,—at 10, a few doors on the R, from 41, Church-st-St. Leonard's Charity-School, Shoreditch,—the first house on the R. in Kingsland-road from Shoreditch-church.

St. Leonard's Church, Shoreditch, is about a mile on the R. north from Cornhill along Bishopsgate

and Shorediich High st.

Leonard-Court, Paul-Street, Finsbury,—on the N. side of Leonard-square on the L. towards Old-street-road.

Leonard-Square, Paul-Street, Finsbury,——an open space where Paul-st. and Leonard-st. intersect each other, a few doors E. from the Tabernacle.

Leonard - Stree', Shoreditch,—the continuation of Tabernacle-row, City-road, extending to Susannah-

row and the Curtain-road.

Leonard-Street (Little), Paul-Street, the first on the R. from Leonardsquare towards Old-st. it extends to Charles-st.

Leapard-Court, Baldwin's Gardens, Leather-Lane, Holborn,—at 37, about six doors on the R. from 76,

Leather-lane.

Leopard-Court, Rotherhithe-Street,—at 173, under the archway, between Globe-stairs and the Horseferry, about \(\frac{3}{4}\) of a mile on the R. below the church.

Lestock-Place, Pleasant-Row, East-Lane, Walworth,—at the N. end of it, entrance near King-st.

Levant - Company's - House, St. Helen's Place,—is behind the N. side, or a few doors on the L. from 46, Eishopsgate-within.

Lewer-Row, Lambeth-Butts,-on the N. side, being the continuation of Broad-st. on the L. to Lambeth-

walk.

Lewington's Buildings, City-Road, on the W. side the turnpike by St. Luke's ho pital, being the first on the L. from Oldsst.

Life-

Tife - Guards - Stables, King - Street, Portman - Square,—four or five doors on the R. from Baker-st.

Life.Guards-Stables, Portman-Street, Portman - Square,—about four doors on the R. from 220, Oxford-st. towards the square.

Lilly-Street, Great Saffron-Hill,—at 40, the sixth on the R. ahout \( \frac{1}{5} \) of a mile from Holbern - hill,

along Field-lane.

Lillyput-Lane, Noble-Street. Foster-Lane,—at 6, the third on the R. from 147, Cheapside, it leads to

Staining-lane.

Lime-Street, Fenchurch-Street,—at 160, the first on the L. from 66, Gracechurch-street it extends to Leadenhall-st.

Lime-Street-Passage, Lime-Street, at 18, the second on the L. from Fenchurch-st. it leads to Skinnersplace, Leadenhall-market.

Lime-Street-Square, Lime-Street, at 48, about eight doors on the L. from 21, Leadenhall-st. it leads to Billiter-square and Fenchurch-st.

Limehouse-Causeway,—the E. continuation of Fore-st. bearing to the R. and entering by a narrow passage, it extends to the Commercial-road by the W. India-docks.

Limehouse-Hole, Limehouse,—the S. continuation of Three Colt-st. extending from the Lime-kilns towards Mill-wall on the bank of

the Thames.

Limehouse-Hole-Stairs, a few yards on the R. below the Lime-kilnsdock, by Mitchell's rope-walk, nearly op. Cuckold's Point, Rotherhithe.

Lime-Kilns-Dock, Limehouse,—at the E. end of Fore-st. on the R. by the side of the Thames, or the

S. end of Three Colt-st.

Lime-Kilns-Court, Limehouse,—-a few yards on the R. from the E. end of Fore-st. by the Ship and Lamb public-house, Lime - Tree - Court, Narrow-Wall, Lambeth, -- on the E. side Mr. Peach's yard and W. of Cupersbridge.

Lincoln's Inn,—on the W. side of Chancery-lane, op. 40, about 1 of

a mile on the L. from 194, Fleet-street.

Lincoln's-Inn-Fields,-communicates with High-Holborn at 282, by Great Turnstile, to 124, Drurylane by Princes-st. and Duke-st. to 50, Carey-st. Chancery-lane by Serle-st. the numbers begin at the N. W. corner.

Lincoln's-Inn-Gardens,—on the W.

side of Lincoln's inn.

Lincoln's-Inn-Hall, Lincoln's-Inn,is nearly facing the entrance from

op. 40, Chancery-lane.

Lincoln's-Inn New Square or Buildings, — the second on the R. in Carey-st. from 99, Chancery-lane, leading to Lincoln's Inn, and to Serle-st. on the L.

Lincoln's-Inn Old Square or Build-

ings. See Lincoln's-Inn.

Linnean-Society,—at 9, Gerrard-st. Soho, a few doors on the R. from Newport-market towards Princesstreet.

Linny-Court, Queen-Street, Bloomsbury,—at 21, about five doors on the L. from the W. end of Hart-st. Linton-Place, Bell-Street, Padding-

Linton-Place, Bell-Street, Paddington,—a few doors on the L. from Edgware-road, towards Lissongreen.

Lion-Street, Holborn. See Lyon-St. Lion-Street, Kent-Road, the second on the R. a few doors from the Elephant and Castle, it extends to Gloucester-rew.

Lion and Lamb-Court, Playhouse-Yard, Golden-Lane, St. Luke's, the first on the R. in the said yard

from Golden-lane.

Liquor - Pond - Street, Gray's - Inn-Lane,—at 68, about \( \frac{1}{4} \) of a mile on the R. from Middle-row, Holborn, Leather-lane.

Lisle-Street, Leicester-Square, -the first parallel to the N. side of it, or the first on the R. in Princes-st. from the E. end of Coventry-st.

Li le-Street (New),—the E. end of

the last described.

Lisson-Green, Paddington or Marybone,—about f of a mile on the L. from 82, Edgware-road by Southampton row, and facing the Yorkshire-stingo.

Lisson-Grove, Lisson-Green, Paddington,-on the N. side the Newroad, nearly op. the Yorkshire-

stingo.

Lisson Mews, Southampton-Row, Edgware-Road,—the first on the L. a few doors from the said road, towards the Yorkshire-stingo.

Lisson-Place, Lisson-Green, Paddington,—the second on the L. north from Bell-st, along Little

ames-st.

Lisson-Row, Lisson-Green, -about  $\frac{1}{8}$  of a mile on the L. north from the turnpike by the Yorkshirestingo, nearly op. the White-leadmanufactory.

Lisson-Street, Lisson-Green,—the first on the L. in Southampton-row, from the Edgware-road, towards the Yorkshire-stingo, it extends

to Chapel-st.

Lisson-Street (Upper), the continuation of the last from Chapel-st. to

Bell-st.

Litchfield-Street, King-Street, Soho,the third street on the R. from Prin s-st. and nearly op. Greekstreet, leading to West-st. Sevendials.

Literary-Fund, -36, Gerrard-street, Soho, about the middle of the S. side, twelve doors on the L. from Little Newport-st.

Literary-Panorama-Office,—at 108, Hatton-garden, being the first door on the L. from 111, Holborn-hill.

born, it extends to the N. end of | Little-Court, Castle-Street, Leicester-Square,-four doors on the L. from Great Newport-st. Long-acre.

> Lloyd's Court, Denmark-Street, St. Giles's,—the first on the L. by the church, it leads to Crown-st.

Soho.

Lloyd's Evening - Post Newspaper-Office, -at 12, Warwick-square, facing the entrance from Warwicklane.

Lloyd's Yard, Black-Swan-Alley, London-Wall,—a few doors on the L. from op. Bethlem-hospital.

Lock's Fields, Walworth, -nearly the whole of the space between Walworth High-st. or road and the Kent-road, on the N. side of East-lane.

Lock's Gardens, Bowling - Green-Lane, Clerkenwell,—the third on the L. from op. the Workhouse,

Coppice-row.

Lock-Hospital, Grosvenor-Place,about 4 of a mile on the R. from Hyde-park-corner, and near the same distance from Pimlico.

Lock's Place, Lock's Fields, Walworth,—the first on the R. from Walworth High-st. or road, along

York-st.

Lock's Row, Lock's Fields, Walworth, -the S. side Lock's Place.

Lock's Yard, Blackman-Street, Borough,—at 62, about  $\frac{1}{5}$  of a mile on the L. from St. George's church, and nearly op, the King's Bench.

Lockwood - Court, Great Saffron -Hill,—at 47, about  $\frac{1}{4}$  of a mile on the R. from Holborn-bridge,

along Field-lane.

Loman's Pond, Gravel-Lane, Borough,-the second on the L. south from Charlotte-street, Blackfriarsroad, extending to Lemon-st.

Loman's Street, Borough.

last described.

Lombard or Lomber-Court, Tower-Street, Seven-Dials,—at 21, about five doors on the R, from the W.

end

end of Castle-st. leading to the Seven-dials.

Lombard or Lomber-Street, Seven-Dials, -at 12, Tower-street, op. Lombard - court, it extends to West-st.

Lombard-Street, Gracechurch-St .at 21, the fourth on the L. from London-bridge, it extends to the Mansion-house.

Lombard - Street, Fleet - Street, -- 2t 56, about the middle of the S. side, eleven doors W. from Waterlane, it extends to Essex-st.

Lombard-Street, Mile-End New-Town,-the third on the L. from 55, Brick-lane, Spitalfields, along Montague-st. and Well-st.

Lombard-Street (Great), Mint-Street, Borough,—the termination of it on both the R. and the L. entering

op. St. George's church.

Lombard-Street (Little), Mint-Street, Borough,—the N. end of the last described, extending from Queenst. to Peter-st.

London-Annuity-Office for Widows,-25, Old Fish-street, three or four doors n. from the Old-Change.

London - Assurance-Office, Birchin-Lane, -two doors on the R. from 62, Lombard-st. or ab ut eight d ors from 36, Combil.

London-Bridge, the mist eastern or the lowest bridge over the Thames, extending from Fish-street-hill to

High-st. Borough.

LondonChronicle Newspaper-Office,at 151, Fleet-st. by Bolt-Court, about \frac{1}{8} of a mile on the R. from Fleet-market,

London-Coffee-House, Ludgate-Hill,the second door from the Old Bailey, towards Sr. Paul's-church-

London-Court, White's Yard, Rosemary-Lane,—the first on the R. from 57, Rosemary-lane.

London-Docks, Wapping, -- between 72, Wapping-st, and the church,

near 11 of a mile below Londonbridge, the principal land-entrance is by Upper East-Smithfield, the corner of Nightingale lane, about 4 of a mile E. of I ower-hill.

London Dock-House, Great Winchester-Street, Broad-Street,-at 33, four door on the L. from 54.

Old Broad-st.

London - Dock - Office, -110, Fenchurch-st. nearly op, Mark-lane.

London-Electric-Institution,—at 16, Bunhill-row, being that number of doors on the R. from 63, Chiswell-st. also at 23, Tabernaclerow, two doors on the Lifrom 36. City-road.

London - Evening-Post Newspaper-Office,—a few yards on the R. in Union-st. Blackfriars, from the

middle of New Bridge-st.

London-Female-Penetentiary, Pentonville High-Street or Road, -on the W. side the chapel, about 1 of a mile on the R. from Islington.

London - Hospital. Whitechapel -Road,—about fof a mile on the

R. below the church.

London-Hotel. Albemarle-Street,is five doors on the R. from op. St. James's street, or from 62. Piecadilly.

London - House - Yard, St. Paul's-Church-Yard,—at 71 and 79, the first on the L. from Ludgate-st. leading to 42, Paternoster-row.

London - Infirmary, Charterhouse-Square,—at 40, the second house on the L. from Carthusian-st. entering by 107, Aldersgate-st.

London-Institution, Old-lewry,under the gateway, about seven or eight doors on the R. from 81,

Cheapside.

London-Journal Newspaper-Office,a few yards on the R. in Unionst. Blackfriars, from the middle of New Bridge-st.

London-Life-Association,-at 48, St.

Paul's

Paul's-church-yard, at the N. E.

corner by Cheapside.

London-Mews, London-Street, Tottenham-Court-Road, at 18, about fourteen doors on the L. from 108, Tottenham-court-road.

London-Packet Newspaper-Office,at 12, Warwick-square, facing the entrance from Warwick-lane.

London-Road, St. George's Fields, on the S. side the Obelisk, Blackfriars-road, bearing to the L. it extends to the Elephant and Castle.

London-Society-Protestant-School, a few doors on the L. in Ropemakers.st. from the N. W. corner

of Moorfields.

London-Stone, Cannon-Street,—between 81 and 82, by the church forming the corner of St. Swithin'slane.

London - Street, Tottenham - courtroad,—at 108, about ½ a mile on the L. from Oxford-st. or the third on the R. from the Newroad, it extends to Clevelandstreet.

London-Street (Old), Fenchurch-Street,—at 59, the fifth on the R. about \(\frac{1}{4}\) of a mile from Gracechurch-st.

London-Street (New), Fenchurch-Street,—the S. continuation of the last described, entrance by a flight of steps, it extends to Hart-street, Crutched-friars.

London-Street, Queen-Street, Ratcliffe,—the first on the L. east, a few doors from Ratcliffe-cross, it extends to Rose-lane.

London-Street, London-Road, St. George's Fields,—the second on the R. from the Elephant and Castle towards the Obelisk, it leads to St. George's market.

London-Street, Dock-Head, Rermondsey,—entrance by the first bridge on the R. in Mill-st. from Dock-head.

London-Tavern, Bishopsgate-St .-

on the W. side, two doors on the L. from Cornhill.

London-Tavern (New), Cheapside, behind 140, about nine or ten doors on the L. from St. Paul'schurch-yard.

London-Terrace, Hackney-Road,—
forms part of the S. side, op. Great
Cambridge-st. about ½ a mile on
the R. from Shoreditch-church.

London - Terrace, Cannon - Street-Road, St. George's in the East,—the first W. parallel to part of it, or the first on the R. in the Commercial-road, towards White-chapel.

London-Wall, Moorfields, on the S. side of Bethlem-hospital, or the fourth street on the R. in Woodst. from 122, Cheapside, extending

to 47, Old Broad-st.

London - Workhouse, Bishopsgate-Street,—at 173, about  $\frac{1}{8}$  of a mile on the L. north from the church.

Long-Acre, Drury-Lane,—at 40, about that number of doors on the R. from St. Giles's, or about \( \frac{1}{3} \) of a mile on the L. from the New-church in the Strand, it extends to St. Martin's lane, where the numbers begin and end, viz. 1 and 1.45.

Long Alley, Moorfields, the second on the R. from the N. E. corner towards Wilson-st. it extends to Crown-st.

Long-Alley. Worship-Street,—is op. the last from Crown-st. or the continuation of it to Worship-st. nearly facing the Curtain-road.

Long-Ailey-Square,—the second on the L. about twelve doors N. from Crown-st. it leads to Christopher's alley and Wilson-st.

Long-Alley, Cable-Street, Wellclose-Square,—is parallel to part of the N. side of it, say from 42 to 51, nearly op. the said square.

Long-Alley, Lower Shadwell,—on the E. side of New-st. nearly op.

Shadwell-

Shadwell-dock-stairs, leading to the Orchard.

Long's Buildings, Whitecross-Streer, St. Luke's,—at 104, near the middle, between Chiswell-st. and Banner-st. and op. Playhouse-yard.

Long's Court, St. Martin's Street, Leicester-Square,—at 36, four doors on the L. from 38, in the

square.

Long's Court, Rotherhithe-Street.—
the first on the R. about six doors

E. of the church.

Long-Lane, West-Smithfield,—at 66, on the E. side, extending to

op. 77, Aldersgate-st.

Long-Lane, Bermondeey,—the continuation of White-st. from behind St. George's church, Borough, to 149, Bermondsey-st. about eight doors S. from Eermond ey-church.

Long - Wa'k, Half - Moon - Alley, Whitecross-Street, Cripplegate,—the first on the L. from 48, Whitecross-st. towards Chapel-st. and

Grub-st.

Long-Walk, Bermondsey-square, at the N. E. corner, leading eastward, somewhat parallel to the S. side of Bermond ey-church-yard.

Long's Yard, Lamb's-Conduit-St. about ten doors on the L. from Guilford-place, op. the Foundling-

hospital.

Looker's Court, King-Street, Golden-Square, -at 84, five doors N. from Orange-court, about \( \frac{1}{3} \) of a mile on the R. from 323, Oxford-st.

Lord's Cricket-Ground, Marybone-Park,—on the N. side the Newroad, entrance by Upper Quebec-

street

Lothbury,—on the N side the Bank of England, or the first on the R. along the Old-Jewry, from 81, Cheapside.

Lottery-Office, Somerset-Place,—the second door on the L. in the square,

from the Strand.

Love-Court, George-Alley, Fleetmarket,—a few doors on the L. from 70, -Fleet-market.

Love-Court, Mutton-Lane, Clerkenwell,—the second on the L. from Ray-st. N. W. corner of Clerkenwell-green.

Love-Court, Petticoat-Lane,—is behind 121, about twenty-five doors on the R. from 41, Aldgate Highst. it leads to Goulston-square.

Love-Court, Tooley-Street,—at 157, nearly op. Green-bank, about \(\frac{1}{3}\) of a mile on the R. from London-

bridge.

Love-Lane, Broad-Sauchuary, Westminster,—is a small alley or court between the W. end of the Abbey and Princes-st.

Love-Lane, Wood-Street, Cheapside,—at 36, the second on the R. from 122, Cheapside, it extends to 66,

Aldermanbury.

Love - Lane (Little), Wood - Street, Cheapside,—on the N. side the last described, by the church.

Love-Lane, Little Eastcheap.—at 19, the third on the R. from 47, Gracechurch-st. it extends to 102, Lower Thames-st.

Love-Lane, Shadwell High-Street. at 117, the first on the L. about \(\frac{1}{3}\) of a mile E. from the church, it

extends to Brook-st.

Love-Lane, Old Gravel-Lane, Wapping, or St. George's in the East, at 160, about three doors W. of Green-bank.

Love-Lane, Willow-Street, Bankside, Southwark, - the first on the R. from Holland-st. Blackfriars-bridge. it leads through Keen's White-leadmanufactory to Maid-lane.

Love-Lane, Rotherhithe-Street,—at 384, op. Rotherhithe-stairs, it extends to Paradise-st. near Mill-

pond-bridge.

Love-Place, Hackney-Road,—part of Middlesex-place, and the W. side of the said road, about ½ of a

mile

mile on the L. from Shoreditch- Ludgate-Hill, -- at the S. end of church.

Lovel's Court, Paternoster-Row,-at 20. the third on the R. from Cheapside, about three doors E. from Ivy-lane.

Lovers-Court, White-Horse-Street, Ratcliffe, -at 9, a few doors on the L. from Butcher-row, towards

the Commercial-road.

Lovelands-Yard or Court, Royal-Hospital-row, Chelsea, -is a narrow passage near the Hospital, extending to Turks-row.

Lowdels or Lowdles-Court, Great Guildford-Street, Borough, --- the first on the R. a few yards N. from

35, Queen-st.

Lowdell-Place, Broad-wall, Lambeth or Christ-Church,—the first on the L. from Great Charlotte-st. Blackfriars-road.

Lower Turning, Shakespear's Walk, Shadwell,—the last on the L. from High-st. entering by 49, on the

W. side the church.

Lownds-Court, Carnaby-Street, Carnaby-market,-at 24, the second on the L. a few doors from Great Marlborough-st.

Loxwood-Place, Fitzroy-Place, New-Road, Marybone,—the first on the R.a few yards from the New-road.

Lucas-Flace, Commercial-Road, St. George's in the East, -forms part of the S. side, a few yards on the R. from the Halfway-house towards Limehouse.

Lucas-Street, Commercial-Road, St. George's in the East,—the first on the R. from the Halfway-house

towards Limchouse.

Lucas-Street, Paradise-Street, Rotherhithe, -at 80, op. Love-Lane, the first street on the R. a few doors

helow Mill-pond-bridge.

Ludgate (Old), Half-Moon-Street, Eishopsgate,—the second on the R. a few doors from behind 170, Bishopsgate-st, without,

Fleet-market, or the E. continuation of Fleet-st. it extends to St. Martin's church.

Ludgate-Place, Ludgate-Hill,-three doors on the R. from Bridge-st. towards St. Paul's-church-yard.

Ludgate-Street, St. Paul's-churchyard,-at the W. end, extending to St. Martin's-church and Ludgate-hill.

St. Luke's Charity-School, Golden-Lane,—five doors on the L. from

Old-st.

St. Luke's Church, Old-Street,about the middle of the N. side, viz. hetween the City-road and Goswell-st.

St. Luke's Hospital, Old-Street,on the N. side, near the Cityroad, about 4 of a mile on the L. from Finsbury-square.

St. Luke's Place, Stepney, -nearly facing the W. side of the church.

Luke-Street, Paul-Street, Finsburysquare,-at 49, the first on the R. north from Worship-st. leading towards the Curtain-road.

St. Luke's Workhouse, City-Road,about  $\frac{2}{3}$  of a mile on the R. from Finsbury-square, and on the W. side of the Shepherd and Shepherdess.

Lumley's Alms-Houses, City-Road,on the N. side the Shepherd and Shepherdess Tea-gardens.

Lumley-Court, Strand, at 398, about twelve doors W. from Southampton-st. and \(\frac{1}{2}\) a mile on the R. from Temple-bar.

Lumley-Court, Bowling-Pin-Alley, Chancery-Lane,—the first on the L. a few doors from White's Alley, or from Bream's Buildings, entering by 27, Chancery-lane.

Luxford-Row, North-Green, Worship-Street,—the second on the L. from 12, Worship-st. near Paul-st.

Lyceum, Strand,—entrance at 352, about ! of a mile on the R. from TempleTemple-bar, or five doors E. from

Exeter-change.

Lyon's Inn, Holywell-Street, Strand, at 16, being that number of doors on the R. from the W. side of St. Clement's church.

Lyon's Quay, Lower Thames-St. at 12, being that number of houses on the R. below London-

bridge.

Lyon-Street, High-Holborn,—at 143, the first on the L. near  $\frac{1}{8}$  of a mile from Broad-st. St. Giles's.

## M

M ACCLESFIELD - STREET, Gerrard-Street, Soho,—at 15, about eight doors on the L. from Princes-st. it leads to Dean-st.

Macord's Rents, Choppins-Court, Old Gravel-Lane, the first on the R. a few doors from behind 25, Old Gravel-lane, near Wapping.

Maddox-Street, Hanover-Square,-is the third on the R. in Swallow-st. from 322, Oxford-st. it extends to St. George's church.

Maddox-Street (Little), Hanoversquare,—is facing St. George's church and the last described, it extends to 43, New Bond-st.

Magdalen-Alley or Passage, Great Prescot-Street, Goodman's Fields,at 18, about the middle of the S. side leading to Chamber-st.

Magdalen-Circus, Magdalen-Street, Tooley-Street,—about the middle of it, and behind 151, Tooley-st.

Magdalen - Hospital, Blackfriars - Road,—about ½ a mile on the R. from Blackfriars-bridge, and near ¾ of a mile on the L. from the Obelisk.

Magdalen-Place, Tooley-Street,—at 143, nearly op. Steney-lane, about 5 of a mile on the R. from London-bridge.

Magdalen-Row, Great Prescot-Street,

Goodman's Fields,—forms part of the S. side, near the middle, by Magdalen-aliey.

Magdalen-Street, Tooley-Street, at 148, nearly op. Stoney-lane, extending to 23, Bermondsey-st.

Magna-Place, Hoxton-Town,—near Saunders's Gardens, a few doors on the R. from Old-st. road.

St. Magnus-Church,—at the N. end of London-bridge, being the corner

of Lower Thames-st.

Magpye - Alley, Wentworth - Street, Spitalfields,—two or three doors E. of Rose-lane, and nearly op-Essex-st. from 115, Whitechapel High-st.

Magpye-Court, Aldersgate-Street, at 180, nearly op. the Castle and

Falcon-Inn.

Magpye - Court, Shoreditch High-Street,—at 10, about ½ of a mile on the R. from Bishopsgate-church, it leads to Blossom-st.

Magpye and Stump Coach-Office, at 117, Newgate-st. about ten or twelve doors on the L. from the

Old-Bailey.

Mahogany-Court, Whitecross-Street, St. Luke's,—at 81, about twelve doors on the R. from Chiswell-st. towards Old-st.

Maid-Lane, Southwark,—is somewhat parallel to Bankside and the Thames, extending from near Clink-st. to Gravel-lane, about 4 of a mile in length.

Maida-Place, Printers-Place, Bermondsey,—nearly op. the Gregorian-Arms, about ½ a mile below Dock-Head, and near the W. end

of Jamaica-row.

Maiden-Lane, Southampton-Street, Covent-Garden,—at 30, about ten doors on the L. from 388, in the Strand, leading into Chandos-st.

Maiden - Lane, Battle - Bridge, St. Pancras, - on the E. side the Smallpox-hospital, nearly facing the N. end of Gray's-inn-lane.

D d Maiden-

Maiden-Lane, Wood-Street, Cheapside,—at 110, the third on the L. from 122, Cheapside, it extends

to Foster-lane.

Maiden-Lane, Queen-Street, Cheapside,—intersects it at 37, about \( \frac{1}{5} \) of a mile from 70, Cheapside, it extends from Garlick-hill to College-hill.

Maiden-Row, Borough-Road, St. George's Fields,—the first on the L. from the King's Bench towards

the Obelisk.

Maidenhead-Court, Berwick-Street, Oxford-Street,—at 99, four doors N. from Peter-st.

Maidenhead-Court, Snow's Rents, York-Street, Westminster, the first on the R. from nearly op. Queenequare.

Måidenhead-Court, Aldersgate-St. at 28, about eleven doors N. from Falcon-st. it extends to Nicol-

square.

Maidenhead-Court, Little St. Thomas Apostles,—at 19, three doors E. from 69, Queen-st. Cheapside.

Maidenhead - Court, Moor - Lane, Fore-Street, Cripplegate,—about three doors on the R. from 86, Fore-st.

Maidenhead-Court, Wheeler-Street, Spitalfields,—at 67, five doors N. from Flower-de-Lis-st. entering by

10, Shoreditch High-st.

Maidenhead - Court, Broad - Wall, Christ-Church or Lambeth,—is about the middle of the W. side, a few doors S. from Stamford-st. Blackfriars-road.

Maidenhead-Court, Great Garden-Street, St. Catherine's,—about the middle of the N. side, viz. between St. Catherine's lane and Butcher-

row.

Maidenhead-Court, Wapping,—at 102, about four doors on the L. helow the entrance to the London-docks.

Maidenhead - Court, Farmer-Street,

Shadwell,—at 61, the fourth on the L. from 38, Shadwell High-st. Maidman's Row, Mile-End-Road, the first on the R. below Beneroft's

alms-houses, near two miles from Aldgate, it extends towards

Rhodes-Wells.

Maidstone - Buildings, High - Street, Borough,—at 228, about fourteen doors on the R. south from St. Margaret's-hill, and 4 of a mile from London-bridge.

Maidstone-Court, Old Nicol-Street, Bethnal-Green,—a few doors on the R. in it from Cock-lane.

Maidstone - New - Wharf, Queen-Hithe,—entrance by 60, Upper Thames-st. about  $\frac{3}{8}$  of a mile below Blackfriars-bridge.

Major Foubert's Passage, Swallow-Street,—at 61, op. Conduit-st. it

extends to 81, King-st.

Malaga-Court, Nightingale-Lane, Upper East-Smithfield,—at 36, a few doors on the L. below the entrance to the London-docks.

Manchester-Buildings, Cannon-Row, Westminster,—the second N. parallel to part of Bridge-st. extending to the Thames.

Manchester - Mews, Manchester - Street, Marybone,—two or three doors on the R. from the N. W. corner of Manchester-square.

Manchester - Mews North, Manchester-Street,—at 14, being that number of doors on the R. from the N. W. corner of Manchestersquare.

Manchester-Square,—the N. end of Duke-st. from 171, Oxford-st. and at the S. end of High-st. and Thayer-st. on the R. from the New-road.

Manchester - Street, Manchester - Square,—at the N. W. corner, extending to Dorset-st.

Manor - Buildings, King's Road, Chelsea,—is behind Manor-Place. See the next article.

Manor-

Manor-Place, King's Road, Chelsea, about & of a mile on the R. from Smith-st. towards Battersea-bridge, and nearly op. Robinson's lane, from Cheyne-walk.

Manor-Place, Walworth High-Street or Road,—the fifth on the R. near ½ a mile from the Elephant and Castle, it leads to Penton-

place.

Manor-House-Academy, Kennington-Lane,—is nearly op. Carli-lechapel, about & of a mile on the R. from the Plough and Harrow public-house.

Manor - Row, Manor - Place, Walworth, is the S. or op. side of the

way to the said place.

Manor-Row, Deptford Lower Road, the first on the R. from the seven houses, towards the Halfwayhouse.

Manor-Row, Little Tower-Hill, on the E. side, leading to Upper

East-Smithfield.

Manor-Row (Little), on the E. side the last described.

Manor-Street, Chelsea,—between 13 and 14, Cheyne-walk, by the side of the Thames, a few doors E. from the church,

Manor-Terrace, King's Road, Chelsea,—is nearly op. Manor-place, extending from Robinson's lane,

towards Battersea-bridge.

Mansel-Street, Goodman's Fields, the S. continuation of Somerset-st. from Aldgate High-st. or at the E. end of Swan-st. from 47, in the Minories.

Mansfield-Mews, Mansfield-Street, Marybone,—is between 11, in the said street, and 16, Harley-st.

Mansfield-Place, Borough-Road, St. George's Fields,—forms part of the R. side, near the Obelisk, extending towards the King's Bench.

Mansfield-Street, Marybone,—the first E. parallel to part of Harleyst. say from 9 to 23, extending

from 2, Queen-Ann-st. West, to New Cavendish-st.

Mansfield-Street, Borough-Road, St. George's Fields,—the first on the R. from the Obelisk towards the King's Bench, it leads to St. George's market.

Mansion-House (the Residence of the Lord Mayor),—the large stone building at the W. end of Lom-

bard-st. and Cornhill.

Mansion-House-Alley, Kennington High-Road,—by the Mansion-house public-house, about  $\frac{1}{8}$  of a mile S. on the R. from Kennington-lane.

Mansion-House Coach-Office, Mansion-House-Street,—a door or two on the R. from Cornhill, nearly

op. the Mansion-house.

Mansion-House-Row, Kennington High-Road,—near the two mile stone, about \(\frac{1}{3}\) of a mile on the Resouth from Newington-church, it extends to Kennington-lane.

Mansion-House-Street,—the W. continuation of Cornhill to the Poultry

and Cheapside.

Manson's Ways, Bermondsey or Rotherhithe-Wall,—on the E. side of Mill-Stairs and St. Saviour's dock, near a mile below Londonbridge.

Marble-Street or Court, Webb-Street, Borough,-the first on the R. about six doors from Weston-st. or from the Maze, towards 248, Ber-

mondsey-st.

Marchmont - Place, Little Coram-Street, Tavistock-Square, on the E. side, being the second on the L. from 10, Tavistock-place.

Marchmont - Street, Great Coram-Street, Brun-wick-Square,—at 44, being the continuation of Everettst. from 48, Bernard-st. it extends to Tavistock-place.

Marden-Court, Broad-Wall, Christ-Church. See Maidenhead-Court. St. Margaret's Chapel, Westminster,-

on

on the S. side of Little Chapel-st. between Strutton - ground and

James-st.

St. Margaret's Chapel, Margaret-Street, Cavendish-Square,—about eight doors on the R. from 63, Wells-st.

St. Margaret's Church, Westminster, on the N. side of the Abbey, about ½ a mile from Charing-cross.

St. Margaret's Church, Lothbury, at the E. end, facing the N. front

of the Bank of England.

St. Margaret-Patten's Church, Rood-Lane, Fenchurch-Street,—at the S. end, being the corner of Little Tower-st.

Margaret-Court, Margaret-Street, Cavendish-Square,—at 59, about the middle of the S. side, four doors E. from John-st. it leads to the N. W. corner of Oxfordmarket.

St. Margaret's Hill, High-Street, Borough,—the open space by the Town-hall, about ½ of a mile on the R. from London-bridge.

Margaret's Rents, Snow's Fields, Borough,—behind 35, towards

Weston-st. and the Maze.

Margaret-Street, Cavendish-Square, at the S. E. corner, extending to 63, Wells-st. or the second on the L. in Wells-st. from 63, Oxfordstreet.

Margaret-Street, Westminster,—on the E. side of the Abbey, being the S. continuation of Parliament-street.

St. Margaret's Workhouse, Westminster,-at theW. end of Orchardst. by Great Chapel-st. and Strutton-ground.

Maria-Place, Baker's Row, Whitechapel-Road,—the first on the L. a few doors from 94, in the said

road.

Maria - Place, Blue - Anchor - Road, Bermondsey,—about 4 of a mile on the R, from the turnpike Fortplace, towards Rotherhithe, and near the same distance on the L. from the Blue-anchor.

Marigold - Stairs, Upper - Ground, Christchurch,—on the W. side of Blackfriars-bridge, and near it.

Marigold-Court, Strand,—at 370, seven doors W. of Exeter-Change. Marigold-Court, Star-Corner, Bermondsey,—a few doors on the R. from the Church, towards

Bermondsey New-road.

Marigold - Street, Rotherhithe or Bermondsey-Wall,—the first W. parallel to Cherry-garden-st. and the first E. to Salisbury-st. it extends to Mill-pond-st.

Marine-Brewery, Broad-Street, Ratcliffe,-is op. 81, being a few doors on the R. below Stone-stairs.

Marine - Crescent, Prospect - Row, Bermondsey,—the first on the Lefrom the Neckinger-turnpike towards Jamaica-row and Mill-pond-bridge.

Marine-Society,-behind 54, Bishopsgate-within, about seven doors S.

from Camomile st.

Mariners (Three) Court, Fore-Street, Cripplegate,—at 102, about four doors W. from Grub-st.

Mark-Lane, Fenchurch-Street,—at 55, the fourth on the R. from Gracechurch-st. it extends to 67, Great Tower-st.

Mark-Street, Paul-Street, Finsbury-Square,—at 55, the second on the R. from Worship-st. it extends to James'st. near the Curtain-road.

Market-Court, Oxford-Street,—-at 92, about ½ of a mile on the R. from St. Giles's, it leads to Oxford-market.

Market-Hill, Shadwell High-Street, at 65, the second on the R. east of the church, it extends to Shadwell-market.

Market-Lane, Pall-Mall,-behind the Opera-House, nine doors on the R. from the Haymarket.

Market-

Market-Lane, White-Hart-Place, Kennington-Lane,—at 13, being that number of houses on the L. from Kennington-cross, it extends to Edward-st.

Market-Row North, St. James's Market,—the N. side of the said market, nearly op. Norris-st. from

56, in the Haymarket.

Market-Row South, Market-Row East, and Market-RowWest,—are merely the different sides of St. lames's market.

Market-Row, Oxford-Market,—the S. and W. sides of the said market, also the part which leads into

John-st.

Market-Row, Carnaby-Market,-the E. side of the said marker, being the continuation of Marshall-st.

Market - Row West, Carnaby-Market,—the W. side of the said market.

Market-Square, Hart-Street, Bloomsbury,—on the S. side op. Lyonst. from 143, High-Holborn.

Market-Street, Hart-Street, Bloomsbury,—three doors on the L. from the S. W. corner of Bloomsburysquare.

Market-Street, Oxford-Street,—at 87, about  $\frac{3}{8}$  of a mile on the R. from St. Giles's, it leads to Oxford-market.

Market-Street, St. James's, Market,at the N. W. corner, extending

to 127, Jermyn-st.

Market - Street, Horseferry - Road, Westminster,—part of the E. end of the said road, say from the White-horse to Millbank-row.

Market-Street, May-Fair,—on the W. side of Shepherd's market.

Market-Street, Soho,—on the W. side of Newport-market, extending to Little Newport-st.

Market-Street, Shadwell,—at the S. E. corner of Shadwell-market, leading to Shadwell-dock.

Market-Street, Borough-Road, St.

George's Fields,—the second on the R. from the Obelisk towards the King's Bench, it leads to St. George's market.

Market-Street, Walcot-Place, Lambeth,—the fourth on the L. about ½ a mile from the Asylum towards Kennington-cross, it leads to Kennington-lane.

Marlborough-Court, Pall-Mall,--at 82, about nine doors E. from the

Palace.

Marlborough-Court, Carnaby-Street, Carnaby-Market, -at 24, the third on the L. from Great Marlborough-st, leading to Carnabymarket.

Marlborough-Mews, Queen-Street, Oxford-St.—at the E. end of the said street from 340, Oxford-st.

Marlborough-Place, Pail-Mall,—at 81, about eight doors on the R. from the Palace.

Marlborough-Place, Walworth High, Street or Road,—forms part of the R. side, about \(\frac{1}{4}\) of a mile from the Elephant and Castle, it extends from Hampton-st. to the Terrace.

Marlborough - Place, Kennington-Cross,—forms part of the E. side of the road, and is nearly opposite Upper Kennington-lane.

Marlborough - Row, Carnaby - Market,—at the S. W. corner, or three doors on the R. in Cross-court from 20, Carnaby-st.

Marlborough-Square, Great Peter-Street, Westminster,—about the middle of the S. side, between Whistlers-Ground and Adam-a-Digging-yard.

Marlborough-Street (Great), Carnaby-Market,—the first on the R. in Poland-st. about twelve doors from 365, Oxford-st.

Marlborough-Street (Little),—at 31, King-st. the third on the L. from 323, Oxford-st. it extends to Carnaby-st, & Great Marlborough-st. Marlow's Marlow's Rents, St. Catherine's Square, Tower-Hill,—on the N. side by St. Catherine's court and Catshole-court.

Marmaduke-Place, Marmaduke-St. St. George's in the East,—the first on the R. from John-st. to-

wards William-st.

Marmaduke-Street, John-Street, St. George's in the East,—the first on the R. a few doors from Cannonst. road, it extends to William-st.

Marinan - Street, Cannon - Street - Róad, St. George's in the East,—
is parallel to part of the W. side,
being the continuation of Humberstone-st. from the Commercial-road.

Marquis-Court, Drury-Lane,—at 70, about  $\frac{1}{3}$  of a mile on the L. from the New-church in the Strand.

Marsh - Place, Lambeth Lower Marsh,—at 13, the first on the L. a few doors from the turnpike, towards Blackfriars-road.

Marsh - Wall, Poplar. See Mill -

Wall.

Marshall - Street, Silver - Street, Golden-Square,—the first on the R. about thirteen doors from Little Windmill-st. Haymarket, it extends to Broad-st. and Carnaby-market.

Marshall-Street, London-Road, St. George's Fields,—the fourth on the R. from the Obelisk towards the Elephant and Castle.

Marshal-ca-Prison, High-Street, Borough,—behind 118, about \$\frac{1}{3}\$ of a mile on the L. from London-

bridge.

Mar-ham-Street, Westminster—the fourth on the L. along Wood-st. and Little Peter-st. from 64, Mill-bank st. being the continuation of Great Smith-st. to the Horse-ferry-road.

Marson-Place, Sommers-Town,—is facing the N. end of Mason-st. from Northam's Buildings.

Marson - Street, Sommers - Town. See Mason-St.

Martha-Street, St. George's in the East,—the second on the R. in Charles-st. from op. Bluegate-fields, Back-lane, it extends to Church-road.

St. Martin's Alms-Houses, Crown-Street, Soho, ——nearly op. Phonix-st. about six doors on the L.

from Compton-st.

Martin's Buildings or Court, Old-Street, St. Luke's,—is nearly opthe Hospital, about eight doors E. of Bunhill-row.

Martin's Buildings, Milk-Street or Yard, Shadwell,—is op. the S. end of Farmer-st. entering by

39, High-st.

St. Martin's Church (in the Fields), Charing-Cross,—a few doors on the R. in St. Martin's lane from 487, in the Strand.

St. Martin's Church, Ludgate-St. a few doors on the R. from St. Paul's church-yard, or two or three doors E. of the Old-Bailey.

St. Martin's Church, St. Martin's Lane, Cannon-Street,—is three or four doors on the L. from 42, Cannon-st.

St. Martin's (Outwitch) Church, Threadneedle-Street,—the corner of Bishopsgate-st. a few doors on the L. from Cornhill.

St. Martin's Court, St. Martin's Lane, Charing-Cross,—at 89, op. New-st. about <sup>1</sup>/<sub>4</sub> of a mile on the L. from Charing cross, it leads to Castle-st. Leicester-square.

St. Martin's Lane, Charing-Cross, at 487, in the Strand, where the numbers begin and end, say 1 and 150, it extends to Long-acre.

St. Martin's Lane (Little),—the continuation of the last described, extending from Long-acre to West-st.

St. Martin's Lane, Cannon-Street, at 42, it extends to 138, Upper ThamesThames-street, being the second on the R. in it from London-

bridge.

St. Martin's-le-Grand,—at 65, Newgate-st. about seven or eight doors on the R. from Cheapside, it extends to Aldersgate-st.

St. Martin's Street, Leicester-Sq. at 38, about the middle of the S. side, leading to Whitcomb-st.

Martin-Street, Westmoreland-Place, City-Road,—the first on the L. from Collingwood-st. entering by Providence-st.

St. Martin's Street, Higlers-Lane or Friar-Street, Blackfriars-Road, the second on the R. a few doors

from the said road.

Martin-Street (New), Upper East-Smithfield,—the first on the L. behind 97, or the last on the L. in Blue-Anchor-yard, from 48, Rosemary-lane.

Martin-Street, Essex-Street, Whitechapel,—the second on the L. from 105, Whitechapel High-st.

towards Wentworth-st.

St. Martin's Workhouse, St. Martin's Lane, Charing-Cross,—behind 128, nearly op. the church, extending to Hemming's row and Castle-st.

St. Mary Abchurch. See Abchurch-

Yard, Abchurch-Lane.

St. Mary-Axe, Leadenhall-Street, at 117, nearly op. the East-India-House, being the first on the L. from Cornhill.

St. Mary's Church, Aldermanbury,hetween 65 and 66, the corner of

Love-lane.

St. Mary's Church, St. Mary's Hill, Lower Thames-Street,——a few doors on the L. from op. Billingsgate towards Eastcheap.

St. Mary Aldermary-Church, Bow-Lane,—a few doors on the L. from 59, Cheapside, or behind 38,

Watling-st.

St. Mary-le-Bow-Church, Cheap-

side, between 55 and 56, about the middle of the S. side.

St. Mary-Magdalen-Church, Old Fish-Street,—forms the W. cor-

ner of the Old-Change.

St. Mary-Magdalen-Church, Ber's mond ey,—at the S. end of Bermond ey-st. or the E. end of Long - lane from St. George's church, Borough.

St. Mary's Church, Whitechapel, near ½ a mile on the R. east from

Aldgate.

St. Mary-le-Strand-Church,—the second church on the R. about 4 of a mile from Temple-bar (also called the New-church).

St. Mary's Church, Newington, about & of a mile on the R. from the Elephant and Castle towards

Kennington.

St. Mary's Church, Rotherhithe,—
about 1½ mile below Londonbridge by the line of the river, and
nearly opposite Wapping-dockstairs.

St. Mary's Church, Lambeth,—on the bank of the Thames, about  $\frac{2}{8}$  of a mile above Westminster-

bridge.

St. Mary-Somerset-Church, Upper Thames-Street,—between 203 and 204, being the corner of Old Fish-street-hill, near ½ a mile on the R. from London-bridge.

St. Mary-Woolnoth's-Church, Lombard-Street,—on the W. side the General-post-office, being a few doors on the R, from the Man-

sion-house.

St. Mary's Hill, Lower Thames-Street,—at 98, op. Billingsgatemarket, leading into Rood-lane and to 23, Fenchurch-st.

St. Mary-Overy's-Dock, Borough, on the W. side of St. Saviour's church, about a of a mile above

London-bridge.

Mary's Place, Mary-Street, Hampstead-Road,—at the N. end of it, or the last on the R. entering by Charles-st.

Mary's Row, Bethnal-Green-Road,on the E. side of Wilmot-square, being the continuation of Ann-st.

Mary-Street, Hampstead-Road, -the W. end of Charles-st. on the R. or the continuation of Brook-st. from the New-road.

Mary-Street, Whitechapel-Road,at 76, W. side the workhouse, about 4 of a mile on the L. below the church.

Mary Street, St. George's in the East,—the fourth E. parallel to part of Cannon-st. New-road, extending from Upper Chapman-st.

to Lower Chapman-st.

Mary-Street, Stepney,—the first on the R. in Ocean-st. from op. the Walnut-tree public-house Cowlane, extending to Sommers or Summers-Place.

Marybone or Mary-le-Bone-Court, Weymouth-Street, Marybone, --at 26, three doors E. from Little Marybone-st. it extends to Chesterfield-st.

Marybone-Court-House, --- at 159, Oxford-st. about the middle of the N. side, being the corner of Marybone-lane.

Marybone - Dispensary, -at 77, Welbeck-st. being the second door on the L. from Henrietta-st.

Cavendish-square.

Marybone - Infirmary, New-Road, Marybone,—is about 4 of a mile on the L. from Tottenham-courtread, and a few doors E. from

Upper Baker-st.

Marybone-Lane, Oxford-Street,-at 158, about 3 of a mile on the R. from St. Giles's, nearly opposite New Bond-street, it extends to High-st.

Marybone-Mews, Great Marybone-Street,—at 49, between 35, Welbeck-st. and 58, Wimpole-st.

Maryhone-Passage, Wells-Street, Ox-

ford-Street,-at 68, the second on the L. from 64, Oxford-st. it extends to 77, Margaret-st.

Marybone-Street (Great),—at Harley-st. being the second on the L. from the N. W. corner of Cavendish-square, it extends to

High-st.

Marybone-Street, (Little),—at 23, the W. end of Great Marybone-st. about five doors on the L. east from High-st. it extends to Weymouth-st.

Marybone-Street (Upper),—the E. continuation of New Cavendishst. and Great Marybone-st. it extends from 53, Great Portland-st.

to Howland-st.

Marybone-Street, Golden-Square, or Piccadilly,—the continuation of Titchborn-st. from the Haymarket, or from Coventry-st. it extends from Sherrard-st. Brewer-st.

Marybone - Workhouse, Northumberland-Street, Marybone, --- op. 22, about the middle of the W. side, adjoining the Infirmary.

Marygold. See Marigold.

Mason's Alley, Basinghall-Street, the first on the R. about fourteen doors from Cateaton-st. leading to White-rose-court and 30, Coleman-st.

Mason's Buildings, City - Road,about 5 of a mile on the L. from the said road along Winkworth's Buildings towards Hoxton.

Mason's Court, George and Catherine - Wheel - Yard, Bishopsgate-Without,—the second on the R.

behind 80, Bishopsgate-st. Mason's Court, Shoreditch High-Street,—at 109, about twelve doors on the L. from the church,

towards Bishopsgate.

Mason's Court, Brick-Lane, Spitalfields,—about eight doors on the R. from the N. end of Osbornstreet.

Mason's

Mason's Court, High-Street, Mile-End New-Town,—the first on the I. three or four doors from the N. end of Great Garden-st.

Masons Hall,—on the S. side of Masons-alley, between 14, Basinghall-street, and 30, Coleman-

street.

Masons Stairs, Bankside,——near Corny-cap-alley, about ½ of a mile below Blackfriars-bridge and op. Broken-wharf, Up. Thames-st.

Mason-Street, Sommers-Town,—the first on the R. in Northam's buildings, from Weston-st. or from the Brill, it leads to Marson's Place and Chapel-path.

Mason-Street, Bridge-Road, Lambeth,—at 30, the third on the R. about  $\frac{1}{8}$  of a mile from West-

minster-bridge.

Mason's Yard, Duke-Street, St. James's,—the second on the L. about twelve doors from 182, Piccadilly, it leads to Ormond-yard.

Mason's Yard, Queen-Ann-Street East, or Foley-Place,—at 54, S. side, and behind 33, Great Portland-st.

Mason's Yard, Broad-Street, St. Giles's,—at 61, two doors on the L. from Drury-lane towards the church.

Masters in Chancery's Office,—at 24, Southampton-buildings, Holborn, about four doors on the R. from 53, Chancery-lane.

Mathematical - Society, Crispin-St. Spitalfields,—behind 35, about eight doors on the L. from Union-

street.

Matilda-Place, North East Passage or Alley, Wellclose-Square,—at 6, the first on the L. from 35, Cable-street.

Matthew's Buildings, King-Street, Spitalfields,—about three or four doors on the L. from 158, Bricklane.

St. Matthew's Church, Friday-St.-

is two doors on the R. from 36, Cheapside.

St. Matthew's Church, Bethnal-Green,—is near ½ a mile on the R. along Church-st. from 65, Shoreditch.

Matthew's Place, Hackney-Road,—
forms part of the L. side, between
Durham - place and Cambridgeheath-turnpike, about  $\frac{7}{8}$  of a mile
from Shoreditch-church.

Matthew-Street Paul-Street, Finsbury-Square,—at 55, being the first S. parallel to Leonard-st. it extends to James-st. near the

Curtain-road.

Maudlin's Rents, Lower East-Smithfield,—at 41, the second on the L. from Butcher-row, it extends

to 33, Nightingale-lane.

Maunday - House - Lane, Bethnal. Green-Road,—the last on the L. about a mile from 65, Shoreditch. Maxwell's Court, Long - Alley,

Moorfields,—two doors on the L. from the N. side of Moorfields.

May's Buildings, Brick-Street, Piccadilly,—on the N. side, nearly

op. Down-st.

May's Buildings (Great), St. Martin's Lane, Charing-Cross,—at 40, about the middle of the E. side, it leads to 10, Bedfordbury.

May's Buildings (Little), Bedfordbury,—at 39, op. the last, it

leads to Bedford-court.

May's Buildings, Kennington-Oval, on the N. E. side, between Bowling-green-place and Clayton-st.

May-Fair, there is no particular pile of buildings distinguished by this name, but the neighbourhood on the N. side of Piccadilly near Park-lane is so called.

May-Fair-Chapel, Curzon-Street,—about the middle of the S. side

near Shepherds-market.

May's Row, New-Cut, Limehouse, at the N. end of Nightingalelane, on the R. from Fore-st. E e Maynard, Maynard-Street, St. Giles's,—the first on the R. in Bainbridge-st. a few yards from the E. end of Oxford-st.

Maypole - Alley, High-Street, Borough,-at 201, about twelve

doors S. of Union-st.

Maypole - Alley or Court, Upper. East-Smithfield,-at 22, nearly

op. Butcher-row.

Maze, Tooley-Street, Borough,—at 194, about f of a mile on the R. from London - bridge, it extends to Weston-st. and Mazepond.

Maze-Court (Little), Maze-Pond, Borough,—the first on the L. west from the last described.

Maze-Court (Great), Little Maze-Pond, Borough,—at the back or side of the last described.

Maze-Pond (Great), Borough,—the continuation of New-st. being the first on the R. in St. Thomas's st. from 43, Borough High-st. it leads from behind Guy's hospital to Snow's Fields.

Maze-Pond (Little), Borough,—the last on the R. in the Maze, from 194, Tooley-st. it extends to New-st. and the last described.

Mead's Court, Old Bond-Street,—at 19, being that number of houses on the R. from 57, Piccadilly.

Mead - Place, Westminster-Bridge-Road, Lambeth,-forms part of the S. side, about 1/4 of a mile on the L. from the Obelisk, on the E. side of the Asylum.

Mead-Row, Westminster-Bridge-Road, Lambeth,—on the E. side the Asylum, extending from the last described to Woolsingham-

place.

Mead-Street, Bethnal-Green,-the fourth on the L. in Turville-st. from 37, Church-st. leading into Vincent-st.

Meadow-Row, Rockingham-Row, Kent-Road,—the second on the

L. about \( \frac{1}{6} \) of a mile E. from the

Elephant and Castle.

Meard's Court or Street, Wardour-Street, Soho,-at 57, being that number of houses on the L. from 382, Oxford-street, it leads to Dean-street.

Mecklenburg-Hotel, Charing-Cross,on the W. side the King's mews, being the corner of Whitcomb-st.

Medical-Society, Bolt-Court, Fleet-Street,—three doors on the R.

from 151, Fleet-st.

Meeting-House-Alley, Wapping,the continuation of Queen's-headalley, from 122, Wapping-st. it extends to Johnson-st. Old Gravellane.

Meeting-House-Court, Drury-Lane,at 29, about twelve doors on the L. from Long-acre towards St.

Giles's.

Meeting - House - Court, Lane, Blackfriars,—is the third on the R. from 3, Ludgate-st. along Pilgrim--st. and Broadway.

Meeting-House-Court, Old-Jewry,at 17, the second on the R. from

81, Cheapside.

Meeting-House-Court, Long-Alley, Worship-Street,—a few doors on the R. from Worship-st. towards Moorfields.

Meeting - House - Court, Lane,—the second on the R. from 49, Cannon-st. and about ten doors on the L. from 131, Upper Thames-st.

Meeting - House - Court, Gravel-Lane, Houndsditch,—a few doors on the L. from 147, Houndsditch, leading into Stoney-lane,

Meeting - House - Court, Gainsford-Street, Horselydown,—at 18, two or three doors W. of Thomas-st.

Meeting-House-Lane, Poplar High-Street or Road,—about 4 of a mile on the L. from the Commercial-road and nearly op. the Harrow public-house.

Meeting-

Meeting - House - Walk, Snow's Fields, Borough,—about \$\frac{t}{s}\$ of a mile on the R. from 109, Highst. Borough, along King-st. it leads to Richardson-st. and Longlane, Bermondsey.

Meeting - House - Yard, Redcross-Street, Cripplegate,—at 15, about

the middle of the W. side.

Meeting-House-Yard, St. Martin's Lane, Cannon-Street,—at 20, the first on the L. a few doors from 41, Cannon-st.

Meeting-House-Yard, Three Colt-Street, Limehouse,—the first on the R. from the church towards

the Thames.

Meeting-House-Yard, Dock-Head,the first on the R. from New-st. or from Russell-st. towards Shad-Thames.

Megg's-Alms-Houses, Whitechapel-Road,—between 228 and 233, about t of a mile on the R. east

from the church.

Melina-Place, Westminster-Bridge-Read, St. George's Fields,—forms part of the N. side, about  $\frac{1}{3}$  of a mile on the R. from the Obelisk towards the Asylum.

Melior-Street, Borough,—the second street on the L. from 194, Tooleyst. along the Maze and Westonst. and about twelve doors on the

R. from Snow's Fields.

Memel-Street, Domingo-Street, Old-Street, St. Luke's,—the first on the R. a few yards from 14, Oldstreet.

Mercers-Alms-Houses, White-Horse-Street, Ratcliffe,—at the N. end of it, facing Stepney - church-

yard.

Mercers-Court, Great Tower-Street, at 72, on the N. side, between Mark-lane and Mincing-lane.

Mercers - Court, St. Mary's Hill, Tower-Street,—at 30, op. the church.

Mercers - Hall, Ironmonger - Lane,

Cheapside,—three or four doors on the R. from 90, Cheapside.

Mercers-Row, High-Street, Shadwell,—at 209, about 4 of a mile on the L. from St. George's church, or the second on the R. west from Shadwell-church.

Mercers-School, College-Hill,—at 20, two or three doors on the L. from Cloak-lane towards Upper

Thames-st.

Mercers-Street, Long-Acre, at 123, the first on the L. from St. Martin's lane, it leads to Little White-lion-st. and Seven-Dials.

Merchauts-Buildings, Poplar,—on the W. side the East-India Almshouses, about <sup>1</sup>/<sub>3</sub> of a mile on the R. down the East-India Dock-

road from Limehouse.

Merchants (Company of) trading to Africa, Bush-Lane, Cannon-St. a door or two on the R. from 22, Cannon-st. under the gateway.

Merchant-Seamen's-Office,-over the S. side of the Royal-Exchange,

entrance from Cornhill.

Merchant - Taylors Alms - Houses, Princes-Street, Rosemary-Lane, about five doors from Sparrowcorner, near the Minories.

Merchant - Taylors - Hall,—at 32, Threadneedle-street, a few doors on the L. from 116, Bishopsgate-

within.

Mcrchant-Taylors-School, Suffolk-Lane,—a few yards on the R. from 151, Upper Thames-st.

Merlin's Cave, Spa-Fields,—in the fields between Clerkenwell and Pentonville, on the W. side the New-river-head.

Merlin's-Mechanical-Museum,—at 11, Princes-st. Hanover-square, extending to 315, Oxford-st.

Merlin's Place, Spa - Fields. See

Merlin's Cave.

Merlin's Rents, Shoe-Lane,—at 50, on the S. side St. Andrew's church, Holborn-hill.

Mermaid.

Mermaid-Court, High-Street, Borough, -at 120, about 1 of a mile on the L. from St. Margaret's hill towards St. George's church.

Mermaid-Row, Snow's Fields. Sce

Ship and Mermaid-Row.

Merret's Buildings, Peter - Street, Sun-Street, Bishopsgate,—the first on the R. four or five doors from the S. side of Sun-st.

Merton's Court, Ratcliffe-Highway,at 198, W. end by the corner of Ship-alley, Wellclose-square.

Mesnard's Wharf, Shad - Thames, Horselydown,—on the W. side of St. Saviour's dock, about \( \frac{1}{2} \) of a mile below London-bridge.

Mestaer's Rents, Rotherhithe-St.about  $\frac{1}{2}$  a mile on the R. below

the church.

Mestaer's-Ship-Yard, Rotherhithe,the E. side of King and Queen-stairs, and op. the last described.

Metcalf's Buildings, Phillips's Buildings, Walworth-Common,at the back of Westmoreland-row,

near the academy.

Metcalf-Court, Essex-Street, Whitechapel,—four doors on the L. from 197, Wentworth-st. or from the Star public-house.

Metcalf-Court, Jacob-Street, Dock-Head,—the first on the R. a few doors from Mill-st. towards Ro-

therh. he.

St. Michael's Alley, Cornhill,—at 44, seven or eight doors E. from Birchin-lanc, it leads to Georgeyard and 56, Lombard-st.

St. Michael's Church, Cornhill, -bchind 44, on the S. cide. See St.

Michael's Alley.

St. Michael Bassishaw's Church, Basinghall-Street, - about the middle of the W. side, communicating with Aldermanbury at 19, by Church aliev.

St. Michael's Church, Wood-Street, Cheapside,—about eighteen

twenty doors on the L. from 122, Cheapside.

St. Michael's Church, Crooked-Lane,—four doors on the L. from 49, Cannon-st.

St. Michael's Church, Upper Thames-Street,—at 200, about the middle of the N. side.

St. Michael's Church, College-Hill,about the middle of the E. side.

Michael's Grove, Brompton High-Road,—the fifth coach-turning on the L. about  $\frac{1}{2}$  a mile from Knightsbridge.

Michael's Place, Brompton,—forms part of the L. side the Highroad, about 1 a mile from Knights-

bridge.

Middle-Row, Knightsbridge,-part of the High-10ad, about 🖥 a mile from Hyde-park-corner, at the commencement of the Brompton-

road.

Middle-Row, Holborn,—a pile of houses which stand out in the street with the foot path behind them, op. Gray's-inn-lane, about of a mile on the L. from Fleetmarket.

Middle-Row, St. Giles's, --- about seven houses which stand out in the street from 37, Broad-st. to Kingst. on the E. side the church.

Middle-Row, Goswell-Street, small part of the E. side, adjoining the S. side of Old-st.

Middle-Row-Place, Holborn, --- at 326, High-Holborn on the W. side of Middle-row (late King'shead-court).

Middle-Street, Cloth Fair, - the continuation of it, entering by 60, on the E. side of West-Smithfield towards 126, Aldersgate-st.

Middle-Shadwell,—the first S. parallel to part of High-st. say from 76 to 87, it extends from Pope's hill to Broad bridge.

Middle - Turning, Shakespear's Walk, Shadwell, -the fourth on

the

the L. from High-st. entering by 49, on the W. side the church.

Midatesex-Chapel, Hackney-Road,about ! of a mile on the R. from Shoreditch-church.

Midalesex-Court, Drury-Lane,—at 35, about six doors on the L. from Long-acre towards St. Giles's.

Middlesex - Court, Bartholomew-Close,—a narrow dark passage behind 61, at the N. E. corner, leading to Little Bartholomewclose.

Middlesex-Hospital, Charles-Street, Marybone,—on the N. side, facing

Berners-st. Oxford-st.

Middlesex-Place, New-Road, Paddington or Lisson-Green,—about of a mile on the L. from Edgware-road and nearly op. the Yorkshire-stingo.

Middlesex-Place, Hackney-Road, forms a part of the L. side by the Axe public house, about f of a mile from Shoreditch-church.

Middlesex-Society'sCharity-School,at 18, Cannon-st. New-Road, St. George's in the East, nearly op.

Lower Chapman-st.

Middlesex-Street, Sommers-Town,the first E. parallel to Ossulstonst. extending from Chapel-path to Hamden-st.

Middlesex-Street, Aldgate,—that end of Petticoat-lane which adjoins 41, Aldgate High-st.

Middlesex-Street (Little), Petticoat-Lane,—is about twenty doors on the R. in the last described from 41, Aldgate High-st.

Middlesex-Terrace, Hackney-Road,forms part of the R. side by Middlesex chapel, about i of a mile

from Shoreditch-church.

Middleton's Buildings, Foley-Place or Queen-Ann-Street East,-at 59, S. side, about four doors on the L. from 87, Great Titchfield-st.

Midford-Place, Tottenham-Court-Road,—at 113, between Londonst. and Grafton-st. about 1 a mile on the L. from Oxford-st.

Midway-Place, Deptford Lower-Road,-a few yards on the R. south of the Halfway-house towards Deptford.

St. Mildred's Church, Bread-Street,about twelve doors on the L. from 47, Cheapside, being the corner

of Watling-st.

St. Mildred's Church, Poultry,a few doors on the L. from the Old Jewry and nearly op. the Mansion-house.

St. Mildred's Court, Poultry,—on the E. side St. Mildred's church.

Mile-End-Charity-School, Stepney-Green,—about 1 of a mile on the R. from Mile-end-road towards Stepney-church.

Mile-End-Corner, Dog-Row, Bethnal-Green,—a few doors on the L. from the turnpike Mile-end,

towards Bethnal-green.

Mile-End-Green,—the first S. parallel to part of Whitechapel-road, commencing near the S. E. corner of the London-hospital and extending to Grove-place.

Mile-End New-Town,-a large district on the N. side of Whitechapel-road, bounded on the N. by Bethnal-green and on the W. by Spitalfields parishes.

Mile-End Old-Town,—a large district on the N. side the Commercial-road, extending W. to White-

chapel-church-yard.

Mile-End-Road,—the continuation of Whitechapel-Road, commencing at the turnpike, about a mile from Aldgate, and extending to Bow.

Mile-End - Workhouse, Beneroft's Place, Mile-End-Road,—a few yards on the R. from op. Bencroft's-alms-houses, about 13 mile from Aldgate.

Miles's Lane, Upper Thames-Street,at 130, a few doors on the R.

from London-bridge, it leads to Crooked-lane and 49, Cannon-st.

Miles's or Meymott's Rents, Church-Street, Horselydown,—the first on the L. a few yards from the S. side of St. John's-church-yard.

Miles's Rents, Long-Lane, Bermondsey,—the first coach-turning on the L. about ½ of a mile from

Bermondsey-church-yard.

Milford-House-Academy,—at 21, Canterbury - Row, Newington, about \(\frac{1}{4}\) of a mile on the L. from Newington-church towards Kennington-common.

Milford-Lane, Strand,—at 200, op. St. Clement's church, under the archway, about <sup>1</sup>/<sub>8</sub> of a mile on the

L. from Temple-bar.

Milk-Alley, Wardour-Street, Soho,at 62, about ½ of a mile on the L. from 382, Oxford-st. it leads to Dean-st.

Milk-Street, Cheapside,—at 116, the fourth on the L. from St. Paul's-church-yard, it extends to

Cateaton-st.

Milk-Yard, Shadwell,—is E. of or behind 133, New Gravel-lane, it extends towardsShakespear's walk.

Millbank-Row, Westminster,—the continuation of Millbank-st. by the side of the Thames, extending to the fields.

Millbank-Stairs, Westminster,—at the S. end of Millbank-st. op. the Horseferry-road, near ½ a mile above Westminster-bridge.

Millbank-Street, Westminster,—the continuation of Abingdon-st. from Old Palace-yard by the Abbey, it extends to the Horseferry-road.

Millbank-Walk,-the continuation of Millbank-row, by the side of the Thames towards Chelsea.

Mill's Buildings, Knightsbridge High-Road,—about ½ a mile on the R. from Hyde-park-corner, and nearly op. Brompton-road.

Mill's Court, Type-Street, Finsbury-

Square,—two doors on the R. from 21, Chiswell-st. towards Ropemakers-st.

Mill's Court, Curtain-Road, Shoreditch,—the second on the R. from Old-st, road, and nearly op. Nor-

folk-place.

Mill's Conrt, Petticoat-Lane, Spitalfields,—the third on the l. a few doors from Widegate-street, Bishopsgate.

Mill-Lane, Tooley-Street,—at 55, the first open lane or street on the L. from London-bridge, it leads to

Battle-bridge-stairs.

Mill-Place, Commercial-Road, Limehouse,—on the S. side near ¼ of a mile W. from the church, it leads to Richardson's timber-yard and Bishe's near wells.

Risby's rope-walk.

Mill-Stairs, Bermondsey or Rotherhithe-Wall,—on the E. side of St. Saviour's dock, near  $\frac{7}{8}$  of a mile below London-bridge, and op. Hermitage-stairs.

Mill-Street, Bermondsey or Dock-Head,—the continuation of Dockhead, bearing to the L. on the E. side of St. Saviour's dock, it extends to Mill-stairs.

Mill-Street, Lambeth-Walk,—on the N. side the Windmill, leading to

Pratt-st.

Mill-Street, Maddox-Street, Hanover-Square,—at 19, behind St. George's church, intersecting Conduit-st. at 15.

Millwall, Peplar,—the bank of the Thames, below Limehouse-hole and the entrance to the West-Indiadocks towards Blackwall.

Mill-Wharf, Bermondsey or Rotherhithe-Wall,—on the E. side of Mill-stairs and St. Saviour's deck, about <sup>2</sup>/<sub>8</sub> of a mile below Londonbridge.

Mill's Yard, Great Peter-Street, Westminster,-at the W. end of it, nearly op. the Gray-coat-school.

Mill-Yard, Lemon-Street, Good-

man's

man's Fields,-behind 82, on the R. it leads to 80, Cable-st.

Wimpole-Street, Mill-Hill-Mews, Marybone,—at 91, five or six doors from Oxford-chapel or from Henrietta-st.

Mill-Pond-Bridge, Rotherhithe, --the first on the L. in West-lane from the Thames near Cherrygarden-stairs, it leads to Paradise-

street.

Mill-Pond-Row, Rotherhithe,--on the W. side of the Mill-pond, extending from Mill-pond-bridge towards the Blue-anchor-road.

Mill-Pond-Street, Bermondsey Rotherhithe-—the E. continuation of Jamaica-row, leading to Mill-

pond-row and bridge.

Court, Duke's Court, Millard's Chick-Lane, -the first on the L. a few doors from Chick-lane.

Miller's Court. Aldermanbury,—at 36, five or six doors on the L.

from London-wall.

Miller's Rents, East-Street, Walworth,—the first on the R. a few yards from Walworth High-st. or

Miller's Wharf, Lower East-Smithfield,—on the W. side of Parson's stairs, and E. side the Leith and Berwick-wharf, about 4 of a mile below the Tower.

Millman - Mews, New Millman-Street,—six doors on the R. from

Great Guilford-st.

Millman-Place, Great James-Street, Bedford-Row,—the last on the R. from Bedford-row, and nearly op. the chapel.

Millman-Street, Great James-Street, Bedford-Row,—the N. continuation of it, extending from Chapel-

st. to Long's yard.

Millman-Street (New), Great Guilford-Street, Foundling-Hospital,at 16, the second street on the L. from Gray's-inn-lane.

Mincing-Lane, Fenchurch-Street,

at 43, the third street on the R. from Gracechurch-st. it extends to 82. Great Tower-st.

Minor - Place, King - Street, George's Fields,—the last on the L. from Belvedere-buildings on the W. side the King's Bench.

Minord-Court, Anchor and Hope-Alley, Wapping, at 13, about six doors on the R. from the

London-docks-wall.

Minories, -- op. Aldgate - church, where the numbers begin and end, viz 1 and 159, it extends to Tower-

Minories (Little). See Church-Street. Mint (New), Tower-Hill, --- the large new building on the E. side of Little Tower-hill by Victualing-office-square.

Mint, Borough, - (a mart for hou ehold-goods) at the S. end of Redcross-st. and the W. end of Mint-

street.

Mint-Square, Borough,—the centre of the said market. See the last article.

Mint-Street, Borough, --- op. St. George's church, near 1/2 a mile on the R. from London-bridge, leading to the Mint.

Mirror of the Times Newspaper-Office,—a few doors on the L. in Hind-court from 147, Flect-st. and facing Gough-square.

Mitcham-Street, Lisson-Green,—the first on the R. in Lisson-st. from Chapel-st. towards Bell-st. Pad-

dington.

Mitchell-Court, Mitchell-Street, St. Luke's,—at the W. end of the

said street by Brick-lane.

Mitchell-Street, Brick-lane, Old-Street, St. Luke's,—at 61, the first on the R. from 113, Old-st. it leads by the N. side of the church to Old-st. square.

Mitre-Buildings, Temple,-the S. end of Mitre-Court from 41, Fleet-st. Mitre-Buildings, Three Colt-Street,

Limehouse,

Limehouse,—about the middle of Molton-Street. See South-Molton.
the W. side, leading to Churchrow.

Molton-Street. See South-Molton.
Molyneux - Street, Queen - Street,
Edgware-Road,—the third on the

Mitre-Court, Fleet-Street,—at 44, being that number of houses on the R. from Temple-bar, it leads to Mitre-buildings and King's-Bench-walk.

Mitre - Court, St. Paul's-Church-Yard,—at 71, a few doors on the L. from Ludgate--st. leading into

London-house-yard.

Mitre-Court, Hatton-Garden,-eight doors on the R. from Holbornhill, leading to Ely-place.

Mitre - Court, St. John - Street, Clerkenwell,—at 143, near ½ of a mile on the R. from West-Smithfield.

Mitre and Hat-Court, St. John-Street, Clerkenwell, -at 150; about six doors N. from the last.

Mitre-Court, Cheapside,—at 18, about that number of houses on the R. from St. Paul's-church-yard.

Mitre-Court. Milk-Street, Cheapside,—at 31, about five doors on the L. from 116, Cheapside.

Mitre-Court, Fenchurch-Street,—at 20, being that number of houses on the R. from Gracechurch-st.

Mitre-Court, Aldgate,—at 29, the first on the L. a few doors from Leadenhall-st. it leads to Duke's place.

Mitre-Court, Mint-Street, Porough, op. Redcross-st. or the third on the L. from op. St. George's church.

Modiford's Court, Fenchurch-St. at 40, three doors W. from Mincing-lane.

Moffat's Court, Gascoigne-Place, Crabtree-Row, Hackney-Road, is about the middle of the W. side.

Moffat-Street, City-Road,—the continuation of Trafalgar-st. entering op. Fountain-place, near ½ a mile on the R. from Finsbury-square.

Molton-Street. See South-Molton.

Molyneux - Street, Queen - Street,
Edgware-Road,—the third on the
L. about \( \frac{1}{8} \) of a mile from 61,
Edgware-road, it extends to Johnstreet.

Monday-Court, Carnaby-Market, at the N. E. corner, about eighteen doors on the R. from the W. end

of Broad-st.

Money - Bag - Alley, Blue-Anchor-Yard, Rosemary-Lane, -the second on the L. a few doors from 48, Rosemary-lane,

Monkwell-Buildings, Coffee House-Walk, Hoxton,—a few doors on the L. from op. Renton's gardens towards the Bacchus Coffee-house.

Monkwell-Street, Falcon-Square, near the N. E. corner, about thirteen doors on the R. in Silverstreet from 81, Wood-st.

Monmouth-Court, Whitcomb-Street, Charing-Cross,—the second on the R. a few doors from Cockspur-st.

Monmouth-Court, Monmouth-St. St. Giles's,—at7, four doors from Great White-Lion-st.

Monmouth-Place, Walworth-Common,—on the W. side of Surrey-

square, Kent-road.

Monmouth-Street, Broad-Street, St. Giles's,—the second on the R. a few doors from the church towards Holborn, it extends to Moor-st.

Monmouth - Street, Shadwell,—the first S. parallel to part of Shadwell High-st. say from 57 to 75, it extends from Shadwell-market to Pope's hill.

Monster-Row, Neat Houses, Chelsea,—the continuation of George's row to the Monster public-liouse, entering by the bridge at Pimlico.

Montague - Close, Borough,—between St. Saviour's church and the Thames, entrance by Pepper-alley, near London-bridge,

Montague-

Montague-Court, Little-Britain, the last on the R. from Aldersgatestreet, and op. the entrance to St. Bartholomew's hospital.

Montague - Court (Little), Little-Britain,—about twelve or fourteen doors from the last described to-

wards Aldersgate-st.

Montague-Court, George and Catherine-Wheel-Yard, Bishopsgate-Without,-entrance by 94, Bishops-

gate-st.

Montague-Court (Old), Old Montague-Street, Whitechapel,—adjoins the E. corner of Black-lion-court, entering by 38, Whitechapel-road.

Montague-Mews West, George-St. Portman-Square,—behind the W.

side of Montague-square.

Montague-Mews, Montague-Place, Portman-Square,—the first on the R. from the W. end of Dorset-st. it extends to Durweston-st.

Montague Mews, Montague-Street, Russell-Square,—the first on the R. from 86, Great Russell-st. to-

wards the said square.

Montague-Place, Gloucester-Place, Portman - Square,—at 21, the second on the L. from the N. W. corner of Portman-square, being the W. continuation of Dorset-st.

Montague-Place, Bedford-Square, at the N. E. corner, extending to

37, Russell-square.

Montague-Square, Maryhone,—op. the N. end of Montague-st. from Quebec-st. entering by 236, Ox-

ford-street.

Montague - Street, Cumberland-Place,—the continuation of Quebec-st. entering by 236, Oxfordst. it extends to Montague-square.

Montague-Street, Russell-Square, at 43, the S. W. corner, it extends to op. 63, Great Russell-st.

Montague-Street, Brick-Lane, Spitalfields,—at 55 on the E. side, op. Brown's lane, leading into Well-st. Montague-Street (Old), Whitechapel,—the first on the R. along Osborn-st. from 74, nearly op. the church.

Montague-Street, Wentworth-Street, Spitalfields,—the second on the L. a few doors from Petticoatlane, it leads to Cox's square.

Montpelier Tea-Gardens, Walworth,is about \(\frac{3}{4}\) of a mile on the R. from the Elephant and Castle along the High-road to Camberwell.

Monument-Yard, Fish-Street-Hill,the open space by the Monument

near London-bridge.

Moody's Gardens, Great Peter-Street, Westminster. See Adam-

a-Digging-Gardens.

Moon-Alley or Street, Bishopsgate-Without,—at 103, by Norton-Falgate, about ten doors N. of Primrose-st.

Moon-Rakers-Alley, Great Suffolk-Street, Mint,—the last on the R. about <sup>1</sup>/<sub>4</sub> of a mile from 80, Blackman-st. near Gravel-lane.

Moorfields,—on the N. side of London-wall, extending towards

Finsbury-square.

Moorfields (Little), Fore - Street, Cripplegate,—the first parallel to the W. side of Moorfields, extending from 61, Fore-st, to Ropemakers-st.

Moorfields (Little), Broker-Row, the S. end of it, connecting the S. E. corner of Moorfields with

London-wall.

Moorfields (Upper), Wilson-Street, a part of the said street nearly op. Finsbury-square.

Moor-Lane, Fore-Street, Cripplegate,—at 87, nearly op. Basinghall-st. it leads to White-st.

Moor-Place, Lambeth,—is near \(\frac{2}{3}\) of a mile on the L. from Westminsterbridge towards Vauxhall, forming part of the E. side the road, between Woolsingham-place and Walcot-place.

 $\mathbf{F}\mathbf{f}$ 

Moor-Place (Little), Lambeth, -be- | Morgan's Lane, Tooley-Street, -at tween the S. end of the last described and the corner of Brook-st.

Moor-Square, Moor-Lane, Cripplegate,-the second on the L. about twelve doors from 87, Fore-st.

Moor-Street, Soho or Seven-Dials,the continuation of Little Earl-st. from the Seven-dials to Little Compton-st. and 22, Greek-st.

Moore's Alley, Long-Alley, Moorfields. See Moore's Gardens.

Moore's Court, Batchelor-Place, Pentonville,—the first on the L. from the Maidenhead public - house, Battle-bridge, towards Islington.

Moore's Court, Old Fish-Street,-at 3. nearly op. the Old-change.

Moore's Court, Essex-Street, Whitechapel,—the third on the L. from 105, Whitechapel High-st.

Moore's Gardens, Long - Alley, Moorfields,—the second on the L. a few doors from Worship-st. towards Moorfields.

Moore's Place, Long-Alley. Scc the last article.

Moore-Street, Queen-Street, Edgware-Road,-the first S. parallel to it, about \frac{1}{2} of a mile on the R. from Tyburn-turnpike.

Moore's Yard, St. Martin's Lane, Charing-Cross,—at 23, a few doors N. from the church, it leads to Church-lane.

Moore's Yard, King-Street, St. James's,—the second on the L. a few doors from the W. side of St. lames's square.

Moore's Yard, Fashion-Street, Spitalfields,—the third on the R. from 196, Brick-lane.

Chick-Lane, Mop-Spinners Court, West-Smithfield,—the first on the L. in Duke's court, from the said lane towards Cow-cross.

Morden - Court, Upper - Turning, Shadwell,—between 55, Shakespear's walk and 20, GreatSpringstreet.

79, the second open street or lane on the L. about \( \frac{1}{4} \) of a mile from London-bridge.

Morgan-Street, Commercial-Road,the second on the L. a few doors from Cannon-street-road towards

Whitechapel.

Morning-Advertiser Newspaper-Office, -at 11, Catherine-st. Strand, about ten doors on the R. from 342, in the Strand.

Morning-Chronicle Newspaper-Office, --- at 143, Strand, nearly op. Catherine-st. about <sup>1</sup>/<sub>3</sub> of a mile on the L. from Temple-bar.

Morning-Herald Newspaper-Office,at 18, Catherine-st. two or three doors on the R. from 342, in the Strand.

Morning-Post Newspaper-Office,at 335, Strand, nearly op. Somerset-house, about  $\frac{1}{4}$  of a mile on the R. from Temple-bar.

Morris's Causeway, Narrow-Wall, Lambeth, -on the E. side of the Patent-shot-manufactory, near 3 of a mile above Blackfriars-bridge.

Morris's Court, New-Square or Lane, Horselydown,—the first on the R. a few doors from 102, Shad-Thames.

Morris's Walk, Castle-Lane, Borough,-the first coach-turning on the L. from Castle-st. towards Maid-lane.

Mortimer - Market, Tottenham-Court-Road,—is op. 103, near Howland-st. about ½ a mile on the R. from Oxford-st.

Mortimer-Street, Cavendish-Square,at the N. E. corner, extending to 49, Wells-st.

Morton-Street, Newington-Causeway,—the first on the L. near  $\frac{1}{8}$ of a mile from the Elephant and Castle towards the Borough, it leads to St. George's market.

Mosley-Place, Brick-Lane, Spitalfields,—at 204, the third on the

L. about

L. about to of a mile from op. the

church, Whitechapel.

Moss's Alley, Bankside, Southwark, about twenty doors W. from Thames-st. it leads to Maid-lane nearly op. Great Guildford-st.

Moss's Court, Queen-Street, Borough,—at 102, the first on the L. two or three doors from Union-

street.

Motley-Court, Motley-Street, Curtain-Road,—at 10, on the S. side,

it leads to 21, Chapel-st.

Motley-Street, Curtain-Road, Shoreditch,—the second on the L. about  $\frac{1}{6}$  of a mile from Worshipst. it extends to Phipps-st.

Mouldmakers - Row, Foster - Lane, Cheapside,—entrance by the first on the L. about eight doors from

148, Cheapside.

Mount, Kent-Street, Borough,—entrance by 284 and 298, being a few doors on the R. from St.

George's church.

Mount-Court, Harrow-Alley, Gravel-Lane, Houndsditch,—the first on the R. from Gravel-lane towards the middle of Petticoatlane.

Mount - Gardens, Westminster bridge-Road, Lambetli, -the second on the R. from the Marsh-gate

towards the Asylum.

Mount's Gateway, Butcher-Row, Upper East-Smithfield,—the first on the R. a few doors from Upper East-Smithfield, it leads to Great Garden-st.

Mount-Place, Whitechapel-Road,—
forms part of the R. side, about
4 of a mile from the church, it
extends from Cannon-street-road,
to the London-hospital.

Mount-Place or Row, Gibraltar-Row, St. George's Fields,—at 28, about  $\frac{1}{8}$  of a mile on the L. from

Prospect-place.

Mount-Place, Walworth,—on the E. side the High-st. or road, nearly

op. the Montpelier-gardens, about  $\frac{3}{4}$  of a mile on the L. from the Elephant and Castle.

Mount-Pleasant, Gray's-Inn-Lane, the E. end of Elm-st. from 86, Gray's - inn - lane leading into

Baynes-row.

Mount-Pleasant, City-Road,—the first on the L. in East-row, nearly op. Winckworth's Buildings about ½ a mile N. from Finsbury-sq.

Mount-Pleasant, Stepney,—a few houses on the L. in York-place from the World's End public-house

towards Mile end.

Mount-Row, Davies-Street, Berkeley-Square,—at 22, about seven doors on the L. from the N. W. corner

of the said square.

Mount-Row, Winckworth's Buildings, City-Road,—is behind the houses which form East-row, op-Winckworth's Buildings, near ½ a mile N. from Finsbury-square.

Mount-Row, Kent-Road,—-forms part of the N. side, between the Bricklayers-arms and the

Paragon.

Mount-Row, Bridge-Road, Lambeth,—forms part of the L. side, about ¼ of a mile from Westminster-bridge, it extends from the Marsh-gate to Oakley-st.

Mount-Street, Berkeley-Square, at the N. W. corner where the numbers begin and end, viz. 1 and 128, it extends to Park-lane, about <sup>1</sup>/<sub>4</sub> of a mile in length.

Mount-Street, Bethnal-Green,—the continuation of Rose-st. entering by 45, Church-st. nearly op. Brick-lane, it leads to Virginia-st. or row, behind Shoreditch-church.

Mount-Street, Whitechapel-Road,—
about ¼ of a mile below the
church, being the first on the L,
in Cannon-st. road, and behind
Mount-place.

Mount-Street, Whitechapel-Road,at 206, on the E. side the Lon-

don-

don-hospital, being the first on the R. east from the last described.

Mount-Street, Bridge-Road, Lambeth,—forms part of the R. side, about \(\frac{1}{4}\) of a mile from Westminster-bridge, it extends from the Marsh-gate to op. the Asylum.

Mount-Street, Walworth,—on the E. side the High-st. or road, nearly op. the Montpelier-gardens, about a of a mile on the L. from the

Elephant and Castle.

Mount - Terrace, Cannon - Street-Road,—forms part of the E. side, adjoining Whitechapel-road, at the W. end of Mount-place.

Mud's Court, Lamb's - Conduit -Street, Red-Lion-Square,—at 54, leading into Ormond-place or

yard.

Muggeridge's Buildings, Castle-Street, Borough,—at 46, near Castle-lane, being the first on the R. from 13, Redcross-st.

Mulberry-Court, Great Bell-Alley, Coleman-Street,—the first on the L. a few doors from 57, Colemanst. towards Little Bell-alley.

Mulberry-Court, Long-Alley, Moorfields,—entrance a few doors on the L. from the N. side of Moorfields.

Mulberry-Court, Petticoat-Lane, about & of a mile on the R. from 41, Aldgate High-st. or the first on the L. from Wentworth-st.

Mulberry-Court, Three Colt-Street,
Limehouse,—between the S. side
of the church and Mitre-court or
buildings.

Mulberry-Court, Castle-Street, Borough,—at 28, about that number of houses on the L. from 14, Redcross-st.

Mulberry-Court, Long-Lane, Bermondsey,—by Miles's Rents, about \( \frac{1}{6} \) of a mile on the L. from Bermondsey-church-yard.

Mulberry - Gardens, Nightingale-Lane, East-Smithfield,—is nearly op. Burr-st. it leads to Ten Foot-way, by the side of the London-docks.

Mulberry-Street, Commercial-Road, the second on the L. from Whitechapel-church, and nearly opposite Back Church-lane, it extends to Sion-square.

Mullings's Buildings, Blue-Anchor-Road, Bermondsey,—a few doors on the R. east of Fort-place.

Mumford-Court, Milk-Street, Cheapside,—at 10, about that number of houses on the R. from 116, Cheapside.

Muscovy-Court, Great Tower-Hill, at 17, in the corner, on the W. side of Savage-gardens and the

Trinity-house.

Music - House - Court, High-Street, Shadwell,—at 54, about two or three doors W. from the Churchyard.

Mutton-Lane, Clerkenwell,—at the N. W. corner of Clerkenwellgreen, leading to Vine-st. and Hatton-wall.

Mutton-Lane, Mile-End-Road, the third on the R. below the turnpike, extending from Assembly-row to Redman's row.

Myrtle-Row, Hoxton-Town,-forms part of the W. side, adjoining Myrtle-st. about \( \frac{1}{4} \) of a mile on the L. from Old-street-road.

Myrtle-Street, Hoxton-Town,—the third coach-turning on the La about <sup>1</sup>/<sub>4</sub> of a mile from Old-street-road, it extends to Gloucester-terrace.

## N

NAG'S - HEAD - COURT. Knightsbridge,—about ½ a mile on the R. from Hyde-parkcorner, and two or three doors E. from the Barracks.

Nag's-Head-Court, Drury-Lane,-

at 119, about five doors S. from Princes-st.

Nag's- Head-Court, Golden-Lane, St. Luke's,—the second on the L. about twelve doors from Old-st.

Nag's-Head-Court, Golden-Lane, Cripplegate or St. Luke's,—two or three doors on the R. from

Barbican.

Nag's - Head - Court, Gracechurch-Street,—at 34, about ½ of a mile on the L. from London-bridge, it leads to 28, Clement's lane.

Nag's-Head-Inn, Borough High-Street,—at 100, and near \( \frac{1}{3} \) of a mile on the L. from London-

bridge.

Nag's-Head-Yard, Oxford-Street, at 314, nearly op.Market-st. about 3 of a mile on the L. from St. Giles's.

Nag's-Head-Yard, Hackney-Road,about 5/1 of a mile on the R. from

Shoreditch-church.

Nailsey-Place, Salmon-Lane, Limehouse,—about  $\frac{1}{8}$  of a mile on the L. from the Commercial-road, towards Stepney-church.

Naked-Boy-Alley, Upper Thames-Street,—behind 53, near the middle of the S. side, op. Bread-street-

hill

Naked-Boy-Alley, Princes-Street, Lambeth,—the first on the R. a few yards from Broad-st.

Naked-Boy-Court, Ludgate-Hill, at 31, about seven doors W. from

the Old-Bailey.

Narrow-Street, Ratcliffe or Limehouse,—at Ratcliffe-cross-stairs, extending to Fore-st. being parallel to the Thames, near \frac{1}{3} of a

mile in length.

Narrow-Wall, Lambeth,—the continuation of Pedlar's Acre, by Westminster - bridge, to Upperground, Christ-church, by the line of the river, about <sup>3</sup>/<sub>4</sub> of a mile in length.

Nassau-Street, King-Street, Soho,-

at 12, the second on the R. from Princes-st. leading to Gerrard-st. and Newport-market.

National - Register Newspaper-Office,—about seven doors on the R. in Catherine-street, from 342, in

the Strand.

Naval-Row, Blackwall,—the E. continuation of Poplar High-st. from Blackwall-causeway towards the East-India-dock.

Navy-Office, Somerset-Place, —on the S. side, facing the entrance

from the Strand.

Navy-Pay-Office, Somerset-Place, on the W. or on the R. from the

Strand.

Neal's Passage, Great Earl-Street, Seven-Dials,—at 14, three doors on the R. from King-st. it leads to 13, Queen-st.

Neal's Yard, Queen-Street, Seven-Dials,—at 18, three doors on the R. from 51, King-st. it leads to 14, Great St. Andrew-st.

Neat-Boys-Court, Fashion - Street, Spitalfields,—the third on the R.

from 194, Brick-lane.

Neat-Houses, Chelsea,—a district on the N. bank of the Thames, extending from Tothill-fields, Westminster, to Chelsea.

Neat-Houses-Row, Chelsea or Pimlico,-the continuation of George's row from the bridge, Pimlico, to-

wards the Thames.

Neckinger-Road or Lane, Parker's Row, Bermondsey,—about  $\frac{1}{8}$  of a mile on the R. from Hickman's Folly, extending from the turnpike to the Grange-road.

Nelson's Court, Ratcliffe-Highway, at 123, a few doors E. from St. George's church, and nearly op.

Old Gravel-lane.

Nelson's Passage, Great Arthur-Street, St. Luke's,—at 7, a few doors on the R. from 10, Goswell-street.

Nelson's Place, Bowling - Green-Buildings, Buildings, New - Road, Marybone,—a few doors on the L. from the said road, by the Yorkshirestingo.

Nelson's Place, City-Road,—about the middle of the S. side of Newst. between Upper Fountain-place

and Bath-st.

Nelson's Place, Poplar High-Street, a few doors E. of the Green-dragon, about ½ a mile on the L. from the Commercial-road.

Nelson's Place, Blackman-Street, Borough,—at 102, about six doors on the R. from Lant-st. towards

the King's Bench.

Nelson's Place, Lock's Fields, Walworth,—at the Obelisk by Salisbury-place, leading towards the middle of East-lane, through Sunst. and North-st.

Nelson's Place, Kent-Road,—is part of the L. side, about  $\frac{1}{3}$  of a mile below the Bricklayers-arms.

Nelson's Place, London-Road, St. George's Fields—about nine doors on the L. from the Elephant and Castle towards the Obelisk.

Nelson's Row, Deptford Lower Road,—near  $\frac{1}{8}$  of a mile on the L. from the Halfway-house to-

wards Deptford.

Nelson-Square, Blackfriars-Road, about  $\frac{3}{8}$  of a mile from the bridge, being the first on the L. from Charlotte-st. towards the Obelisk.

Nelson-Street, City-Road,—about 5 of a mile on the L. from Finsbury-square, and nearly op. the Shepherd and Shepherdess, it leads to Rateliffe-row and towards Oldstreet.

Nelson-Street, Bethnal-Green,—behind Shoreditch-church, being the second on the L. in Mount-st. from 45, Church-st.

Nelson-Street, Goodman's Fields, at 13, Red-lion-st. about six doors on the R. from 30, Whitechapel High-st. Melson's Terrace, City-Road,—about a mile on the R. from Finsbury - square towards Islington, nearly op. Sidney-st.

Neptune - Court, Neptune - Street, Lock's Fields, Walworth,—about the middle of the N. side, leading

into Thomas-st.

Neptune-Court, Neptune-Street, Rotherhithe,—at the E. end of Newst. on the R. near Albion-st.

Neptune-Place, New-Cut or Lambeth-Marsh,—about  $\frac{1}{R}$  of a mile N. from the Horn-brewery towards Narrow-wall, entering by the third on the R. from Blackfriars-road.

Neptune-Place, Lock's Fields, Walworth,—on the E. side of Neptune-st. by the Obelisk, at the W.

end of Salisbury-place.

Neptune Street, Lock's Fields, Walworth,—the third on the L. from Garmouth or Rodney-row, Kentroad towards Salisbury - place, Park-place, and East-lane.

Neptune-Street, Wellclose-Square, at 33, about the middle of the S. side, extending to 71, Parsons-st.

Neptune-Street, Rotherhithe,——the S. continuation of Elephant-lane, entering by 344, Rotherhithe-st, near the church.

Nesbitt's Rents, Three Colt-Street, Limehouse,—at 26, a few doors on the R. from Ropemakers-fields

towards Gun-lane.

Nettleton-Court, Aldersgate-Street,at 26, about ten doors on the R. from Falcon-street, towards Barbican.

Nevil's Court, Fetter-Lane,—at 37, about the middle of the E. side, it leads to 15, Great New-st.

New - Alley, Three Colt - Street, Limehouse,—at 63, the first on the L. from Ropemakers-fields towards the church.

New-Buildings, Dark-Entry, Lower East-Smithfield,—the first on the L. from L. from 59, Lower East-Smithfield towards 27, Nightingale-lane.

New - Buildings, Fox and Knot-Court, Cow-Lane, Snow-Hill, the first on the R. a few yards from 41, Cow-lane.

New-Buildings, Little Bell-Alley. See New-Court, Swan-Alley.

New-Church, Strand. See St. Maryle-Strand.

New-Court, New-Way, Orchard-Street, Westminster, -at 13, about seven doors on the L. from 14, Orchard-st.

New-Court, Little Chapel-Street, Westminster,—a few doors on the L. from the E. end of James-st.

New-Court, Duck-Lane, Westminster,—about eight doors on the L. from 58, Orchard-st. towards Old Pye-st.

New-Court, Strand,—at 205, op. St. Clement's church, near \( \frac{1}{8} \) of a mile on the L. from Temple-bar.

New-Court, Carey-Street, Chancery-Lane,—at 16, nearly op. Serle-st. it leads to Little Shire-lane.

New-Court, Temple,—the first on the L. in Devereux-court, from 218, in the Strand, it leads to Essex - court, Brick - court, and Middle Temple-lane.

New - Court, Great New - Street, Fetter-Lane,—at 24, three doors on the L. from West Harding-st.

New-Court, Fleet-Market,—at 19, the second on the R. from Ludgate-hill, two or three doors N. from the Fleet-prison.

New-Court, Old-Bailey,—at 50, about the middle of the W. side, it leads to 19, Fleet-lane.

New-Court, Portpool-Lane, Gray's-Inn-Lane,—at 50, the second on the L. from Gray's-inn-lane towards 61, Leather-lane.

New-Court, Goswell-Street,—at 10, about ½ of a mile on the R. north from Barbican, it leads into Great Arthur-st. New-Court, Allen-Street, Clerkenwell,—the first on the R. from 113, Goswell-st.

New-Court, St. Peter's Lane, West-Smithfield,—the second on the R. from 68, St. John-st. towards Cow-cross.

New-Court, St. John's Street, Clerkenwell,—at 210, about \(\frac{1}{3}\) of a mile on the L. from West-Smithfield.

New-Court, Cloth-Fair, West-Smithfield,—the second on the L. a few doors from 60, West-Smithfield, near Long-lane.

New-Court, Brick-Lane, St. Luke's, at 80, the first on the R. a few doors from 113, Old-st.

New-Court, Fore-Street, Cripplegate,—at 122, op. the church, near the N. end of Wood-st.

New-Court, Fore-Street, Cripplegate,—at 87, nearly op. Aldermanbury-postern.

New-Court, Swan-Alley, Coleman-Street,—the continuation of it on the R. from 67, Coleman-st. leading to Little Bell-alley.

New-Court, Bow-Lane, Cheapside, at 4, the first on the R. from 58, Cheapside.

New-Court, St. Swithin's Lane, at 10, about the middle of the W. side, or the third on the R. from 10, Lombard-st.

New-Court, Throgmorton-Street, about six doors on the R. from the Bank of England towards Old Broad-st.

New-Court, Old Broad-Street,—at .7, the third on the R. from the Royal-Exchange.

New-Court, Long-Alley, Moorfields,—four doors on the L. from the N. side of Moorfields.

New - Court, Long - Alley, Moorfields,—a few yards on the L. from Worship-st. towards Moorfields.

New - Court, Crown - Street, Finsbury, bury,—on the W. side of Maxwell-Court, being the second on the L. from Wilson--st.

New-Court, Holywell-lane, Shore-ditch,—at 18, being the fourth on the R. from 194, Shoreditch High-st.

New-Court, Holywell-Lane, Shore-ditch,—at 48, nearly op. the last

described.

New-Court, Acorn-Alley, Bishopsgate,—thefirst on the L. from 124, Bishopsgate-without, near Skinner-st.

New-Court, Hackney-Road,—the second on the R. a few doors from

Shoreditch-church.

New-Court, Church-Street, Bethnal-Green,—at 49, nearly op. Brick-lane, about ¼ of a mile on the L. from 65, Shoreditch.

New-Court, Dorset-Street, Spitalfields,—about the middle of the N. side, viz. between Crispin-st.

and Red-Lion-st.

New-Court, Brown's Lane, Spitalfields,—at 34, the second on the L. about eight doors E. from Red-lion-st.

New-Court, Great Pearl-Street, Spitalfields,—at 31, about four doors on the L. from 20, Wheeler-

street.

New-Court, Quaker-Street, Spitalfields,—the second on the R. about twelve doors from 29, Wheeler-st.

New-Court, Fashion-Street, Spitalfields,—the second on the L. about twenty doors from 194, Brick-lane.

New-Court, Wentworth-Street, Spitalfields,—about seven doors on the L. from Petticoat-lane.

New - Court, King - Street, Creechurch-Lane,—the second on the R. a few doors from 87, Leadenhall-st. it leads to Little Duke's place.

New-Court, Crutched-Friars,-at 45,

a few doors on the L. from 64<sup>a</sup> Mark-lane and nearly op. Savagegardens.

New-Court, Well-Yard, Goodman's Fields,-the continuation of Wellyard, on the R. entering by 82,

Lemon-st.

New-Court, St. Catherine's Square, at the N. W. corner of the square, entering by 41, St. Catherine's st.

New-Court, Nightingale-Lane,—at 43, being the first on the L. from the entrance to the London-docks.

New-Court, Upper Chapman-Street, St. George's in the East,—the second on the L. a few doors from Cannon-street-road.

New - Court, Frying - Pan - Alley, Petticoat-Lane,—about five doors on the R. from Petticoat-lane, near Widegate-st.

New-Court, George-Yard, Whitechapel,—the second on the L. from 88, Whitechapel High-st.

New-Court, New-Street, Mile-End Old-Town,—the first on the R. from Fieldgate-st. Whitechapelroad.

New-Court, Bethnal-Green,—a few doors on the L. from the N. W. corner of the Green, and nearly op. Patriot-square.

New - Court, Three Colt - Street, Limehouse,—at 14, about the middle of the E. side, it is also called Three Colt-Court.

New-Court, High-Street, Newington,—a few doors on the L. from the church towards Kennington, it leads into Frederick's Place.

New-Court, Tooley-Street, Southwark,—at 232, a few doors on the R. from London-bridge.

New-Court, High-Street, Borough, at 155, on the N. side St. George's

church.

New-Court, White-Street, Borough, at 17, the third on the L. from St. George's church, towards Longlane, Bermondsey.

New-

New-Court, Castle-Lane, Borough,- 1 about eight doors on the L. from Castle-st. towards Maid-lane.

New-Crane-Stairs and Dock, Wapping-Street,—at 198, or the bottom of New Gravel-lane, from 22, Shadwell High-st. about 14 mile below London-bridge, and op. Hanover-stairs, Rotherhithe.

New - Cut, Church - Lane, Limehouse,—a few doors on the L. from 70, Ropemakers-fields, leading to the Barge-river and the Drawbridge in Narrow-st.

New-Cut, Lambeth-Marsh, ——the continuation of Charlotte-st. op. Surrey-chapel, Blackfriars-road,

to the Marsh-gate.

New-England Coffee-House,--at 82. Old Broad-st. about twelve doors on the L. from the S. E. corner of the Bank of England.

New-Grove, Mile-End-Road, -between the Ploughand Thompson's nursery, about 21 miles on the R.

from Aldgate.

New - Inn, Wych - Street, Drury-Lane,—a few doors on the R. from St. Clement's church in the Strand, it leads to Sr. Clement's Inn and Clare-market.

New-Inn, Old-Bailey, -behind 51,

op. the Sessions-house.

New-Inn-Buildings, Wych-Street, Drury-Lane,—a few doors on the R. from St. Clement's church in the Strand, leading to New-inn.

New-Inn-Passage, Haughton-Street, Clare - Market, -- at 21, about seven doors on the R. from Newcastle-Street, Strand, leading into New-inn.

New - Inn - Yard, Shoreditch High-Street,—at 176, by the turnpike, the third on the R. from the church towards Bishopsgate.

New-Inn-Square, Bateman's Row, Shoreditch,—the second on the L. a few doors from 159, Shoreditch

High-st.

New-Inn-Street, New-Inn-Yard, Shoreditch,—the second on the R. from 176, Shoreditch High-st. extending to Bateman's row.

New-Lane, Shad-Thames, Horselydown,—at 102, op. Horselydown New-stairs, it extends to

32, Gainsford-st.

New-Place, Poplar High-Street,forms part of the R. side, about a mile from the Commercialroad, being the first row below the Terrace.

New-Prison, Clerkenwell, - faces the N. end of St. James's Place from

Aylesbury-st.

New-Rents, St. Martin's-le-Grand,at 35, two or three doors on the R. from 66, Newgate-st.

New-River-Head, Spa-Fields,-about of a mile N. from Spa-fieldschapel, and on the W. side of Sadler's Wells.

New-River-Office, Whitefriars,is facing the S. end of Dorset-st. from Salisbury-square, entering

by 82, Fleet-st..

New-Road, Marybone,—commences at 82, Edgware-road, about 🗓 a mile on the R. from Tyburnturnpike, or is the E. continuation of Chapel-st. Lisson-green, leading to Sommers - town, Pentonville, and Islington.

New-Road, Hans-Town,-the first W. parallel to Sloane-st. commencing near Knightsbridge, and extending to Sloane-Square.

New-Road, St. George's in the East,—the continuation of Cablestreet, being the first north parallel to part of Ratcliffe-high-

New-Road, Cannon-Street or Cannon-Street-Road, St. George's in the East,—the N. continuation of Cannon-st, to 210, Whitechapel-

New-Road, Dock-Head or Bermond-See Parker's Row. sey. Gg NewNew-Road, Bermondsey. See Ber-

mondsey New-Road.

New-Row, Kennington-Common, a few small houses by the footpath which leads from the E. side of the Common towards Camberwell.

New-Square, Orchard-Street, Westminster,—at 38, the second on the L. a few doors from Dean-st.

New-Square, Lincoln's-Inn. Lincoln's-Inn New-Square.

New-Square, Minories,—behind 130, about the middle of the W. side, leading to Vine-st. on the R. and to John-st. on the left.

New-Square, Stepney. See Trafal-

gar-Square.

New - Square, New - Lane, Shad-Thames,—is the broadest part of the said Lane, near 102, Shad-Thames.

New - Street, Brompton or Hans-Town,—the first street on the L. from Knightsbridge along Brompton High-st. or road, it leads to Exeter-st.

New-Street, Broad-Street, Carnaby-Market or Golden-Square,—at 46, nearly op. Poland-st. from

365, Oxford-street.

New-Street, Spring-Gardens, Charing-Cross,—entrance by 52, Charing-cross, bearing to the L. a few yards and then to the R. leading to St. James's Park.

New-Street, Covent-Garden,—the continuation of King-st. extending

to 57, St. Martin's lane.

New - Street, Baker - Street North, Marybone,—op. 15, about ten doors on the L. from the New-Road, it leads to Park-st.

New-Street, Dyot-Street, St. Giles's,four doors on the R. from 28, Great Russell-st. leading into

Bainbridge-st.

New-Street (Great), Fetter-Lane, the first on the L. in West-Harding-st. from 20, Fetter-lane. New-Street (Little), Shoe-Lane,—at 89, the first street on the L. from 130, Fleet-st. leading to Middle New-st.

New-Street (Middle), Great New-Street, Fetter-Lane,—at 14, on the E. side, leading to Little New-st. and 89, Shoe-lane.

New-Street-Hill, Little New-Street, Shoe-Lane,—the first on the L. a few yards from 89, Shoe-lane.

New-Street-Square, Great New-St. Fetter-Lane,—is op. Dean-st. from 43, Fetter-lane, leading to Little New-st..

New-Street, Blackfriars,—the continuation of Creed-lane, entering by 14, Ludgate-st. it leads to Ireland-yard and St. Andrew's hill.

New-Street, Old-Street, St. Luke's, at 91, the second E. from the church, it extends to Richmond-

street.

Axe).

New-Street, Aldersgate-Street,—at 126, the first on the R. about ten doors from Long-lane, towards St. Martin's-le-Grand, it leads to Cloth-fair.

New-Street, Bowling-Street, Clerkenwell,—a few yards on the L. from Turnmill-st. it leads into Peter-st.

New-Street, City-Road,—about ½ a mile on the L. from Finsbury-sq. extending from Upper Fountain-place to Rateliffe-row.

New-Street, St. Mary-Axe,——the continuation of St. Mary-Axe, from Camomile-st. to 55, Houndsditch (also called New St. Mary-

New-Street, Bishopsgate-Street,—2t 30, the second on the R. north from the church, it leads to the India-Company's warehouse.

New-Street, Gibraltar-Fields, Bethnal-Green,—the first E. parallel to part of Turk-st. extending from Duke-st. towards Virginia-st.

New-

New-Street, Fieldgate-Street, Whitechapel or Mile-End Old-Town,at 21, about ten doors on the R. from 266, Whitechapel-road.

New-Street, St. Catherine's, --- the continuation of St. Catherine's lane, entering by 50, Upper East-Smithfield to St. Catherine's

square.

New-Street, Lower East Smithfield,~ at CG, a few doors on the R. from Butcher-row, leading into the last

described.

New-Street, Shadwell-Market,-at the S. E. corner, entering by 67, Shadwell High-st. and extending to Shadwell-dock.

New-Street, Princes-Street, Lambeth,—the first on the L. a few yards from Vauxhall-row, or from Glasshouse-st. leading to Fore-st.

New-Street, Great Guildford-Street, Borough,—the third on the R. a few doors from 35, Queen-st.

New-Street, Maze-Pond, Borough,the continuation of Joiner-st. entering by 211, Tooley-st. or at the E. end of St. Thomas's st. on the right.

New-Street, Blackfriars-Road or St. George's Fields,—the last on the L. from Blackfriars-bridge and facing the Obelisk, it leads to

Pearl-row and Dover-st.

New-Street (Little), Borough-Road, St. George's Fields,—the second on the R. from Stones-end towards the Obelisk, extending to the King's Bench.

New-Street, Newington or Kennington High Road, -op. the 2 milestone from Cornhill, about \(\frac{3}{3}\) of a mile on the L. from Newington-

church.

New-Street, Kent-Road or Walworth, on the W. side of Unionrow, entrance the third on the R. from the Elephant and Castle.

New-Street, East-Lane, Walworth,is the N. parallel to part of it, being the first on the R. in Camdenst. from the chapel in East-lane.

New-Street, Dock-Head, Horselydown,—the E. continuation of Fair-st. and of Free-School-st. to Russell-st, and Dock-Head.

New-Street, Adam-Street, Rotherhithe,-at 76, about the middle

of the N. side.

New-Street, Neptune-Street, Rotherhithe,—the third on the L. from Elephant-lane, three or four doors S. from Albion-st.

New - Terrace, Tabernacle - Walk, Moorfields,—the row of houses on the W. side the Tabernacle.

New-Walk, Shad-Thames, Horselydown,—the first on the L. from Dockhead, it extends to Thomasstreet.

New-Way, Orchard-Street, Westminster,-about twelve doors on the R. from Dean-st. extending to the Great Almonry.

New-Way, Maze, Borough, -at 30, the first on the R. from 196, Tooley-st. leading to Broadway and St. Thomas's street.

New-Wharf, Limehouse-Hole,—between Limehouse-hole-stairs and the entrance to the West-Indiadocks.

New - Yard, Great Queen - Street, Lincoln's - Inn - Fields, --- at 55, about twenty-two doors on the L. from the N. W. corner of Lincoln's-inn-fields.

Newby's Place, Poplar High-Street or Road, -about 5 of a mile on the L. from the Commercial-road and near the Green-dragon.

Newcastle-Court, Strand,——a few doors on the R. from Temple-bar, towards St. Clement's church, it leads to Old Boswell-court.

Newcastle-Court, College-Hill, Upper Thames-St.—about five doors on the R. from Cloak-lane or from Great St. Thomas Apostles.

Newcastle - Place, Clerkenwell-

Close.

Close,—forms part of the R. side, from Clerkenwell-green and nearly adjoins the W. side of the church.

Newcastle-Place, Mile-End,—about ten doors on the R. east of the tumpike, extending to Groveplace.

Newcastle-Row Clerkenwell-Close, on the E. side of Newcastle-

place.

Newcastle-Street, Strand,—at 309, by the New-church, it leads to Stanhope-st. Clare-market.

Newcastle - Street, Clerkenwell-Close,—the first on the R. in St. James's st. entering by St. James's place, E. side the church.

Newgate - Market, — entrance by Rose-st. from 20, Newgate-st. or by Paved-alley from 30, Pa-

ternoster-row.

Newgate-Prison, Old-Bailey,—at the N. end of it, adjoining New-

gate-st.

Newgate-Street,—the W. continuation of Cheapside on the R. extending to the Old-Bailey and to Snow-hill.

Newington - Butts, Newington, Surrey,—there is no particular pile of buildings distinguished by this name, but the neighbourhood about the Elephant and Castle is so called.

Newington-Causeway,—commences at Stones-end by the King's Bench, and extends to the Elephant and

Castle.

Newington-Road,—the same as the last article, but generally the buildings on the R. from the King's Bench are distinguished by this name.

Newington - Place, Newington, Surrey, forms part of the E. side the High-road, op. the 2 milestone from Cornhill, extending to Kennington-Common.

Newington - Terrace, Newington, Surrey,—the N. E. corner of Kennington - common, nearly facing the Horns Tavern.

Newly's Court, Pleasant - Row, Mile-End New-Town, - the fourth on the R. from Pelham-st. entering by 60, Brick-lane, Spitalfields.

Newman's Mews, Castle - Street, Oxford-Street,—at 74, three doors on the L. from S1, Newman-st.

Newman's Passage, Newman-St. at 26, about that number of doors on the R. from 39, Oxford-st. it leads to Upper Rathbone-place.

Newman's Row, Lincoln's - Inn-Fields,—at the N. E. corner, about six houses on the L. towards Great

Turnstile.

Newman's Row, Bermondsey-St. at 117, the second on the R. from the church towards Tooley-st.

Newman-Street, Oxford-Street,—at 39, near ½ of a mile on the R. from St. Giles's, it extends to Charles-st. Middlesex-hospital.

Newman's Yard, Newman-Street, Oxford-Street,—ten doors on the

R. from 39, Oxford-st.

Newmarket-Street, Wapping-St. at 157, about \( \frac{1}{4} \) of a mile on the L. east from the church, being the continuation of Old Gravel-lane from 65, Ratcliffe-highway.

Newmarket - Terrace, Cambridge-Heath, Hackney-Road, — forms part of the E. side, op. Heathplace, being the first row on the R. from the turnpike towards Hackney.

Newnham-Place, Bishopsgate-Without,—at 134, about ten doors on

the L. north of Sun-st.

Newnham-Street, Edgware-Road, is parallel to part of the said road, say from 60 to 78, or the first on the L. in Queen-st. extending to John-st.

Newport-Market, Great Newport-Street,—by the W. end of it,

near

Newport-Street (Great), St. Martin's Lane, Charing-Cross,—the last on the L. near ; of a mile from Charing cross and op. Long-acre.

Newport-Street (Little), -the W. continuation of the last described, bearing to the L. it extends from

Castle-st. to Grafton-st.

Newport's Yard, Old-Street, St. Luke's,-nearly op. 77, being the first on the L. from Bunhill-row towards Goswell-st.

News Newspaper-Office,—at 28, Brydges-st. about twelve doors on the R. from 342, in the Strand,

along Catherine-st.

Newton-Court, Strand, --- behind 436, leading from Old Round-

Court to Vine-st.

Newton-Street, High-Holborn, -at 207, about 3 of a mile on the L. from Fleet-market, it leads to Charles-st. and 174, Drury-lane.

Nicholas-Church, Old Fish-Street,-about five doors on the R. east from the Old-Change, being the corner of Old Fishstre**ct-**hill.

St. Nicholas-Church-Yard, Bread-Street-Hill, Upper Thames-St.about ten doors on the L. from 201. Upper Thames-st. leading to Old Fish-street-hill.

Nicholas-Lane, Lombard-Street,at 24, the third on the R. from the Mansion-house, it extends to

60, Cannon-st.

Nicol's Court, Rosemary-Lane,—at 88, nearly op. Dock-st. about thirteen doors W. of White-lionstreet.

Nicol's Row, Church-Street, Bethnal-Green,—at 30, about \( \frac{1}{8} \) of a mile on the L. from 65, Shoreditch.

Nicol's Square, Cripplegate,—at the N. end of Castle-st. from Falconsquare, or the S. end of Well-st. from 21, Jewin-st.

near Long-acre and St. Martin's Nicol-Street (Old), Bethnal-Green,the first N. parallel to part of Church-st. being the first on the R. in Cock-lane.

Nicol-Street (New), Bethnal-Green,the first N. parallel to the last described, or the second on the R.

in Cock-lane.

Nicol-Street (Half), Bethnal-Green,the third on the R, in Cock-lane. from behind 65, Shoreditch.

Night-Lane, St. Luke's-the continuation of Brick-lane, entering

by 113, Old-street.

Nightingale - Court, Swan - Alley. Upper East-Smithfield,—a few yards on the R. from behind 102, Upper East - Smithfield, Nightingale-lane.

Nightingale-Court, Swan-Street or Alley, Nightingale-Lane, -behind the houses in Nightingale - lane, which adjoin Upper East-Smith-

field.

Nightingale - Lane, Upper East-Smithfield,—at 110, facing the entrance to the London-Docks, it leads to Hermitage-bridge.

Fore - Street. Nightingale - Lane, Limehouse,—at 60, by the W.

end of Ropemakers-fields.

Nile - Place, Weymouth - Street. Kent-Road,—the first on the R. a few doors from Brighton-place, near the Elephant and Castle.

Nine-Elms, Vauxhall or Battersea-Fields,—the first on the R. about of a mile from Vauxhall-turnpike towards Wandsworth, and op. the 3 mile-stone.

Nixon - Square, Crescent, Tewin-Street, Cripplegate,—on the W. side, and behind the houses which form the N. side of Jewin-st.

Nixon's Yard, Princes-Street, Pimlico. See Princes-Court.

No Name-Court, Bedfordbury,—at 26, about three doors on the L. from New-st. St. Martin's lane.

Noah's Ark-Alley, Queen-Street, Ratcliffe,

Close,—forms part of the R. side, from Clerkenwell-green and nearly adjoins the W. side of the church.

Newcastle-Place, Mile-End,—about ten doors on the R. east of the turnpike, extending to Groveplace.

Newcastle-Row.Clerkenwell-Close.on the E. side of Newcastle-

place.

Newcastle-Street, Strand,-at 309, by the New-church, it leads to Stanhope-st. Clare-market.

Newcastle - Street, Clerkenwell-Close,—the first on the R. in St. James's st. entering by St. James's place, E. side the church.

Newgate - Market, --- entrance by Rose-st. from 20, Newgate-st. or by Paved-alley from 30, Pa-

terno ter-row.

Newgate-Prison, Old-Bailey, --- at the N. end of it, adjoining New-

gate-st.

Newgate-Street,-the W. continuation of Cheapside on the R. extending to the Old-Bailey and to Snow-hill.

Newington - Butts, Newington, Surrey,—there is no particular pile of buildings distinguished by this name, but the neighbourhood about the Elephant and Castle is so called.

Newington-Causeway,—commences at Stones-end by the King's Bench, and extends to the Elephant and

Castle.

Newington-Road,—the same as the last article, but generally the buildings on the R. from the King's Bench are distinguished by this name.

Newington - Place, Newington, Surrey, -forms part of the E. side the High-road, op. the 2 milestone from Cornhill, extending to Kennington-Common.

Newington - Terrace, Newington, Surrey, -- the N. E. corner of Kennington - common, nearly facing the Horns Tavern.

Newly's Court, Pleasant - Row. Mile-End New-Town,-the fourth on the R. from Pelham-st. entering by 60, Brick-lane, Spitalfields.

Néwman's Mews, Castle - Street, Oxford-Street, ----at 74, three doors on the L. from SI, New-

man-st.

Newman's Passage, Newman-St.at 26, about that number of doors on the R. from 39, Oxford-st. it leads to Upper Rathbone-place.

Newman's Row, Lincoln's - Inn-Fields, -at the N. E. corner, about six houses on the L. towards Great

Turnstile.

Newman's Row, Bermondsey-St.at 117, the second on the R. from the church towards Tooley-st.

Newman-Street, Oxford-Street,—at 39, near 5 of a mile on the R. from St. Giles's, it extends to Charles-st. Middlesex-hospital.

Newman's Yard, Newman-Street, Oxford-Street,—ten doors on the

R. from 39, Oxford-st.

Newmarket-Street, Wapping-St.at 157, about \frac{1}{4} of a mile on the L. east from the church, being the continuation of Old Gravel-Iane from 65, Ratcliffe-highway.

Newmarket - Terrace, Cambridge-Heath, Hackney-Road, --- forms part of the E. side, op. Heathplace, being the first row on the R. from the turnpike towards Hackney.

Newnham-Place, Bishopsgate-Without,-at 134, about ten doors on

the L. north of Sun-st.

Newnham-Street, Edgware-Road, is parallel to part of the said road, say from 60 to 78, or the first on the L. in Queen-st. extending to John-st.

Newport-Market, Great Newport-Street,—by the W. end of it,

near

Newport-Street (Great), St. Martin's Lane, Charing-Cross,—the last on the L. near i of a mile from Charing cross and op. Long-acre.

Newport-Street (Little),—the W. continuation of the last described, bearing to the L. it extends from

Castle-st. to Grafton-st.

Newport's Yard, Old-Street, St. Luke's,-nearly op. 77, being the first on the L. from Bunhill-row towards Goswell-st.

News Newspaper-Office, --- at 28, Brydges-st. about twelve doors on the R. from 342, in the Strand, along Catherine-st.

Newton-Court, Strand, --- behind 436, leading from Old Round-

Court to Vine-st.

Newton-Street, High-Holborn, -at 207, about \( \frac{1}{4} \) of a mile on the L. from Fleet-market, it leads to Charles-st. and 174, Drury-lane.

Nicholas-Church, Old Fish-Street,-about five doors on the R. east from the Old-Change, being the corner of Old Fishstre**c**t-hill.

St. Nicholas-Church-Yard, Bread-Street-Hill, Upper Thames-St .about ten doors on the L. from 201, Upper Thames-st. leading to Old Fish-street-hill.

Nicholas-Lane, Lombard-Street,at 24, the third on the R. from the Mansion-house, it extends to

60, Cannon-st.

Nicol's Court, Rosemary-Lane,—at 88, nearly op. Dock-st. about thirteen doors W. of White-lionstreet.

Nicol's Row, Church-Street, Bethnal-Green,—at 30, about a of a mile on the L. from 65, Shoreditch.

Nicol's Square, Cripplegate,—at the N. end of Castle-st. from Falconsquare, or the S. end of Well-st, from 21, Jewin-st.

near Long-acre and St. Martin's Nicol-Street (Old), Bethnal-Green,the first N. parallel to part of Church-st. being the first on the R. in Cock-lane.

Nicol-Street (New), Bethnal-Green,the first N. parallel to the last described, or the second on the R.

in Cock-lane.

Nicol-Street (Half), Bethnal-Green,the third on the R, in Cock-lane. from behind 65, Shoreditch.

Night-Lane, St. Luke's—the continuation of Brick-lane, entering

by 113, Old-street.

Nightingale - Court, Swan - Alley. Upper East-Smithfield,—a few yards on the R. from behind 102. Upper East - Smithfield, Nightingale-lane.

Nightingale-Court, Swan-Street or Alley, Nightingale-Lane, -behind the houses in Nightingale - lane, which adjoin Upper East-Smith-

field.

Nightingale - Lane, Upper East-Smithfield,—at 110, facing the entrance to the London-Docks, it leads to Hermitage-bridge.

Nightingale - Lane, Fore - Street, Limehouse,—at 60, by the W.

end of Ropemakers-fields.

Nile - Place, Weymouth - Street. Kent-Road,—the first on the R. a few doors from Brighton-place, near the Elephant and Castle.

Nine-Elms, Vauxhall or Battersea-Fields,—the first on the R. about of a mile from Vauxhall-turnpike towards Wandsworth, and op. the 3 mile-stone.

Nixon - Square, Crescent, lewin-Street, Cripplegate,—on the W. side, and behind the houses which form the N. side of Jewin-st.

Nixon's Yard, Princes-Street, Pimlico. See Princes-Court.

No Name-Court, Bedfordbury,—at 26, about three doors on the L. from New-st. St. Martin's lane.

Noah's Ark-Alley, Queen-Street, Ratcliffe,

Ratcliffe,—the second on the R. east from London-st. it leads to Narrow-st.

Noah's-Ark-Court, Stangate, Lambeth,—the first on the R. a few yards from 7, Bridge-road, on the W. side of Astley's Theatre.

Noble-Street, Falcon-Square,—the N. continuation of Foster-lane, entering by 148, Cheapside.

Noble-Street, Goswell-Street, St. Luke's,—at 57, the second on the R. a few doors N. from Old-st.

Noble - Street, Poplar,—on the W. side Merchant's Buildings and the East-India Alms-houses, about ½ a mile on the R. from Limehouse-church, along the East-India-dock-road.

Noel-Street, Berwick - Street, Oxford-Street,—intersects it at 45, about ten doors from 373, Oxford-street.

Noel - Street, Bermondey New-Road,—the second on the L. a few doors from the Bricklayersarms.

Norfolk-Place, Curtain-Road,—the third on the L. from Old-streetroad, and between William-st. and Bateman's Row.

Norfolk-Place (Little),—the first on the R. in the last, a few doors from the Curtain-road.

Norfolk-Place. Church-Street, Lambeth,—at 19, about the middle of the S. side, and on the W. side of Norfolk-row.

Norfolk-Piace, St. George's Road, St. George's Fields,—forms part of the N. side, near the Elephant and Castle, and extends towards the Philanthropic-reform.

Notfolk - Place, East - Lane, Walworth,—about ½ of a mile on the R. from Walworth High-st. or road, near Richmond-place.

Norfolk-Place, Sali-bury-Street, Bermondsey or Rotherhithe,—the second on the L. a few doors from op. Fountain-stairs.

Norfolk-Row, Church-Street, Lambeth,—about the middle of the S. side, being the second E. from High-st.

Norfolk-Street, Park-Lane, Oxford-Street,—the first E. parallel to part of the said lane, extending from North-row to Wood's mews.

Norfolk - Street, Middlesex - Hospital,—on the E. side, being the continuation of Newman-st. entering by 39, Oxford-st.

Norfolk-Street, Strand,—at 180, the third on the L. about † of a mile from Temple-bar towards Somerset-place.

Norfolk-Street or Place, Kingsland-Road,—is a part of the said road, commencing about  $\frac{1}{6}$  of a mile from Shoreditch-church, and extending towards the Drapers-alms-

houses.
Norfolk - Street, Little GuildfordStreet, Borough,—the first on the
R. a few doors from 75, Queenstreet.

Norfolk Waggon-Office,—at 32, Sun-st. a few doors on the L. from 149, Bishopsgate-without.

Norman-Buildings, Wenlock-Street, St. Luke's,—at the W. end of it, from op. 36, Ironmonger-row.

Norman-Court, Cable-Street, Wellclove-Square,—at 41, nearly op. the N. E. passage to the said square.

Norman-Street, St. Luke's, —the continuation of Helmet-row, from the W. side of the church, entering by Old-st.

Norris-Court, Nightingale-Lane, at 26, the fourth on the L. from the entrance to the London-docks.

Norris-Court, Snow's Fields, Borough,—about ½ of a mile on the R. from 238, Bermondsey-st. towards Weston-st.

Norris-Street, Haymarket,—at 56, about

about eighteen doors on the R. from Piccadilly, it leads to St.

lames's Market.

North-Court, South-Street, Berkeley-Square,-about eight doors on the L. east from 17, South Audley-st.

North-East-Alley or Passage, Wellclose-Square,—at the N. E. corner, extending to 35, Cable-

street.

North-Green, Worship-Street, Holywell-Mount, -about twelve doors on the L. from Paul-st.

North-Mews, Little James Street, Gray's-Inn-Lane,--the first on the R. a few yards from Gray'sinn-lane.

North-Mews, North-Street, Tottenham-Court-Road,—at 12, about five doors on the R. from 70, John-st. behind Whitfield's chapel.

North-Place, Gray's-Inn-Lane,--forms part of the W. side, extends from Little James-st. towards Great Guilford-st.

North-Place (Upper), Gray's-Inn-Lane,—the N. continuation of the last.

North-Place, Phillips's Buildings, Sommers-Town,—the first on the L. a few doors from 20, Willstedstreet.

North - Place, Banner - Street, St. Luke's,-eight doors on the R. from 80, Bunhill-row, towards Whitecross-st.

North-Place, Bethnal-Green,---the first N. parallel to part of Greenst. about  $\frac{1}{8}$  of a mile on the L. from the Green, extending from Back-lane towards Bonner-st.

North's Place, Lambeth,—near ½ a mile on the R. from Westminster-bridge, and nearly op. the Asylum.

North - Place, West - Square, St. George's Fields,—behind the N. E. corner of the said square.

North-Row, Oxford-Street or Gros-

venor-Square, -the first on the R. in George-st. from 275, Oxfordst. extending to Park-lane.

North - Row - Mews, North - Row, Grosvenor-Square,—at 14, about three doors E. from 48, Park-st.

North-Row, East-Street or Lane, Walworth,—the first on the L. a few doors from Walworth Highst. or road.

Hans-Town,-about North-Street. six doors on the R. in Sleane-st. from Knightsbridge, extending to Elizabeth-st.

North-Street, Wood-Street, Westminster, the first street on the L. a few doors from 63, Millbank-st. it extends to St. John's-church-

yard.

North-Street, Marybone or Manchester-Square,—is somewhat parallel to and between High-st. and Manchester-street, extending from 12, South-st. to 12, Paradisestreet.

North - Street, Tottenham - Court-Road,—is behind Whitfield's chapel, extending from 70, Johnst. to 35, Charlotte-st.

North-Street, Pentonville or Battle-Bridge,-the fourth on the R. about I of a mile from the Chapel towards Sommers-Town.

North-Street (Old), Red-Lion-Sq. at 32, about the middle of the N. side, extending to 8, Theobald's road.

North - Street (New), Red - Lion-Square,—the continuation of the last to Boswell-court.

North-Street, Ropemakers - Street, Moorfields,—the second on the L. a few doors from the N. W. corner of Moorfields.

North-Street, City-Road,-the fourth on the R. about \frac{1}{2} of a mile from Finsbury-square and a few doors

S. from Old-st.

North-Street, Lumb-Street, Spital. fields,—at 11, the fourth on the R. about R. about 6 of a mile from 103, Bishopsgate-without, entering by

Spital-square.

North-Street, Whitechapel-Road,at 154, about \(\frac{1}{2}\) a mile on the L. east from the church, and a few doors W. from Mile-end-turnpike.

North-Street, Wilmot-Street, Bethnal-Green,-near the S. end of it, leading to Ducking-pond-row,

and the last described.

North-Street, Bethnal-Green,---the first on the L. in West-st. entering by Green-st. nearly op. Bonner-st.

North-Street, Poplar,—the first on the L. in the High-st. or road, about 3 of a mile from the Commercial-road, it leads to the East-India-dock-road.

North-Street, Lambeth, --- is about 1/2 a mile on the R. from Westminster - bridge, nearly op. the

Asylum.

North-Street, East-Lane, Walworth, about the middle of the N. side, it leads from the W. end of Apollo-buildings to Lock's fields.

Northam's Buildings, Sommers-Town,—the continuation Phillips's Buildings, entering by

20. Willsted-st.

Northampton-Buildings, Rosamond-Street, Clerkenwell,—at 45, the second on the R. from Corporation-lane towards Spa-fields.

Northampton - Place, St. John-St. Clerkenwell,—at the N. end, on the R. about \(\frac{1}{3}\) a mile from West-Smithfield, between Perceval-st. and Corporation-row.

Northampton - Place, Hackney-Road,—forms part of the R. side, adjoining James's place, about 🐇 of a mile from Shoreditch-church.

Northampton - Row, Rosamond-Street, Clerkenwell,—is parallel to part of the W. side, say from 24, to Braynes-row, Spa-fields.

Northampton-Scuare, Clerkenwell,-

between St. John-street-road and Goswell-street-road, communicating with the former by Ashby-st. and with the latter by Charles st.

Northampton-Street, Clerkenwell,is somewhat parallel to part of the E. side of St. John-st. entrance behind 199, being the corner of

Compten-st.

Northampton-Street (Lower), King-Street, Clerkenwell,—the first on the L. a few yards from Comptonstreet, entering by 199, St. John-

street.

Northampton-Terrace, City-Road,about 4 of a mile on the L. from Finsbury-sq. extending from the turnpike by the City-gardens towards Brick-lane, Old-st.

Northumberland-Alley, Fenchurch-Street,-at 78, about ten doors

on the L. from Aldgate.

Northumberland Coal-Company's-Office,-at 12, New Bridge-st. Blackfriars, about the middle of the W. side.

Northumberland-Court, Strand,—by Northumberland - house, a few yards on the R. from Charingcross.

Northumberland-Court, Southampton-Buildings, Holborn,—at 40, about ten doors on the L. from 320, High-Holborn.

Northumberland - Court, Compton-Street, Clerkenwell,—at 19, about fourteen doors on the L. from

107. Goswell-st.

Northumberland-Court, Northumberland-Alley, Fenchurch-Street,about the middle of the W. side, viz. between 78, Fenchurch-st. and Jewry-st. Crutched triars.

Northumberland - House, Strand,facing St. Martin's lane, a few yards on the R. from Charing-

cross.

Northumberland-Mews, Northumberland-Street, Marybone, --- is parallel to and behind part of the E. side of it, entering by Nottingham-st.

Northumberland-Passage, Northumberland-Street, Strand,-between 11 and 12, being that number of houses on the L. from the Strand.

Northumberland-Street, Strand,-at 4, the first on the R. a few yards from Charing-cross, it extends to

the Thames.

Northumberland-Street, New-Road, Marybone,—is by the turnpike. near  $\frac{3}{4}$  of a mile on the L. from Tottenham-court-road, extending to 18, Paddington-st.

Northumberland-Wharf, Surrey side Blackfriars-Bridge, -- on the E. side, or below the said bridge.

Norton-Falgate,—the N. continuation of Bishopsgate-st. to Shoreditch High-st. it commences at Spital-square on the R. and extends to Wor.hip-st. on the left.

Norton-Street, Marybone,—the first E. parallel to Portland-road, extending from 32, Upper Marybone-street to the New-road.

Norway - Place, Commercial - Road, Limehouse,—forms part of the L. side, about 4 of a mile from Limehouse-church towards London.

Norway - Street, Old - Street, St. Luke's,-at 19, the third on the R. from Goswell-st. it leads to Baltic-st. and Golden-lane.

Norway - Wharf, Millbank - Street, Westminster,—on the S. end of Abingdon-st. on the L. about of a mile above Westminster-

bridge.

Norwell-Place, Church-Street, Bethnal-Green,-forms part of the N. side by the turnpike, about  $\frac{1}{2}$  a mile on the L. from 65, Shore-

Norwich-Court, Fetter-Lane,-92, about sixteen doors on the R. from 30, Holborn-hill.

Norwich-Court, Upper East-Smith-

field,—at 22, nearly op. Butcher-

Nottingham-Court, Short's Gardens, Drury-Lane,—the second on the L. about twenty-four doors from

15, Drury-lane.

Nottingham - Place, New - Road. Marybone,—is near  $\frac{3}{4}$  of a mile on the L. from Tottenham-courtroad, and between High-st. and Northumberland-st.

Nottingham-Place, Mile-End Old-Town or Whitechapel,—at 51, Charlotte-St. being the third on the L. from Cannon-street-road,

towards Whitechapel.

Nottingham-Place, East-Lane, Walworth,—entrance by the first on the R. in South-st. from Apollobuildings, East-lane.

Nottingham - Street, High - Street, Marybone,—at 61, the first on the R. about  $\frac{1}{8}$  of a mile from the

New-road.

Nottingham-Warehouse & Waggon-Office, -at 90, London-wall, two or three doors on the L. from Wood-st.

Nun's Court, Coleman-Street,—at 74, about six doors on the L. from

London-wall.

Nursery-Place, St. George's Road, St. George's Fields,—about 1 of a mile on the L. from the Elephant and Castle, op. the Philanthropic-Reform.

Nursery-Place, Kent-Road,—forms part of the R. side, about \frac{1}{3} of a mile from the Bricklayers-arms

and adjoins East-lane.

Nursery-Row, Lock's Fields, Walworth, on the N. side of Townly's Nurscry, being the first

S. parallel to Bedford-st.

Nursery-Row, St. George's Road, St. George's Fields,-forms part of the S. side, extending from Nursery-Place towards the Indigentblind-school.

Nutkin's Corner, Bermondsey or HhRotherhithe.

Rotherhithe-Wall,—the first on Off-Alley, Villiers-Street, Strand, the R. below Mill-st. St. Saviour's dock, it leads to George's row and the Neckinger-turnpike.

AKLEY-ROW, Thomas-Street, Bethnal-Green, about six doors on the L. from 119, Bricklane.

Oakley-Street, Bridge-Road, Lambeth,-the third on the L. about 3 of a mile from Westminsterbridge, towards the Asylum.

Oat - Lane, Noble - Street, Foster-Lane,-at 11, the fourth Coachturning on the R. from 147, Cheapside, it leads to 94, Woodstreet.

Oatmeal-Yard, Dog and Bear-Yard, Tooley-Street,—the last on the R. from 128, E. end of Tooleystreet.

Obelisk, Fleet-Market,—at the S. end of it, between Ludgate-hill and Fleet-st.

Blackfriars - Road, Obelisk. George's Fields,—at the S. end of it, about <sup>2</sup> of a mile from the bridge.

Obelisk, Lock's Fields, Walworth,at the W. end of Salisbury-place and near Neptune-place.

Observer Newspaper - Office, ---- at 169, Strand, nearly op. the Newchurch, about I of a mile on the L. from Temple-bar.

Ocean-Row, Stepney, -forms that part of Cow-lane which is nearly op. the Walnut-tree public-house.

Ocean-Street, Cow-Lane, Stepney,the first on the L. a few doors from Stepney Old-square, it leads to Trafalgar-square.

Kennington-Com-Octagon-Place, mon, -on the W. side, forming the corner of the road which leads to the Green op. the Horns Tavern. four doors on the L. from 32, in the Strand, it extends to Georgecourt.

Offertory or Offerty-School, Little Vine Street, Piccadilly,-two or three doors on the L. from 5, Swallow-st.

Ogle - Court, Queen Ann - Street See Upper Ogle-st.

Ogle - Mews, Upper Ogle - Street, Marybone, -four doors on the L. from 14, Queen Ann-st. East.

Ogle - Square, Upper Ogle - Street, Marybone,—a few small houses behind 10, three doors on the L. from 9, Upper Marybone-st.

Ogle-Street, Queen Ann-Street East, Marybone,—at 19, six doors E. from 28, Great Titchfield-st.

Ogle-Street (Upper), Queen Ann-Street East,—at 14, about doors E. from the last described.

St. Olave's Church, Tooley-Street,a few doors on the L. from London-bridge.

St. Olave's Stairs, Tooley-Street,about six doors on the L. from London-bridge.

Old-Bailey, Ludgate-Hill,-at 28, the first street on the L. about twenty doors from Fleet-market, it extends to Newgate-st.

Old-Bethlem. See Bethlem. Old-Buildings or Square, Lincoln's Inn. See Lincoln's Inn.

Old-Change, Cheapside, - about six doors on the R. from St. Paul's. church-yard, extending to Old Fish-st.

Old-Jewry. See Jewry.

Old Pay-Office, Old Broad-Street,behind 54, in the said street, nearly op. the Excise-Office.

Old-Street, St. Luke's,-the second on the I. about 4 of a mile from the N. W. corner of Finsbury-sq. it extends to Goswell-st. where the numbers begin and end, viz. 1 and 150.

Old-

Old-Street-Road,—the E. continuation of Old-st. extending from the City-road to op. Shoreditchchurch, near 1/2 a mile in length.

Old-Street-Square, St. Luke's,—at the N. end of Henry-st. entering by 89, Old-st. a few doors W. from St. Luke's hospital.

Old Swan-Lane and Stairs. See

Swan.

Oliver-Court, Bowling-Street, Westminster,-at 23, about five doors on the L. from the W. end of Wood-st. towards Dean's yard.

One-Swan-Yard, Bishopsgate-Without,-behind 180, a few doors on the L. north from the church.

One-Tun-Court, Strand,—at 24, being that number of houses on the R. from Charing-cross.

Onslow-Street, Clerkenwell, first street on the L. in Vine-st. from Mutton-lane, entering by the N. W. corner of Clerkenwellgreen.

Opera-House, Haymarket, --- on the W. side near Pall-mall, about 2 of a mile on the L. from Charing-

Orange - Court, Swallow - Street or King-Street, Carnaby-Market. See

Orange-Street.

Orange-Court, Castle-Street, Leicester-Square,—the first N. from the King's mews, leading into Orange-st.

Orange - Court, Drury - Lane, --- at 130, about the middle of the E. side, five doors N. from Princes-

Orange-Court, Rose-Street, Soho,at 10, three or four doors on the R. from Crown-st.

Orange - Court, Old Nicol - Street, Bethnal-Green,—the first on the L. a few doors E. from Cross-st.

Orange-Court, Wapping-Street,—at 23, being that number of houses on the L. below Hermitage-bridge. Orange-Court or Row, FieldgateStreet, Mile-End Old-Town or Whitechapel,—the first on the L. a few doors from 266, Whitecha-

pel-road.

Orange - Row, Kennington - Road, Newington,-forms part of the W. side, by the Plough and Harrow the corner of Kenningtonlane, and extending towards the Common.

Orange-Street, Swallow-Street,-at 55,  $\frac{1}{4}$  of a mile on the R. from 44, Piccadilly, it leads to 88,

King-st.

Orange-Street, Leicester-Square, -- is parallel to part of the S. side of it, extending from St. Martin's street to Castle-st.

Orange-Street, Red-Lion-Square .at the N. W. corner, extending to 20, King-st. near Bloomsbury-

square.

Orange-Street, Loman's Pond, Borough,—the first on the L. in Gravel-lane, a few doors from Charlotte-st. Blackfriars-road towards the King's Bench.

Orchard, New-Street or Market-St. Shadwell,—the first on the L. a few doors from the S. E. corner of Shadwell-market towards the

Thames.

Orchard, Broad-Street, Ratcliffe,on the N. side, or between it and Brook-st, entrance by 85, Broadstreet.

Orchard-Street, Portman-Square,the S. E. corner, extending to 197, Oxford-st. being the fourth on the L. in the said street from Tyburn-turnpike.

Orchard-Street, Westminster,-the first on the R. in Dean-st. from Tothill-st. W. end of the Abbey, it extends to Great Chapel-st.

Orchard-Street, St. Luke's,—the N. continuation of Ironmonger-Row through a narrow passage, entering by 97, Old-st. it extends to Ratcliffe-row.

Ordnance-

Ordnance-Office, Pall-Mall,—at 91, op. George-st. late Cumberlandhouse.

Ordnance-Office, Tower,—is op. the bridge or first turning or entrance on the R. from Iron-gate, St. Cathetine's.

Orford-Row, Kent-Road,—forms part of the R. side, about \( \frac{1}{2} \) of a mile E. from or below the Brick-layers-arms.

Orion's Buildings, Castle - Street, Borough. See Orton's Buildings.

Ormond-House-Academy, Paradise-Row, Chelsea,—the third house on the R. from the hospital towards Battersea-bridge.

Ormond-Mews, Great Ormond-St. Queen-Square,—entrance at 12, in the said street, and at 28, Devonshire-st. three doors from the S.E. corner of Queen-square.

Ormond-Place, Great Ormond-St. Queen-Square,—entrance at 24, also at 54, Lamb's-conduit-st.

Ormond-Row, Chelsea,—on the W. side the hospital, extending from Paradise-row to Durham-place.

Ormond - Street (Great), Lamb's-Conduit-Street,—at 50, the fifth coach-turning on the L. from 71, High-Holborn, along Red-lion-st. it extends to Queen-square.

Ormond - Street (Little), Queen-Square,—is op. the last described, leading to Southampton-row.

Ormond-Street (New), Lamb's-Conduit-Street,—at 31, the fifth coach-turning on the R. from 71, High-Holborn, along Red-lionst, it extends to Millman-st.

Ormond-Yard. See Ormond-Mews and Ormond-Place.

Ormond - Yard, York - Street, St. James's Square,—about four doors on the L. from the N. side, and near the same distance from the S. side of St. James's church.

Orphans-School, City-Road,—nearly op. Anderson's Buildings, about

of a mile on the L. from Finsbury-square.

Orton's Buildings, Castle - Street, Borough,—the last on the L. from 13, Redcross-st.

Osband-Buildings, Bermondsey New-Road,—forms part of the E. side, a few doors on the R. from the Bricklayers-arms.

Osborn - Place, Whitechapel,—the second coach-turning on the R. about 1 of a mile from op. Whitechapel church, along Osborn-st. it leads to Chicksand-st. Mile-End New-Town.

Osborn-Street, Whitechapel High-Street,—at 71, nearly op. the church, it is continued by Bricklane.

Osnaburgh-Row, King's Road, Pimlico,—the first on the R. from Upper Eaton-st. or from Grosvenor-place towards Chelsea.

Ossulstone-Street, Sommers-Town, the continuation of Willsted-stextending to Phænix-st. near the Polygon or Clarendon-square.

Oval, Kennington,—at the S. end of Bowling-green-row, entering op. the Horns Tavern, Kennington-common.

Owen's Alms - Houses, Islington-Road,—on the E. side, a few doors on the L. from the Cityroad towards Sadler's Wells.

Owen's Court, Owen's Place, Goswell-Street-Road,—on the N. side the Quakers - school, being the first on the L. from Rawstonestreet.

Owen's Place, Goswell-Street-Road,forms part of the W. side, adjoining Owen's Row, it extends to Gwyn's Buildings, City-road.

Owen's Row, Goswell-Street-Road, the first on the R. from the Cityroad or from Islington, extending to St. John's-street-road, nearly op. Sadler's Wells.

Oxendon-Chapel, Oxendon-Street, Haymarket, Haymarket,—four doors on the R. from oventry-st.

Oxendon-Street, James-Street, Haymarket,—about six doors on the L. from 18, in the Haymarket, it extends to 27, Coventry-st.

Oxford-Arms-Inn, Warwick-Lane, is the third on the R. from 10, Newgate-st. or the second on the L. from 29, Ludgate-st. along Ave-Maria-lane.

Oxford - Arms - Passage, Warwick-Lane,—between the Inn-yard and

Warwick-lane.

Oxford-Buildings, Oxford-Street, at 299, between New Bond-st. and South Moiton-st. leading into Woodstock-st.

Oxford-Chapel, Vere-Street,—eight doors on the R. from 151, Oxford-st. being the corner of Hen-

rietta-st.

Oxford-Court, Oxford-Street,—at 319, four doors W. from Swallow-street.

Oxford-Court, Cannon-Street,—is the first on the L. in Salters-hallpassage, from 82, Cannon-st.

Oxford-House-Academy, Hackney-Road,—near the Nag's-head, about \(\frac{3}{2}\) of a mile on the R. from Shoreditch-church.

Oxford-Market, Oxford-Street,—at 87, being that number of houses on the R. about  $\frac{3}{8}$  of a nile from

St. Giles's.

Oxford-Place, Westminster-Bridge-Road,—forms part of the R. side, a few doors from the Obelisk, it extends from Duke-st. to the Free-masons-school.

Oxford-Rhedarium, Oxford-Street, at 29, about  $\frac{1}{7}$  of a mile on the R. from St. Giles's, six doors W.

from Rathbone-place.

Oxford-Street,—commences at St. Giles's, and the S. end of Tottenham-court-road, where the numbers begin and end, viz. I and 440, extends W. to Tyburn-turn-

pike, where there is 215, about 15

mile in length.

Oxley-Court, Parker's Row, Bermondsey,—a few doors an the L. from Hickman's Folly, towards the Neckinger - turnpike, it extends to John-st.

## P

PACKER-BUILDINGS, Temple,—the third on the R. in Mitre-Court from 44, Fleet-st. towards King's-bench-walk.

Packer-Court. Still-Alley, Houndsditch,—the first on the R. a few yards from 104, Houndsditch.

Packer-Court, Coleman-Street,-the first on the R. two or three doors from Lothbury or from the Old-Jewry, Cheapside.

Packstons-Alley, Rotherhithe-St.→ at 312, the third on the R. below the church, and on the W.

side of Swan-lane.

Paddington-Buildings, Paddington, between the Edgware-road and the Harrow-road.

Paddington-Green, Paddington, the open space on the R. in the Harrow-road, from the Edgwareroad by Paddington-church.

Paddington - Street, High - Street, Marybone,—at 70, the second on the R. about & of a mile from the New-road, or the fifth on the R. in Baker-st. from Portman-square.

Pageants, Rotherhithe,—near a mile below the church, and about \$\frac{1}{6}\$ of a mile above Cuckold's Point, facing Duke's Shore, Limchouse.

Page's Walk, Grange-Road, Bermondsey,—the first coach-turning on the R. about \(\frac{1}{8}\) of a mile from Bermondsey New-road.

Pagets-Court or Place, Blue-Gate-Fields, Shadwell,—the third on the R. a few doors from 95, Rat-

cliffe-highway.

Fagets-

Pagets - Place, Blue - Gate - Fields, | Palmer's Rents, Snow's Fields, Bo-Shadwell,—the first on the R. two or three doors from 95, Ratcliffe-highway.

Painter's Buildings, Norfolk-Place, Curtain-Road,—on the N. side, or a few yards on the L. from the Curtain-road.

Painter's Court, Bury-Street, St. James's,—at 25, about five doors on the R. from Jermyn-st.

Painters-Hall, Little 'Trinity-Lane,about nine doors on the L. from 199, Upper Thames-st. near the S. end of Bow-lane.

Painter's Rents, Broad-Street, Ratcliffe,—at 68, about 3 of a mile on the L. east from Shadwell-

church.

Palace-Row, Tottenham-Court New-Road,—forms part of the N. side, extending from the Hampstead-road towards the turnpike.

Palace - Street, Westminster, --- the continuation of Charlotte-st. from Pimlico, entering by the third on the L. from Buckingham-gate.

Palace - Wharf, Lambeth, --- op. Ferry-st. on the S. side of the

church.

Palace-Yard (New), Westminster, behind the houses which form the S. side of Bridge-st. extending to Westminster-hall.

Palace-Yard (Old), Westminster,the open space on the S. side of Westminster-hall by the Abbey.

Palatine-Place, Commercial-Road, forms part of the N. side, between Plumbers-row and Greenfield-st. near 1 of a mile on the L. from Whitechapel-church.

Pall-Mall, St. James's,—at the S. end of the Haymarket, near the Opera-House, where the numbers begin and end, viz. 1 and 133, it

extends to the Palace.

Pall - Mall - Court, Pall - Mall, St. James's,—about the middle of the S. side, nearly op. 30.

rough,—the third on the L. near i of a mile from 238, Bermondsey-street.

Palmer's Village, Westminster,about ½ a mile from Buckinghamgate along lames-st. bearing to the R. entrance on the N. side of Bridewell.

Palmer's Yard, Bermondsey or Rotherhithe-Wall, --- the second on the R. a few doors below Eastlane, by Palmer's Rope-walk.

Palsgrave or Palgrave - Court, Strand,-at 222, about twelve doors on the L. from Temple-

bar.

Pancras Female - Charity - School, Hampstead-Road,—on the S. side the chapel, about  $\frac{1}{4}$  of a mile on the R. from Tottenham-courtroad.

Pancras-Lane, Queen-Street, Cheapside,—at 83, about eight doors on the L. from 70, Cheapside.

Paneras-Place, Paneras-Street, tenham-Court-Road,—the first on the L. a few yards from the said road.

St. Pancras - Place, St. Pancras,forms part of the row on the R. side of the road, from the Smallpox-hospital towards the church.

Pancras - Street, Tottenham - Court-Road,—about  $\frac{1}{2}$  a mile on the R. from St. Giles's, and nearly op. Howland-st.

Pancras - Walk, St. Pancras,-the N. end of Vernon's Buildings,

near the church.

Pannier-Alley, Newgate-Street,—at 50, eight doors on the L. from Cheapside, it leads to Paternoster-

Panorama, Leicester-Square, -at the N. E. corner, by Cranbourn-st.

Panorama, Strand,—at 169, nearly op. the New-church.

Pan's-Head-Yard or Court, Leicester-Street, Swallow-Street,-

three

three doors on the L. from 32, Swallow-st. towards Warwick-st.

Pantheon, Oxford-Street,—at 360, about six doors W. from Polaudst, near \( \frac{1}{3} \) of a mile on the L. from St. Giles's.

Panton - Square, Coventry - Street, Haymarker,—at 13, about the

middle of the N. side.

Panton-Street, Haymarket,—at 21, the first on the L. from Coventrystreet.

Paper-Buildings, Temple,—on the W. side of King's-bench-walk, by the Temple-gardens, being the last row on the R. entering by Mitre-court from 14, Fleet-st.

Parade, St. James's Park,—the E. end of it, by the Horse-guards.

Parade (Old), North Audley-Street, at 1.4, about seven doors on the L. from 263, Oxford-st. and nearly op. Green-st.

Paradise-Buildings, Lambeth Upper-Marsh,—a few doors on the L. from the Marsh - gate, nearly

facing Stangate-st.

Paradise - Court, Paradise - Street, Battle-Bridge, St. Pancras,—the first on the R. from Britannia-st.

Paradise-Court, Castle-Yard, Gravel-Lane, Christ-Church,—at the S. end, entering by the Falcon Glassmanufactory.

Paradise - Place, Paradise - Street, Marybone,—six doors on the R.

from 82, High-st.

Paradise - Place, Tabernacle - Place, Finsbury - Square,—a few doors on the R. from Leonard-st. towards Old-street-road.

Paradise-Place or Row, Lambeth Upper-Marsh,—the continuation of it on the L. to Royal-row.

Paradise-Place, Paradise-Row, Rotherhithe,—at 10, being a few doors on the L. from Deptford Lower-road.

Paradise-Row, Chelsea,—on the S. W. side the hospital, extending to

the Thames, and towards Batter.

sea-bridge.

Paradise - Row, Palmer's Village, Westminster,—is a few doors on the L. entering by the N. side of Bridewell, from Brewers-Green.

Paradise-Row, St. Pancras,—on the N. side the Small-pox-hospital, extending from Pancras-place to

Vernon's Buildings.

Paradise-Row, Bethnal-Green,—the W. side of the Green, extending from Bethnal - green - road to Peacock-court.

Paradise-Row, Charles-Street, Old Gravel-Lane,—the E. continuation of it, entering by 44; Gravel-

lane.

Paradise-Row, Ratcliffe-Square, entrance by the S. E. corner, near Butcher-row.

Paradise-Row, High--Street, Lambeth,—the first on the L. a few doors from the church, it extends to Lumbeth-walk.

Paradise-Row, Gravel-Lane, Southwark,—a few doors on the R. south from Charlotte-st. and nearly op. Loman's Pond.

Paradise-Row, Rotherhithe,—the first S. parallel to Paradise-st. extending from Lucas-st. to Deptford Lower-road.

Paradise-Street, High-Street, Marybone,—at 82, the third on the L. about <sup>1</sup>/<sub>8</sub> of a mile from Charles-

st. Manchester-sq.

Paradise - Street, Éritannia - Street, Battle - Bridge, St. Pancras,—a few doors on the L. from Gray'sinu-lane, it extends to Field-st.

Paradise-Street, Paul-Street, Finsbury,—the fourth on the L. from the N. E. corner of Finsbury-sq.

Paradise-Street, Poplar High-Street or Road,—is nearly op. the Blackhorse, about \( \frac{1}{3} \) of a mile on the L. from the Commercial-road, leading into Noble-st.

Paradise-Street, Rotherhithe,—th

first

first S. parallel to part of Rotherhithe-st. extending from Mill-Pond-bridge, towards Deptford Lower-road.

Paradise-Walk, Paradise-Row, Chelsea,-is nearly op. 18, leading

towards the Thames.

Paragon, Kent-Road,—a few doors W. from the turnpike, by the Bricklayers-arms, and near 1 a mile on the R. from the Elephant and Castle.

Paragon-Chapel, Webb-Street, Bermondsey New-Road,-at the E.

end from the said road.

Paragon-Mews, Kent-Road, -at the back of the houses which form the W. side of the Paragon.

Paragon-Place, Kent-Road,—forms part of the S. side, adjoining both

ends of the Paragon.

Paragon-Place, Lock's Fields, Walworth,-the continuation of Trafalgar-place, entering by Rodneyrow, Kent-road, towards East-

Paragon-Row, Lock's Fields, Walworth, about the middle of Para-

gon-place.

Pardon-Court, Pardon-Passage, St. John-Street, Clerkenwell,-a few yards on the R. from 163, St. lohn-st.

Pardon - Passage, St. John - Street, Clerkenwell,—at 163, about  $\frac{1}{4}$  of a mile on the R. from Smithfield, leading into Wildernes-row.

Parietalia-Place, Snow's Fields, Borough,-about 1 of a mile on the R. from 109, High-st. Borough,

along King-st.

Paris-Place, Chapel-Street, Paddington or Lisson-Green,—the first on the L. a few doors from the turnpike on the Edgeware-road.

Tooley-Street,—the Parish-Street, last on the R. near \( \frac{1}{2} \) a mile

from London-bridge.

Park's or Parkers - Court, Whitechapel High-Street,-at 48, about sixteen doors E. of Red-lion-st.

Park-Lane, Piccadilly,—the second on the L. about f of a mile from the turnpike Hyde-park-corner, it extends on the E. side of Hydepark to Oxford-st. about 3 of a mile in length.

Park-Lane, Baker-Street North, Marybone,—the first W. parallel to part of it, extending from New-

st, to Park-place.

Park - Place, Baker - Street North, Marybone,—the continuation of it on the L. about E of a mile from the New-road.

Park-Place, Knightsbridge, - on the E. side of the barracks, about \( \frac{1}{2} \) a mile on the R. from Hyde-park-

Park-Place, St. James's Street,—at 60, the second on the R. from 163,

Piccadilly.

Park-Place, Carlisle-Lane, Lambeth,-is op. Canterbury-place, being the last on the R. from near the Marsh-gate.

Park-Place, Kennington-Cross,forms part of the W. side the High-road, op. the White-hart, being the continuation of Princesplace.

Park-Place, East-Lane, Walworth,the fourth on the R. about 1 of a mile from the Kent-road, leading to Salisbury-place, Lock's fields.

Park-Prospect, Knightsbridge,—-a few doors W. from the chapel, and about ? of a mile on the R. from Hyde-park-corner.

Park-Prospect, St. James's Park,-a few doors on the L. from Great George-street, towards Queensquare.

Park-Row, Mill's Buildings, Knightsbridge,—at the N. end from the High-road, near the barracks.

Park-Row, Limehouse-Causeway, part of the N. side, being a few doors on the L. from the entrance at Three Colt-st.

Park-Street, Oxford-Street,—at 248,

the second on the R. from Tyburnturnpike, it extends to South-st. where the numbers begin and end, viz. 1 and 120.

Park-Street, Westminster, -at the N. end of Cartwright-st. from the Broadway, W. end of Tothill-st.

Park - Street, Baker - Street North, Marybone,—the second W. parallel to part of it, extending from New st. to Park-place.

Park-Street, Limehouse-Hole, -- is by Mitchell's Rope-walk, being a few doors on the L. from the

Lime-kilns.

Park-Street, Kennington-Cross, -is nearly op. the White-hart and Kennington-lane, about a mile on the R. from Westminster-bridge.

Park-Street, Borough-Market,-on the W. side, leading to Redcrossst. on the L. and to Maid-lane and Bankside on the right.

Parker's Lane, Drury-Lane,-at 161, the first N. parallel to Great Queen-st. also the first on the R. in Little Queen-st. from 122, High-Holborn.

Place, Middlesex-Street, Parker's Sommers - Town,—at 25, three doors on the L. from Phænix-st.

Parker's Row, Bermondsey,-the first coach-turning on the R. in Hickman's Folly from Dock-head, extending to the Neckinger-turnpike.

Parker's Yard, Little Bartholomew-Close, West-Smithfield, three doors S. from New-st. near Long-lane.

Parliament-Court, Artillery-Lane or Street, Bishopsgate-Without,the second on the R. from op. 160, Bishopsgate-st.

Parliament-Place, Old Palace-Yard, Westm.—at the corner of Abing. don-st. it leads to the Thames.

Parliament-Street, Westminster,-the continuation of Whitehall on the L. about 4 of a mile from Charingcross, it extends to Bridge-st.

Parliament - Street, St. George's

Fields,—-the S. E. side of St. George's Market, near Londonst. London-road.

Parling's Court, Lambeth-Road, St. George's Fields, --- at 33, the second on the R. about i of a mile from the Obelisk.

Parrot - Alley, Playhouse - Yard, Whitecross-Street, St. Luke's,-a few yards on the R. from 188,

Whitecross-st.

Parr's Buildings, North-Row, Grosvenor-Square, -at 20, about eight doors on the L. from North Audley-st.

Parson's Court, Bride-Lane, - a few yards on the L. from 10, New

Bridge-st. Blackfriars.

Parsons-Stairs, Lower East-Smithfield,—by 82, about 1 of a mile below the Tower, and on the W. side of Hermitage-bridge.

Parsons-Street, Upper East-Smithfield,—the continuation of it to

Ratcliffe-highway.

Parsons and Syme's Waggon-Office,at 69, Old-Bailey, two or three doors on the L. from Ludgate-hill.

Parsonage-Row, Newington High-Road,-part of the W. side, op. Cross-street, extending from the church towards the Elephant and Castle.

Parsonage-Walk, Newington High-Road,-the first on the R. from the Elephant and Castle, towards the church, leading to the Church-yard.

Parsonage-Yard, Shoreditch,—three doors on the L. from the church towards Bishopsgate.

Partridge-Court, Houndsditch,-at 130, about the middle of the L. side, from op. Bishopsgate-church.

Pasfield's Rents, Paradise-Street, Rotherhithe,-the second and the third on the L. from Mill-pond-bridge. Passing - Alley, St. John - Street,

Clerkenwell,—at 40, about \( \frac{1}{3} \) of a mile on the L. from Smithfield.

Patent-Office,—at 4, Lincoln's-Inn Ιi Old-

Chancery-lane.

Paternoster-Row, St. Paul's-Church-Yard,—the first on the R. in Ave-maria-lane from 29, Ludgate-st. extending to Cheapside.

Paternoster-Row, Spitalfields, -the E. continuation of Union-st. entering by 69, Bishopsgate-street-without.

Paternoster - Row (Little), Spitalfields,—four doors on the R. in

the last, from Union-st.

Patience-Street, Wheeler-Street, Spitalfields,—at the N. end of it, three or four doors S. from Anchorst. near Webb-square, entering by 47, Shoreditch High-st.

Patriot-Row, Bethnal-Green,--adjoining Patriot-Square, and extending towards the Green.

Patriot-Square, Bethnal-Green,—the first on the R. a few doors from the Green towards Hackney-road.

Patriot - Street, James - Street, St. George's in the East,—a few doors on the R. from Cannonstreet-road towards Marman-st.

Patton's Place, Lock's Fields, Walworth,—is op. Paragon-row, being the first on the L. from the Kent-road along Rodney-row and Garmouth-Row.

Paty's Court, Holywell-Lane, Shoreditch, -the second on the L. about fifteen doors from 194. Shoreditch

High-st.

Paul's Alley, Redeross-Street, Cripplegate,—at 13, about ten doors S. from Barbican, it leads to Harecourt and 62, Aldersgate-st.

St. Paul's Alley, St. Paul's Church-Yard,—at 69, about the middle

of the N. side.

Paul's Bakehouse, Godalmin-Street, Doctors - Commons,—about six doors on the R. from 15, on the S. side, of St. Paul's church-yard.

St. Paul's Chain, St. Paul's Church-Yard,-at 15, being that number of houses on the R. from Ludgate-st.

Old - Square, entering op. 40, St. Paul's Church-Yard, -the houses surround and front St. which Paul's Cathedral, the numbers begin and end at Ludgate-st.

St. Paul's Church, Covent-Garden,on the W. side of Covent-garden-

market.

St. Paul's Church, Shadwell, --- on the S. side of Shadwell High-st. about 1 of a mile on the R. east of St. George's church.

St. Paul's College, St. Paul's Church-Yard,—about three doors on the

R. from Ludgate-st.

Paul's Court, Huggin-Lane, Wood-Street, Cheapside,-three doors on the L. from 115, Wood-st.

St. Paul's Place, Walworth-Common,-on the W. side of Westmoreland-academy, about & of a mile on the L. from Surrey-sq.

St. Paul's School, St. Paul's Church-Yard, -between 41 and 42, six doors on the L. from Cheapside.

Paul-Square, Paul-Street, Finsbury-Square,—at 44, the first on the R. from Worship-st.

Paul-Street, Finsbury-Square,-the continuation of Wilson-st. from the N. side of Moorfields, it commences at Worship-st. and leads to Old-street-road.

Paul's Wharf, Upper Thames-St.entrance by 22, op. Bennet's hill, near i of a mile below Blackfriarsbridge.

Paul's-Head-Court, Fenchurch-St. at 154, nearly op. Rood-lane.

Paved-Alley, Pall-Mall, --- at 66, about six doors on the L. from St. James's street.

Paved-Alley, Paternoster-Row,—at 30, about six doors from Warwick-lane, it leads to Newgatemarket.

Paved-Alley, Leadenhall-Market,on the N. side by the Red-lion, between the Butcher and Leathermarkets.

Moorfields, --- the W. Pavement, side side of Moorfields, extending from Moorgate to Finsbury-place.

Peacock-Alley, Morgan's-Lane,-the second on the L. a few doors from 80, Tooley-st, it leads into Mill-lane.

Peacock-Brewery, Whitecross-Street, Cripplegate,—a few doors on the

L. from 116, Fore-st.

Peacock-Court, Bethnal-Green,—
near the N. W. corner of the
Green, about  $\frac{1}{8}$  of a mile on the
L. from the Salmon and Ball.

Peacock-Place, Minories,—at 42, near the middle of the E. side, two

doors S. from Haydon-st.

Peacock-Street, Newington High-Street or Road,—the third on the L. a few doors from the church towards Kennington.

Peal-Alley, Shadwell High-Street, at 61, about six doors on the R. east from or below the church.

Pearl-Row, Blackfriars-Road,—the last on the L. from the bridge and nearly op. the Magdalen-hospital.

Pearl-Street (Great), Spitalfields,—
the continuation of Flower-deLis-st. entering by 10, Shoreditch
High-st. it extends from 20,
Wheeler-st. to Grey-eagle-st.

Pearl-Street (Little), Spitalfields,—at 8, in the last described, being the continuation of Vine-st. from 24,

Lamb -st.

Pearl-Street, St. George's in the East,—entrance either the first or second on the R. in King-st. from 30, New Gravel-lane, near Wapping.

Pearson's Alley, High-Street, Lambeth,—the first on the L. a few

yards from op. the church.
Pearson's Wharf, Upper ThamesStreet,—on the E. side of Puddledock, about <sup>1</sup>/<sub>8</sub> of a mile below
Blackfriars-bridge.

Pearson's - Wharf, Shad - Thames, -op. King's row or street, Horsely-

down.

Peartree-Alley, Cinnamon-Street,

Wapping,—is nearly op. King Edward-st. entering by 272, Wapping-st.

Peartree-Court, Clerkenwell-Close, at 20, being a few doors on the L.

north from the church.

Peartree - Court, Coppice - Row, Clerkenwell,—the first on the R. north from Clerkenwell-green.

Peartree-Court, Shoreditch High-Street,—at 130, nearly op. the

church.

Peartree-Court, Lambeth-Marsh, behind the Peartree public-house, a few yards on the L. towards

the Horn-brewery.

Peartree-Row, Lambeth-Marsh,——forms part of the N. side the road, about midway between Blackfriars-road and Westminster-bridge-road.

Peartree-Street, Lambeth-Marsh, is parallel to or behind Peartree-Row. See the last article.

Pear-Street or Peartree-Street, Westminster,—the W. continuation of Old Pye-st. extending from Ducklane to Strutton-ground.

Peartree-Street, Goswell-Street,—at 72, being the third on the R. north from Old-st. it extends to 13,

Brick-lane.

Peck's Rents, Cherrytree - Alley, Golden-Lane, St. Luke's,—a few doors on the L. from Golden-lane towards Hatfield-st.

Pedlars-Acre, Lambeth,—a few yards on the L. from the foot of Westminster-bridge, it extends to

Narrow-wall.

Peerless-Place, City-Road,—forms part of the W. side, between the turnpike and Peerless-row.

Peerless-Pool, City-Road,—is situate on the W.; side of Peerless-place and on the S. side of Peerless-row.

Peerless-Row, City-Road,—the first on the L. about  $\frac{1}{8}$  of a mile N. from Old-st. it extends to Back-st. Rateliffe-Row.

Pelham

Pelham-Street, Brick-Lane, Spitalfields, -at 63, about the middle of the E. side, near Hanbury's Penton-Row, Walworth High-Street brewery, leading into Pleasantrow.

Pelican-Court, Little-Britain,-two doors on the L. from Blue-coatbuildings, N. end of Butcherhall-lane.

Pelican Life-Insurance-Office,--at 70, Lombard-Street, nearly op, the General - Post - Office, and Spring-gardens, Charing-cross.

Pelican-Stairs, Wapping-Wall,-at 57, near Foxes-lane from Shadwell-church, about 14 mile below London-bridge, and op. the King's mills. Rotherhithe.

Pell-Place, Pell-Street, Rateliffe-Highway,—the first on the R. from 6, in the New-road towards

194, Ratcliffe-highway.

Pell-Street, Ratcliffe-Highway, -at 191, about five doors on the L. from Ship-alley, Wellelose-sq.

Pemberton-Row, Fetter-Lane,-the continuation of Feathers - court

from 18, in the said lane.

Pennington-Street, Ratcliffe-Highway, -is parallel to and between part of it and the London-dockswall extending to Old Gravel-lane.

Penny-Fields, Poplar,—on the N. side the High-st. or road, near

the Commercial-road.

Penson - Place, Commercial - Road, Limehouse,—forms part of the S. side, about i of a mile E. from the church, it extends from Richst. towards the West-India-docks.

White-Lion-Street, Penton-Grove, Pentonville,—at 44, about <sup>1</sup>/<sub>6</sub> of a mile on the L. from High-street,

Islington.

Penton-Place, Pentonville, - is nearly op, the chapel in the High-st. or road, about i of a mile from the Angel, Islington. -

Penton-Place, Newington or Walworth, -at the W. end of Manorplace, leading to Canterbury-row,

Newington

or Road,-forms part of the W. side, extending from Manor-row to West-lane, near I a mile from the Elephant and Castle.

Penton-Street, Walworth,-the W. continuation of Amelia-st. extending from Church-st. to Pen-

ton-place.

Penton - Street, Pentonville High-Street or Road,—the second on the R. about 1 of a mile from

the Angel-inn, Islington.

Pentonville,-a large district in the Parish of St. James, Clerkenwell, extending from High-st. Islington to Battle-bridge, near Sommers-town.

Pepper - Alley, High - Street, Borough,-three or four doors on the R. from London-bridge.

Pepper-Alley-Stairs, --- on the W. side of London-bridge. See the

last article.

Pepper - Street, Duke - Street, Borough,—the first on the L. a few yards from the W. end of Queenst. it extends to St. Saviour's workhouse.

Perceval-Street, Clerkenwell, -at the N. end of St. John-st. being the last on the R. about \( \frac{1}{2} \) a mile from Smithfield, it extends to Goswell-st.

Percy's Alley, King John's Court, Holywell - Lane, Shoreditch,--a few yards on the L. from 13, Holywell-lane.

Percy-Mews, Pathbone-Place,about three doors on the L. from Percy-st. towards Oxford-st.

Percy - Street, Tottenham - Court-Road,—at 37, nearly op. Bedfordst. about & of a mile on the L. from Cxford-st.

Periwinkle-Court, Periwinkle-Street, Ratcliffe,—the first on the R. a few yards from Brook-st.

Periwinkle-

Ratcliffe, - is nearly op. Butcherrow from Ratchiffe-cross, it leads

to Ratcliffe square.

Perkins's Rents, Great Peter-Street, Westminster, -about the middle of the N. side, extending to 48, Old Pye-st.

Perry's Dock, Blackwall, -on the E. side of Blackwall-causeway and the S. side of the East-India-

dock.

Perry's Place, Oxford-Street, -at 30. the third coach-turning about thirty doors on the R. from St. Giles's.

Perry's Rents, Hackney-Road .about 4 of a mile on the L. from Shoreditch church, near the Axe

public-house.

Perry's Rents, Old Gravel-Lane, St. George's in the East,—the continuation of John's Rents, entering

by 46, Old Gravel-lane.

Pershore - Place, Battle - Bridge or Sommers-Town,-forms part of the R. side the New-road, near the turnpike, Battle-bridge, it is continued by Dyer's Place and Judd's Place.

Pesthouse-Row, Old-Street,—at the W. end of St. Luke's Hospital, it

leads to Ratcliffe-Row.

St. Peter's Alley, Cornhill,—at 55, the last on the R. from the Mansion-house, leading to 2, Gracechurch-st.

St. Peter's Church, Cornhill.

the last article.

St. Peter-Cheap-Church, Wood-St. Cheapside,—about twenty-doors on the L. from 123, Cheapside.

Peter-le-Poor's Church, Old Broad-Street, --- between 62 and 63, nearly op. the Excise-office.

Peter's-Court, St. Martin's Lane, Charing-Cross,—at 111, about six doors N. of Hemming's Row.

Peter's Court, Rosemary-Lane,—behind 28, about 5 of a mile on the R. from the Minories.

Periwinkle - Street, Brook - Street, St. Peter's Hill, Upper Thames-Street,-at 216, about 1 of a mile on the L. from Blackfriars-bridge, it extends to 5, Little Knight-Rider-st.

> St. Peter's Lane, St. John-Street, West-Smithfield, --- the third on the L. from 75, Smithfield, or the

> first on the R. in Cow-cross. St. Peter's Place, Walworth-Common, -is op. the St. Paul publichouse, about 1 of a mile on the R. from Surrey-square towards the

Camberwell-road.

St. Peter - Street, Walworth - Common,—about  $\frac{1}{8}$  of a mile on the R. from Westmoreland-academy towards the Camberwell-road.

Peter-Street, Redcross-Street, Borough,-at 45, near the Mint, extending to Little Guildford-st.

Peter-Street (Little), Westminster, the continuation of Wood-st. entering by 63, Millbank-st. it extends to Marsham-st.

Peter-Street (Great), Westminster, the continuation of the last described, extending to the Greycoat-school, Horseferry-road.

Peter-Street (New), Great Peter-Street, Westminster,—the first on the R. about eighteen doors E.

from Strutton-ground.

Peter-Street, Wardour-Street,-the fourth on the R. about  $\frac{1}{4}$  of a mile from 381, Oxford-st. seven doors N. of Little Pulteney-st.

Peter-Street, Bloomsbury,—the continuation of Bow-st. from op. Drury-lane or from the W. end of

Holborn

Peter-Street, Great Saffron-Hill,-at 29, near i of a mile on the R. from Holborn-bridge along Fieldlane.

Peter-Street, Sun-Street, Bishopsgate-Without,-the first on the L. from 149, Bishopsgate-st. it leads towards Moorfields.

Peter-Street, Mount-Street, Bethnal-

Green,

Green,—the first on the R. from | Philanthropic - Reform, London's 45, Church-st. along Rose-st.

Peterborough-Court, Fleet-Street,at 135, the fifth on the R. about twenty-four doors from Fleetmarket.

Petersburg-Wharf, Narrow-Wall, Lambeth, ---- by the Lambethwater-works, about 4 of a mile below Westminster-bridge.

Petticoat-Lane, Whitechapel or Spiralfields,—at 41, Aldgate High-st. about f of a mile on the L. from Aldgate-pump, it extends to Widegate-st. Bishopsgate.

Petricoar-Square, Petricoar-Lane,about to of a mile on the L. from 41, Aldgate High-st. and nearly

op. Wentworth-st.

Petry's Court, Hanway-Street, Oxford-Street,—about six doors on the L. from 22, Oxford-st.

Petty - Bag - Office,—behind 14, Chancery-lane, being the second gateway on the R. from Fleet-st.

Pettyford - Court, Drury - Lane, three or four doors on the R. from 325, in the Strand, near the Newchurch.

Pewter-Platter Coach-Office, -at 86, Gracechurch-street, by the Spread-Eagle-inn.

Pewterers-Hall,-behind 15, Limest. on the E. side of Leadenhallmarket.

Pheasant-Court, Angel-Alley, Bishopsgate-Without,-at the back of 137, Bishopsgate-st. near Sunstreet.

Phil's Buildings, Houndsditch,—at 106, nearly op. St. Mary-Axe.

Philanthropic-Annuity-Office, --- at 59, Pall-inall, about sixteen doors on the R. from the Palace.

Philanthropic-Charity, Fort-Place, Bermondsey,—about ? of a mile on the R. from Star-corner, or from Eermondsey New-road towards Blue-anchor-road.

Road, St. George's Fields,-entrance by the first on the R. a few doors from the Obelisk towards the Elephant and Castle.

Phillips's Buildings, Willsted-Street, Sommers-Town,-at 20, the first coach-turning on the R. from the

New-road.

Phillips's Buildings, Walworth-Common, --- near Westmoreland-academy, being the E. continuation of Thurlow-place, entering by 20; Apollo-buildings, East-lane.

Phillip's Court, Brackley-Street, Goldon-Lane, Cripplegate, -three doors on the R. from Golden-

lane, near Barbican.

Phillips's Gardens, Tottenham-Place, Tottenham - Court-Road, ---- the second on the L. in Tottenhamst. from Tottenham-court-road.

Philip-Lane, London-Wall, -at 8, between Wood-st and Aldermanbury, it extends to 22, Addle-st.

Phillips's Row, Tottenham-Court,forms part of the S. side the Newroad, by Phillips's gardens.

Philips - Street, Charles - Street, St George's in the East,—the first on the R. north from Lower Cornwell-st. or from op. Blue-gatefields, Back-lane.

Philological - Society, King - Street; Edgware-Road, --- the first door E. of Brown-st. about 1 of a mile on the L. from 54, Edgwareroad.

Philpot-Lane, Fenchurch-Street,the first on the R. twelve doors from Gracechurch-st, it extends

to Little Eastcheap.

Philpot-Terrace, Edgware-Road,forms part of the W. side, op. Portman-place, about 4 of a mile on the L. from Tyburn-turnpike.

Phipps-Court, Phipps-Street, Holywell-Mount,-the first on the L. a few yards from Chapel-st.

Phipps-Street, Chapel-Street, Holywell-

well-Mount,—the first on the R. a few doors from the Curtainroad.

Phœnix-Alley, Long-Acre,—at 56, nearly op. Hanover-st. it extends to Hart-street.

Phænix-Court, West-street, West-Smithfield,—a few doors on the L. from 86, Smithfield.

Phœnix-Court, Newgate - Street,four doors on the R. from the Old-Bailey towards Cheapside.

Phænix-Court, Old-Change, -at 27,

op. Little Carter-Lane.

Phænix-Court, Butcher-Row, Upper East-Smithheld,——at 38, about fifteen doors on the R. from 80,

Upper East-Smithfield.

Phænix Fire-Office,—on the S. side of Lombard-st. the corner of Abchurch-lane, and op. Change-alley. -Also, at Charing-cross, op. the King's Mews.

Phænix Newspaper-Office, Strand,at 163, being the S. W. corner of

Exeter-change.

Phænix-Place, Ratcliffe,—forms part of the N. side the st. by the Phœnix-Tavern, nearly op. Ratcliffecross, about \frac{1}{2} a mile on the L. below Shadwell-church.

Phænix-Place, Phænix-Street, Sommers-Town,—is situate between Ossulston-street and Middlesex-

street.

Phænix-Row, Blackfriars-Road,forms part of the W. side, near \frac{1}{7} a mile on the R. from Blackfriarsbridge, it extends from Valentinepl. to Webber-st. or row.

Phœnix-Street. Crown-Street, Giles's, -the first on the R. four or five doors from New Compton-

street.

Phænix-street, Bloomsbury, or St. Giles's, --- the first on the L. in Plumbtree-st. from 19, Broad-st. it extends to Diot-st.

Phænix-Street, Sommers-Town,at the S. E. corner of Clarendon-sq. by the Polygon, it extends to the Crescent.

Phænix-Street, Wheeler-Street, Spitalfields, --- at .10, the third on the R. from Lamb-st. it extends to 159, Brick-lane.

Phœnix - Street, East - Lane, Walworth,—the second on the R. in South-st. and a few doors from

Apollo-buildings.

Phœnix Coal-Wharf, Clink.Street, Borough,—on the W. side St. Mary-Overy's-Dock, about \( \frac{1}{8} \) of a mile above London-bridge.

Phoenix-Wharf, Wapping, -entrance by 215, Wapping-st. on the W.

side of Execution-dock.

Phoenix Stone-Wharf, Fore-Street, Lambeth, ---- a few doors from Broad-st. towards Vauxhall.

Phœnix-Yard, Oxford-Street,-126, near \(\frac{2}{3}\) of a mile on the R. from St. Giles's, it leads to Princes-

st. Cavendish-square.

Piccadilly,—at the N. end of the Haymarket, where the numbers begin and end, viz. 1 and 142, it extends to Hyde-park-corner, about a mile in length.

Pichegrue-Place, London-Road, St. George's-Fields,—forms part of the W. side, about an equal distance between the Obelisk and the

Elephant and Castle.

Pickering's Place, St. James's Street,is four doors on the R. from the Palace towards Piccadilly.

Pickering's Place, or Court, Union-Street, St. George's Fields,—the third on the L. from op. West-sq. towards the London-road.

Pickett-Street, Strand,—forms a part of the R. side, commencing near Temple-bar, and extends towards

St. Clement's church.

Pickle-Herring-Stairs, Horselydown,the N. end of Vine-yard, entering by 110, Tooley-st. about 3 of a mile below London-bridge.

Pidcock's Buildings, Borough-Road,

St. George's Fields, - a few yards; on the L. from Stones-end towards the Obelisk, and nearly op. the King's Bench.

Pig-Alley, Wheeler-Street, Spitalfields,—the first on the R. fifteen doors from 32, Lamb-st. Spital-

square.

Pig's-Quay, W. side of Blackfriars-Bridge, \_\_\_ the last on the L. in William-st. from 20, New Bridge.

Pigeon-Court, Angel-Alley, Long-Alley, Mocrheids, - the first on the L. a few yards from Longalley,

Pilgrim-Street, Ludgate-Street,-at 3, the second on the L. a few doors from St. Paul's Church-yard.

Pillory-Lane, Lower East-Smithfield, --- the second on the L. in St. Catherine's st. about 1/8 of a mile from Tower-hill, it leads to Butcher-Row.

Pilot Newspaper-Office, 104, Strand, a few doors on the L. from Exetetchange, towards Charing-cross.

Pimlico, --- commences at Buckingham-gate, and extends to Chelsea, about 3 of a mile in length.

Pimlico, Hoxton,—about i of a mile on the L. from Old-st. road, & nearly op. the White-Hart.

Pinilico-Gardens, Hoxton,-on the S. side of the last described, and a few yards from it, leading to Haberdashers-walk.

Pimlico-Wharf, Pimlico.—about 1 of a mile on the L. from Buckingham-gate, and nearly op. Eatonstreet.

Pine - Apple - Court, Castle - Lane, Westminster,-the third on the R. a few doors from York-st, leading to 11, William-st.

Pinks-Row, Rateliffe-Row, City-Road,—near 5 of a mile on the L. from Finsbury-sq. being the first on the right W. from Bath-st.

Pinner-Court, Gray's-Inn-Lane,-at

35, that number on the R. from Middle-row, Holborn.

Pinner-Court, Old Broad-Street,at 55, nearly op. the Exciseoffice, and on the S. side of Great Winchester-st.

Pipemakers-Alley, Bedfordbury, -. at 35, about the middle of the E. side.

Pipemakers-Alley, Old Montague-Street, Whitechapel,-the first on the L. a few yards from Oshorn-st.

Pipemakers-Alley, White-Horse-St. Ratcliffe,—the first on the L. a few yards from the Commercialroad, towards Stepney.

Pipemakers-Alley, Narrow-Street, Limehouse, - the third on the L. a few doors below Mr. Turner's

wharf.

Pipemakers-Alley; Maze, Borough,the last on the R. from 195, Tooley-st.

Pitchers-Court, White's Alley, Coleman-Street,—is the continuation of it, entering by 60, Colemanst. it leads into Little Bell-alley.

Pitfield-Street, Hoxton,—the first on the L. in Old-st. road, from the City - road, towards Shoreditchchurch, and op. Paul-st.

Pitt's Court, Crispin-street, Spitalfields,—three doors S. from 25,

Union-st. Bishopsgate.

Pitt's Place, Bankside, Southwark,at the N. end of Williams's court, Maid-lane, entering nearly op. Great Guildford-st.

Pitt's-Place, Kent-Road, ---- forms part of the R. side, nearly op. the

Bricklayers-arms.

Pitt-Street, Kent-Road, - the first on the R. below the Bricklayersarms, leading to Lock's fields, Walworth.

Pitt - Street, Prospect - Place; St. George's Fields,-the second on the L. a few doors from the Elephant and Castle, towards Westsquare.

Pitt-Street, Blackfriars-road,--thc first

first on the R. a few doors from Surrey-Chapel towards the Bridge.

Pitt-Street, Charlotte-Street, Rathbone-Place,—at 25, a few doors N. from Goodge-st. it extends to

ohn-st.

Pitt's - Head - Mews, May-Fair, or Park-Lane,—the seventh on the R. about 5 of a mile from Piccadilly, it leads to 22, Curzon-st.

Pittman's Buildings, Ironmongers-Row, St. Luke's,—the continuation of it, entering by 97, Oldstreet, on the E. side of the church.

Pittman's Place, Bermondsey,—at the back of Printers pl. near the W. end of Jamaica-row, leading to the Spa-road.

Pland's Buildings, Bell-Alley, Goswell-Street, a few yards on the L.

from 12, Goswell-street.

Plantation-Place, Commercial-Road, Stepney, ---- a few yards on the R. from White - Horse - st. Ratcliffe,

towards Whitechapel.

Platform, Rotherhithe - Street, nearly op. Love-lane, on the W. side of Rotherhithe-stairs, about of a mile W. from the church.

Platina - Street, Tabernacle - Walk, Finsbury-Square,—at 30, between

Castle-st. and Paradise-st.

Plato-Place, Bowling-Green-Lane, New-Road, Marybone,—the second on the R. from the Newroad, near the Yorkshire-stingo.

Playhouse-Yard, Whitecross-Street, St. Luke's,—at 189, about the middle of the W. side, extending

to Golden-lane.

Playhouse-Yard, Water-Lane, Blackfriars, -on the S. side of Apothecaries-hall, being the third on the R. from Earl-street.

Pleasant - Court, Broadwall, Lambeth, or Christ-Church,—about the middle of the W. side, nearly op. Angel place.

Pleasant-Passage, Mile-End-Road,-

from the Old Globe, about 13 mile on the L. from Aldgate.

Pleasant-Place, Pentonville,-forms part of the N. side the High-st. or road, op. the Bell, near Battlebridge.

Pleasant-Place, Kingsland-Road,forms part of the R. side about 4 a mile from Shoreditch-church, and op. Pleasant-row.

Pleasant-Place, Bethnal-Green-Road.

See Pollard-Row.

Pleasant-Place, Pleasant-Retreat, St. George's Fields,—behind 22, being the corner of George's Row

from Blackfriars-road.

Pleasant - Place, Lambeth, or St. George's Fields,—at the S. end of Gibraltar-row, entering by the fourth on the left W. from the Elephant and Castle.

Pleasant-Place, Pleasant-Row, Kennington-Lane,-a few doors on the L. from near Carlisle-chapel, Ken-

nington-lane.

Pleasant-Place, or Row, Walworth-Common,—the continuation of Portland-row, about 4 of a mile on the L. from the turnpike, towards Westmoreland-academy.

Pleasant - Retreat, Palmers - Village, Westminster,—at the further end Paradise - row, entering by Bridewell from Brewers-green.

Pleasant - Retreat, St. George's Fields,——the continuation of George's rowfrom Blackfriars-road towards Baron's buildings. (Note, the N.W. side of the st. is called Gray-Street).

Pleasant-Row, Pentonville,—forms part of the N. side the High-st. or road, nearly op, the Bell, extending from the turnpike to South-

ampton-street.

Pleasant-Row, Britannia - Gardens, Hoxton,—a few houses on the L. side, entering by Haberdasherswalk.

the first on the left E. a few doors | Pleasant-Row, Kingsland - Road,— Kk forms forms part of the L. side, about  $\frac{1}{2}$  a mile from Shoreditch-church, op. the alms-houses.

Pleasant-Row, William-Street, Shore-ditch,—the first on the R. a few doors from 137, Shoreditch High-street.

Pleasant-Row, Green-Street, Bethnal-Green,—the first on the R. in Bonner-st. from Green-st. about \$\frac{1}{3}\$ of a mile east from the Green.

Pleasant - Row, Mile - End New-Town,—the N. parallel to part of Church-st. or the continuation of Pelham-st. entering by 60, Bricklane.

Pleasant-Row, Globe-Alley, Limehouse,—the second on the R. from 54, Narrow-st. (on the E. side the draw-bridge).

Pleasant-Row, Mile-End-Road, the N. end of Pleasant-passage, on the E. side the Old Globe.

Pleasant-Row, Kennington-Lane,—
the first on the L. about 1 of a
mile from the Ploughand Harrow,
Newington High-road, it leads to
26, York-row, in the said road.

Pleasant-Row, Wagstaff's Buildings, Maid - Lane, Borough, ——three doors on the R. from Maid-lane, or from the N. end of Great Guildford-street.

Pleasant-Row, East-street, or Lane, Walworth,—the fourth on the L. about  $\frac{1}{6}$  of a mile from Walworth High-st. or road.

Pleasant-Row, East-Street, or Lane, Walworth,—is between King-st. and Camden-st. a few doors E. of the last.

Pleasant-Row, South-Street, East-Lane, Walworth,—the first on the R. a few yards from Apollobuildings.

Pleasant Row, Deptford Lower-Road. See Black Horse-Square.

Pleasant-Row, Willow-Walk, Bermondsey,—about six houses on the R. over the ditch from Page's walk. Plough-Alley, Barbican,—at 51, near the middle of the N. side.

Plough-Alley, Wapping-Street,—at 48, about that number of houses on the L. below Hermitagebridge.

Plough-Court, Carey-Street, Lincoln's-Inn-Fields,—at 21, about that number of houses on the L. from 99, Chancery-lane.

Plough-Court, Gray's-Inn-Lane, at 24, about that number of doors on the R. from Middle-row, Holborn.

Plough-Court, Fetter-Lane,—at 48, about twenty-three doors on the L. from 34, Helborn-hill.

Plough-Court, Holborn-Hill, -at 86, the second on the R. a few doors from Fleet-market.

Plongh-Court, Lombard-Street, at 37, about five doors on the L. from 21, Gracechurch-st.

Plough-Street, Whitechapel High-Street,—at 44, about fourteen doors on the right E. from Redlion-street.

Plough-Yard, Shoreditch High-St.—
is parallel to part of the W. side,
say from 223 to 243, extending
from Rose-yard, or court, to
King's-head-court.

Plough-Yard, Seething-Lane, Tower-Street,—at 16, the second on the L. about six doors from 56, Tower-street.

Plough-Yard, Bermondsey-Street, at 79, about twelve doors N. from Russell-st.

Plough and Harrow-Yard, Kent-St. Borough,—at 84, near Bicknel's Rents, about ½ of a mile on the L. from behind St. George's church.

Plumber's or Plummer's Buildings, Wilmot-Street, Bethual-Green-Road,—at the S. end of it, behind the Lamb public-house.

Plumber's or Plummer's Court, High - Holborn, at 111, five doors E, of Kingsgate-street, and

2 of

of a mile on the R. from Fleet-market.

Plumbers - Row, Mile - End Old-Town,—entrance by 266, Whitechapel-road, bearing to the R. it extends to the Commercial road.

Plumoers-Row, City-Road,—forms part of the E. side, by the turn-pike, and op. Peerless - place, about  $\frac{2}{8}$  of a mile on the R. from Finsbury-square.

Plumbers - Street, City - Road,— nearly op. Fountain-place, - about † of a mile on the right N. from

Old street.

Plumb-Tree-Court, Holborn-Hill,at 75, three doors on the L. from Fleet-market, extending to 51, Shoe-lane.

Plumb - Tree-Street, Broad - Street, Bloomsbury, or St. Giles's,—at 19, about that number of doors on the R. from the W. end of Holborn.

Poets-Corner, Westminster,—adjoining the S. side of the Aboey, and the N. side of Old Palace-yard.

Pointers - Buildings, Old - Street-Road,—the first on the L. about five or six doors from Shoreditchchurch, towards the city-road.

Pointers - Buildings, Shoreditch, the continuation of French-alley, entering by 150, Shoreditch Highstreet.

Poland-Street, Oxford-Street,—at 365, the sixth on the L. about 3 of a mile from St. Giles's, extending to 14, Broad-street.

Polen, or Pollen-Street, Hanover-Street, Hanover-Square,—at 13, six doors on the R. from the S. E. corner of the square, extending to 9, Maddox-street.

Police-Office, Queen-Square, Westminster,—two or three doors on the L. from the Broad-way, towards St. James's Park.

Police-Office, Great Marlborough-Street,—at 26, W. end, the third door on the L. from Argyll-street.

Police-Office, Bow-Street, Covent-Garden,—four doors on the L. from Great Russell-street, Covent-Garden.

Police-Office, Hatton-Garden,—at 54, being that number of doors on the R. from Holborn-hill.

Police-Office, Worship-Street,—at 23, next door to the Duke of Northumberland public - house, near the Curtain-road.

Police-Office, Lambeth-Street, Goodman's Fields,—the first door on the R. from Little Ayliffe-st.

Police - Office, High-Street, Shadwell,—at 157, about twenty doors on the L. east of or below the church.

Police-Office for the River Thames, by 260, Wapping-st. on the E. side of Wapping New-stairs, and opposite King's stairs, Rotherhithe.

Police-Office, Union-Hall, Borough, a few doors on the L. in Union-

st. from 218, High-st.

Pollard-Row, Bethnal-Green-Road, a few doors W. of Wilmot-square, about  $\frac{2}{3}$  of a mile on the L. from 65, Shoreditch.

Pollard - Street, Bethnal - Green-Road,—the first E. parallel to part of Pollard-row, say from 1 to 16.

Polygon, Sommers Town, See

Clarendon-Square.

Pomona-Place, Little James-Street, Lisson-Green,—the first on the L. a few doors N. from the E. end of Bell-st.

Pond-Yard, Mosses-Alley, Bankside, Southwark,—a few doors on the R. from Maid-lane, or from op. Great Guildford-st.

Ponders-Court, Butler's-Alley, Grub-Street, Cripplegate,—the second on the R. from Grub-st. towards Ropemakers-st. Moorfields.

Pontipool.

Pontipool-Place, Webber-Street, St. George's Fields,—the second on the R. from the N. side the Magdalen-hospital, Blackfriars-road.

Pontipool-Row or Court, Pontipool-Place, St. George's Fields,—a few yards on the R. from Webber-st.

Pool's Buildings, Mount-Pleasant, Cold-Bath-Fields,—the third on the R. from 72, Gray's-inn-lane, along Little Gray's-inn-lane.

Pope's-Head-Alley, Cornhill,—at 19, opposite the Royal-Exchange, extending to 73, Lombard-st.

Pope's - Head - Court, Bell - Yard, Temple-Bar,—at 20, about eightteen doors on the R. from 204, Fleet-st.

Pope's-Head-Court, Quaker-Street, Spitalfields,—about four doors on the R. from 29, Wheeler-st.

Pope's-Hill, Shadwell High-Street, at 75, the fourth on the right, E. from the church, leading to Shadwell water-works.

Poplar,—commences at the Commercial-road, by the West-India docks, and extends to Blackwall.

Poplar Charity-School, Poplar High-Street or Road,—by the Townhall, about \( \frac{1}{3} \) of a mile on the R. from the Commercial-road.

Poplar-Grove, Oval, Kennington-Common,—the termination of Clayton-st. on the R. from Ken-

nington-green.

Poplar-Marsh. See Marsh-Wall. Poplar-Row, Kent-Road,—the first on the L. a few doors from the Elephant and Castle, leading to Brandon's -row and Newingtoncauseway.

Poplar-Row, Lock's Fields, Walworth,—the second on the L. in Pitt-st. from nearly op. the Brick-

layers-arms, Kent-road.

Poppings-Court, Fleet-Street,—at 111, about seven doors on the R. from Fleet-market.

Porridge-Pot-Alley, Old-Street, St.

Luke's,—at 106, about ten doors on the R. from the church towards Goswell-st.

Portaville-Passage, Lisle-Street, Leicester-Square,—three or fourdoors on the L. from Little Newportst. leading into Ryder's court.

Porter's Court, Old Montague-Street,
Whitechapel,—the second on the
L. a few doors from Osborn-st.

Porter-Street, Leicester-Square—the N. continuation of Cautle-st. extending from 14, Great Newportst. to Litchfield-st.

Porter's Quay, Lower Thames-Street,—entrance by 32, on the W. side the Custom-house.

Portland-Chapel, Great Portland-Street, Marybone,—about ¼ of a mile on the left, N. from 102, Oxford-st. entering by John st.

Portland - Mews, Portland - Street, Wardour-Street,—at 20, about eight doors on the L. from 72, Berwick-st.

Portland-Place, Marybone,—is parallel to and between Charlotte-st. and Harley-st. Cavendish-square.

Portland - Place, Walworth - Common, — part of the L. side the road, near \(\frac{1}{4}\) of a mile from the turnpike towards Westmoreland-academy.

Portland-Road, Great Portland -Street, Marybone,—the continuation of it, entering by John-st. 102, Oxford-st. extending to the New-road.

Portland-Row, New-Road, Marybone,—forms part of the N. side, op. the last described, and about \(\frac{1}{4}\) of a mile on the R. from Tottenham-court-road.

Portland-Street (Great), Marybone, the continuation of John-st. entering by 102, Oxford-st. leading into Portland-road.

Portland-Street (Little), Marybone, intersects Great Portland-st. at 7, about \( \frac{1}{8} \) of a mile N. from Ox-

ford-

ford-street, it extends from 109, Great Tichfield-st. to 4, Edwardstreet.

Portland - Street, Wardour - Street, Soho,—at 112, the second on the

R. from 382, Oxford-st.

Portland-Yard, Buckingham-Place, Fitzroy-Square,—at 21, a few doors on the R. from the Newroad.

Portman - Mews North, Portman-Square,—the first parallel to the N. side, extending from Baker-st. to Gloucester-st.

Portman - Mews South, Portman-Square,—the first parallel to the S. side, extending from 10, Portman-st. to 21, Orchard-st.

Portman-Place, Edgware-Road, forms part of the E. side, about of a mile on the R. from Tyburn-turnpike.

Portman-Square,—at the N. end of Orchard-st. from 197, Oxfordst. or at the S. end of Baker-st. from the New-road.

Portman - Street, Oxford-Street, --at 220, the third on the L. about 4 of a mile from Tyburnturnpike, extending to Portmansquare.

Portpool-Lane, Gray's-Inn-Lane,at 52, about  $\frac{1}{5}$  of a mile on the R. from Middle-row, Holborn, it extends to 63, Leather-lane.

Portsmouth-Place, Lower Kennington-Lane,—forms part of the L. side, a few doors from the Plough and Harrow public-house, Newington.

Portsmouth - Street, Lincoln's-Inn-Fields,—at the S. W. corner, lead-

ing to Clare-market.

Portugal - Row, Lincoln's - Inn-Fields,—the S. side of the square. See Lincoln's-Inn-Fields.

Portugal - Street, Lincoln's - Inn-Fields,—the first parallel to the S. side, commencing eight doors from the S. E. corner.

Portugal - Street, South Audley-Street,—is parallel to a part of the W. side, say from 55 to 61. extending from 80, Mount-st. to 3, Chapel-st.

Post - Office (General), Lombard-Street,—entrance by 11, on the E. side the church, also op. 22,

Abchurch-lane.

Post-Office (General Two-penny Post), Gerrard-Street, Soho,—at 38, about ten doors on the L. from Little Newport-st.

Postern-Row, Tower-Hill, -facing the N. side the Tower, say the middle of it, extending from Great Tower-hill (or Trinity-square) to Little Tower-hill.

Potier's Place, Bermondsey New-Road,—a few doors on the L. from the Bricklayers-arms, towards Bermondsey-church.

Potter's Fields, Pratt-Street, Lambeth,-between the S. end of it

and Paradise-row.

Potter's Fields, Horselydown,—at the E. end of Tooley-st. near 1 a mile on the L. from Londonbridge.

Poultry,—the E. continuation of Cheapside, extending from the Old-lewry to the Mansion-house. Poultry - Compter. See Compter-

Court.

Pound-Passage, Ratcliffe-Row, St. Luke's,—a few doors on the L. from Bath-st. City-road, towards Pittman's Buildings.

Powell's Alley, Kent - Street, Borough,-at 296, about twelve doors on the R. from behind St.

George's church.

Powell's Place, City-Road,—nearly op. the Shepherd and Shepherdesswalk, about \ a mile on the L. from Finsbury-square.

Powis-Place, Great Ormond-Street, Queen - Square, --- at 50, about eight doors on the L. east from Queen-square.

Pownal-

Pownal-Terrace, Lambeth,—is op. Chester-place, on the High-road, near Kennington-cross, about a mile on the R. from Westminsterbridge.

Pratt's Buildings, New Gravel-Lane, Shadwell,-at 76, a few doors on the R. from 22, High-st.

Shadwell.

Pratt-Street, Lambeth,—the third on the L. about \(\frac{1}{4}\) of a mile from the Three Stags public house towards the church.

Prerogative - Office, —at 6, Great Knight-Rider-st. Doctors - Commons, about six doors on the R.

from Addle-hill.

Prescot-Street (Great), Goodman's Fields,—is op. Goodman's Yard, entering by 60, in the Minories, it extends from the S. end of Mansel-st. to Lemon-st.

Prescot-Street (Little), Goodman's Fields,—the continuation of Mansel-st. through a narrow passage to

Rosemary-lane.

Preston's Dock, Shad - Thames, Horselydown,—on the W. side of Horselydown New-stairs.

Preston's Lane, Poplar High-Street or Road,—about 3 of a mile on the R. from the Commercial-road, leading to the West-India-docksbason.

Price's Alley, Little Pulteney-Street, Golden-Square, -at 13, about six doors on the L. from Great Wind-

mill-st.

Price's Buildings, Bowling - Green, King-Street, Borough,-the last on the L. from 49, King-st. nearly op. Mermaid-court.

Price's Court, Old - Street, Luke's, -op. 77, the first on the L. a few doors from Bunhill-row

towards Goswell-st.

Price's Court, Birdcage-Alley, Borough,—the first on the L. a few yards from Redcross-st. or from the Mint.

Price's Court, Queen-Street, Borough,-at 90, four doors on the L. from Whitecross-st. towards Duke-st.

Price's Court, Gravel-Lane, Christ-Church,—a few doors on the R. south from Maid-lane and nearly

op. Zoar-st.

Price's Place, Gravel-Lane, Christ-Church,—about the middle of the W. side, leading into Bear-court, Bear-lane.

Price's Street, Gravel-Lane, Christ-Church,—the last on the L. in Green - walk from Holland-st. Blackfriars-road.

Priest-Alley, Great Tower-Street,at 48, four doors on the L. from

the W. side of Tower-hill. Priest-Court, Foster-Lane, --- four doors on the R. from 147, Cheap-

Primrose-Alley, Church-Street, Borough-Market,-the first on the R. from St. Mary-Overy's-Dock, nearly op. St. Saviour's church.

Primrose-Court, Long-Alley, Moorfields,—the first on the R. north

from Primrose-st.

Primrose - Hill, Salisbury - Square, Fleet-Street,—at the S. W. corner, entering by 82, Fleet-st. it leads to Water-lane.

Primrose-Street, Bishopsgate-Without,-at 110, nearly op. Spitalsquare, it extends to Long-alley

Moorfields.

Princes-Alley, Princes-Street, Rotherhithe,—at 15, about the middle of the E. side, leading into Elephant-lane.

Princes-Court, Princes-Street, Westminster, -at the corner of Great George-st. and St. James's Park.

Princes-Court, Stafford-Place, Pimlico,—a few doors on the L. from Stafford-row, near Buckinghamgate.

Princes-Court, Princes-Street, Pimlico,—the first on the R. a few

doors

doors from Queen's Row (late)

Nixon's Yard).

Princes - Court, Whitcomb - Street, Charing-Cross,—about the middle of the W. side, three or four doors S. from James-st. Haymarket.

Princes - Court, Duke - Street, St. James's,—the fourth on the R. entering by 182, Piccadilly.

Princes-Court, Drury-Lane,—at 144, about twelve doors S. from Great

Queen-st.

Princes-Court, Porter-Street, Leicester - Square, —about seven doors on the L. from Great Newport-st. leading into Newportmarket,

Princes-Court, Coleman-Street, about fifteen doors on the R. from

London-wall.

Princes - Court, Banner - Street, St. Luke's,—about five doors on the R. from 80, Bunhill-row.

Princes-Court, Old Gravel-Lane, Ratcliffe-Highway,—at 27, about \(^{\frac{1}{4}}\) of a mile on the L. from 165, Ratcliffe-highway.

Princes-Court, Princes-Street, Bethnal-Green,—the first on the R. a few yards from Virginia-st. be-

hind Shoreditch-church.

Princes-Court, Princes-Street, London-Road, St. George's Fields,—about the middle of the E. side, leading to the said road.

Princes-Court, Princes-Street, Lambeth,—the second on the R. a few doors from Vauxhall towards An-

derson's walk.

Princes-Mews, Princes-Street, Westminster,—the first on the L. from Great George-st. by St. James's Park.

Princes - Place, New - Road, St. George's in the East,—a few doors on the L. from Cable-st. and nearly op. the entrance to Princes-square.

Princes-Place, Princes-Row, Mile-

End New-Town,—the second on the R. along Chapel-st. entering by Great Garden-st. from 50, Whitechapel-road.

Princes-Place, Commercial-Road, forms part of the S. side, extending from near Cannon-street-road

towards Whitechapel.

Princes-Place, Pimileo,—the E. end of Princes-st. bearing to the Rentering by Queen's Row.

Princes - Place, Lambeth,—is op. Chester-place, on the High-road near Kennington-cross, about a mile on the R. from Westminsterbridge.

Princes-Place, Newington High-Road,—op. Newington - place, near Kennington-common, about ½ a mile on the R. from Newington-church.

Princes-Place, Surrey-Square, Kent-Road or Walworth,—at the Waside, near Monmouth-place.

Princes - Rents or Row, Loman's Pond, Borough,—the second on the R. in Totterbourne-alley from Duke-st.

Princes-Road, Princes-Place, Kennington-Cross,—at 10, op. Chester-place, extending to the Black Prince public-house.

Princes-Row, King-Street, Pimlico or Chelsea,—at 5, leading into Clifford-row and Queen-st. near Ranelagh-walk.

Princes-Row, Pimlico. See Princes-

Street.

Princes-Row, Newport-Market,—forms part of the E. side of the said market by Princes-court.

Princes - Row, Mile - End New-Town,—the continuation of Chapel-st. entering by the first on the R. in Great Garden-st. from 50, Whitechapel-road.

Princes-Row, Walworth High-Street, or Road,—a few houses on the L. at the entrance to the Montpelier-gardens from the said road,

about

about \$\frac{3}{4}\$ of a mile from the Ele-

phant and Castle.

Princes-Square, Princes-Street, Lincoln's-Inn-Fields,—a small recess on the S. side, nearly op. New Turnstile.

Princes-Square, St. George's in the East,—a few doors on the L. in Princes-st. from 172, Ratcliffe-

highway.

Princes-Square, Kennington,—the termination of Cleaver-st. from the White-hart, Kennington-cross, leading to Princes-place, Newing-

ton-high-road.

Princes-Stairs, Rotherhithe-Street,—at 40, near  $1\frac{1}{2}$  mile below London-bridge towards the church and op. Execution-dock, Wapping.

Princes-Street, Pimlico,—the third on the L. about 3 of a mile from Buckingham-gate, op. Arabella-

· row.

Princes-Street, Westminster, the first on the R. from the W. end of the Abbey, extending to Great Georgest, and St. James's Park.

Princes-Street, Oxford-Street,—at 119, about ½ a mile on the R. from St. Giles's, leading into Margaret-st. Cavendish-square.

Princes-Street, Drury-Lane, at 123, about 5 of a mile on the R. from the New Church in the Strand and

op. Russell-st.

Princes-Street, Little Queen-Street, Lincoln's - Inn - Fields, — about eight doors on the L. from 222, High-Holborn, it extends to Gate-st.

Princes-Street, Hanover-Square, about six doors on the R. in Swallow-st. from 322, Oxford-st.

extending to the square.

Princes-Street, Soho,—the continuation of Wardour-st. from 382, Oxford-st. leading into Whitcomb-st. Charing-cross.

Princes-Street, Red-Lion-Square,-

about the middle of the E. side, extending to 31, Bedford-row.

Princes-Street, Northampton-Street, Clerkenwell,—at 40, near the N. end of St. John-st. leading to Queen-st. and Perceval-st.

Princes-Street, Barbican,—at 42, about ten doors on the R. from Redcross-st. extending to Bridge-

water-square.

Princes - Street, Mansion - House-Street,—on the W. side the Bank of England, extending to Loth-

Princes-Street, Wilson-Street, Finsbury-Square,—the first on the R. from the N. E. corner of the square towards Worship-st.

Princes-Street, Tyson-Street, Bethnal-Green,—the second on the R. about sixteen doors from op.

Brick-lane.

Princes-Street, Virginia-Street, Bethnal-Green,—the first on the L. a few doors from the Birdcage towards Shoreditch-church.

Princes-Street, Brick-Lane, Spitalfields,—op. Booth-st. or 50, in the said lane, it extends to Wood-

street.

Princes-Street, Rosemary-Lane or Sparrow-Corner,—the second on the L. about seventeen doors from the Minories.

Princes-Street, Ratcliffe-Highway, at 172, the second on the L. about \(\frac{1}{8}\) of a mile from Wellclose-sq. leading to Princes-square.

Princes-Street, Charles-Street, Old Gravel-Lane,—the first on the R. a few doors from 16, Old Gravel-

lane.

Princes - Street, Great Hermitage-Street, Wapping,—the last on the L. in the said street by the London-dock-wall.

Princes-Street, Lambeth,-the second E. parallel to the Thames, extending from Broad-street to Vaux-

hall.

Princes-

Princes-Street, London-Road, St. 1 George's Fields,—the first on the L. from the Elephant and Castle towards the Obelisk.

Princes - Street, Duke-Street, Borough,—about the middle of the S. side, viz. between Queen-st. and Charlotte-st. it extends to Loman's Pond.

Princes-Street, Lock's Fields, Walworth,—the first on the L. in Queen-st. from Acton-place or from York-st. it extends to Cam-

Princes-Street, Rotherhithe-Street,at 350, the second W. from the

church.

Printers - Court, Bury - Street, St. James's,—at 26, about five doors on the R. from the W. end of

Jermyn-st.

Printers-Place, Bermondsey,—on the N. side of Bermondsey-Spa, and on the S. side of the road which leads from the Neckinger-turnpike to Jamaica-row.

Printers-Row, Printers-Place, Bermondsey,—at the W. end of the

last.

Printers-Street, Shoe-Lane,—at the W. end of Little New-st. entering by 88, about the middle of Shoelane.

Printing-House-Lane, Water-Lane, Blackfriars,—the second on the R. a few doors from Earl-st, it leads to Printing-house-square.

Printing-House-Square, Blackfriars.

See the last article.

Printing-House-Yard, Great Swan-Alley, Coleman-Street,—the first on the R. a few doors from 66, Coleman-st.

Prior-Court, Chamber-Street,, Goodman's Fields,—the second on the L. from 3, Lemon-st. towards

Little Prescot-st.

Prior-Place, East-Lane, Walworth, forms part of the N. side, about t of a mile on the R, from the Kent-road,

Prisoners of War Office,—at the Transport - office, Dorset - square, Cannon-row, Westminster.

Privy-Gardens, Whitehall, -about ? of a mile on the L. from Charingcross, and nearly opposite the Horse-guards, extending to the Thames.

Privy-Seal-Office, Somerset-Place,the third door on the L. in the square, entering from the Strand.

Produce - Court, Lower - Turning, Shadwell,—at 11, about four doors on the R. from Star-st. Wapping-wall.

Property-Tax-Office,—at 107, Fenchurch-Street, about twenty doors

on the R. from Aldgate.

Prospect-Place, Stepney-Green,—the third on the R. about 1 of a mile from Mile-end-road, extending to Pleasant-row.

Prospect - Place, New - Road, St. George's in the East,—the first on the R. a few doors from Cannon-street-turnpike towards Bluegate-fields.

Prospect-Place, Poplar High-Street or Road,—the first on the R. a few yards from the Commercial-

road.

Prospect-Place, White-Hart-Row, Kennington,—the second on the R. from Clayton-place, Newington High-road, towards Kennington-lane.

Prospect-Place, St. George's Fields,on the W. side the Elephant and Castle, extending to the Philan-

thropic-reform.

Prospect-Place, Bermondsey,continuation of Parker's Row-Dockhead, extends from the Neckinger-turnpike towards Jamaica-row.

Prospect-Place, Paradise-Street, Rotherhithe,-the first on the R. a few yards from Mill-pond-bridge.

Prospect-Row, Henry-Street, Pentonville, - between Penton-st. and Hermesthe L. from White-lion-st.

Prospect-Row, Cambridge-Heath, Hackney-Road, --- forms part of the N. side the road which leads from the turnpike towards Bonner's Hall.

Prospect-Row, Mile-End-Road,-forms part of the N. side, op. Ewings-buildings, near two miles

from Aldgate.

Prospect - Row, Walworth High-Street or Road,-the second on the L. from the Elephant and Castle, it leads to Gloucester-place.

Prospect-Row, Blue-Anchor-Road, Bermondsey,—forms part of the S. side, commencing on the R. near the turnpike by Fort-place.

Protestant - Dissenter's Charity-School, Ball - Court, Giltspur-Street,-entrance a few doors on the R. from Newgate-st.

Protestant Charity-School, Moorfields. See London - Society-

School.

Protestant-DissentersCharity-School, Maze-Pond, Borough,-about six doors on the R. from Weston-st.

Providence-Buildings, Mill-Street. Dock-Head, Bermondsey, -the first on the R. from Jacob-st, towards the Thames.

Trovidence-Buildings, Kent-Road,forms part of the L. side, op. Dover-place, about 3 of a mile from the Elephant and Castle.

Providence - Chapel, (W. Huntington's) Riding-House-Lane, Marybone,—on the S. side, between 25, Great Portland-st. and 96, Great Titchfield-st.

Providence-Court, Great Peter-Street, Westminster,—is op. Great St. Ann's street, being the second on the L. from Marsham-st.

Providence-Court, North Audley-Street,—the third on the L. about twelve doors from 263, Oxfordstreet.

Hermes-st. being a few doors on! Providence - Gardens, Hackney-Road,—the third on the L. a few doors from Shoreditch - church towards Union-st.

> Providence-Place, Providence-Row, Palmer's-Village, Westminster,about the middle of the said row.

Providence - Place, Baker's Row. Clerkenwell,—the second on the L. from the Workhouse, Coppicerow.

Providence-Place, Bell-Lane, Golden-Lane, Barbican,-between Ballyard and Wooden-world-court.

Providence-Place, Petticoat-Lane,op. Horse-shoe-alley, ahout a of a mile on the L. from Aldgate · High-st.

Providence-Place, Upper Kennington-lane,-forms part of the N. side near Vauxhall-gardens, op. Kennington-place.

Providence-Place, Lambeth-Marsh,a few small houses on the R. side, about 1 of a mile from the Marshgate towards Blackfriars-road.

Providence-Place, Webber-Row, St. George's Fields,—op. 10, near the back of the Magdalen-hospital.

Providence - Place, Market - Street, St. George's Fields,-the second on the L. from the Borough-road, extending to Bond-st.

Providence-Place, Crosby-Row, Bermondsey, --- the last on the R. from Snow's fields towards the Halfpenny-hatch.

Providence-Place, White's Ground.

See Deaton's Buildings.

Providence-Place, Walworth-Common, a few doors on the R. west from Westmoreland-row, and op. the Hour-glass public-house.

Providence: Row, Palmer's Village, Westminster,—the first on the L. entering by the N. side of Bridewell.

Providence - Row, Pentonville or. Battle-Bridge, -- is op. the Bell, a few doors on the R. from the turnpike

turnpike towards Sommers-Town. Providence-Row, Finsbury-Square,the first parallel to the N. side, extending from the City-road to

Paul-street.

Providence-Row, Duke-Street, Bethnal-Green,-the second on the R. a few doors from the middle of Gibraltar-row towards Turk-st.

Providence-Row, Lamberin-Marsh,forms part of the S. side the road adjoining Green's row, near & of a mile on the R. from the Marshgate towards Blackfriars-road.

Providence-Row, Bennet's Row, St. George's Fields,-the fifth on the R. about 4 of a mile from Blackfriars-road, extending to Highers-

lane or Friar-st.

Providence-Street, City-Road,—the fourth on the R. about 1 of a mile from Old-street-road, extending from the City-terrace to

Westmoreland-place.

Providence-Street, Walworth-Common,-on the W. side of Westmoreland-academy near the south end of Thurlew-place, entering by 21, Apollo-buildings.

Provident-Institution for Insurance on Lives. See County-Fire-Office.

Prujean - Court or Square, Old-Bailey,—at 61, about seven doors on the L. from Ludgate-hill.

Prussian-Island, Wapping-Street,at 188, about five doors W. from

New Gravel-lanc.

Public-Dispensary, Bishop's Court, Chancery-Lane,-about four doors on the R. from 78, Chancery-lane.

Public-Ledger Newspaper-Office, at 12, the S. W. corner of Warwick-square, Warwick-lane.

Pudding-Lane, Lower Thames-St. at 120, the first on the L. from Fish-street-hill, it extends to Little Eastcheap.

Puddle-Dock, Earl-Street, Blackfriars, -op. St. Andrew's hill, at the W. end of Upper Thames-st.

Pugh's Court, Rotherhithe. See Cow-Court.

Pulteney-Court, Little Windmill-Street, Haymarket,-at 20, op.

Silver-st.

Pulteney - Street (Great), Brewer-Street, Golden-Square, about five doors on the R. from Little Windmill-st. extending to Silver-

Pulteney-Street (Little), Great Windmill-Street, Havmarket,---the last on the R. from Coventry-st. extending to Princes-st. Soho.

Pump-Alley, Whitecross-Street, St. Luke's, -at the E. end of Foster's Buildings, entering by 123, White-

cross-st.

Pump Court, Perkins's Rents, Old Pye-Street, Westminster,—is two or three doors on the R. from 49,

Old Pve-st.

Pump Court, Temple,—the first on the L. in Middle Temple-lane from 6, Fleet-st. leading to Inner Temple-lane and Lamb's Buildings.

Pump-Court, Moor-Lane, Cripplegate,-the third on the R. a few

doors from 86, Fore-st.

Pump-Court, Bridgewater-Gardens,behind the Catherine - Wheel public-house, on the N. E. corner of the said gardens.

Pump - Court, Frying - Pan - Alley, Petticoat Lane,—the second on the R. from Petticoat-lane towards

Bell-lane.

Pump-Court, Dean-Street, Upper East-Smithfield,—at 32, the first on the L. from 94, Upper East-Smithfield.

Pump-Court, Boddy's Bridge, Upper-Ground, Christ's Church,about the middle of it, between Stamford-st. & Upper-Ground-st.

Pump - Court, Duke - Street, Borough,—the first on the R. a few doors from Queen-st. towards Blackfriars-road.

Pump-

Pump - Court, Tooley's Gateway, Tooley-Street,—at the N. end, entering by 63, Tooley-st. it leads to Robinhood-court.

Pump-Court, Long-Lane, Bermondsey, -about the middle of the N.

side, near Richardson-st.

Pump-Row, Old-Street-Road,~ forms part of the S. side, nearly op. the Vinegar-ground, extending from the City-road towards St. Agnes-le-Clair.

Pump-Yard, Queen-Street, Ratcliffe,a part of the W. end of the said street still retains that name.

Punderson's Gardens, Bethnal-Green-Road,-the second on the R. a few doors from the Green towards Shoreditch.

Punderson's Place, Bethnal-Green-Road,—forms part of the N.

side near the Green.

Punnet's Ways, Rotherhithe,-by Globe-Stairs, about \( \frac{5}{8} \) of a mile below Rotherhithe-church.

Purim-Place, Dog-Row, Bethnal-Green,—part of the R. side, a few doors from Mile-end-turnpike towards the said Green.

Purse-Court, Old-Change,—at 40, about ten doors on the L. from

Cheapside.

Pye-Corner, West-Smithfield. See

Giltspur-st.

Pye-Gardens, Willow-Street, Bank. side, -at the E. end near the Thames.

Pye-Street (New), Orchard-Street, Westminster,—the second on the R. from Strutton-ground, it ex-

tends to Old Pye-st.

Pye-Street (Old), Great Peter-Street, Westminster,—is the first N. parallel to part of it, and extends from Great St. Ann's street or lane to Duck-lane.

Pyed - Bull - Yard, Little Russell-Street, Bloomsbury,—at the E. end of it, on the R. four or five

doors from Bury-st.

UAKER - STREET, Brick-, Lane, Spitalfields,-at 173, N. side Hanbury's Brewery, extending to 29, Wheeler-st.

Quakers-School, Islington-Road,nearly op. Sadlers-Wells, about & of a mile on the L. from Isling-

ton towards St. John-st.

Quality-Court, Chancery-Lane,-at 47, about 4 of a mile on the R. from Fleet-st. leading to the Masters in Chancery's office and to Southampton-buildings, Holhorn.

Quebec - Chapel, Quebec - Street, Cumberland-Place, - a few doors on the L. from 237, Oxford-st. being the corner of Bryanston-st.

Quebec-Mews, New Quebec-Street, Portman-Square, --- at 20, about the middle of the W. side, viz. between Upper Seymour-st. and Upper Berkeley-st.

Quebec-Street, Oxford-Street, --- at 236, the second on the L. from

Tyburn-turnpike.

Quebec - Street (New), Portman-Square,—is parallel to the W. side and a few doors from it, extending from Upper Seymour-st. to Upper Berkeley-st..

Quebec-Street (Great), New-Road, Marybone,—the second on the L. from Upper Baker-st. towards

the Yorkshire-stingo.

Quebec-Street (Upper), New-Road, Marybone,—is op. the last described, extending from 16, Gloucester-place to Lord's Cricketground.

Quebec-Wharf (Old), Rotherhithe-Street,--is op. 179, between Globe-stairs and the Horseferry, about \(\frac{1}{4}\) of a mile below

church.

Queen Ann's Bounty-Office, Dean's Yard, Westminster,—the second door on the R. from under the archway, entering by the W. end of the Abbey.

Queen Ann's Mews, Chandos-Street,

Cavendish.

Cavendish-Square,—at 8, four or five doors on the L. from the N. E. corner of the said square.

Queen Ann-Street East, Marybone,at 33, Great Portland-st. near 1/4 of a mile on the R. from 101, Oxford-st. entering by John-st.

Queen Ann-Street West, Marybone,at the N. end of Chandos-st. entering by the N. E. corner of Ca-

vendish-square.

Queen Ann-Street, Ducking-Pond-Row, Whitechapel,—is op. Courtst. entering by 110, Whitechapelroad, nearly facing the Londonhospital.

Queen's-Arms-Court, UpperGround-Street, Christ's Church, --- three doors on the L. from Blackfriars-

road towards Bennet-st.

Queen's Buildings, Brompton High-Street or Road,—forms part of the L. side, commencing by Knightsbridge and extending to Queen-st.

Queen's Buildings (Upper), Brompton,-the continuation of the last described, extending from Queen-

st. to Brompton-grove.

Queen Catherine - Court, Brock-Street, Ratcliffe,—at 23, a few doors on the R. from Butcher-row towards Stepney-causeway.

Queen Charlotte - Court, Mosses-Alley, Bankside, Southwark, --the third on the L. from Maid-

lane towards Bankside.

Queen Charlotte-Row, New-Road, Marybone,—forms part of the S. side, commencing on the E. side the Yorkshire-stingo.

Queen's Court, Pimlico,-the first on the R. about \frac{1}{5} of a mile from Buckingham-gate and on the S.

side the barracks.

Queen's Court, King-Street, Covent-Garden,—at 30, the first on the R. thirteen doors from the N.W. corner of Covent-garden.

Queen's Court, Great Queen-Street,

Lincoln's - Inn - Fields, - at 58. about twenty doors on the L. from Lincoln's-inn-fields.

Queen's Court, High-Holborn,-at 216, about \frac{t}{3} of a mile on the R. from Broad-st. St. Giles's, and nearly opposite Dean-st, Red-lion-

squarc.

Queen's Court, King-Street, Commercial-Road, Whitechapel,-at 12, a few doors from the said road, extending to 13, Batty-st.

Queen's Court, Queen's Row, St. George's in the East, -about the middle of it, a few doors from Prussian-island, Wapping-st.

Queen's Court, Queen-Street, Ratcliffe,—about the middle of the S. side, or the first on the R. east

from London-st.

Queen's Court, Vauxhall - Walk, Lambeth,—the first on the R. a few yards from Lambeth-butts leading into Broad-st-

Queen's Court, Great Suffolk-Street.

Borough,—on the W. side of George-st. about 1 of a mile on the R. from SO, Elackman-st.

Queen's Court, Queen-Street, Mint, Borough,—a few doors on the R. from Lombard-st. towards Mint-

square and Redeross-st.

Queen's Court, Little Queen-Street, Borough, -the first on the L. a few doors from 20, King-st. towards Guy's Hospital.

Queen's Gardens, Brompton,—the third on the L. in the High-road. about 5 of a mile from Knights-

bridge.

Queen's Gardens, Crosby - Row, Bermondsey,—the last on the L. from Snow's Fields, or behind the Coach and Horses, Long-lane.

Queen's - Head - Alley, Wapping-Street,—at 122, near 1/8 of a mile on the L. below the church, extending to Green-bank.

Queen's-Head-Alley, White-Horse-Street, Ratcliffe,—at 83, a door or two on the R. from the Commercial-road towards Stepney.

Queen's-Head-Buildings, Marybone-Park,—a few houses by the Queen's Head in the fields nearly op. Portland-road.

Queen's -Head - Court, Strand,at 105, nearly op. Adam-street,

Adelphi.

Queen's-Head-Court, Great-Windmill-Street, Haymarket,-at 24, about five doors on the L. from Little Pulteney-st. leading into Crown-court.

Qucen's-Head-Court, Gray's-Inn-Lane,—at 38, being that number of houses on the R. from Middle-

row, Holborn,

Queen's - Head - Court, Giltspur-Street.—two doors on the R. from Newgate-st. towards Smithfield.

Queen's - Head - Court, Chariotte-Street, Mile-End Old-Town,—at 23, about fourteen doors on the R. from Cannon-street-road towards Whitechapel.

Queen's-Head-Court, Upper-Marsh, Lambeth,—by the Queen's Head,

nearly op. Stangate-st.

Queen's - Head - Gardens, Hoxton-Town,—the first on the R. north from the Hare public-house, near 3 a mile from Old-street-read.

Queen's-Head-Inn, Brough,—-at 83, about 4 of a mile on the I.. from London-bridge, near St.

Margaret's hill.

Queen's-Head-Passage, Newgate-Street,-at 41, the second on the L. a few doors from Cheapside.

Queen's-Head-Square, Upper-Marsh, Lambeth,-by Stangate-st. and nearly op. the Queen's head.

Queen-Hithe Charity-School,-entrance at 5. Old Fish-st. by the church, near the Old-Change.

Queen-Hithe Dock and Stairs, Upper Thames-Street,—at 60, about the middle of the S. side a few doors E. from Bread-street-hill.

Queen's Place, Great Peter-Street, Westminster,—the second on the L. a few doors from Struttonground.

Queen's-Place, Chelsea, -forms part of the S. side the road, commencing near Ranelagh-walk and extending towards the Hospital.

Queen's Place, Kennington,-forms part of the W. side the High-road, nearly op. Kennington-common.

Queen's Place; Little Queen-Street, Borough, -at the N. end of it, entering by 20, King-st.

Qucen's Row, Brompton.

Queen's Buildings.

Queen's Row, Pimlico, - part of the L. side the High-road, about \( \frac{1}{8} \) of a mile from Buckingham-gate, extending from Ward's Row to Duke's Řow.

Queen's Row, Palmer's Village, Westminster,—the second on the L. from Brewer's Green, -entering by the N. side of Bridewell.

Queen's-Row, Pentonville, - part of the S. side the High-road, about d of a mile on the L. from Islington.

Queen's Row, Hoxton,-forms part of the W. side the High-street or road, between Turner-square and Workhouse - lane, about 3 of a mile on the L. from Old-street-

Queen's Row, Dog-Row, Bethnal-Green,—part of the R. side the road, about 1 of a mile from Mile-

end-turnpike.

Queen's Row, St. George's in the East,—the second on the R. in entering by 17, Old King-st. Gravel lane.

Queen's Row, Kennington High-Road,—about  $\frac{1}{2}$  a mile on the R. Newington - church nearly op. the Common.

Queen's Row, Newington High-Street or Road,—forms part of the R. side, commencing near the

Elephant

Elephant and Castle and extending towards the church.

Queen's Row, Walworth,—at the E. end of King's Row, on the R. entering by Mount-place, nearly opthe Montpellier.

Queen-Square, Westminster,—about the middle of the S. side of St. James's Park, leading to the

Broadway and York-st.

Queen-Square, near Bloomsbury, at the N. end of Devonshire-st. and of Drake-st. from Red-lionsquare and the W. end of Great Ormond-st. from 50, Lamb's-conduit-st.

Queen-Square, Aldersgate-Street, at 140, nearly op. Jewin-st. leading to Bartholomew-close.

Queen-Square, Moorfields,—near the middle of the N. side, being a few

doors E. from Wilson-st.

Queen-Square, Hoxton,—between Turner-square and Workhouse-lane, near  $\frac{1}{2}$  a mile on the L. from Old-street-road.

Queen Street, Brompton High-Street or Road,—the fourth on the L. near 4 of a mile from Knightsbridge. Queen-Street, Chelsen or Pimlico,—

commences near Ranelagh-walk, and extends towards the hospital.

Queen-Street (Great), Westminster, on the S. side of St. James's Park, being the continuation of Little Queen-st. to Dartmouth-st.

Queen-Street (Little), Princes-Street, Westminster,—about three doors on the R. from Great George-st. or from the N. E. corner of St. James's Park.

Queen-Street, Edgware-Road,—at 61, the sixth on the R. about \( \frac{3}{2} \) of a mile from Tyburn-turnpike.

Queen - Street (Little), Edgware-Road,—the first on the R. in the last described from the said road.

Queen-Street, Oxford-Street,—at 272, between Duke-street and George-st, about 3 of a mile on the R. from Tyburn-turnpike. Queen-Street, Oxford-Street,—at 310, near ½ a mile on the L. from St. Giles's, extending to Marlborough-mews.

Queen-Street, Curzon-Street, Mayfair,—at 10, a few doors on the right W. from Half-moon-st. Piccadilly, extending to 34.

Charles-st. Berkeley-square.

Queen - Street, Great Windmill 
Street, Haymarket,—at 47, about
ten doors from Piccadilly, it extends to Sherrard-st. Golden-so.

Queen-Street, Dean-Street, Soho, at 18, the second on the L. from 400, Oxford-st. extending to 50, Greek-st. near Soho-square.

Queen-Street, Bioomsbury,—the second on the R. in Hart-st. from the S. W. corner of Bioomsbury-square.

Queen-Street, Seven-Dial,—the continuation of Shors-gardens, entering by 15, Drury-lane, it extends from 50, King-st. to the Seven-Dials.

Queen-Street (Great', Lincoln's-Inn-Fields,—at the N. W. corner, extending to 155, Drury-lane.

Queen-Street (Little), Lincoln'i-Inn-Fields,—a few yards in the last described from the N. W. corner of Lincoln's-inn-fields, extending to 222, High-Holborn.

Queen-Street, Perceval-Street, Clerkenwell,—the second on the L. from 96, Goswell-t. or the second on the R. from Northampton-st.

Queen-Street, Cheapside,—at 70, the sixth on the R. about \( \frac{1}{4} \) of a mile from St. Paul's church-yard, it extends to the Three Cranes.

Queen-Street, Worship-Street, Finsbury-square,—the second on the R. from Paul-st. towards the Curtain-road.

Queen-Street, Hoxton,—the second on the R. in Pitfield-st. from Oldstreet-road.

Queen-

Queen-Street, Quaker-Street, Spital- | Queen-Street (Lower), Rotherhithefields,—the first on the R. a few vards from 173, Brick-lane, extending to Phænix-st.

Oueen-Street, Church-Street, Mile-End Old-Town,—at 26, the second on the R. from Baker's-row, entering by 94, Whitechapel-road.

Queen-Street, Rosemary-Lane,the second on the R. a few doors from the Minories, it extends to Little Tower-hill.

Queen-Street, St. George's in the East,—entrance by the second on the R. in King-st. from Old Gravel-lane.

Queen-Street, Ratcliffe, --- the E. continuation of Broad-st. extending from Ratcliffe-cross towards Limehouse.

Queen-Street, Poplar High-Street or Road, -- by the Queen's Head, about \( \frac{1}{2} \) a mile on the R. from the Commercial-road.

Queen-Street, Borough, --- the W. continuation of Union-st. entering by 218, High-st. leading to Duke-st.

Queen-Street, Mint, Borough,-the second on the R. in Redcross-st. from Union-st. extending to Lombard-st.

Oueen-Street (Little), King-Street, Borough,-at 20, the first on the L. about twenty doors from 109, High-st. it leads to Sutton-st. and the Maze.

Queen-Street, Lock's Fields, Walworth,—the first on the R. in York-st. about  $\frac{1}{8}$  of a mile from the High-street or road.

Queen - Street or Row, Horselydown,-the fourth on the L. in Free-School-st. from the E. end of Tooley-st. leading into King-st. or Row, Shad-Thames.

Queen-Street, Rotherhithe-Street,at 368, a few doors below King's stairs, 5 of a mile W. of the church, extending to 30, Paradise-st.

Street,-the continuation of it, commencing by Randall Brent's Ship-yard, about 11 mile below the church, and extending to Trinity.st.

Quickset-Row, New-Road, Marybone,—forms part of the N. side, nearly op. Fitzroy-square, about I of a mile on the R. from Tot-

tenham-court-road.

## R

R AQUET or Racket - Court, Fleet-Street,—at 114, about ten doors on the R. from Fleetmarket.

Radcliffe-Place, &c. See Ratcliffe. Ragged-Staff-Court, Drury-Lane,about ten doors on the R. from

the W. end of Holborn.

Rahns-Place, Church-Lane, Whitechapel or St. George's in the East,—the second on the R. from 65, Cable-st.

Raine's Hospital, St. George's in the East,-facing the E. end of Charlesst. from 46, Old Gravel-lane.

Ralph's Quay, Lower Thames-St.behind 23, about to of a mile be-

low London-bridge.

Ram-Alley, Spicer-Street, Spitalfields,-the third on the L. from 83, Brick-lane and nearly opposite Spital-st.

Ram-Alley, Rotherhithe-Street,--at 217, near Globe-stairs, about 5 of a mile on the R. below the church.

Ram-Court, Fleet-Street,—at

nearly op. Fetter-lane. Ram-Inn, West-Smithfield .- at 79,

about four doors W. from the en-

trance to St. John-st.

Ramsden's Yard, Beckford - Row, Walworth,—at 20, near 2 of a mile on the L. from the Elephant and Castle.

Randall's

Randall's Causeway, Rotherhithe, at the entrance to the Surrey-canal.

Randall's Rents, Rotherhithe,—on the N. side of Greenland-dock, extending from Russell-st. to the Thames.

Randall's Wharf, Upper Thames-Street,—on the E. side of Brokenwharf, entrance by Gardenerslane and 42, Upper Thames-st.

Randal and Brent's Upper Ship-Yard, Lower Queen-Street, Rotherhithe,—the first on the L. below Cuckold's Point; the Lower Yard is on the L. in Russell-st. towards Greenland-dock.

Ranelagh-Green, Chelsea,—at the W. end of Ranelagh-walk and the S. end of Wilderness-row.

Ranelagh-Street, Pimlico,—the first on the L.in Arabella-row, near <sup>1</sup>/<sub>4</sub> of a mile from Buckingham-gate, extending to Eaton-st.

Ranelagh-Street (Upper),—the continuation of the last described, extending towards Five-Fields and

Chelsca.

Ranelagh-Street (New), Five-Fields, Pimlico or Chelsea,—a few houses by the Crown and Anchor, the corner of Ecclestone-st. it is also called Ebury-place.

Ranelagh-Walk, Pimlico or Chelsca,—the first on the L. west from the bridge at the Neat Houses, about 4 of a mile from Bucking-

ham-gate.

Ratcliffe,—a large district or hamlet of the parish of Stepney, commencing with Cock-hill at the E. end of Shadwell High-st, and extending to Limehouse.

Rateliffe or Radeliffe-Court, John's Row, St. Luke's,—the first on the L. from the N. end of Brick-lane,

entering by 113, Old-st.

Ratcliffe-Court, Ratcliffe-Highway, at 115, about thirty doors on the L. east from Cannon-st.

Ratcliffe-Cross, Broad-Street, Rat-

cliffe,—the last on the R. from Shadwell High-st. and op. Butcherrow, extending to Narrow-st.

Ratcliffe-Cross-Stairs,—at the W. end of Narrow-st. about  $2\frac{1}{\theta}$  miles below London-bridge, and op. Globe-stairs, Rotherhithe.

Ratcliffe-Dock,—on the W. side Ratcliffe-cross-stairs and on the E. side Mr. Whiting's Wharf.

Ratcliffe-Gardens, Ratcliffe-Row, St Luke's,—the third on the L. from Bath-st.

Ratcliffe-Highway,—the E. continuation of Parsons-st, and Upper East-Smithfield, commencing near the S. E. corner of Wellclosesq. where the numbers begin and end, viz. 1 and 198, it extends to Shadwell High-st, about \( \frac{1}{3} \), of a mile in length.

Ratcliffe- Layer, Brick - Lane, St. Luke's,—the last on the L. about f of a mile from 113, Old-st.

leading to Goswell-st.

Ratcliffe-Place, Ratcliffe-Row, St. Luke's—a few yards on the L. from Bath-st.

Ratcliffe-Row, St. Luke's,—about of a mile on the L. from the N. W. corner of St. Luke's Hospital towards the City-road, leading to Brick-lane.

Ratcliffe-Square, Commercial-Road, Ratcliffe,—between White-horsest. and Stepney-causeway, about 1<sup>1</sup>/<sub>4</sub> mile from Whitechapel-church.

Ratcliffe-Street, John's-Row, St. Luke's,—a few yards on the L. east from Brick-lane, entering by 113, Old-st.

Ratcliffe-Workhouse,—at the N. end of White-horse-st. about 4 of a mile on the R. from Butcherrow.

Rathbone-Place, Oxford-Street,—at 23, being that number of houses on the R. from St. Giles's, it extends to Percy-street, Tottenham-court-road.

M m Rathbone-

Rathbone-Place (Upper),—the continuation of the last described, bearing to the L. it extends to Bennet-st.

Raven-Court, Fetter-Lane,—at 101, nearly op. Dean-st. leading to Cursitor-st. and Chancery-lane.

Raven-Row, Spitalfields,—at the S. end of Crispin-st. extending to

Artillery-lane.

Raven-Row, Whitechapel-Road, the second on the R. east of the London-hospital, extending to Mile-end-green.

Raven and Sun-Yard, Russell-Street, Bermondsey,—about the middle of the S. side, nearly op. Church-

st. St. John's.

Ravenshear's Rents, Vine - Street, Leather-Lane, Holborn,—the first on the L. from Bedford-st entering nearly opposite Meux's Brewery.

Rawstone or Rawstorne-Street, Islington-Road,—is nearly opposite Sadler's Wells, about  $\frac{1}{8}$  of a mile on the R. from St. John-st. it extends to Goswell-street-road.

Ray-Street, Clerkenwell,—at the N. W. corner of Clerkenwell-green, hearing to the L. extending to

Little Warner-st.

Rayner-Place, Chelsea,—between the King's Road and the Hospital on the E. side of Great Smithstreet.

Rebecca-Court, Wells-Street, Oxford-Street,—at 42, the last on the R. from 63, Oxford-st.

Recorder Newspaper-Office,—at 45, Old-Bailey, op. Newgate-prison.

Red-Bull-Wharf, Upper Thames-Street,—at 93, op. Duck's-footlane.

Red-Cow-Alley, Kent-Street, Borough,—at 105, about ½ of a mile on the L. from behind St. George's church.

Red-Cow-Lane, Mile-End-Road, the first coach-turning on the L. F of a mile E. of the tumpike, leading to Dog-row.

Red-Cross Coal-Wharf,—on the W. side of London-bridge, City side, near Old-Swan.

Red-Cross-Alley or Court, Red-Cross-Street, Borough.—about ten doors on the L. from Union-st. towards the Mint.

Red-Cross-Court, Cow-Lane, West-Smithfield,—at 20, the second on the L. from 93, West-Smith-

field.

Red-Cross-Court, Barbican,—at 32, behind the Red-cross publichouse.

Red-Cross-Square, Cripplegate,—the second on the R in Jewin-st. from 46, Aldersgate-st. it leads to Nicols-square and Castle-st.

Red-Cross-Square, Tower-Street, at 60, nearly op. Beer-lane, about nine doors E. from Mark-lane.

Red-Cross-Street, Cripplegate,—at the W. end of Fore-st. by the church, extending to Barbican and Golden-lane.

Red-Cross-Street, Butcher-Row, Upper East-Smithfield,—the second on the L. from 80, Upper East-Smithfield, extending to 7, Nightingale-lane.

Red-Cross-Street, Borough,—the first on both the R. and the L. in Union-st. from 218, High-st. it extends from Park-st. by the Borough-market to the Mint.

Red-Gate-Alley, Minories,—at 71, nearly op. the Crescent, being a few doors on the R. from Tower-

hill

Red-Gate-Court, Minories,—at 79, a few doors on the R. from Towerhill, leading into Worley-court and Rosemary-lane.

Red-Lion-Alley, Cow-Cross, West-Smithfield,—at the W. end of Greenhill's Rents, entering by 93,

St. John-st.

Red-Lion Coach-Office, Strand,-

Catherine-st.

Red-Lion-Court, White-Hart-Yard, Drury-Lane,—the first on the R. from 82. Drury-lane, towards Brydges-st. Covent-garden.

Red-Lion-Court, Fleet-Street, --- at 169, about ten doors E. from Fetter-lane, I of a mile on the

L. from Temple-bar.

Red - Lion - Court, Great Saffron-Hill,—at 11, the second on the R.  $\frac{1}{8}$  of a mile from Holborn-hill along Field-lane, it leads to Caroline-court.

Red - Lion - Court, Silver - Street, Wood-Street, Cheapside, ----six doors on the R. from 81, Woodst. towards Falcon-square.

Red-Lion-Court, Watling-Street,at 19, a few yards E. of Bread-st. extending to 20, Basing-lane.

Red-Lion-Court, St. John-Street, Clerkenwell,-at 160, near Wilderness-row, about 1 of a mile on the R. from West-Smithfield.

Red - Lion - Court, Charterhouse-Lane,—the first on the L. from the square towards St. John-st.

Red-Lion-Court (Little),—entrance

by the last described.

Red-Lion-Court, London-Wall,at 38, the first on the R. east from Coleman-st. and op. Bethlem-hospital.

Red-Lion-Court, Holywell-Lane,at 58, the first on the L. about twelve doors from 191, Shoreditch

High-st.

Red-Lion-Court, Hoxton-Town,nearly op. the Britannia, about imile on the R. from Old-street. road.

Red-Lion-Court, Kingsland-Road,the second on the L. a few doors from Shoreditch-church, leading to Sanders's Gardens and Hoxton.

Rcd-Lion-Court, Red-Lion-Street, Spitalfields,—at 19, it extends to 23, Wood.st. about four doors N. from the church.

at 339, the fourth house E. of Red Lion - Court, George-Street, Bethnal-Green or Spitalfields .-nearly op. Fleet-st. about ten doors on the L. north from Spicer-st.

> Red - Lion - Court, St. Catherine's Lane,—the third on the R. from 50, Upper East-Smithfield.

Red-Lion-Court, Pennington-Street, Ratcliffe-Highway,-at 81, three doors on the L. from Breezershill.

Red-Lion-Court, Red-Lion-Street, Wapping,—the first on the L. from 120, Wapping-st. leading to Upper Well-alley.

Red-Lion-Court, Bermondsey-St.at 41, about  $\frac{1}{8}$  of a mile on the

L. from Tooley-st.

Red-Lion-Inn, Whitechapel High-Street.—at 30, the corner of Redlion st.

Red-Lion-Inn, Aldersgate-Street,at 110, about six doors on the L. north of Barbican.

Whitecross-Red - Lion - Market, Street, St. Luke's,—at 213, the second on the L. a few doors N. from Chiswell-st.

Red - Lion - Passage, St. Pancras-Place, St. Pancras, -at 26, about d of a mile on the R. from the Small-pox-hospital.

Red - Lion - Passage, Red - Lion-Square, - at the S. E. corner, leading to 62, Red-lion-st.

Red-Lion-Passage, Fleet-Street,the continuation of Red-lioncourt, entering by 169, Fleet-st. and leading to Gough-square.

Red-Lion-Passage, Whitecross-St. St. Luke's,—entrance at 213, it leads from Red-lion-market to King's-Head-court and Beech-st.

Red-Lion-Passage, Red-Lion-Court, Hoxton,—entrance nearly op. the Britannia, leading to Leg of Mutton-gardens and Kingsland-

Red-Lion-Passage, Red-Cross-St. Borough,—at 37, a few doors on the R. from Union-st. towards the Mint.

Red-Lion-Place, Cock-Lane, West-Smithfield,—the first on the L. a few doors from Giltspur-st. to-

wards Snow-hill.

Red-Lion-Row, Walworth or Camberwell-Road,-by the Red-Lion, a few yards on the L. from the entrance to the Montpelier towards Camberwell.

Red-Lion-Square, Holborn,—at the N. end of Dean-st. and Leigh-st.

from 92, High-Holborn.

Red-Lion-Street, Holborn,-at 71, about  $\frac{1}{2}$  a mile on the R. from Fleet-market, leading to Lamb's. conduit-st.

Red-Lion-Street, Clerkenwell,about the middle of the S. side of Clerkenwell-green, it extends to George-court, St. John's lane.

Red-Lion-Street, Cloth-Fair, West-Smithfield,—the second on the R. from 60, West-Smithfield, and two doors W. from King-st.

Red-Lion-Street, Spitalfields, --- on the W. side of the church, being the fifth on both the R. and the L. from 69, Bishopsgate, along Union-st. and Paternoster-row.

Red-Lion-Street, Whitechapel,—at 30, the fourth coach turning on the R. from Aldgate-pump, lead-

ing into Lemon-st.

Red-Lion-Street, Wapping, -at 120, the fourth on the L. near  $\frac{1}{9}$  of a mile below the church, leading into Anchor and Hope-alley.

Red-Lion-Street, High-Street, Borough, -at 263, about 1 of a mile on the R. from London-bridge, it

extends to Counter-st.

Red-Lion-Wharf, Upper Thames-Street,—about 4 of a mile above London-bridge, entrance by Brickhill-lane, nearly op. College-hill.

Red - Lion - Yard, Old Cavendish-Street,—the first on the R. a few doors from 140, Oxford-st.

Red-Lion-Yard, High-Holborn,--at 255, nearly op. Dean-st. Redlion-square.

Red-Lion-Yard, Upper King-Street, Bloomsbury,—about seven doors

on the left N. from Hart-st.

Red - Lion - Yard, Great Warner -Street, Cold-Bath-Fields,-at 12, a few yards on the R. from Bayne's Row, near the House of Correction.

Red-Lion-Yard, Red-Lion-Street, Clerkenwell,-at 70, three doors on the L. from Clerkenwell-green.

Red-Lion-Yard, Long-Lane, West-Smithfield,—about ten doors on the R. from 115, Aldersgate-st. communicating also with the said street at 110.

Red-Rose-Alley, Whitecross-Street, Cripplegate,—at 56, the second on the L. a few doors from Chiswell-st. towards Fore-st.

Redman's Row, Mile-End,-the continuation of Grove-place, entering by the turnpike, Mile-end-road.

Reeve's Arch, Princes-Street, Lambeth,—is nearly op. Randell and Suter's manufactory, leading into Fore-st.

Reeve's-Court, Angel-Square, shopsgate-Without,-at the end of Slades-buildings, entering by 137, Bishopsgate-st.

Reeve's-Court, White's Yard, Rosemary-Lane,—the second on the L.

from 58, Rosemary-lane.

Reeve's - Mews, South - Audley -Street,-at 17, about seven doors on the R. from the S. W. corner of Grosvenor-square.

Refuge for the Destitute, Narrow-Wall, Lambeth,—is a few yards on the left W. from the Patent

Shot manufactory.

Reliance-Square, New-Inn-Yard, Shoreditch, -at 32, the second on the R. a few doors from 175, Shoreditch.

Renney's Court, Webb-Street, Borough,—a few doors on the R.

from

from 240, Bermondsey st. near the Maze.

Renney's Rents, Maze, Borough, at 27, the sixth on the L. from

196, Tooley-st.

Renon's Court, Whiteeross-Place, Wilson-Street, Moorfields,—the first on the L. a few yards from Wilson-street.

Reputation-Row, Kingsland-Road,forms part of the L. side, about \(\frac{1}{3}\) of a mile from Shoreditch-church, and nearly op. the Alms-houses.

Revels-Row, Blackman-Street, Borough,—behind 64, by the King's

Bench.

Retreat, Vauxhall - Place, South-Lambeth,—the first on the L. from

Vanxhall-turnpike.

Reynolds-Court, Ropemakers-Street, Moorfields,—is nearly op. Typest. being a few doors from the N. W. corner of Moorfields.

Rhodes-Wells, Stepney,—about \( \frac{1}{3} \) of a mile E. from Stepney-church, and near the same distance from

Limehouse church.

Rich - Street, Commercial - Road, Limehouse,—the fourth on the R. about  $\frac{1}{8}$  of a mile from the church, towards the West-India-docks.

Richards-Buildings or Court, Shoe-Lane, Fleet-Street,—at 72, the third on the R. from St. Andrew's church, Holborn-hill, towards Fleet-street.

Richards - Buildings, Cherry-Tree-Court, Golden-Lane,—a few doors on the R. from the W. side the said lane entering near Old-st.

Richards-Court, Bainbridge-Street, St. Giles's,—the fourth on the R. from the E. end of Oxford-st,

Richard-Street, Commercial-Road, St. George's in the East,—the first on the R. from Cannon-st. road, towards Limehouse, extending to Lower Chapman-st.

Richardson-Street, Long-Lane, Bermondsey,—about the middle of

the N. side, near  $\frac{1}{3}$  of a mile on the L. from St. George's church.

Richbell-Court, Lamb's-Conduit-Street,—at 10, being that number of houses on the R. from Redlion-street.

Riches-Court, Lime-Street,—at 50, about five doors on the L. from

21, Leadenhall-st.

Richmond-Buildings, Dean-Street, Soho,—at 58, the fifth on the R. about  $\frac{1}{8}$  of a mile from 400, Oxford-street.

Richmond-Place, East-Lane, Walworth.—forms part of the said lane by the chapel, about <sup>1</sup>/<sub>6</sub> of a mile from Walworth High-street or road.

Richmond-Place (Little),—extends from the last described op. the

chapel to Belgrade-place.

Richmond-Street, Princes - Street, Soho,—the second on the left N. from Coventry-st. and op. Kingst. extending to 24, Rupert-st.

Richmond-Street, Ironmonger-Row, St. Luke's,—at 20, on the E. side the church, the first on the R.

from Old-st.

Rickets - Court, Morgan's Lane, Tooley-Street,—entrance the first on the L. in the said lane from 79, Tooley-st.

Rider-Court. See Ryder.

Riding-House-Lane, Great Tichfield-Street, Marybone,—at 96, the fifth on the L. from Oxfordmarket, extending to Edward-st.

Risby's Rope-Walk, Limehouse, the first N. parallel to part of Narrow-street, entering by Titesalley, a few doors on the L. below Mr. Turner's wharf.

River-Terrace, City-Road,—on the E. side the New-river, op. Duncan - terrace, extending towards Colebrook-row, Islington.

Roberts - Buildings, Pimlico,—between Belgrave-terrace and Avery-

farm-row.

Roberts-

Roberts-Court, Charles-St. Hampstead - Road, ---- at 14, about six doors from Brook-st. near Fitzroy-

square.

Roberts - Place, Commercial - Road, Mile-End Old Town,-the third on the R. a few doors from Cannon-street-road, towards Whitechapel.

Roberts-Place, Wades-Place, Poplar,-the second on the R. from op. the Green-man public-house, near 7 of a mile from the Com-

mercial-road.

Robert-Street, Hampstead-Road,is nearly op. the chapel, about 1 of a mile on the L. from the Newroad, or from Tottenham-courtroad.

Robert-Street, John-St. Adelphi,the first on the L. from Adam-st. entering by 73, in the Strand.

Robert-Street, Little James-Street, Bedford-Row,-the first on the L. a few yards from 17, Great James - st. leading to Doughty-Mews and 12, Great Guilfordstreet.

Robert - Street, Christ - Church, or Blackfriars-Road,—the first E. parallel to part of the said road, extending from Edward-street to George-street.

Robinhood-Court, Church-Lane, St. Giles's, -about four doors on the L. from Diot-street, near Phœnix-

street.

Robinhood-Court, Newcastle-Court, Strand,—the first on the L. a few yards from Picket-st. or the Strand, near Temple-bar.

Robinhood Court, Shoe-Lane, Fleet-Street,—at 67, the second on the R. a few doors from St. Andrew's church, Holborn-hill.

Robinhood-Court, Bow-Lane, Cheapside, at 19, about that number of doors on the R. from Cheap-

Robinhood - Court, Milk - Street,

Cheapside, -two doors on the R. from Honey-lane-market, entering by 116, Cheapside.

Robinhood-Court, Bell-Alley, Golden-Lane, -the third on the R. from Golden-lane, towards Gos-

well-street.

Robinhood-Court, Mill-Lane, Tooley-Street,—the second on the R. a few doors from 55, Tooley-st.

Robinhood-Lanc, Poplar, -at the E. end of Poplar-High-st. or road, on the L. extending to the East-India dock-gate.

Rohinhood - Yard, Leather - Lane. Holborn,-at 8, the first on the R. from 128, Helborn-hill.

Robinson's - Lane, Paradise - Row, Chelsea, --- near Cheyne-walk, about  $\frac{1}{4}$  of a mile on the R. from the Hospital, extending to the King's-Road.

Robinson's Place, Farmer-Street, Shadwell,-at 64, being the last on the L. from 39, High-st.

Robinson's Place, Shake pear's Walk, Shadwell,—the last on the R. from 49, High-st. at the E. end of the last described.

Rochester - Row, Tothill - Fields, Westminster,-by the Grey-coatschool, near the W. end of Great Peter-st. extending towards the Willow-walk.

Rochester-Street, Borough-Market,the continuation of York-st. entering by 276, High-st. near London-bridge.

Rock Life-Insurance-Office,-at 14, New-bridge-st. Blackfriars, a few doors on the R. from Fleet-st.

Rockingham - Court, Poplar - Row, Kent-Road,—the first on the L. a few doors from Rockinghamrow near the Elephant and Castle.

Rockingham-Place, Kent-Road, --forms part of the N. side, a few yards on the L. from the Elephant and Castle.

Rockingham - Row (West), Kent-Road, Road, -the E. continuation of the last described.

Rockingham - Row (Middle),-the continuation of the last described.

Rockingham-Row East,-the continuation of the last described.

Rodney's Buildings, Kent-Road,forms part of the R. side, near 1 of a mile from the Elephant and Ca tle, adjoining Dover-place.

Rodney's Court, Chapel - Street, Holywell-Mount,—at 10, the first on the L. from the Curtainroad towards Finsbury-square.

Rodney's Row, Kent-Road, --- the fifth on the R. near 1 of a mile from the Elephant and Castle, it is continued by Garmouth-row to Lock's fields.

Rodney-Street, Pentonville, - is on the E. side the chapel, about 4 of a mile on the R. from Islington towards Sommers-Town.

Rodney-Street, Mint, Borough, -is parallel to and between Lant-st. and Great Suffolk-st. intersecting William-st. and John-st.

Roebuck - Court, Turnmill - Street, Clerkenwell,—is near the middle of the W. side, op. Turk's-head-

Rogers-Court, Lower East-Smithfield,-three doors W. of Hermi-

tage-bridge.

Rogers - Rents, Webb - Street, Borough, -a few doors on the R. from 248, Bermondsey-st. towards the Maze.

Rogues-Lane, Rotherhithe,—leads from Jamaica-Level near the Blueanchor, to the St. Helena and Deptford Lower-road.

Rolls-Buildings, Fetter-Lane,-117, the second on the 'L. from 180, Fleet-st. leading to Symond's Inn and 32, Chancery-lane.

Rolls-Yard, Chancery-Lane,—at 15, being that number of houses on the R. from Fleet-st.

Romney-Row, Vine-Street, West-

minster, - the continuation of it. entering by 43, Millbank-st. and extending from Tufton-st. Marsham-st.

Rood-Lane, Fenchurch-Street,-at 24, the second on the R. from Gracechurch-street, extending to

Little Tower-st.

Roopes - Tenements, Rotherhithe-Street, -at 391, leading to Pasfield's Rents and Mill-pondbridge.

Ropers Buildings, White-Street, Houndsditch,—the first on the L. from Cutler-st. entering by 114.

Houndsditch.

Ropers-Place, Borough-Road,-forms part of the L. side, about & of a mile from the King's Bench towards the Obelisk.

Ropemakers-Alley, Row, or Walk, Moorfields,—the S. side of Rope-

makers-st.

Ropemakers-Fields, Limehouse, -the E. continuation of Narrow-st. bearing to the L. extending to Three Colt-st.

Ropemakers-Street, Moorfields,-at the N. W. corner, leading to Type-st. and 24, Chiswell-st.

Rosamond-Street, Clerkenwell,—the first on the R. in Corporationrow from the N. end of St. Johnst. extending to Spa-fields.

High-Holborn,-Rose-Alley, 88, a few doors on the R. west from Red-lion-st. leading into Eagle-st.

Rose-Alley, Turnmill-Street, Clerkenwell,-is nearly op. Castle-st. and leads to 8, Red-lion-st.

Rose - Alley, Golden - Lane, St. Luke's,—at 60, about the middle of the E. side, nearly op. Turk's head-court.

Rose-Alley, Bishopsgate-Without,at 34, about four doors on the R. north from New-st.

Rose-Alley, Flower and Dean Street, Spitalfields,—the first on the R. about about seven doors from 200, Brick-lane, leading to Fashion-st.

Rose - Alley, Upper East - Smithfield,—at 16, four or five doors on the L. east from Butcher-row.

Rose-Alley, Bankside, Southwark, the fourth on the L. from Clinkst. or from Bank-end, leading into Maid-lane.

Rose-Court, Long-Acre, —about twelve doors on the R. from St. Martin's lane, leading into Rosestreet.

Rose-Court or Buildings, Cursitor-Street, Chancery-Lane,—at 25, nearly op. Castle-st. from 14, Holborn-hill.

Rose-Court, Turnmill-Street, Clerkenwell,—the first on the L. about ten doors from Clerkenwellgreen.

Rose-Court, Fore-Street, Cripple-gate,—at 100, three doors W. of

Grub-st.

Rose-Court, Bow-Lane, Cheapside, at 51, the first on the L. from 59, Cheapside.

Rose-Court, New-Street, Bishopsgate-Without,—the first on the L. a few yards from 30, Bishopsgateistreet.

Rose-Court, Wheeler-Street, Spitalfields,—at 62, nearly op. Quakerstreet, from 173, Brick-lane.

Rose-Court, Great Tower-Street, at 42, about eight doors on the L. from Tower-hill.

Rose - Court, Blue - Anchor - Yard, Rosemary-Lane,—the sixth on the L. from behind 48, in the said lane.

Rose-Court, Hickman's Folly, Bermondsey,—the first on the R. a few yards from Dock-head, towards Rotherhithe.

Rose's-Gateway, Russell-Street, Bermondsey,—at 8, by the Ship and Ball public-house, the third on the R. from Church-st. towards Dockhead.

Rose-Lane, Wentworth-Street, Spitalfields,—the second coach-turning on the R. from Osborn-st: Whitechapel, extending to Fashion-street.

Rose-Lane, Whitehorse-Street, Ratcliffe,—at 91, by the Commercialroad, the first on the R. from Butcher-row, Ratcliffe-cross.

Rose-Street, Greek-Street, Solio, about six doors on the L. from the S. E. corner of Soho-square,

extending to Crown-st.

Rose-Street, King-Street, Covent-Garden,—at 23, adjoining Newst. and leading to Long-acre.

Rose-Street, Newgate-Street,—at 20, the second on the L. from Cheapside,—extending to Newgate-market.

Rose-Street, Brick-Lane, St. Luke's, at 50, the second on the R. from 113, Old-st. leading to Norman's Buildings.

Rose-Street, Church-Street, Bethnal-Green,—at 44, the fifth on the L.

from 65, Shoreditch.

Rose - Yard, Shoreditch High -Street,—at 223, leading into Plough-yard, Cumberland-st. and the Curtain-road.

Rose and Crown Alley, Whitefriars, is nearly op. Bouverie-st. entering by 62, Fleet-st. and leading towards the Thames.

Rose and Crown-Alley, Rose and Crown-Court, Moorfields,—the first on the R. from the N. E. corner of Moorfields.

Rose and Crown-Court, Moorfields,—at the N. E. corner by

Broker-row.

Rose and Crown-Court, Shoe-Lane, Fleet-Street,—at 26, four doors N. of Stone-cutter-st.

Rose and Crown-Court, Foster-

Lane,

Lane, Cheapside,—about seven doors on the R. from 147, Cheapside.

Rose and Crown-Court, Essex-Street, Whiteehapel,—the first on the L. a few doors from 115, Whitechapel High-st.

Rose and Crown-Court, St. Catherine's Lane,-the fourth on the L. from 49, Upper East-Smithfield, leading to Back-court.

Rose and Crown-Yard, St. John-Street, Clerkenwell,—at 126, about \( \frac{1}{6} \) of a mile on the R. from Smithfield.

Rose and Rainbow-Court, Aldersgate-Street, -about eight doors on the R. from Falcon-st. towards Barbican.

Rosemary-Lane, Tower-Hill,-near the N. E. corner, commencing near 81, in the Minories, and extending to Cable-st. Wellclosesquare.

Rotherhithe-Charity-School, --- on the S. side Rotherhithe church.

Rotherhithe-Stairs, Rotherhithe-St.at 74, about \(\frac{1}{4}\) of a mile W. of the church and 11 mile below London-bridge, opposite Wapping New-stairs.

Rotherhithe-Street, Rotherhithe,—is parallel to the Thames, extending from West-lane, where the numbers begin and end, viz. 1 and 397, to Lower Queen-st. about 17 mile in length.

Rotherhithe-Wall, Bermondsey,is parallel to the Thames, extending from Mill-stairs on the E. side of St. Saviour's dock to West-lane, about ; of a mile in length.

Rotherhithe-Workhouse, Deptford Lower-Road, -about tof a mile on the R. from Paradise-row.

Rotton-Row, Goswell-Street,—at 30, a few doors S. of Old-st. to which it leads.

Round-Court (New), Strand,—at Royal-Academy of Arts, Somerset-

417, op. Buckingham-st. about 1 of a mile on the L. from Charing-

Round-Court (Old), Strand,-436, E. side of the last, leading to 13, Chandos-st.

Round Court, Sharp's Alley, Cow-Cross,—the first on the L. from Cow-cross or from Turnmill-st. Clerkenwell.

Round - Court, Onslow - Street, Clerkenwell,-a few doors on the L. from Mutton-lane.

Round - Court, St. Martin's - le-Grand,—the first on the R. entering by 66, Newgate-st. leading to Mouldmakers-row.

Round-Court, Butlers-Alley, Moor-Lane, -a few yards from the said lane, entering by the fifth on the R. from 86, Fore-st.

Round - Court, Shacklewell - Street, Bethnal-Green,—three doors on the R. from 18, Tyson-st.

Rowcroft's Wharf, Bermondsey or Rotherhithe-Wall, -- on the W. side of Cherry-garden-stairs, about 11 mile below London-bridge and op. Wapping-church.

Rowland's Row, Stepney-Green, part of the W. side, a few doors on the R. from Assembly-row, Mile-end-road.

Rowlandson's Court, Russell-Street, Bermondsey, - the first on the L. from 90, Bermondsey-st. towards Dock-head.

Rowlandson-Place, St. Luke's. Bath-st.

Rowlandson's Row, City-Road. See Peerless-Row.

Roxborough-Place, Oxford-Street. See Harewood-Place.

Royal - Adelphi - Terrace. See Adelphi.

Royal-Court or Royal-Oak-Courts Beak-Street, Golden-Square, — three doors on the R. from 45, Swallow-st.

Nα Place, Place,—the door on the R. under the archway, entering between 151 and 152, in the Strand.

Royal-Antiquarian-Society, Somerset-Place,—the door on the L. under the archway, entering between 151 and 152, in the Strand.

Royal-Court, Horselydown-Lane, at 21, three doors on the L. from

Shad-Thames.

Royal-Exchange, Cornhill,—on the N. side, entrance op. 23, and at the S. E. corner of the Bank of England.

Royal-Exchange Assurance-Office, over the W. side of the Royal-Exchange, and at 37, Pall-mall.

Royal-Hospital-Row, Chelsea,—extends from the Hospital-gate to Grosvenor-row, leading towards Pimlico.

Royal-Infirmary for Diseases in the Eye,—at 4, Nassau-st. Soho.

Royal-Institution,—at 21, Albemarle-st. being that number of doors on the R. from 62, Piccadilly.

Royal-Row, Lambeth Upper Marsh,the last on the L. from the turnpike, Westminster-bridge-road, extending to Carlisle-lane.

Royal - Oak - Court, Broad - Street, Ratcliffe,—at 119, near Cock-

hill.

Royal-Oak-Court, Park-Street, Borough,—a few doors on the R. from the Borough-market, nearly op. Barclay and Perkins's Brewery.

Royal-Oak-Court, Kent-Street, Borough,—-at 279, about thirty doors on the R. from St. George's church.

Royal-Oak-Lane, Maid-Lane, Borough,—the first on the L. from Park-st. or from Clink-st.

Royal-Oak-Tents, Kent-Street, Borough,—at 293, about fourteen doors on the R. from behind St. George's church.

Royal - Oak - Walk, Haberdashers-

Walk, Hoxton,—at 10, the fourth on the R. from Old-street-road, entering by Pitfield-st.

Royal-Oak-Yard, Kent-Street, Borough,—at 284, about twenty doors on the R. from behind St.

George's church.

Royal-Oak-Yard, Bermondsey-St. at 173, about thirteen doors on the L. from the church towards Tooley-st.

Royalty-Theatre, Well-Street, Wellclose-Square, —five doors on the

R. from Cable-st.

Ruddicks - Buildings, Long - Alley, Moorfields,—is op. the W. end of Skinner-st. entering by 120, Bishopsgate-without.

Rumbal's Court, Long-Alley, Moorfields,—the second on the R. a few doors from Crown-st. towards

Moorfields.

Running-Horse-Yard, Piccadilly, at 22, about five doors E. from Park-lane.

Rupert-Street, Haymarket,—at 7, Coventry-st. about fourteen doors on the L. from Piccadilly, leading to Edmonds-court and Princesstreet.

Rupert-Street, Goodman's Fields, the first E. parallel to Lemon-st. extending from 7, Little Ayliffe-

st. to Hooper's square.

Rural-Place, Mile-End-Road,—three or four doors on the L. east of the Old Globe, about 1½ mile from Aldgate.

Russell-Buildings, Wapping-Street,at 72, on the W. side the entrance

to the London-docks.

Russell-Court, Cleveland-Row, St. James's,—three doors on the R. from St. James's st. towards the Stable-yard.

Russell-Court, Drury-Lane,—at 75, about  $\frac{1}{9}$  of a mile on the L. from the New-Church in the Strand, leading to 29, Brydges-st.

Russell-Court, Rosemary-Lane,

behind

behind 50, near 1 of a mile on the R. from Tower-hill.

Russell-Court, Ratcliffe-Highway,at 119, nearly op. Old Gravellane.

Russell-Institution, Great Coram-Street,—the large stone fronted building on the L. a few yards from Wooburn-place, Tavistocksquare.

Russell-Hotel, Covent-Garden,-on the E. side by Russell-st.

Russell-Mews, Howland-Street, Tottenham-Court-Road,—at 37, extending to 42, London-sr.

Russell-Mews, Keppel-Street, Russell-Square,—the first on the L. a few yards from 30, in the said square towards Bedford-square.

Russell-Mews, Cleveland-Row, St. James's,-the N. end of Russell-

court.

Russell-Place, Lisson-Grove, Lisson-Green,—a few small houses in the hollow, nearly op. the White-lead Manufactory.

Russell-Place, Little Coram-Street, Tavistock-Square, about the

middle of the E. side.

Russell-Place, Fitzroy-Square,the S. E. corner, leading into Charlotte-st. and Rathbone-place.

Russell-Place, Bow-Street, Covent-Garden,-at 38, nearly op. the Theatre.

Russell-Square,—about of a mile N. of Bloomsbury-square and 3 of a mile W. of Gray's-inn-lane by Great Guilford-st.

Russell-Street, (Great), Bloomsbury-Square, -at the N. W. corner extending to Tottenham-court-road, where the numbers begin and end,

viz. 1 and 121.

Russell-Street (Little), Bloomsbury,the first S. parallel to part of the last, say from 43 to 65, extending from Bury-st. to Duke-st.

Russell-Street (Little), Drury-Lane,at 61, on the N. side the Theatre, extending to nearly op. Brydgesstreet.

Russell-Street (Great), Covent-Garden,-the continuation of the last described to the E. side of Covent-

garden.

Russell-Street, Bermondsey-Street, at 90, near  $\frac{1}{3}$  of a mile on the L. from op. 64, Tooley-st. extending to Dock-head (late Fivefoot-lane).

Russell-Street (Upper), Bermondsey-Street,—at 201, op. the last de-

scribed.

Russell-Street, Rother hithe or Greenland-Dock,—the continuation of Trinity-st. to the said dock.

Russia-Court, Honey-Lane-Market,on the N. side of Russia-row,

leading into Milk-st.

Russia-Row, Milk-Street, Cheapside, - a few yards on the R. from 116, Cheapside, being the N. side of Honey-lane-market.

Rutland-Court, Glasshouse-Street, Goswell-Street,—the first on the R. a few yards from 108, Gos-

well-st.

Rutland-Place, Upper Thames-St.at 4, on the E. side of Puddledock, about  $\frac{1}{8}$  of a mile below Blackfriars-bridge.

Rutland-Yard, Upper Thames-St.-

op, the last described.

Ryder's Court, Leicester-Square, -at 26, Cranbourne-st. two or three doors on the L. from the N. E. corner of the square leading to Little Newport-st.

Ryder's Court, Little Ryder-Street, St. James's,—at 9, about four doors on the R. from 25, St.

lames's street.

Ryder's Mews, Great Ryder-Street, St. James's,—at 5, on the N. side between Duke st. and Bury-st.

Ryder-Street (Little), St. James's Street,-at 26, about the middle of the E. side, extending to Burystreet.

Ryder-

Ryder-Street (Great), St. James's, - | Salisbury-Crescent, Lock's | Fields, nearly op, the last described, extending from 9, Bury-st. to Dukestreet.

S

CABB'S QUAY, Lower Thames-Street,—op. 75, on the W. side of Bear-quay, near the Customhouse.

Sackville-Street, Piccadilly,-at 48, nearly op. St. James's church, 15 of a mile on the R. from the Haymarket, extending to Vigo-lane.

Sadlers-Hall, Cheapside,—at 143, near Newgate-st.

Sadler's Wells,—about  $\frac{1}{3}$  of a mile on the L. from the N. end of St. John-st. towards Islington.

Saffron-Court, Great Saffron-Hill,at 67, about eight doors on the

L. from Hatton-wall.

Saffron - Hill (Great), Holborn-Bridge,—the continuation of Field-lane, where the numbers begin and end, viz. 1 and 150, extending to Vine-st. and Hatton-

Saffron-Hill (Little), -the continuation of the last described to Rayst, Clerkenwell.

Saffron-Place, Great Saffron-Hill,at 57, four doors S. from Castlestreet.

Saffron-Street, Great Saffron-Hill,is E. parallel to part of it, say from 1.0 to 40, extending from Peter-st. to Lilly-st.

Salem - Chapel, Leading - Street, Shadwell, between Foxes-lane

and Griffin-st.

Salishury-Arms Canal-Warehouse,behind 36, Cow-lane, twelve doors on the L. from Snow-hill.

Salisbury-Court, Fleet-Street,--at 81, the second coach-turning on the L. from Fleet-market, extending to Salisbury-sq.

Walworth,—on the N. side of Salisbury-place or the continuation of Pitt-st. Kent-road.

Salisbury-Lane, Bermondsey or Rotherhithe-wall,-the second on the R. about  $\frac{1}{8}$  of a mile below St.

Saviour's dock.

Salisbury - Mews, Great Quebec-Street, New-Road, Marybone,-at 17, the first on the L. from the New-road.

Salisbury-Place, New-Road, Marybone, -forms part of the S. side, about tof a mile on the R. from the Yorkshire - stingo, towards

Upper Baker-st.

Salisbury-Place- Lock's Fields, Walworth, - forms part of the L. side the road from Rodney-row, Kentroad, towards Park-place, East-

Salisbury - Place, Salisbury - Street, Bermondsey or Rotherhithe-Wall,the second on the L. a few doors

from Jamaica-Row.

Salisbury-Square, Fleet-Street,---a few doors S. from behind 81, Fleet-st. entering by Salisburycourt.

Salisbury-Street, Strand,—at 77, five doors E. of Adam-st. Adelphi, and about \( \frac{1}{2} \) a mile on the L. from

Temple-bar.

Salisbury-Street, Permondsey or Rotherhithe-Wall, -- op. Fountainstairs, about 1 of a mile below St. Saviour's dock, extending to lamaica-row.

Sally's Alley, London-Street, Ratcliffe,-at 44, the first on the R. from Queen-st. towards Rose-

lane.

Salmon's Lane, Ratcliffe,—at the N. end of White-horse-st. on the R. near Stepney - church - yard, extending to the Commercial-road, Limehouse.

Salmon's Place, Salmon's Lane, Limehouse,—nearly op. Farmer's

Row,

Row, about \( \frac{\epsilon}{8} \) of a mile on the L. from the Commercial-road.

Salmon's Row, Salmon's Lane, Limehouse,—at the back of Salmon's Place. See the last article.

Salmon and Ball-Court, Bunhill-Row,—at 94, op. the Burying-ground, leading to Chequer-alley.

Salters - Alms - Houses, Monkwell-Street,—about twelve houses on the E. side, adjoining Hart-st.

Salter's Court, Bow-Lane,—at 14, being that number of houses on the R. from Bow-church, Cheapside.

Salter's Court, Hackney-Road,—
the first on the L. a few doors
from Shoreditch-church.

Salters-Hall-Court, Cannon-Street, at 82, by the church, leading to the said hall, and to 12, St. Swithin's lane.

Salters-Hall. See the last article. Salter's Rents, Hackney-Road,—the second on the L. a few doors from

Shoreditch-church.

Saltpetre - Bank, Rosemary - Lane. See Dock-Street.

Salutation Court, Broad-Street, St. Giles's,—at 42, a few doors on the R. from Monmouth-st. towards Drury-lane.

Salutation-Court, Lower Thames-Street,—at 101, nearly op. Bil-

lingsgate.

Salvadore-House, Bishopsgate-Without,—behind 200, two doors N. of the church.

Samaritan-Society,—held at the London - hospital, Whitechapelroad.

Sambrook-Court, Basinghall-Street, at 25, nearly op. the church.

Sampson's Gardens, Wapping,—the continuation of Globe-st. entering by 60, Wapping-st.

Sampson's Place, Alile-End-Road, nearly op. the Old Globe, and about 1½ mile on the R. from Aldgate.

Samuel-Street, Church-Street, Bethnal-Green,—at 74, about ½ of a mile on the L. from 65, Shoreditch, leading into Gibraltar-walk

Samuel-Street, Booth-Street, Spitalfields,—the continuation of it, entering by 50, Brick-lane, and

extending to Well-st.

Samuel Street, St. George's in the East,—the second W. parallel to part of Cannon-street-road, extending from John-st. to Jamesstreet.

Sand-Court or Yard, Turnmill-St. Clerkenwell,—the first on the R. a few yards from the Sessions-

house.

Sanders's Buildings, Horse-Shoe-Alley, Moorfields,—the third on the L. from Wilson-st. towards Mulberry-court and Long-alley.

Sanders's Court, Great Peter-Street, Westminster,—on the W. side of Perkins's Rents, near the Elephant and Castle.

Sanders's Court, St. John-Street, Clerkenwell,—at the N. end, on the R. nearly op. Benson's Japanmanufactory.

Sanders's Gardens, Kingsland-Road, a few doors on the L. from Shore ditch-church, leading to Hoxton.

Sandford-Row, East - Lane, Walworth,—the third on the R. in South-st. from Apollo-buildings, towards Walworth-common.

Sandy's Row or Street, Widegate-Street, Bishopsgate-Without, about six doors on the R. from Bishopsgate-street, leading to Windsor-st.

Sans-Pareil-Theatre, Strand,—behind 410, nearly op. Adam-st.

Adelphi.

Saracen's-Head-Inn, Snow-Hill,—on the W. sideSt. Sepulchre's church, near the Old-Bailey.

Saracen's-Head-Inn, Friday-Street,about six doors on the R. from 36, Cheapside.

Saracen's-

Saracen's-Head-Inn, Aldgate,—two or three doors on the R. from the pump hear Fenchurch-st.

Saracen's - Head - Yard, Camomile-Street,—at 7, the second on the R. from nearly op. the church, Bishopsgate.

Sarah-Court or Street, New Gravel-Lane, St. George's in the East, at 145, about twelve doors on the R. from Wapping-wall.

Sarah-Street, Bethnal-Green,—the continuation of Nicols-row, entering by 30, Church-st.

Sardinian-Chapel, Duke-Street, Lincoln's-Inn-Fields,—a few yards on the L.from 52, Lincoln's-inn-fields.

Sarn's Alley, Rotherhithe-Street,—at 376, near Rotherhithe-stairs, and about \(\frac{1}{4}\) of a mile W. of the church.

Sash-Court, Wilson-Street, Moorfields,—the first on the R. six doors from the N. side of Moorfields.

Satchwell's Rents, Church-Street, Bethnal-Green,—at 82, on the W. side of Thorold-square, about † of a mile on the L. from 65, Shoreditch.

Savage-Court, Widegate-Street, Bishopsgate,—at 30, about seven doors on the L. from Bishopsgatewithout.

Savage-Gardens, Crutched-Friars, at 21, about ½ of a mile on the R. from 64, Mark-lane, leading to Tower-hill.

Savannah-Place, Essex-Street, Kingsland-Road,—a few doors on the R. from the said road, entering op. the Ironmongers-alms-houses.

Saville- Buildings, Aldgate,—at 17, ten doors E. from the church (late White-Bear-Court).

Saville-Buildings, Stepney, -the continuation of Pleasant-row and Redman's Row to the Green.

Saville-Passage, Saville-Street, Burlington-Gardens,—the N. conti-

nuation of it under the archway to Mill-st, and Conduit-st.

Saville-Place, Lambeth, -theW. conrinuation of Canterbury-place, about  $\frac{1}{8}$  of a mile on the L. from Lambeth-chapel towards the church.

Saville-Place, Mile-End-Road,—
forms part of the S. side near the
Plough, about 2½ miles on the R.
from Aldgate.

Saville-Row, Mile-End-Road, forms part of the S. side, op. the

Bell and Mackerel public-house, near the last described.

Saville-Row, Walworth High-Street or Road,—forms part of the L. side, about \( \frac{1}{4} \) of a mile from the Elephant and Castle.

Saville-Street or Row, Burlington-Gardens,—the first W. parallel to part of Swallow-st. extending from Vigo-lane to New Burlington-st.

St. Saviour's Church-Yard, High-Street, Borough,—entrance at 296, near \( \frac{1}{8} \) of a mile on the R. from London-bridge, leading by the church to the Borough-market.

St. Saviour's Dock, Horselydown, about <sup>1</sup>/<sub>4</sub> of a mile below Londonbridge and nearly op. Hermitagedock.

St. Saviour's - Workhouse, Pepper-Street, Borough,—at the S. end of it, entering by the W. end of Queen-street.

Savory's Wharf, Millbank-Street,
Westminster,—about \( \frac{1}{4} \) of a mile
above the bridge, entrance op.
Wood-street.

Savoy, Strand,—entrance by 121, about the middle of the S. side, nearly op. Exeter-change.

Savoy-Steps, Strand,—at 107, near the last described.

Sawyers - Court, Clement's Lane, Strand, about five doors on the R. from Clare-market.

Sawyer's or Sayer's Buildings, Phonix-Street, Spitalfields,—is between Hope-street and Grey Eagle-

street,

L. from 160. Brick-lane.

Sayer's Buildings, Park-Street, Limehouse-Hole, -the first on the R. from Limehouse - hole towards Limehouse-causeway.

Say's Craftsman Newspaper-Office,at 10, Ave-maria-lane, op. Pater-

noster-row.

Seallop-Court, Great Carter-Lane, Doctors-Commons,—two doors on the L. from Creed-lane, entering

by 14, Ludgate-street.

School for Female Orphans of the Clergy, -- next door to the chapel in Chapel-street, Lisson-green or Paddington.

School for the Indigent Blind, St. George's Fields,—about 🖥 of a mile on the L. from West-square,

towards Lambeth.

School for Licenced Victuallers Friendly-Society, Upper Kennington Lane, -a few doors W. of the Windmill-tavern.

School for Debtors-Children, Newington-Road,—two or three doors on the R. from the King's Bench.

School-House-Court, Nightingale-Lane, East-Smithfield,—at 22, the first on the R. from Burr st. towards Upper East Smithfield.

School-House-Lane, Cock-Hill, Ratcliffe.—the first on the L. from Shadwell High-street, leading to

Brook-street.

School · House - Passage, Upper -Thames-Street,--at 184, three doors W. of Queen-st. Cheap ide.

School - House - Yard, Ayle bury -Street, Clerkenwell,—about fourteen doors on the R. from St. Johnst. leading to the Church-yard.

School-House-Yard, Ironmonger-Row, St. Luke's,—op. the E. side of the church, seven doors on the

R. from 97, Old-st.

Sclater-Street, Brick-Lane, Bethnal-Green or Spitalfields,-at 154, the third on the R. from Church-st.

street, being a few doors on the | Scooner's Alley, Wapping-Wall,at 28, two or three doors E. of Star-street.

Scotch-Court, Cross-Lane, Parker's Lane, Lincoln's-Inn-Fields,—the first on the R. towards Holborn. and op. King-st. Drury-lane.

Scotland-Yard (Great), Charing-Cross or Whitehall,—is op. the Admiralty, and about thirty-five doors on the L. from the Strand, towards Westminster-bridge.

Scotland-Yard (Middle), Whitehall,two doors S. from the last described. leading on the R. to Little Scot-

land-yard.

Scatland-Yard (Little). See the last

article.

Scott's Wharf, Mill-Street, Dock-Head,—a few doors on the L. from Dock-head, towards the Thames.

Scott's Yard, Bu h-Lane, Cannon-Street,—about eight doors on the

R. from 22, Cannon-st.

Scott's Yard, Whitecross-Street, St. Luke's,—at 176, about the middle of the W. side, leading to Bear and Ragged-staff court.

Scotten's Gardens, Duke-Street, St. George's Fields,—about the middle of the E. side, between Webberst. and Westminster-bridge-road.

Seabrook-Place, White-Lion-Street. Pentonville,-the second on the L. a few doors from High-st. Islington.

Sea-Coal-Company's-Office, -at 29. New-Bridge-st. Blackfriars, three doors from Earl-st.

Sea-Coal-Lane, Fleet-Lane,—about twelve doors on the L. from Fleetmarket, leading to Snow-hill.

Seal-Office. Somerset-Place.—the third door on the L. from the archway, entering between 151 and 152, Strand.

Seal-Office, Middle Temple-Lane. Fleet-Street,-a few yards on the R. from 5, Fleet-st, near Temple-bar. SecondariesSecondaries-Office, - at 28, Colemanst. about sixteen doors on the L. from Lethbury.

Secretary of Bankrupts-Office,--at the bottom of Quality-court, from

47. Chancery-lane,

Secretary of State's Office, Home Department,-the first door on the L. in the small square at the W. end of Downing-street, from Whitehall.

Secretary of State's Office, Foreign Department, Whitehall, -the third house on the R. from the Horse Guards, towards Westminster.

Secretary of State's Office, War-Department,—the door facing the

W. end of Downing-st.

Seething-Lane, Great Tower-Street,at 56, being the first E. parallel to part of Mark-lane, it extends to 33, Crutched-friars.

Selby's Mews, Berkeley - Street, Portman-Square,——a few yards on the R. from the N. W. corner of the said square.

Selector Newspaper-Office, -at 10, Ave-maria-la. op. Paternoster-row.

St. Sepulchre's Charity-School, Ball-Court, Giltspur-Street,-entrance by 11, nearly op. the church.

St. Sepulchre's Church, Snow-Hill,on the N. side, at the corner of

Giltspur-street.

St. Sepulchre's Workhouse, Street,—a few yards on the R. from 88, West-Smithfield.

Serjeant-Inn, Fleet-Street,—at 50, being that number of houses on the R. from Temple-bar.

Serjeants-Inn, Chancery-Lane, -four doors on the R, from 192, Flectst. near Temple-bar.

Serie-Street, Lincoln's-Inn-Fields,at the S. E. corner, extending to 50, Carey-st. Chancery-lane.

Sermon-Lane, Doctors-Commons,the first on the R. in Little Carterlane, E. from Paul's chain, St. Paul's church-yard.

Sessions-House, Old-Bailey, --- ob. .52, about the middle of the E. side.

Sessions-House, Clerkenwell-Green,the large building in the centre of the W. side.

Sessions-House, Borough, -- at the Town-Hall, St. Margaret's hill.

Sessions-House, Horsemonger-Lane. on the W. side the County-Gaol.

Seven Dials, St. Giles's, - the point where seven streets all meet, viz. at the S. end of Great St. Andrew-st. from Broad-st. and the N. end of Little-st. St. Andrew's st. from St. Martin's lane.

Seven Houses, Deptford - Lower -Road,—forms part of the R. side. about 4 of a mile from China-hall. towards the Half-way-house.

Seven-Islands, Mill-Pond, Bermondsey or Rotherhithe, -- a number of small houses on the E. side, from Mill-pond-bridge towards the Blue-anchor.

Seven-Star-Alley, Ratcliffe-Highway,-at 81, sixteen doors on the R. below Old Gravel-lane.

Seven-Star-Court, Whitecross-Street. St. Luke's,—at 192, three doors S. of Playhouse-yard.

Seven - Star - Court, Nightingale -Lane, East - Smithfield,——at 30, the third on the L. from Burr-street, towards Upper East-Smithfield.

Seven-Star-Court, Rosemary-Lane,at 22, about  $\frac{1}{n}$  of a mile on the

R. from the Minories.

Seven - Steps - Alley. Rotherhithe-Street,—at 360, about 4 of a mile W. of the church, leading to Paradise-street.

Seward-Street, Goswell-Street. Steward-street.

Seymour - Court; Church - Way, Sommers-Town, a few vards behind 1, Sommers-place West, new - road; entrance under the gateway.

Seymour-

Seymour-Court, Chandos-Street, Covent-Garden,—at 27, about nine doors on the R. from 27, St. Martin's-lane.

Seymour - Mews, Seymour - Street, Portman-Square,—two or three doors on the L. from the S. E. corner of the square, extending to Berkeley-st.

Seymour-Place, Curzon-Street, Mayfair,—at the W. end, nearly op.

South Audley-st.

Seymour-Place, Lock's Fields, Walworth,—about  $\frac{1}{8}$  of a mile on the L. from Walworth High-st. or road, along York-st. and op. the Rev. Geo. Clayton's chapel.

Seymour-Street, Portman-Square, at the S. E. corner, leading into Edward-st. and Wigmore st. Ca-

vendish-square.

Seymour-Street (Upper), Portman-Square,—at the S. W. corner, op. the lat, extending to 12, in the Edgware-road.

Shacklewell - Street, Tysom - Street, Bethnal-Green,—about ten doors on the R. from 51, Church-st. or

from op. Brick-lane.

Shad- Thames, Horselydown,—the last on the R. in Potter's fields, from the E. end of Tooley-st. extending to Dock head.

Shadwell - Dock. See the next

article.

Shadwell-Dock-Stairs, Lower Shadwell,—near the E end of Wapping-wall and op. Griffin-st. from Shadwell-market.

Shadwell High-Street,—the E. continuation of Rateliffe - highway, where the numbers begin and end, viz. 1 and 245, extending from Blue gate fields to Cock-hill.

Shadwell-Market,—on the S. side of Shadwell High-st. entering by 66, about ten doors on the R. be-

low the church.

Shadwell (Middle),—the first S. parallel to part of Shadwell High-st.

say from 76 to 87, extending from Pope's hill to Broad-bridge.

Shadwell (Little),—the E. continuation of Lower Shadwell to Bell-

wharf.

Shadwell (Lower),—the continuation of Wapping-wall by the side of the Thames, extending from Shadwell-dock to the last described,

Shadwell (Upper). See Shadwell

High-Street.

Shadwell Water-Works,—at the Send of Pope's hill on the L. entering by 75, Shadwell Highstreet.

Shadwell-Workhouse,—about the middle of the W. side of Unionst. entering by 227, Shadwell

High-st.

Shafts or Shaftsbury-Square or Court, York-Street, Westminster,—between Horse - shoe - alley and Smith's Rents.

Shaftsbury-Piace, Aldersgate-St.—at 31, fifteen doors from Falcon-st.

towards Jewin-st.

Shaftsbury - Chapel, Aldersgate-St. See the last arricle.

Shakespear's Walk, Shadweli,—at 48, Shadwell High-st. under the archway, leading to Star-st. and 24, Wapping-wall.

Shard's Row, New - Road, St. George's in the East. See St.

George's Place.

Sharp's Alley, West-Street, West-Smithfield,—a few doors on the R. from the N. W. corner of Smithfield market.

Sharp's Buildings, Ro emary-Lane,forms part of the S. side, near

Little Tower-hill.

Sharp's Court, Leadenhall-Street, at 132, nearly op. the India-

Sharp's Court, Little Trinity-Lane, at 14, three doors on the L. from 199, Upper Thames-st.

Shaw's Court, Charles-Street, Drury-O o Lane, Lane,—the first on the L. ten doors from 174, Drury-lane.

Shaw's Court, New-Court or Alley, Borough,—at the S. end of it, entering by 155, Borough Highst. near St. George's church.

Shearwood-Place, Turville-Street, Bethnal-Green,—the second on the R. from 38, Church-st. leading from Christopher-st. to Mountstreet.

Sheen's Court, Holborn-Hill,—at 90, about twelve doors on the R.

from Fleet-market.

Sheffield-Street, Clare-Market,—the N. W. side of the said market, extending from Vere-st. to Portsmouth-st.

Shepherd's Alley, Upper Thames-Street,—at 64, about ½ of a mile on the L. from London-bridge, and nearly op. Garlick-hill.

Shepherd's Court, King's-Head-Court, Shoe-Lane,—three doors on the L. from 98, Shoe-lane.

Shepherd's Court, Upper Brook-Street, Grosvenor-Square,—eight doors on the R. from the N. W. corner of the said square.

Shepherd's Court, Old Nicol-Street, Bethnal-Green,—the first on the L. from Cock-lane near Shoreditch

Shepherd's Market, Mayfair,—at the N. end of White-horse-st. from Piccadilly, and behind 38, Curzon-st.

Shepherd's Row, Bethnal - Green-Road,—forms part of the S. side op. Wilmot-square, about  $\frac{2}{3}$  of a mile on the R. from 65, Shoreditch.

Shepherd's Square, Curzon-Street, Mayfair,—at 38, about seven doors W. from Halfmoon-st.

Shepherd-Street, Shepherd's Market, extends from the S. side of it to Hertford-st.

Shepherd-Street, Oxford Street,—at 310, three doors E. of New Bond-

st. and near \( \frac{3}{4} \) of a mile on the \( \frac{1}{2} \) from St. Giles's.

Shepherd and Flock-Court, White's Alley, Coleman - Street,—the fourth on the L. from 61, Coleman-st.

Shepherd and Shepherdess - Walk, City - Road,—on the E. side St. Luke's workhouse, about ½ a mile on the R. from Finsbury-square.

Sherborne-Lane, Lombard-Street, behind St. Mary Woolnoth's church, entering by 10, Lombardst. and leading to Abehurch-yard and Cannon-st.

Sheriffs-Court, Guildhall,—entrance by the first door on the R. in the

hall from King-st.

Sheriff of Middlesex-Office, Tooks-Court, Chancery-Lane,—the third house on the L. from 14, Castlest. Holborn.

Sheriff of Middlesex-Commissioners-Office, Bedford-Street,—at 15, op. Bedford-row.

Sheriffs - Office, Giltspur - Street-Compter,—a few yards on the R. from Newgate-st.

Sherrard-Street, Golden-Square, the first on the R. in Titchbornst. from the Haymarket, leading to the said square.

Ship-Alley, Wellclose-Square,—at the S. E. corner, extending to

Ratcliffe-highway.

Ship - Court, York - Street, Westminster,—the first on the L. about twenty doors from James-st. towards Queen-square.

Ship Court, Old-Bailey,—at 66, four or five doors on the L. from

Ludgate-hill.

Ship-Court, Green-Bank, Tooley-Street,—entrance by the first on the R. from 81, Tooley-st.

Ship-Coach-Office, Charing-Cross,-

at 46, a few doors on the R. to- | Shire-Lane (Little), Temple-Bar, wards the Horse-guards.

Ship-Inn, High-Street, Borough,at 30, that number of houses on the L. from London-bridge.

Ship-Street, Prussian-Island, Wapping,-the second on the R. from 188, Wapping-street, near New-Crane.

Ship-Yard, Strand or Pickett-Street,about six doors on the R. west from Temple-bar, leading to New-court and Carey-st.

Ship-Yard, Wardour-Street, Soho,at 37, about that number of houses on the L. from 382, Oxford-st.

Ship-Yard, Redeross-Street, Cripplegate, -at 38, nearly op. Jewin-st. Ship-Yard, Bishopsgate-Street-With-

out,-at 118, on the N. side of Skinner-st. about  $\frac{1}{4}$  of a mile on the L. from the church.

Ship-Yard, Minories,—at 32, being that number of houses on the L.

from Aldgate.

Ship-Yard, Green-Bank, Tooley-Street,—a few yards on the R.

from 81, Tooley-st.

Ship-Yard, High-Street, Borough,at 33, being that number of houses on the L. from Londonbridge.

Ship and Mermaid-Row, Snow's Fields, Bermondsey,—the fifth on the L. from 237, Bermondsey-st.

Ship and Sun-Court, East-Street or Lane, Walworth,—a few yards on the L. from Walworth High-st. or road.

Ship-Tavern-Passage, Gracechurch-Street,—at 76, about eight doors on the R. from Fenchurch-street, leading to Leadenhall-market.

Ship-Tavern-Wharf, Broad-Street, Ratcliffe,—on the W. side of Ratcliffe-cross-stairs, about miles below London-bridge.

Shire-Lane (Great), Fleet-Street or Temple-Bar,—on the E. side of Temple - bar, extending Carey-st. Chancery-lane.

about fifteen doors on the L. in the last, from Fleet-st. leading to Old Boswell-court.

Shire-Lane, Chelsea,-extends from behind the Bun-house towards

Sloane-st.

Shirley's Court or Yard, Old Montague-Street, Whitechapel,—the second on the R. from Osbornstreet.

Shoe-Lane, Fleet-Street,—at 130, about twenty-four doors on the R. from Fleet-market, extending to Holborn-hill by St. Andrew's church.

Shoemakers-Row, Blackfriars,-about ten doors on the R. in Creed-lane from 15, Ludgate-st. near St.

Paul's-church-yard.

Shoreditch High-Street, --- the N. continuation of Bishopsgate-st. extending from Norton-falgate (where the numbers begin and end, viz. 1 and 249) to the church.

Short's Buildings, St. James's Place, Clerkenwell,—the second on the L. from Aylesbury-st. leading to

Clerkenwell-close.

Short's Court, Wentworth - Street, Spitalfields,—a few doors on the L. from Petticoat-lane, leading into Cox's-square.

Short-Cut, Hickman's Folly, Dock-Head,-the second on the R. from Dock-head, leading by the Halfpenny-hatch towards the Neck-

Short's Gardens, Drury-Lane, -- at 15, being that number of houses on the R. from Broad-st. Giles's, it leads to Queen-st. and the Seven-dials.

Short - Street, Cumberland - Street, Shoreditch,—the first on the L. a few yards from the Curtainroad.

Short-Street, Pavement, Moorfields,at 15, about the middle of the W. side,

Short - Street, Tower - Street, St. George's Fields,—at 5, the first on the L. from nearly op. the Asylum.

Short's Yard, Broad-Street, Lambeth,—a few doors on the R. from the Thames, and op. High-

street.

Throgmorton-Shorter's Court, Street,—a few yards on the R. from the N. E. corner of the Bank

of England.

Shorter's Rents, White's Yard, Rosemary-Lane,-the third on the L. a few doors from 48, Rosemary-

Shorter-Street, Wellclose-Square,about the middle of the N. side,

leading to 26, Cable-st.

Shoulder of Mutton - Alley, Fore-Street, Limehouse,—at 52, a few doors on the L. below the Drawbridge.

Shouldham - Street, Queen-Street, Edgware-Road,—the fourth on the L. from 61, Edgware-Road,

extending to John-st.

Shovel-Alley, Great Garden-Street, St. Catherine's,—about the middle of the N. side, viz. between St. Catherine's lane and Butcher-row.

Shovel-Court, Wood-Street, Cheapside,—at 120, about twelve doors on the L. from 123, Cheapside.

Shrewsbury - Court, Whitecross-St. St. Luke's,—at 192, about thirty doors on the L. north from Chiswell-st.

Shropshire - Court, Pancras - Street, Tottenham-Court-Road,-at the E. end of it, adjoining Upper Thornhaugh-st.

Shuter-Court, Basinghall-Street, -at 42, about ten doors on the L.

from London-wall.

Sick and Wounded-Office, -at the Transport - office, Dorset - square, Cannon-row, Westminster.

side, leading into Little Moor- | Sidmouth-Place, Gray's-Inn-Lane,forms part of the W. side, nearly op. Acton-st. 3 of a mile on the L. from Middle-row, Holborn.

> Sidmouth-Street, Gray's-Inn-Lane,at the S. end of the last described.

Sidney's Alley, Leicester-Square,at the N. W. corner, leading into Coventry-st.

Sidney's Place, Sidney-Street, City-

Road,—a few doors on the L.

from the City-road.

Sidney-Street, City-Road,—the first on the R. from the Angel-Inn, Islington, it extends to Goswellstreet-road, nearly op. Rawstonestreet.

Signet-Office, Somerset-Place,—the third door on the L. from the archway, entering between 151

and 152, Strand.

Silk-Street, Grub-Street, Cripplegate,-about the middle of the W.

side by the City-chapel.

Silver-Court, Silver-Street, Mile-End New-Town, -about the middle of the W. side, viz. between Pleasant-row and Well-st.

Silver-Court, Silver-Street, Golden-Square,—at 3, op. Great Pulteney-

street,

Silver-Street, Golden-Square, --- the continuation of Beak-st. (entering by 45, Swallow-st.) to Little Windmill-st.

Silver-Street, Bloomsbury,—at 19, Southampton-st. about six doors on the L. from 127, High-

Holborn.

Silver-Street Mews, Bloomsbury,about the middle of the S. side of Silver-st.

Silver-Street, Fleet-Street,-behind 62, bearing to the R. and leading into Lombard-st.

Silver-Street, Wood-Street, Cheapside,—at 82, about to of a mile on the L. from 122, Cheapside, leading to Falcon-square.

Silver - Street, Bridgewater - Square,

Barbican,

Barbican,—the arst on the R. in Charles-st. entering by the S. E.

corner of the square.

Silver-Street, Mile-End New-Town,the second on the R. from 62, Brick-lane, along Pelham-st. and Pleasant-row.

Silver - Street, King - Street, St. George's in the East,—the first on the L. from 18, Old Gravel-lane,

near Wapping.

Silver-Street, Loman's Poud, Borough,—the second on the L. from Gravel-lane, extending to

Orange-st.

Silver - Street, Canterbury - Square, Tooley-Street,—at the back of the W. side of it, and near the bottom of Glean-alley, from 218, Tooley-st.

Silver-Street, Rotherhithe,—the first on the R. in Lower Queen-st. be-

low Cuckold's Point.

Silver-Street, Clerkenwell,—the N. end of Turnmill-st. near the Sessions-house.

Simpson's Buildings, Birdcage-Walk, Bethnal - Green,—a few small houses on the S. side, near the Nag's head, Hackney-road.

Simon's Buildings, Old Pye-Street, Westminster,—at 55, the first on the R. from Duck-lane.

Simonds - Street. See Symonds-Street.

Sion-Chapel. See Sion-Square.

Sion's Court, Bermondsey-Street, at 120, three doors on the R. from the church towards Tooleystreet.

Sion - College - Gardens, Aldermanbury,-at 44, four doors on the R.

from London-wall.

Sion-Place, East Lane, Walworth,—
forms part of the N. side, about
to of a mile on the R. from
the Kent-road.

Sion-Square, Mile-End Old-Town, entrance about ten doors on the L. in Union-st, from 281, Whitechapel-road.

Sister's Close, Green-Church-Yard, St. Catherine's,—the houses immediately behind St. Catherine's st. and on the S. side the Churchyard.

Six Clerks-Office, Chancery-Lane, at 62, about six doors on the R.

from 310. Holborn.

Six Garden - Court, Paul's Alley, Redcross-Street, Cripplegate,—a few doors on the L. from 62, Aldersgate-st. entering by Harecourt.

Size-Lane, Pancras - Lane, Cheapside,—eight doors on the L. from 83, Queen-st. extending to Budge-

row and Watling-st.

Skinners Alms-Houses, Mile-End-Road,—eight or ten doors on the L. below the turnpike.

Skinners-Hall, Dowgate-Hill,—op. 32, about six doors on the R. from

Walbrook.

Skinner's Place, Weston - Street, Sommers-Town,—the first on the L. from behind 17, Weston-place, op. the Small-pox-hospital, it leads to Skinner-st.

Skinners-Place, Leadenhall-Market, forms part of the E. side, facing the passage from 81, Gracechurch-

street.

Skinner's Row, Skinner-Street, Sommers-Town,—entrance by the first on the R. from the New-road.

Skinner-Street, Sommers-Town,—
the first on the R. in the Newroad, about & of a mile from the
turnpike, Battle-bridge, it extends
from Judd's Place to near the Brill.

Skinner-Street, Snow Hill,——the continuation of Holborn from Fleet-market to St. Sepulchre's ehurch and the Old-Bailey.

Skinner-Street, Bishopsgate-Street-Without,—at 120, about twentyfour doors N. from Sun-st. extending to Long-alley.

Slade's

Slade's Buildings, Bishopsgate-With- | Smart's Court, Cartwright-Street, out,—on the N. side of Smith's Buildings and Lamb-court, entering by 68, Sun-st.

Slade's Court, Red-Cross-Street, Borough, -at 54, the second on the L. about twelve doors from Unionst. towards the Mint.

Slater-Court, Blue-Anchor-Yard, Rosemary-Lane,-the fourth on the L. from 48, Rosemary-lane.

Slater or Slaughter-Street, Bethnal-

See Sclater-st. Green.

Sleep's Alley, St. John-Street, Clerkenwell, at 106, by Benson's japan manufactory, near 1/2 a mile on the L. from Smithfield.

Sloane Square, Chelsea,—the space between Sloane-st. and Lower-Sloane-st. through which passes

the King's road.

Sloane-Street, Chelsea, or Knightsbridge,—the first on the L. about of a mile from Hyde-park-corner, here the numbers begin and end, it extends to Sloane-square, (where there is 145) about \( \frac{3}{6} \) of a mile in length.

Sloane-Street (Lower), Chelsea,—is op. the last, extending from Sloane-

square, to Turks-Row.

Sloane-Street (Little), Chelsea,—the continuation of the last, extending from Turks-Row to Royal Hospital-row.

Sloane - Terrace, Sloane - Square, Chelsea,—is parallel to part of the N. side, extending from op. 134,

Sloane-st. to George-st.

Sly-Corner, Charlotte-Mews, Charlotte-Street, Portland-Place,-behind the L. corner, entering by 71, Charlotte-st.

Small-Pox-Hospital, Battle-Bridge, Sommers-Town, -- is facing the N. end of Gray's-inn-lane, about a mile from Middle-row. Holborn.

Smart's Buildings, High Holborn,at 181, about seventeen doors on the R. from Drury lane.

Rosemary-Lane,—two doors on the L. from 32, in the said lane.

Smart's Gardens, Bethnal-Green,a group of small houses at the S. end of Wilmot-st. extending towards Dog-row.

Smart's Quay, Lower Thames -Street, --- entrance by 21, on the

E. side of Billingsgate.

Smith's Alley, Ropemakers-Fields, Limehouse, -at 60, about the

middle of the N. side.

Smith's Buildings, Gray's-Inn-Lane,forms part of the E. side, between Constitution row and White-hartrow, near Battle-bridge.

Smith's Buildings, Chequer-Alley, Bunhill-Row, about the middle of the N. side, between 99, Bunhill-row, and 109, Whitecross-st.

Smith's Buildings, Lamb-Alley, Bishopsgate-Without, --- on the N. side of Lamb-court, entering by 68, Sun-st.

Buildings, Leadenhall -Street,—behind 74, by Aldgate-

pump.

Smith's Buildings, Long-Lane, Bermondsey, -- on the E. side of Miles's Rents, entrance a doors on the L. from Bermondseychurch-yard.

Smith's Court, Great Windmill-Street, Haymarket,—at 31, five doors S. of 52, Brewer-st.

Smith's Court, Holborn-Hill,-at 93, op. St. Andrew's church.

Smith's Court, Brackley-Street, Cripplegate,—the second on the R. from Golden-lane, towards Bridgewater-gardens.

Smith's Court, Whitechapel-Road,at 65, about \( \frac{1}{6} \) of a mile on the

I., east of the church.

Smith's Court, Lower Chapman-Street, St. George's in the East, the fifth on the L. from Cannonst. road, near Mary-st. and Annstreet.

Smith's

Smith's Place, Skinner-Street, Sommers-Town,-the first on the R.

from Judd's Place.

Smith's Place, Gray's - Inn - Lane, Battle - Bridge,—behind Smith's buildings, leading to Field's buildings.

Smith's Place, Wapping-Street,—at 65, between Globe-st, and the entrance to the London-docks.

Smith's Place, Salmon-Lane, Limehouse,—about  $\frac{1}{8}$  of a mile on the L. from the Commercial-road, and nearly op. Farmer's Row.

Smith's Place, Gibraltar-Row, St. George's Fields, --- op. 12, the second on the R. from Prospectplace, near the Elephant and Castle.

Smith's Rents, York-Street, Westminster,—the fourth on the L. from Queen-square, and nearly

op. Ship-court.

Smith's Rents, St. John - Street, Clerkenwell,—at 140, three doors S. of Mitre-court, and about  $\frac{1}{6}$  of a mile on the R. from West-Smithfield.

Smith's Rents, Angel-Square, shopsgate-Without,-the first on the L. from 137, Bishopsgate-st.

Smith's Rents, Bankside, Southwark,-the third on the L. from Bank-end, about four doors W. of Horse-shoe-alley.

Smith's Rents, Union-Street, St. George's Fields,—the last on the R. from the London-road, towards West-square.

Smith's Rents, Bermondsey-Street,at 158, nearly op. the Church.

Westminster,---the Smith-Square, houses which surround St. John's church, entrance by 52, Millbank-street.

Smith-Street (Great), King's Road, Chelsea,—about i of a mile on the L. from Sloane-square, or is the continuation of Durham - place, from the W. side the Hospital.

Smith-Street (Little), Chelsea,—the

first on the L. in the last from the King's Road.

Smith-Street Great, Westminster,the S. continuation of Dean-st. near the Abbey, to Great Peter-st. Smith-Street (Little,) Westminster,-

the first on the L. from Dean-st.

extending to Bowling-st.

Smith-Street, Northampton-Square. Clerkenwell,—at the S. corner. intersecting Perceval-st. and extending to King-st.

Smith-Street (Upper), Northampton-Square, Clerkenwell, - op. the last, intersecting Spencer-st. and ex-

tending to Wynyatt st.

Smith's Ways, Rotherhithe or Bermondsey-Wall,—on the E. side of Mill-stairs and St. Saviour's dock.

Smith's Ways, Wapping,—on the E. side the Dundee-wharf, about I of a mile below Hermitage-

bridge.

Smith's Wharf, Rotherhithe-Wall,between East - Lane - stairs and Fountain-stairs, nearly op. Palmer's Rope-walk.

Smithfield-Bars, West-Smithfield, at 76, N. side, being the entrance

to St. John-st.

Smithfield-Market, or West-Smithfield,-at the N. end of Giltspurst. from Newgate-street, or from Snow-hill, the numbers begin and end at Cow-lane, viz. 1 and 93.

Smithfield (Upper East), Little Tower-Hill,—extends from the E. side of Tower-hill, to Parsons-street,

Ratcliffe-highway.

Smithfield (Lower East), --- the continuation of Butcher-row to the Hermitage-bridge.

Smock - Alley, Spitalfields. See

Artillery-Place.

Snead's Court, Engine-Street, Piccadilly,-the N. end of it, leading to Brick-st. and Park-lane.

Snow's Fields, Bermondsey,—the continuation of King-st. entering by 109, High-st. Eurough, extending tending to 238, Bermondsey-st. Snow-Hill, Holborn-Bridge,—on the N. side of Skinner-st. extending from Fleet-market to St. Sepulchre's church, near Newgate.

Snow's Rents, York-Street, Westminster,—is nearly op. Queen-

square.

Society for the Encouragement of Arts, John-Street, Adelphi,—at 12, three doors on the R. from Adam-street, entering by 73, in the Strand.

Society for the Suppression of Vice, at 31, Essex-st. about twenty doors on the L. from 210, Strand.

Society for the Relief of Persons imprisoned for Small Debts,——seven doors on the R. in Cravenst. from 10, in the Strand.

Society for the Encouragement of Servants,—at 10, Pall-Mall, a few yards on the R. from the

Haymarket.

Socrates - Place, New-Inn-Street, Shoreditch,—about eight doors on the R. from 20, New-inn-yard.

Soll's Row, Hampstead-Road, forms part of the W. side, extending from Charles-st. near Tottenham - court - road to Frederick's place.

Somerset-Buildings, Hackney-Road, the first on the L. in Crabtree-row, from the said road, near Shore-

ditch-church.

Somerset - Court, Little Somerset-Street, Aldgate,—a few yards on the R. from 22, Somerset-street, near Mansel-st.

Somerset-Heuse or Place, Strand, entrance between 151 and 152, about \( \frac{1}{4} \) of a mile on the L. from

Temple-bar.

Somerset - Place, Providence - Row, Finsbury-Square,—the second on the R. from the City-road, towards Paul-street.

Somerset-Place, Kennington-Comnion,—a few yards on the R. from the Horns-tavern, towards Clapham.

Somerset-Street, Duke-Street, Manchester-Square,—at 42, five doors on the L. from 174, Oxford-st. extending to Orchard-st.

Somerset-Street, Aldgate or Whitechapel,—the first on the R. east from the Minories, extending to

Mansel-st.

Somerset-Street Little, Aldgate,—at 22, in the last described, about six doors on the L. from Mauselstreet.

Sommer's Place East, Sommers-Town,—on the R. side the Newroad, about \( \frac{1}{4} \) of a mile from Battle-bridge, extending from Willsted-st. to Chalton-st.

Sommer's Place West, Sommers-Town,—the W. continuation of

the last described.

Sommers - Stairs, Lower Thames-Street,—a few doors on the R. below London-btidge, on the W. side Billingsgate.

Sope-Yard, Park-Street, Borough,about four doors on the L. from

the Borough-market.

Sophia - Place, Duke - Street, St. George's Fields,—the first on the L. from Webber-row, towards the Obelisk.

Sots - Hole, Archer - Street, Great Windmill-Street, Haymarket, a dark narrow passage at the E. end of it, leading into Rupert-st.

South-Crescent, Tottenham-court-

road. See Crescent.

South-Lambeth, —on the S. side of Vauxhall-turnpike, on the L. extending towards Stockwell-common.

South London Water-Works. See

Lambeth.

South-Mews, South-Street, Manchester-Square,——at 17, three doors on the L. from 8, Manchester-street.

South-Molton-Lane, Oxford-Street,-

13

is parallel to or behind the W. side of South-Molton-st.

South - Molton - Street, Oxford -Street,—at 294, near ½ a mile on the R. from Tyburn-turnpike, extending to 6, Brook-st.

South - Place, Moorfields, ----forms part of the N. side, adjoining

South-street.

South-Place, Kennington-Cross, forms part of the R. side of Upper Kennington-lane, nearly op. the Windmill-tavern.

South-Place, or Row, Kennington-Common, - the houses which form the N. side of the said Common.

South-Row, New-Road, Sommers-Town,—is op. Sommers-pl. West, near the road which leads to l Tavistock-sq.

South-Sea-Chambers, Threadneedle-Street,—at 41, three doors on the R. from the South-Sea-House.

South - Sea - Court, Lombard - Street, Mint, Borough,—on the W. side of it, or on the E. side of Little Guildford-street, entering by 75, Queen-street.

South-Sea-Court, Maze, Borough,at 14, about that number of doors on the L. from 95, Tooley-

South - Sea - House, Threadneedle-Street, --- is op. the church, and adjoins 115, Bishopsgate-street; there is another entrance at 18, Old Broad-street.

South-Sea-House (Old)—at 19, Old Broad-st. nearly op. the church.

South-Street, King's-Road, Chelsea,the first on the R. a few doors from Sloane-sq. towards Batterseabridge.

South-Street, Manchester-Square, the second on the R. in Manchester-st. from the N. side the square, extending to High-st. op. Marybone-lane.

South-Street, South Audley-Street, Grosvenor-square,—intersects it at 17, about 1 of a mile from Curzon-st. and leads into Park-lane.

South - Street, Finsbury, or Moorfields, -on the N. side of Moorfields, being parallel to and between part of Finsbury-place and Wilson-street.

South-Street, Spitalfields-Market,-the first on the R. in Paternoster-

row from the church.

South-Street, Lambeth, -- is nearly op. the Three Stags, about 1 a mile on the R. from Westminsterbridge.

South - Street, West - Square, St. George's Fields,—about the middle of the S. side, extending

to Brook-street.

South-Street, East-Lane, Walworth, about the middle of the S. side, extending from 1, Apollo-buildings, to Walworth-common.

Southampton-Buildings. Holborn,at 318, on the W. side of Middlerow, it leads to 53, Chancery-lane. Southampton - Court, Southampton-

Buildings, Holborn,—three doors on the R. in the last from Holborn.

Southampton - Court, Southampton-Row, Bloomsbury,—ten doors on the R. from Upper King-street,

Holborn, leading into Queen-sq. Southampton-Court, or Row, Tottenham - Court - Road, --- at 140, nearly op. Warren-st. and three or four doors from the New-road.

Southampton - Mews, Southampton-Place, New - Road, Tottenham-Court,-—is on the N. side of the

said place.

Southampton - Mews, Southampton-Row, Bloomsbury, is op. 10, being a few doors on the L. from

Upper King-st. Holborn.

Southampton - Place, New - Road, Tottenham-Court,-forms part of the N. side, by the turnpike, about 1 of a mile E. of Tottenham-court-road.

Рρ SouthamptonSouthampton-Row, Edgware-Road,at 83, op. Winchester - row, near I a mile on the R. from Tyburnturnpike.

Southampton-Row, Bloomsbury,the continuation of Upper Kingst. (entering by 120, High-Holborn) to Russell square.

Southampton - Street, Strand, ---357, near the middle of the N. side, extending to Covent-Gar-

Southampton-St. High-Holborn,at 126, about 3 of a mile on the R. from Fleet-market, extending to Bloomsbury-square.

Pentonville Southampton - Street, High-Street or Road,-the second on the R. from the chapel towards

Battle-bridge.

Spa - Fields, Clerkenwell, -about 1 of a mile N. of Clerkenwellgreen, lying between St. Johnstreet-road and Cold-bath-fields.

Spa - Fields - Chapel, Brayne's Row, Clerkenwell,—about twelve doors E. from the turnpike by the House of Correction towards St. Johnstreet-road.

Spa-Place, Spa-Fields, Clerkenwell,part of Brayne's Row, say from the turnpike to Wood-st.

Spa-Road, Bermondsey. See Grange-Road.

Spa-Road-Passage, Bermondsey,the first on the left E. from the Spa, leading to Pittman's-pl. and 13, Printers place.

Span's Buildings, St. Pancras, -near Red-lion-passage, being the continuation of Vernon's Buildings

towards the church.

Span's Place, Brill-Place, Sommers-Town,-part of the said place. entrance on the W. side the Brill public-house.

Spani-h-Place, Manchester-Square,at the N. E. corner, extending to

Charles-street.

Spark's Place, Duke's Place, Aldgate, -

at the S. E. corner of Great Duke's Place.

Sparrick's or Spurrick's Row, Mazea Pond, Borough, - a few doors on the L. in Weston-st. from 35, Snow's fields.

Sparrow's Buildings, Potters-Fields, Horselydown,—the first on the L. a few yards from the bottom of

Tooley-street.

Sparrow-Corner, Rosemary-Lane,part of the N. side of it adjoining the Minories.

Sparrow's Rents, Portpool-Lane, at 47, about the middle of the N. side, leading to Liquorpond-st. by Meux's brewery.

Speding's Gardens, North - Street, Poplar,—about the middle of the E. side, between Poplar High-st. and the East-India-dock-road.

Spencer - Place, Kennington - Common, -a few houses on the R. by the White Swan, at the commencement of the Croydon-road.

Spencer - Row, Go. well - Street -Road, -forms part of the W. side near the turnpike, extending from Upper Ashby-st. to Spencer-st.

Spencer-Street, Northampton-Sq.on the N. side, extending from near the turnpike, Goswell-streetroad, to St. John-street-road.

Spencer - Street, New - Inn - Yard, Shoreditch.—the first on the R. a few yards from 176, Shoreditch High-street.

Spencer-Street, St. George's in the East,—the third on the R. in Charles-st. from Lower Cornwallst. (op. Blue-gate-fields) towards the Commercial-road.

Spicer-Court, Spicer-Street, Bethnal-Green, or Spitalfields,—the first on the R. a few yards from 52, Bricklane.

Spicer-Street, Brick-Lane, Bethnal-Green, or Spitalfields,-at 82, op. Hanbury's brewery.

Spikeman's Court, Little Portland. Street, Street, Marybone, --- about six door on the R. from 108, Great Titchfield-street.

Spiller's ourt, Webber-Row, St. George's Fields,-the second on the L. from B'ackfriars-road, by the Magdalen-ho pital.

Spital - Court, Spital - Street, Mile-End New-Town, --- the first on the right N. from Pelham-st.

Spital-Square, Bishopsgate-Without,at 104, near 1 of a mile on the righ. N. from the church, it leads to White-Lion-st. on the L. and to Lamb-st. on the R.

Spital-Street, Mile-End New-Town, or Spitalfields,—the second on the R. in Spicer- t. from 82, Bricklane, extending to Pelham-st. and

Well-street.

Spitalfields-Market, Spitalfields,-entrance, at 10, Lamb-st. or at 23, Paternoster-row, on the W.

side the church.

Spitalfields-Work-House,—on the E. side of Charles-st. Mile-end New-Town. near the N. end of Baker's Row, from 94, Whitechapel-road.

Spotted-Dog Coach-Office, Strand,at 298, four doors E. from the

New Church.

Spotted - Horse - Court, Shoreditch High-Street, at 197, five doors

S. of Holywell-lane.

Spread - Eagle - Court, Gray's - Inn-Lane —at 27, being that number of doors on the R. from Middlerow, Holborn.

Spread-Eagle-Court, Finch-Lane,at 21, three doors on the L. from

81, Cornhill.

Spread - Eagle - Court, Kingsland-Road,—the first on the L. a few doors from Shoreditch-church.

Spread - Eagle - Court, Limehouse-Causeway,—the first on the L. a few yards from Fore-st. or from Three Colt-street.

Spread-Eagle-Court, Rotherhithe,-

on the S. side the church, near Cow-court.

Spread - Eagle - Inn, Gracechurch-Street,-behind 81, twelve doors on the L. from Leadenhall-st.

Spring-Garden, Charing-Cross,the street behind the W. side of it, entrance by 66, or at 51, op. the Equestrian statue.

Spring-Garden (New) Pimlico, -on the E. side of Avery-farm-row. and between Upper Belgrave-pl.

and Five-fields.

Spring - Garden, Mile - End New-Town,—a group of small houses between Princes-row and Churchst. entrance by 14, King Edwardstreet.

Spring - Garden - Court, Mile - End -Road,—about 4 of a mile on the L. below the turnpike, and the

first E. of Stepney-green.

Spring - Garden - Mews, Charing-Cross,—on the S. side of Newst. and nearly op. Buckinghamcourt, from 37, Charing-cross.

Spring-Garden - Place, Stepney,-a few houses on the R. extending from the W. side the church to-

wards the fields.

Spring-Street, Dorset-Street, Portman-Square, --- five doors on the right, W from Baker-st. extending to Durweston-st.

Spring-Street (Upper),-the N. continuation of the last to York-st.

Spring-Street (Great), Shadwell,-extends from the S. side the churchyard to Lower-turning.

Spring-Street (Little), Foxes-Lane, Shadwell,—four doors on the R. from the E. end of the church-yard, leading into the last described.

Spur-Inn, High-Street, Borough,at 98, about  $\frac{1}{4}$  of a mile on the L.

from London-bridge.

Stable-Yard, St. James's,—the last on the L. in Cleveland-row, from the Palace, leading into St. James's Park.

Stacy's

Stacy's Repository, Great Portland-Street,—at 108, nearly op. Little Titchfield-street.

Stacey-Street, St. Giles's. See Stracey-Street.

Stafford-Place, Pimlico,—about ten doors from Buckingham-gate.

Stafford-Place, Hill-Street, Finsbury-Square,—the first on the R. from Paul-street.

Stafford-Row, Pimlico,—commences on the L. by Buckingham - gate, and extends to Ward's Row.

Stafford-Street, Lisson-Grove, Lisson-Green,—is nearly op, the

Yorkshire-stingo.

Stafford-Street, Old Bond-Street, the first on the L. from 58, Piccadilly, extending to 15, Doverstreet.

Staining-Lane, Wood-Street, Cheapside,—op. the N. end of Gutterlane, entering by 132, Cheapside.

Stamford-Street, Blackfriars-Road,the second on the R. about twenty doors from the bridge.

Stamford-Street (Upper),—the continuation of the last described to

Broad-wall.

Stamp-Office, Somerset-Place,—at the S. E. corner of the square, entrance between 151 and 152, Strand.

Standige's Buildings, Stoney-Lane, Tooley-Street,—the second on the L. from 95, Tooley-st.

Stanford - Place, East - Lane, Walworth,—the first on the R. a few yards from the Kent-road.

Stangage's Buildings, Bermondsey New-Road,—the first on the R. a few yards from the Bricklayersarms, Kent-road.

Stangate-Court, Piccadilly,—at 53, on the W. side of Burlington-house, about \(\frac{1}{4}\) of a mile on the R. from the Haymarket.

Stangate, Lambeth,—the first on the K. about seven doors from West-minster-bridge.

Stangate - Street, Lambeth,—the continuation of the last, bearing to the L. it extends to Lambeth Upper Marsh.

Stangate - Place, Stangate - St. Lambeth, -at 36, under the archway,

near Felix-street.

Stangate-Wharf, Lambeth,—the first above Westminster-bridge.

Stanhope-Street, May-Fair,—the first on the L. in South Audley-street, from Curzon-street, extending to Park-lane.

Stanhope-Street (Little), May-Fair,—
the first on the R. in Hertford-st.
from Shepherd's Market, or the
first on the L. from Park-lane.

Stanhope - Street, Clare-Market, the continuation of Newcastle-st. bearing to the L. from the E. side the New Churchin the Strand.

Stanton's Wharf, Tooley-Street, at the N. end of Stoney-lane, entering by 95, Tooley-st.

Staple-Court, Bermondsey-Street, at 166, five doors on the L. from the church towards Tooleystreet.

Staple's-Inn, Holborn,—three doors on the R. from Middle-row towards Fleet-market.

Sraple's-Inn-Buildings, Middle-Row, Hoiborn,—at 10, leading into Staple's Inn.

Staple's Rents, Paradise-Street, Rotherhithe,—at 85, a few doors on the R. from Mill-pond-bridge.

Stapleton's Coal - Wharf, Whitefriars,—on the W. side of Whitefriars-dock.

Stapleton's - Court, Ropemakers-Street, Moorfields,—on the N. side, between Finsbury-st. and Type-st.

Star-Alley, Upper East-Smithfield,—
a few doors on the L. east of
Butcher-row, leading to Cartwright-square.

Star-Alley, Fenchurch-Street,—at 52, being that number on the R.

from

from Gracechurch-st. leading to Mark-lane.

Star-Corner, Bermondsey-Street,the continuation of it, from Longlane to the Grange-road.

Star-Court, Strand,—a few doors on the R. from Temple-bar and nearly op. Essex-st.

Star-Court, Chancery-Lane,-at 114, about eighteen doors on the L.

from 194, Fleet-st.

Star-Court, Cross-Lane, Parker's Lane, Lincoln's-Inn-Fields,-three doors on the L. from Newton-st. entering by 206, High-Holborn.

Star-Court, Little Compton-Street, Soho,—at 12, on the N. side, between Greek-st. and Crown-st.

Star-Court, Grub-Street, Cripplegate,—about the middle of the W. side, op. Angel-court.

Star-Court, Bread - Street, Cheapside,—at 53, about nine doors on the L. from 46, Cheapside.

Star-Court, Bread-Street-Hill, --- at 25, five doors on the L. from Bread-st. leading to Hugginglane.

Star-Court, Mint-Street, Borough,is facing Duke-st. and about  $\frac{1}{8}$  of a mile on the L. from op. St. George's church.

Star-Court, Bermondsey-Street,—at 250, about thirty-five doors on

the R. from Tooley-st.

Star-Court, Great Eastcheap.—six doors on the L. from Fish-streethill towards Cannon-st.

Star Newspaper-Office,—on the N. side of Fleet-st. by Temple-bar.

Star-Place, Lower Chapman-Street, St. George's in the East,—the last on the L. from Cannon-streetroad and op. Albion-place.

Star-Street, Shadwell,—the continuation of Shakespear's walk (entering by 48, High-st.) to 21,

Wapping-wall.

Star-Yard, Carey-Street, Lincoln's-Inn-Fields,—the first on the R. from 99, Chancery-lane, leading into Chichester-rents.

Star-Yard, Old Gravel-Lane,—at 103, three doors on the L. from

65, Ratcliffe-highway.

Star and Garden - Yard, Ratcliffe-Highway, -at 90, the second on the R. a few doors E. from Old Gravel-lane.

Starch-Alley, Goswell-Street,-at 30, on the S. side of Old-st.

Starch-Yard, Old Gravel-Lane. Star-Yard.

Statchell's or Statchwell's Court, Church - Lane, Whitechapel or Commercial-Road,—about & of a mile on the R. from the church and op. Union-st.

Statesman Newspaper-Office, at 87, Fleet-st. a few doors on the

L. from Fleet-market.

Stationers-Alley, Ludgate-Street,at 35, the second on the R. from St. Paul's-church-yard, leading into Stationers-court and Maria-lane.

Stationers - Court. See the last article.

Stationers-Hall,—on the N. side of Stationers-court, bearing to the L. from Ludgate-st.

Stave-Yard, Wapping-Street, -at 332, about i of a mile on the R. below Hermitage-bridge.

Staverton - Row, Newington - Butts or Walworth,—part of the R. side, commencing by the Elephant and Castle.

Steel-Yard, Upper Thames-Street,at 87, op. Bush-Lane, near 1 of a mile on the L. from Londonbridge.

Steel's Yard, Great Tower-Hill,—at 33, on the E. side, about eight

doors from Coopers-row.

Steel's Yard, New-Street, Maze-Pond, Borough,-entrance by 6, on the E. side Guy's Hospital.

Steelhouse-Lane, Stepney,—is op. the Causeway, extending from BrookBrook-st. across the fields towards Stepney-church.

Steers-Place, Barbican,—at 10, being that number of doors on the R.

from Aidersgate-st.

St. Stephen's Church, Celeman-Street,—about seven or eight doors on the L. from Lothbury.

St. Stephen's Church, Walbrook, at the S. W. corner of the Man-

sion-House.

Sz. Stephen's Court, New Palace-Yard, Westminster,—on the E. side by the River Thames.

Stephen Mews, Gres.e-Street, Totrenham-Court-Road,—at 31, about five doors on the L. from

23. Rathbone-place.

Stephen - Street, Tottenham - Courtkead,—at 29, the second street on the L. from Oxford-st. leading to Gresse-st. and 23, Rathboneplace.

Stepney - Causeway, Brook-Street, Rateliffe,—about the middle of the N. side, extending to the

Commercial-road.

Stepney-Gap, Stepney-Cameway, the first on the L. from the Commercial-road towards Brook-st.

Stepney-Green, Stepney, - about 4 of a mile on the R. in Mile-endroad, E. from the turnpike, extending to near the church.

Stepney-Green-Terrace,—forms part of the R. side of Stepney-green, entering by Mile-end-road, it extends from Prospect-place to Crossrow.

Stepney - Meeting - House - Charity-School,—at the N. end of Whitehor-e-st. from the Commercialroad.

Stepney-New-Square. See Trafal-

gar-Square.

Stepney - Old - Square, Stepney-Green,—about \( \frac{1}{2} \) of a mile on the L. from Mile-end-road, and near the N. side the Church-yard.

Stepney's Rents, Hackney-Road,—

about seven or eight houses on the R. side, between Shoreditch-church and Crabtree-row.

Steven's Buildings, Bell-Street, Paddington,—at 45, about twelve doors on the L. from Lisson-Green.

Steward's or Stewart's Court, Clerkenwell-Green,—at 33, N. side, nearly op. the Sessions-house.

Stewards - Office, Gray's - Inn,—by the chapel, at the N. E. corner of

Holborn-court.

Steward's Rents, Drury-Lane,—at 128, five doors on the R. north of Princes-st. leading to Wild-st.

Steward-Street, Goswell-Street,—at 80, the fourth on the R. north from Old-st. extending to 29, Brick-Jane.

Steward-Street, Spitalfields,——the second on both the R. and the L. in Union-st. from 69, Eishopsgate-street-without.

Still-Alley, Bishopsgate-Without, at 196, six doors N. of the

church.

Still-Alley, Houndsditch,—at 101,

nearly op. St. Mary-Axe.

Still-Afley, Blue-Gate-Fields, Shadwell,—the second on the R. about eight doors from 215, High-st. Shadwell.

Still-Stairs, Horselydown,—at the N. end of Potter's fields from the bottom of Tooley-st. ahout ½ a mile below London-bridge.

Stillwell-Court, Maze, Borough,—at 25, the fifth on the L. from

195, Tooley-st.

Stock-Exchange, Capel-Court, Bartholomew-Lane,—at the E. end, entering nearly op. the E. entrance to the Bank of England.

Stock-Weavers Alms-Houses, Kingsland-Road,—about  $\frac{1}{3}$  of a mile on the R. from Shored tch-church.

Stone-Buildings, Lincoln's-Inn,-the first on the R. from op. 55, Chancery-lane, near Holborn.

Stone-

Stone-Court, Laundry-Yard, Great Peter-Street, Westminster,—-the first on the R. from the said street, entering near Marsham-st.

Stones-End, Borough,—at the S. end of Blackman-street by the King's Bench, about ½ of a mile

from London-bridge.

Stone's Row, New-Road, Sommers-Town,—nearly op. Chalton-st. about \( \frac{1}{3} \) of a mile on the L. from

Battle-bridge.

Stone - Stairs, Broad - Street, Ratcliffe,—at 94, on the W. side the India-Company's warehouse, and nearly facing Globe-stairs, Rotherhithe.

Stone - Stairs - Court, Broad-Street, Ratcliffe, - at 94, op. the said

stairs.

Stone-Yard, Queen-Street, Borough, at 20, about that number of houses on the R. from Union-st.

Stonecutters-Alley, Blackfriars, the S. end of Cock-court, entering

by 18, Ludgate-hill.

Stoneentters-Buildings, Little Queen-Street, Lincoln's-Inn-Fields,—at 5, seventeen doors on the L. from 223, High-Holborn.

Stonecutters-Court, Little St. Martin's Lane,—at 13, being that number of doors on the R. from the W. end of Language.

Stonecutters-Street, Fleet-Market,at 75, about the middle of the W. side, extending to 22, Shoelane.

Stonecutters-Yard, Kent-Street, Borough,—at 22, being that number of houses on the L. from behind St. George's church.

Stoney-Lane, Gravel-Lane, Houndsditch,—the third on the R. from 148, Houndsditch, leading to Pet-

ticoat-lane.

Stoney-Lane, Tooley-Street,—at 95, about  $\frac{1}{3}$  of a mile on the L. from London-bridge.

Stoney-Street, Borough-Market,-

forms part of the W. side, extending to Clink-st.

Store - Street (Great), Tottenham-Court-Road,—at 35, the fourth on the R. from Oxford-st. extending to 79, Gower-st.

Store-Street (Little),—a few doors on the R. in the last described,

from 79, Gower-st.

Story's Gate, St. James's Park.—at Great George-st. Westminster.

Stracey-Street, Monmouth-Street, St. Giles's,—the second on the R. from Broad-st. leading to Llyd's court by the Church-yard.

Strand,—the N. parallel to the Thames, extending from Charing-cross, where the numbers begin and end. viz. 1 and 487, to Temple-bar, where there is 236, about <sup>2</sup>/<sub>4</sub> of a mile in length.

Strand - Lane, Strand,—at 168, nearly op. the New Church, leading to Surrey-stairs.

Stratford Mews, Marybone-Lane, at 67, the first on the L. from 152, Oxford-st.

Stratford-Place, Oxford-Street,—at 159, op. South-Molton-st. near ½ a mile on the L. from Tyburn-turn-pike.

Streatham-Street, Charlotte-Street, Bloomsbury,—at 20, six do rs S. from 31. Great Russell-st, it leads into Bainbridge-st, and Oxfordstreet.

Streatham-Mews, Streatham-Street, Bloomsbury,—on the N. side, a few yards from Diot-st.

Street's Buildings, Mount-Street, Grosvenor-Square,—at 75, about six doors E. from 16, Park st.

Stretten-Street, Piccadilly,—about the middle of the N. side, and the first W. of Berkeleyest.

Stringer's Row, Deptford Lower-Road, Rotherhithe,—the first on the L. from the E. end of Paradise-tow.

Stroud Waggon-Office,—at 48, GrubGrub-st. six doors on the R. from 97, Fore-st.

Strutton-Ground, Westminster, the continuation of Great Chapelst. from Broadway to Great Peterst. and the Horseferry-road.

Suffolk-Court, Harrow-Street, Mint, Borough,—about seven doors on

the R. from Mint-st.

Suffolk-Lane, Upper Thames-St.—at 152, the fifth on the R. from London-bridge, leading to Bushlane and 22, Cannon-st.

Suffolk-Mews, Suffolk-Street Middlesex-Hospital,—on the W. side, of the hospital, and on the E.

side of Suff Ik-st.

Suffolk-Place, Bateman's Row, Shoreditch,—the first on the L. three doors from the Curtain-road.

Suffolk-Street, Middlesex-Hospital,three doors W. of it, extending from 9, Charles-st. to 44, Unionstreet.

Suffolk-Street (Little), Haymarket, seven doors on the R. from Cockspur-st. extending to Whitcombstreet.

Suffolk-Street (Great), Haymarket, the first on both the R. and the L. in the last from the Haymarket, extending to Cockspur-st.

Suffolk-Street, Cannon-Street-Road, St. George's in the East,—op. William-st. being a few doors on the R. from the Commercial-road towards Whitechapel-road.

Suffolk-Street (Great), Blackman-Street. Borough,—at 80, about sixteen doors on the L. from the King's Bench, leading to Gravellane.

Suffolk-Street (Little), Borough, the third on the R. in the last described, from 80, Blackman-st.

Sugar Bakers-Yard, Duke's Place, the third on the R. along Creechurch-lane, from 87, Leadenhallstreet.

Sugar-Loaf-Court, Dorset-Street, Sa-

lisbury-Square,—at 100, the fifth on the L. from 82, Fleet-st.

Sugar-Loaf-Court, Upper Thames-Street,—at 196, nearly op. Queenhithe.

Sugar - Loaf - Court, Long-Alley, Moorfields,—the fifth on the L. from Moorfields towards Crownstreet.

Sugar - Loaf - Court, Bishopsgate-Without,—at 130, about twelve doors on the L. north from Sunstreet.

Sugar - Loaf - Court, Angel - Alley, Bishopsgate-Without, — the third on the L. from 138, Bishopsgatestreet.

Sugar-Loaf-Court, Holywell-Lane, Shoreditch,—at 52, the third on the L. from 194, Shoreditch Highstreet.

Sugar-Loaf-Court, Leadenhall-St. at 50, op. Creechurch-lane, leading to 108, Fenchurch-st.

Sugar - Loaf - Court, Bermondsey-Street,—at 46, being that number on the L. from Tooley-st.

Sugar - Loaf - Court, Essex-Street, Whitechapel,—the first on the R. from 105, Whitechapel Highstreet.

Sugar - Loaf - Court, Swan - Street, Goodman's Fields,—the second on the R. from 48, in the Minories.

Summer-Place, Stepney,—the first E. parallel to Ocean-st. on the N. side the Church-yard.

Summer-Street, Eyre-Street, Leather-Lane,—twelve doors on the R. from the N. end of the said lane, near Meux's brewery.

Sumner's Buildings, Bishopsgate-Without,—at 22, a few doors on the R. north from the church.

Sun-Alley, Golden-Lane, Cripplegate,—the third on the R. a few doors N. from Barbican.

Sun-Alley, Upper East-Smithfield, at 20, nearly op. Butcher-row.

Sun-

Sun - Court, Sun - Alley, Golden-Lane,—a few yards from Goldenlane towards Red-lion-market.

Sun-Court, Grub-Street, Cripplegate,—about twelve doors on the

L. from 15, Chiswell-st.

Sun-Court, Cloth-Fair,—the third on the L. a few doors from 60, West-Smithfield.

Sun-Court, Threadneedle-Street,—at 62, nearly op. the N. E. corner

of the Royal-Exchange.

Sun-Court, Little Beli-Alley, Moorfields,—the last on the L. in Swan-alley, from 67, Colemanstreet:

Sun-Court, Aldgate High-Street, at 20, about twelve doors E. of

the church.

Sun-Court, Curzon-Street, May-Fair,—at 13, three doors W. of Half-moon-st. it leads to Shepherd's market.

Sun-Court, Mile-End-Road,—two doors E. of the Vintuers-almshouses, about  $\frac{1}{8}$  of a mile on the

L. below the turnpike.

Sun Fire-Office, Cornhill,—the second door on the R. from the Royal-Exchange towards the Mansion-house, also in Craigs-court, Charing-cross.

Sun Newspaper-Office, Strand,—at

112, op. Exeter-Change.

Sun-Square, Sun-Street, Bishopsgate,—at 18, about that number of doors on the L. frem 149, Bishopsgate-without.

Sun-Street, Bishopsgate-Without, at 149, about <sup>1</sup>/<sub>6</sub> of a mile on the L. north from the church, leading to Crown-st. Finsbury-square.

Sun-Street, East-Lane, Walworth,—
the fourth on the L. near \( \frac{1}{3} \) of a
mile from Walworth High-st. or
road.

Sun Yard, Nightingale Lane, East-Smithfield,—at 28, about the middle of the W. side.

Sun - Tavern - Court, Sun - Tavern-

Fields, Shadwell,—on the S. side the Rope-walk, entering by the first on the R. in King David-lane, from 198, Shadwell High-st.

Sun - Tavern - Fields, Shadwell,—on the N. side Shadwell High-st. say from 117 to 193, or from King

David-lane to Love-lane.

Sunday-Advertiser Newspaper-Office,—eleven doors on the R. in Catherine-st. from 312, Strand.

Surgeons-College or Hall, Portugal-Street, Lincoln's-Inn-Fields,— about the middle of the N. side, nearly op. Carey-st.

Surrey-Buildings, East-Lane, Walworth,—the first on the L. from

Surrey-Place, Kenr-road.

Surrey-Canal-Dock, Rotherhithe,—
about ¼ of a mile below the church and nearly op. Shadwell-dock.

Surrey - Chapel (Rev. R. Hill's), Blackfriars-Road,—about \(\frac{1}{4}\) of a mile on the L. from the bridge.

Surrey-Dispensary, Union-Street, Borough,—by Union-Hall, a few doors on the L. from 218, Highstreet.

Surrey-Institution, Blackfriars-Rd. about six doors on the R. from the

bridge.

Surrey-Mills, Rotherhithe,—near the Platform, about \(\frac{1}{4}\) of a mile W. of the church.

Surrey-Place, Surrey-Street, Strand, at 30, about eight doors on the R. from 170, in the Strand.

Surrey-Place, Lower Queen-Street, Rotherhithe,—is parallel to part of the W. side, extending from Cow-lane to Silver-st.

Surrey-Place, Kent-Road,—forms part of the R. side, about \( \frac{1}{2} \) of a mile below the Bricklayers-arms and near Surrey-square.

Surrey-Road. See Blackfriars-Road. Surrey-Row, Blackfriars-Road,—the second on the L. from Surreychapel towards the Obelisk.

Q q Surrey-

Surrey-Square, Kent-Road, -the | Sutton - Street (Little), Goswellfirst on the R. below East-lane, about i of a mile from Bricklayers-arms.

Surrey-Stairs, Surrey-Street, Strand,at the S. end of it, being the first

E. of Somerser-house.

Surrey-Street, Strand,-at 173, the fourth on the L. from Temple-bar and the first E. of Somerset-house.

Surrey-Street (Great), Blackfriars-Road,—forms part of the E. side. say from Holland-st. to Surreychapel, also part of the op. side, say from Cross-st. to Christchurch.

Surrey-Street (New), Blackfriars-Road,-forms part of the W. side, say from Stamford-st.

Christ-church.

Susannah - Place, Curtain - Road, Shoreditch,-forms part of the W. side, near Old-street-road.

Susannah - Row, Curtain - Road, Shoreditch,—the fifth on the L. from Worship-st. extending towards Leonard-st.

Sussex-Place, Kent-Road, --- forms part of the R. side, about \( \frac{3}{4} \) of a mile below the Bricklayers-arms.

Suters - Buildings, Chapel - Path, Sommers-Town,—at 29, between Ossulston-street and Middlesex-st.

Sutton's Court, Bishopsgate-Within,-at 77, about twelve doors S. from the church.

Sutton-Place, Lisson-Green, --- the

first on the R. in Mitcham-st. from nearly op. 18, Lisson-st. Sutton-Street, Soho-Square, -at 21,

on the E. side, extending to Crownstreet.

Sutton-Street (Little),—the first onthe L. in the last, from 21, in the square, leading to Falcon-bridgecourt.

Sutton-Street (Great), Clerkenwell,at 128, Goswell-st. nearly op. Old-street, it extends to 172, St. Jolin-st.

Street,-about six doors N. of the last described.

Sutton-Street, Maze-Pond, Borough,on the W. side, extending from the S. end of Guy's hospital towards Snow's fields.

Swallow-Gardens, Rosemary-Lane,at 128, the sixth on the L. from

84, in the Minories.

Swallow-Street, Piccadilly,-at 45, op. St. James's church, where the numbers begin and end, viz. 1 and 160, it extends to 323, Oxfordst. about 1/2 a mile in length.

Swan-Alley, St. Ann's Court, Wardour-Street,-at 12, a few yards on the R. from 31, Wardour-st.

Swan-Alley, St. John-Street, Clerkenwell,-at 72, the fourth on the L. from West-Smithfield towards Sr. John's lane.

Swan - Alley (Great), Coleman-Street,—at 66, the fifth on the R. from Lothbury and about fourteen doors on the L. from London-wall.

Swan-Alley (Little),—the E. continuation of the last to Little Bellalley.

Swan-Alley, Nightingale-Lane. See Swan-Street.

Swan-Alley, Rotherhithe-Street,-at 311, about  $\frac{1}{8}$  of a mile on the R. below the church.

Swan - Court, Bream's Buildings, Chancery-Lane,—at the E. end, entering by 37, Chancery-lane.

Swan - Court, Golden - Lane, St. Luke's—behind 75, or the first on the R. in Cowheel-alley.

Swan-Court, Swan-Street, Bethnal-Green,-four doors on the R. from 151, Church-st. near Brick-

Swan-Court, Petticoat-Lane, at 118, the fifth on the R. from 41,

Aldgate High-st.

Swan-Court, Mansel-Street, Goodman's Fields,—at 9, two doors N. of Swan-st.

Swar-

Swan-Court, Rosemary-Lane,—at 57, on the W. side of White's

yard.

Swan-Court, Narrow-Wall, Lambeth,—a few doors W. of Cuper's Bridge, extending towards the Thames.

Swan-Court, William-Street, Blackfriars-Road,—at 17, nearly op. Pitt-st. leading to Gravel-lane.

Pitt-st. leading to Gravel-lane.

Swan-Inn, Holborn-Bridge,—op. the
N. end of Fleet-market.

Swan and Two Necks-Inn, Lad-Lane,—at 10, op. the N. end of Milk-st. Cheapside.

Swan-Inn (One), Bishopsgate-Without,—at 180, about twenty doors

N. of the church.

Swans - Inn (Two), Bishopsgate-Without,—at 186, about fifteen doors N. of the hurch.

Swans - Inn (Four), Bishopsgate-Within,—at 82, about eighteen doors S. of the church.

Swan Coach-Office, Charing-Cross, two or three doors on the R. towards the Horse-guards.

Swan-Inn, Whitechapel High-St. at 20, ten doors W. of Red-lion-

strect.

Swan-Inn, Blackman - Street, Borough,—on the S. side of St.

George's church.

Swan-Lane, Swan-Yard, Blackman-Street, Borough,—the continuation of it, entering by St. George's church.

Swan-Lane (Old), Upper Thames-Street,—at 102, about sixteen doors on the L. from Londonbridge.

Swan-Lane, Rotherhithe,—about  $\frac{1}{8}$  of a mile below the church, and on the W. side of Clarence-st.

Swan - Mead, Bermondsey - New-Road,—at the E. end of Brandonst. near the Bricklayers-arms.

Swan-Place, Kent-Road,—the fourth on the R. below the Bricklayersarms, leading towards Lock's fields. Swan-Place, Mile-End-Green, op. Epping-place, being a few doors S. from Mile-end-turnpike.

Swan-Stairs (Old), Upper Thames-Street,—at the bottom of Oldswan-lane, and the first stairs above

London-bridge.

Swan-Street, Church-Street, Bethnal-Green,—at 154, ten doors W. of Brick-lane, extending to Sclater-st.

Swan-Street, Minories,—at 47, about the middle of the E. side, extending to 8, Mansel-st.

Swan-Street, Upper East-Smithfield, at 102, leading to Butcher-row on the R. and to Nightingale-lane on the L.

Swan - Street, Kent - Road,—the fourth on the L. below the Brick-layers-arms, and op. Swan-place.

Swan-Walk, Paradise-Row, Chelsca,—op. 31, leading by the side of the Botanic - garden to the Thames.

Swan-Yard, Strand,—at 331, op. Somerset-house, leading to White-

hart-yard.

Swan-Yard, Tothill-Street, Westminster,—the first on the R. from the W. end of the Abbey.

Swan-Yard, Shoreditch High-Street, at 54, nearly op. Holywell-lane, about ½ of a mile, S, of the church.

Swan - Yard, Whitechapel - High-Street,—at 20, about ten doors W. of Red-Lion-st.

Swan-Yard, Mile-End-Road,—the third on the left E. from the Old Globe, about ½ a mile below the Turnpike.

Swan-Yard, Blackman-Street, Borough,—on the S. side of St.

George's church.

Swan-Yard, Church-Street, Lambeth,—a few doors on the R. from the Thames, and op. the church.

Swan - Yard, Bermondsey - Street. See Black Swan.

Swan

Swan and Hoop Passage, Cornhill,eleven doors on the R. from the Mansion-house, leading to 78, Lombard-st.

Swedish Church, Princes-Square, St. George's in the East,—the building in the centre of the square.

Sweeds - Court, Trinity - Lane, -at 8. six doors on the L. from Bowlane, towards Old Fish-st.

Sweeds-Court, Moor-Lane, plegate, - at the N. end of it, on the L. leading to Butler's alley and Grub-street.

Sweedland-Court, Bishopsgate-Without,-about i of a mile on the R. from the church, and four doors S. from Widegate-st.

Sweedland-Court, Victualling-Office-Square, Tower-Hill,—a few doors on the L. towards the New Mint.

Sweetarple - Court, Bishopsgate -Without,—at 157, about eight doors S. from Sun-st.

Sweetapple - Court, Castle - Street, Bethnal-Green,---two or three doors E. of Austin-st. behind Shoreditch-church.

Sweeting's Alley, Cornhill,—at 87, on the E. side the Royal-Exchange. Sweeting's Rents, Cornhill, on the

E. side the last described. Swinton-Street, Gray's-Inn-Lane,about 3 of a mile on the R. from

Middle-row, Holborn. Swiss-Chapel, Moor-Street, Seven-Dials,—entrance two or three doors on the R. from Monmouthst. towards Crown-st.

St. Swithin's Church, St. Swithin's Lane,—the corner of Cannon-st.

St. Swithin's Lane, Lombard-Street,at 10, the first on the R. from the Mansion-house, extending to 81, Cannon-st.

Symond's Inn, Chancery-Lane,-at 32, being that number of doors on the R. from 194, Fleet-st.

Symond's Street, Sloane-Square,at the N. W. corner, leading into

South-street and the King's Road\* Symond's Wharf, Tooley-Street,on the W. side of Stanton's wharf, entering by Stoney-lane, from 95, Tooley-st.

Synagogue (Great), Duke's Place, on the S. side, or a few doors on the L. in Duke-st. from 19;

Aldgate.

Synagogue (for Dutch lews), Leadenhall-Street,-behind 53, about twenty doors on the L. from Aldgate.

Synagogue (for Dutch lews). Church-Court, Fenchurch Street,on the S. side of the church, being a few yards on the L. from behind 66, Fenchurch-st.

Synagogue (for Portugue e Jews), Bevis-Marks,---behind 10, or a few yards on the R. in Heneage-

lane.

Synagogue (for German Jews), Denmark-Court, Strand, -- the first door on the R. from 382, Strand.

ABERNACLE, Moorfields, a few doors on the L. in Tabernacle-row, from 36. City-road.

Tabernacle - Alley, Fenchurch -Street,—at 128, op. Mincing-lane. Tabernacle-Place, Tabernacle-Walk,

City-Road, -at the N. end of it, facing the Tabernacle.

Tabernacle-Row, City-Road, -at 36, the third on the R. about & of a mile from the N. W. corner of Finsbury-square.

Tabernacle - Square, Old - Street-Road,—the N. end of Paul-st.

from Finsbury-square.

Tabernacle-Walk, Finsbury-Square,the continuation of Windmill-st. to the Tabernacle.

Talbot-Court, Gracechurch-Street, at 55, leading to 46, Little Eastcheap.

Talbot-

Talbot. Inn, High-Street, Borough,—behind 74, near ¼ of a mile on the L. from London-bridge.

Talbot - Inn, Whitechapel High-Street,—at 25, five doors W. of

Red-Lion-st.

Tallow-Chandlers-Hall, Dowgate-Hill,—five doors on the R. from

Cannon-st.

Tanfield-Court, Temple,—on the E. side of Lamb's Buildings, being the second on the L. in Inner Temple-lane from 15, Fleet-st.

Tash-Court, Ta h-Street, Gray's-Inn-Lane,—the first on the L. from

43, in the said lane.

Tash-Street, Gray's-Inn-Lane,—at 43, being that number of houses on the R. from Middle-row, Holborn.

Tattle-Court, Bermondsey-Street, at 246, about six doors N. from

Snow's fields.

Tatum's Place, Lock's Fields, Walworth,—the first N. parallel to part of Ea-t-lane, extending from John-st. to Park-place.

Tavistock Court, Tavistock-Street, Covent-Garden,—at 32, about eight doors on the L. from South-

ampton-st.

Tavistock-Mews, Tavistock-Street, Bedford Square,—three doors on the L. from 10, Tottenham-

court-road.

Tavistock- Mews, Little Coram-Street, Russell-square,—the first on the L. from 54, Great Coramstreet.

Tavistock-Place, Tavistock-Square, at the S. E. corner, being the second on the right N. from Russell sq.

Tavistock-Row, Covent-Garden, forms part of the S. side, extending E. from Southampton-st.

Tavistock-Square.—on the N. side of Russell-square, towards the New-road, Sommers-town.

Tavistock-Street, Bedford-Square, by the S. W. corner, extending to 10, Tottenham-court-road, near Oxford-st.

Tavistock-Street, Covent-Garden, the first on the R. in Southamptonst. from 387, in the Strand.

Tax-Office, Somerset-Place,—entrance by the second door at the back of the building, which forms the E. side of the square.

Tayler's Buildings, Kingsland-Road.

See Tyler's Buildings.

Taylor's Court, Bow-Lane, Cheapside,—at 30, three doors from Great St. Thomas-Apostle's.

'Taylor's Court, St. John-Street-Road,—a few yards on the R. in Taylor's Row, from the said road.

Taylor's Court, Hare-Walk, Hoxton,—the first on the L. from opthe Ironmongers - alms - houses, Kingsland-road.

Taylor's Court, Farmer - Street, Shadwell,—at 58, the third on the L. from 38, Shadwell-high-st.

Taylor's Passage, St. Martin's Lane, Charing-Cross,—at 31, about fourteen doors on the right N. of the church, leading to Bedfordbury.

Taylor's Row, St. John-Street-Road,—the first N. of Ashby-st. leading to Northampton-square.

Tear's Alley, High-Street, Lambeth,—the third on the L. from the church, towards Vauxhall.

Temple,—a number of buildings, law-offices. &c. situate between the W. end of Fleet-st. and the Thames.

Temple-Bar,—the gate which divides the W. end of Fleet-st, from the Strand.

Temple - Court, Inner Temple - Lane, - a few yards on the L. from 6, Fleet-st.

Temple-Gardens, Temple,—upon the bank of the Thames, on the S. side the Temple.

Temple-Lane, Temple-Street,—the first on the left E. from King's-Bench Bench-Walk, leading to Lombardst. and 56, Fleet-st.

Temple-Lane (Inner), Fleet-Street,at 16, being that number of houses on the R. from Temple-bar.

Temple - Lane (Middle), Fleet-Street,--four doors on the R. from Temple-bar, leading to the

Temple.

Temple-Place, Blackfriars-Road, forms part of the L. side, about  $\frac{1}{2}$ a mile from the Bridge, extending

to the Obelisk.

Temple-Street, Whitefriars-Dock, the last on the R. in Water-lane, from 67, Fleet-st. leading to the Temple.

Temple-Street, Prospect-Place, St. George's Fields,—the first on the L. from the Elephant and Castle,

towards West-square.

Temple - Stairs, Middle Temple-Lane,—at the S. end, entrance by 5, Fleet-st. on the E. side of Temple-bar.

Temple - Stairs (New), Lower Thames-Street,--by 22, on the

E. side of Billingsgate.

Tenbury-Place, Commercial-Road,
Limehouse,—a few doors on the
R. in Jamaica - p'ace, towards
Gun-lane.

Tench-Street, Bird-Street, Wapping,—the first on the R. from the church, by the wall of the London-docks.

Tenfoot-Court, Nightingale-Lane, Upper East Smithfield,—by the wall of the London-docks, entrance

nearly op. Burr-st.

Tennis-Court, Middle-Row, Holborn,—at 8, leading to Northumberland-court and Southamptonbuildings.

Tennis-Court, Church-Entry, Blackfriars,—the first on the L. from

Shoemakers-row.

Tennis-Court, King-St. Borough, at 60, the first on the R. from 109, Borough High-st. Tennis-Place,—near the last described.

Tent's Yard, Silver-Street, Golden-Square,—at 5, nearly op. Great Pulteney-st.

Tenter-Alley, Little Moorfields, at 31, the sixth on the L. from

61, Fore-st.

Tenter-Ground, Goodman's Fields, entrance by 39, Prescot-st. about six doors on the L. from Manselstreet.

Tenter-Row, Shepherd and Shepherdess-Walk, City-Road,—the first on the R. from the City-road, about ½ a mile from Finsbury-square.

Tenterdon-Street, Hanover-Square,at 16, the N. W. corner, extending

to Shepherd-st.

Tenths-Office, Garden-Court, Temple,—the fourth door on the R. from Middle Temple-lane.

Terling-Street, Albion-Street, St. George's in the East,—the last on the L. from the Commercial-road, and near the E. end of Lower Chapman-st.

Terrace - Temple, —the N. side between Fig-tree court and King's-

Bench-Walk.

Terrace, High-Street, Marybone, forms part of the W. side, a few doors on the R. from the Newroad.

Terrace, Tottenham-Court-Road, part of the R. side, op. Whitfield's chapel, about  $\frac{7}{3}$  of a mile from Oxford-street.

Terrace, Gray's-Inn-Lane,—part of the W. side, op. 69 to 80, extending from the King's Road to

James-st.

Terrace, Walworth High-Street, or Road,—forms part of the R. side, about \(\frac{1}{4}\) of a mile from the Elephant and Castle, between Hanover-st. and Amelia-st.

Terrace, Cannon-Street-Road. See

Clark's Terrace.

Terrace,

Terrace, Kent-Road,—forms part of the L. side, about ¼ of a mile below the Bricklayers-arms.

Terrace, Grange-Walk, Bermondsey. See Anderson's Buildings.

Terrace, Broad-Wall, Christ-Church or Lambeth,—a few small houses on the E. side near Stamford-st.

Terrace, Vauxhall. See Vauxhall. Terrace, Poplar,—op. the Indiacoffee-house, and near \(^3\) of a mile on the R. from the Commercial-road.

Toau.

Terrace-Place, Stepney,—the S. end of Stepney-green-terrace, about  $\frac{1}{3}$  of a mile on the R. from Mile-end-road.

Tewksbury - Court, Whitechapel -High-Street,—at 100, nearly op.

Red-Lion-st.

Thacket-Court, Vine-Street, St. Martin's Lane, Charing Cross,—near the N. end of Church-lane, entering by 456, in the Strand.

Thames-Street (Lower),—the first N. parallel to the Thames, extending from London-bridge, where there are Nos. 1 and 127, Tower-hill.

Thames-Street (Upper), the continuation of the last from London-bridge to Earl-street, Blackfriars, where the numbers begin and end, viz. 1 and 240, about  $\frac{2}{3}$  of a mile in length.

Thames-Street (Little), St. Catherine's,—the continuation of St. Catherine's st. to 80, Lower East-

Smithfield, near Burr-st.

Thames-Street, Bankside, Southwark,—the first street on the L. about  $\frac{1}{6}$  of a mile from Clink-st. towards Blackfriars-bridge.

Thames-Street, Rotherhithe,—is parallel to and between Russell-st. and the Thames, on the N. side

of Greenland-dock.

Thanet-Place, Strand,—at 230, six doors on the L. from Temple-bar. Thatched-House-Court, Little St. James's Street,——three doors on

the L. from St. James's st. near the Palace.

Thatched-House-Court, Strand,—at 418, nearly op. Adam-st. Adelphi.

Thavies-Inn, Holborn-Hill,—at 56, six doors W. of St. Andrew's church-yard.

Thayer-Street, Manchester-Square,four doors on the L. in Hinde-st. from the W. side of the square,

leading into High st.

Theobald's Road, Red-Lion-Square, the third coach-turning on both the R. and the L. in Red-lion-st. from 71, High Holborn.

St. Thomas-Apostle's (Great), Bow-Lane,—at 27, the third st. on the L. from Cheapside, leading to

Cloak-lane.

St. Thomas-Apostle's (Little), Bow-Lane,—at 35, the second street on the L. from Cheapside.

St. Thomas-Apostle's-Court, Great St. Thomas-Apostle's,—at 22, a few yards E. of Queen-st.

St. Thomas's - Church - Yard, St. 'Thomas's Street, Borough,—the second on the R. from 43, Borough High-st.

Thomas-Court, Ball-Court, Golden-Lane, St. Luke's—the third on the

L. from Golden-lane.

Thomas-Court or Place, Old Nicols-Street, Bethnal-Green,—the first on the R. from Nicol's Row.

St. Thomas's Hospital, High-Street, Borough,—at 36, being that number of houses on the L. from London-bridge.

Thomas-Passage, Bethnal Green-Road,—the first on the R. in Charles-st. from op. Wilmot-

square.

Thomas - Place, Bethnal - Green-Road,—a few doors on the L. in Abbey-street, from the said road.

Thomas-Place, Hampstead-Road,—part of the L. side, about  $\frac{1}{8}$  of a mile from Tottenham-court-road.

Thomas-

Thomas - Place, Crabtree - Row. Bethnal-Green, -- part of the R. side, a few doors from the Hackney-road.

Thomas-Place, Pell-Street, cliffe.-about the middle of the W. side, entering by 194, Rat-

cliffe-highway.

Thomas-Place, Parker's Row, Dock-Head, Bermondsey,—a few yards on the R. north from the Neckinger-turnpike, leading to John-

Thomas - Place, Deptford Lower-Road, Rotherhithe, - by Bedfordplace, near the E. end of Paradise-

row.

Thomas - Row, Bethnal - Green-Road,-the second on the R. in Charles-st. from op. Wilmot-

square.

Thomas - Street, Bethnal - Green-Road,-at 55, the third on the R. near  $\frac{1}{4}$  of a mile E. from the turnpike.

Thomas-Street, Mile-End Town,-the second on the R. from 94, Whitechapel-road, along Baker's Row and Charles-st.

Thomas - Street, Ducking - Pond-Row, Whitechapel-Road, -- op. Greyhound-Lane, entering by 105, in the said road, leading into the

Thomas-Street, Brick-Lane, Bethnal-Green or Spitalfields, -- at 120. about fourteen doors on the L.

from 144. Church-st.

Thomas - Street, Curtain - Road, Shoreditch,—the fourth on the L. from Worship-st. nearly op. New-inn-yard.

Thomas-Street, Commercial-Road, Mile-End Old-Town,-the fourth on the R. from Cannon-streetroad towards Whitechapel.

Thomas-Street, Mary-Street, Stepney,-the first on the L. from

Ocean-st. Cow-lane.

Thomas-Street, St. George's in the

East,-about eight doors on the R. in Church-lane, from 65, Cable-st. extending to Princesplace.

Thomas-Street, Kent-Road, -a few doors on the L. below the Brick-

layers-arms.

Thomas-Street, Mead-Row, Kent-Road,-the first on the L. from

the said road.

Thomas-Street, Lock's Fields, Walworth, - the second on the L. from Garmouth-row, Kent-road, towards Salisbury-place and East-

Thomas-Street, Hor elydown, --- at 114, Shad-Thame, op. Georgestairs, leading to Three Oak-lane.

Thomas's Street, High-Street, Borough,-at 43, the second on the L. from London-bridge.

St. Thomas's Tents, Borough, -the E. continuation of the last.

Thompson's Place, Wilmot-Street, Bethnal-Green, -near the S. end towards Dog-row.

Thompson's Rents, Half - Moon-Street, Bishopsgate - Without, the second on the L. from 170,

Bishopsgate-st.

Thorney - Street, Bloomsbury,—— the W. continuation of Hart-st. and Castle-street, or the first on the R. in Plumbtree-street from 18, Broad-st.

Thornhaugh-Street, Bedford-Sq.the first on the R. in Francis-st. from op. Whitfield's chapel, Tot-

tenham-court-road.

Thornhaugh-Street (Upper), --- the W. continuation of the last from Francis-st.

Thorold - Square, Church - Street, Bethnal-Green,—at 92, nearly op. the church.

Thrawl-Street, Brick-Lane, Spitalfields, -at 208, the second on the I., from op. the church, Whitechapel.

Threadneedle-Street, Bishopsgate-

Within,

Within, -at 116, leading to the N. side the Royal-Exchange.

Three - Arrow - Court, Chancery-Lane, -at 97, three doors N. of

Carev-st.

Three-Colts-Alley, King-Street, St. George's in the East,—the first on the R. from Old Gravel-lane, near Wapping.

Three-Colts-Court, Worship-Street, Holywell-Mount,--at 7, the first

on the L. from Paul-st.

Angel - Alley, Three-Colts-Court, Bishopsgate-Without,—the continuation of Slade's Buildings.

Three - Colts-Court, Three Colts-Street, Linichouse, -at 15.

called New Court.

Three - Colts - Lane, Hare - Street, Bethnal - Green,—at 80, the first on the R. from 109, Brick-lane.

Three-Colts-Street, Limehouse,on the E. side the church, extending from the Commercialroad to the Lime-kilus-dock.

Three-Colts-Yard, Mile-End-Road,the second on the L. below the Old Globe, about  $\frac{1}{2}$  a mile E.

from the turnpike.

Three - Crane - Court, Castle - Lane, Westminster,-about the middle of the L. side from James-street, towards Elliott's brewery.

Three-Crane-Lane, Upper Thames-Street,—at 75, op. College-Hill, about  $\frac{1}{4}$  of a mile on the L. from

London-bridge.

Three-Crane-Stairs,—on the W. side the last, and at the bottom of Queen-st. from Cheapside.

Three-Crane-Wharf, Upper Thames-Street,-at the S. end of the last.

Three - Crane - Yard, High - Street, Borough,——at 66, being that number on the L. from, Londonbridge.

Three-Crown-Court, White's Alley, Chancery - Lane,—the first on the R. from op. 77, Chancery-lane.

Three-Crown-Court, Garlick-Hill,-

two doors on the L. from 190. Upper Thames-st.

Three-Crown-Court, Foster-Lane,about twenty doors on the L. from 148, Cheapside.

Three-Crown-Court, Jewry-Street, Aldgate, —the third on the R. twelve doors from Aldgate.

Three - Crown - Court, High - Street, Borough,—at 269, about \( \frac{1}{6} \) of a mile on the R. from Londonbridge.

Three-Cups-Alley, Shoreditch High-Street,—at 220, about twentyfour doors S. of Holywell-lane, leading into George-st.

Three-Cups-Alley, Lower Shadwell,op. 51, being the corner of Broad-

bridge.

Three-Cups-Court, LowerShadwell,the first on the R. in the last from op. 51.

Three-Cups-Inn, Aldersgate-Street,about twelve doors on the right, N. of Barbican.

Three-Cups-Yard, Bedford-Street, Bedford-Row,—about six doors W. of Bedford-row, extending to 4. Princes-st.

Three-Dagger-Court, Fore-Street, Cripplegate, -at 110, nearly op. Wood-st.

Three-Falcon-Court, Fleet-Street,at 144, about  $\frac{1}{8}$  of a mile on the R. from Fleet-market.

Three-Falcon-Court, Fishmongers-Alley, High-Street, Borough,the first on the R. from 230, near St. Margaret's Hill.

Three-Fox-Court, Long-Lane, West Smithfield,—about twelve doors on the L. from 67, West Smith-

Three-Hammer-Alley, Glean-Alley, Tooley-Street,—at the S. end, on the L. entering by 218, Tooleystreet.

Three - Herrings - Court, Redcross-Street, Cripplegate,—at 57, the first on the L. from Barbican.

> Rг Three:

Three-Herrings-Court, Cree Church-Lane,—the first on the R. from 87, Leadenhall-st.

Three-Kings-Court, Whitecross-St. St. Luke's,—at 90, about eighteen doors N. from Chiswell-st.

Three-Kings-Court, Lombard-St. at 33, four doors E. from Clement's lane.

Three-Kings-Court, Minories,—ten doors on the L. from Aldgate.

Three-Kings-Yard, Davies-Street, Berkeley-Square.—at 15, being that number on the R. from 292, Oxford-st.

Three Legs Court, Whitecross St. St. Luke's,—at 207, fourteen doors on the left N. from Chiswell-st.

Three-Mariners-Court, Fore-Street,-Cripplegate, at 104, five doors W. of Grub-st.

Three - Nuns - Inn, Aldgate High-Street,—at 12, a few doors E. of the church.

Three-Oak-Lane, Horselydown, the E. continuation of Free-schoolstreet, bearing to the left.

Three-Pigeons-Court, Angel-Alley, Long-Alley, Moorfields,-the first on the L. from Long-alley, near Skinner-st.

Three-Pigeons-Court, Ray-Street, Clerkenwell,-the second on the L. from the N.W. corner of Clerkenwell-green.

Three-Tims - Alley, Eunhill - Row, Sr. Luke's,—at 100, about the middle of the W. side, two doors S. of Chequer-alley.

Three-Tuns-Alley, Wentworth-St. Spitalfields, or Vehiteeliapel,

the first S. parallel to part of it, extending from Petticoat-lane to Old Ca tle st.

Three-Tuns-Court, Redeross-Street, Cripplegate,—at 53, nine doors on the L. from Barbican.

Three-Tuns-Court, Miles's Lane, Cannon-Street,—at 24, three doors on the R. from 130, Upper Thames-st.

Three-Tuns-Court, Upper Thames-Street,—at 123, three doors on the R. from London-bridge.

Three - Tuns - Court, White-Street, Borough,—at 18, being that number on the L. from St. George's church.

Three-Tuns-Inn, High-Street, Borough,—at 93, near St. Marga-

ret's Hill.

Three - Tuns - Passage, Ivy - Lane, Newgate-Street,—a few yards on the R. from 29, Newgate-st.

Three - Tuns - Yard, High - Street, Borough,—at 88, by St. Margaret's Hill.

Throgmorton-Street,—at the N. E. corner of the Bank of England,

extending to Broad-st.

Thurlow-Place, Hackey-Road,—forms part of the L. side, about  $\frac{3}{4}$  of a mile from Shoreditch-church.

Thurlow-Place, Bethnal-Green, on the E. side the green, towards Globe-sr. near the Rising Sun.

Thurlow-Place, Apollo-Buildings, East-Lane, Walworth,—at 21, about \( \frac{1}{3} \) of a mile on the L. from the Kent-road.

Thurlow-Street, Pitt-Street, Blackfriars-road,—the first on the R. from 52, Great Surrey-st. near Surrey Chapel.

Tidewaiters-Court, Church - Street, Minories,—a few doors on the L. from 26, in the Minories.

Tiger-Court. See Tyger.

Trgs-Court, Castle-Street, Borough, a few yards on the L. from 1-1, Redcross-st.

Tilney-Court, Old-St. St. Luke's, op. 81, about eighteen doors W.

of Bunhill-row.

Tilney-Street, South Audley-Street, the second on the L. from Curzonstreet, leading to Park-lane.

Times Newspaper-Office,—on the E.

side

side of Printing - house - square, Water-lane, Blackfriars.

Titchborne-Court, High Holborn,at 280, three doors. W. of Great Turnstile, near \(\frac{1}{2}\) a mile on the L. from Fleet-market.

Titchborne-Street, Haymarket, -op. the N. end of it, extending from Piccadilly to Sherrard-st.

Titchfield - Chapel, Westmoreland-Street, Marybone,—seven doors on the R. from 12, Great Marybone-street.

Titchfield - Street (Great), Marybone, - the continuation of Market-st. entering by 87, Oxfordst. being that number on the R. from St. Giles's.

Titchfield - Street (Little), Marybone,-at 100, in the last described, the sixth on the L. from

Oxford-st.

Titchfield-Street, Dean-St. Soho,at 72, six doors on the R. from

400, Oxford-st.

Tites-Alley, Narrow-Street, Limehouse,—the first on the L. below Mr. Turner's house, leading to Risby's rope-walk.

Farmer - Street. Titmouse - Alley, Shadwell, -- at 54, about the

middle of the E. side.

Tobit's Dog Coach-Office, St. Paul's Church-Yard,—a door or two on the R. from Ludgate-st.

Tokenhouse - Yard, Lothbury,at 4-1, on the N. side the Bank of

England.

Toms-Court, Duke-Street, Grosvenor-Square,—at 5, the second on the L. from 277, Oxford-st.

Tongue-Yard, Whitechapel-Road,at 247, the third on the R. about thirty-six doors E. of the church.

Tongue-Yard (Little), Whitechapel-Road,-at 257, ten doors.W. of

the last described.

Tooley-Street, Borough,-the first on the L. from London-bridge, where the numbers begin and end, viz. 1 and 252, near f a mile in

length.

Tooley's Gateway, Tooley-Street,at 63, nearly op. Bermondseystreet.

Took's - Court, Cursitor - Street. Chancery-Lane,—eight doors on the L. from 40, in the said lane.

Topping's Court, St. Dunstan's Hill, - four doors on the L. from 10, Great Tower-st.

Topping's Rents, Ewer-Street, Borough, -at the E. end of it, a few

doors from Duke-st.

Topping's Wharf, Tooley-Street,between Chamberlain's wharf and the shot manufactory, by Londonbridge.

Torrington - Street, Keppel - Street, Russel-Square,—at 22, the first on the R. from 30, Russell-sq.

Tothill-Court, Tothill-Street, Westminster,—the third on the R. about twenty doors W. from the Abbey.

Tothill-Fields, Westminster, on the W. side Millbank-walk, by the Thames, extending to Rochester-row and the Grey-Coat-School.

Tothill-Street, Westminster,—on the W. side the Abbey, extending to-

wards Queen.sq.

Tothill-Street (New), Westminster,the first street on the L. in the last from the Abbey, extending to 22, Orchard-st.

Tothill - Street, Little Gray's - Inn-Lane,—the first on the R. from 72, Gray's-Inn-lane, Holborn.

Tottenham-Court, New-Road,-part of the S. side, extending from Tottenham-Court-Road, towards Sommers-Town.

Tottenham-Court-Road,-the continuation of High-st. St. Giles's, extending from Oxford-st. to the New-road, about 3 of a mile in length.

Tottenham -Tottenham - Mews,

Street.

Street,—at 26, about  $\frac{1}{8}$  of a mile on the R. from Tottenham-court-road entering by Chapel-st.

Tottenham-Place, Tottenham-Court-Road,—at 144, the second on the

L. from the New-road.

Tottenham - Street, Tottenham - Court-Road,—the continuation of Chapel-st. (on the E. side of Whitfield's Chapel) to Norfolk-st.

Totterburn-Alley, Duke-Street, Borough,-the second on the L. from Queen-street, leading to Loman's

Pand.

Tower,—on the N. side the River Thames, near  $\frac{1}{3}$  of a mile below

London-bridge.

Tower-Dock, Tower-Hill,—on the W. side the Tower, also about ten houses between Tower-st. and Lower Thames-st.

Tower-Hill (Great),—the open space on the N. W. side of the

Tower.

Tower-Hill (Little),—the space on the E. side of the Tower.

Tower-Royal, Watling-Street,—at 50, about ten doors on the R. east from Queen-st. leading to College-hill.

Tower-Street, Seven-Dials,—the continuation of Little St. Martin's lane, bearing to the L. extending

to Little Earl-st.

Tower-Street (Little), Little Eastcheap,—the continuation of it, extending from Rood-lane to Great Tower-st.

Tower-Street (Great),—the E. continuation of the last to Tower-hill, being the first N. parallel to Lower Thames-st.

Tower-Street, St. George's Fields, the fourth on the R. from the Obelisk towards the Asylum.

Town-Hall, Poplar High-Street, near the Black-horse, about ½ a mile on the R. from the Commercial-road.

Town-Hall, St. Margaret's Hill, Bo-

rough,—about  $\frac{1}{5}$  of a mile on the R. from London-bridge.

Townsend-Court, Queen-Street, Borough,—at 71, three doors from Little Guildford-st. towards Dukestreet.

Trafalgar-Buildings or Place, Ebenezer-Street, City-Road,—four doors on the R. from Trafalgar-st. towards Plumbers-st.

Trafalgar-Place, New-Road, Marybone,—the E. continuation of Union - buildings and Alsop's

Buildings.

Trafalgar - Place, Pleasant - Row, Stepney,—a few small houses behind 16, the first on the L. from

Redman's Row.

Trafalgar-Place, Gibraltar-Row, St. George's Fields,—entrance by the last on the L. from Prospect-place.

Trafalgar-Place, Lock's Fields, Walworth,—the continuation of Garmouth-row, entering by Rodney-

row, Kent-road.

Trafalgar-Row, Walworth-Common,—is op. Providence-place, near Westmoreland-academy.

Trafalgar - Square, Stepney,—entrance about  $\frac{1}{3}$  of a mile on the Lalong Stepney-green from Mile-end-road.

Trafalgar-Street, City-Road, nearly op. Fountain-place, being the fourth on the R. north from Oldstreet.

Trafatgar - Street Turville - Street, Bethnal-Green,—the third on the L. from 37, Church-st. near Shoreditch.

Trafalgar-Street, Walworth High-Street or Road,—the first S. parallel to part of East-lane, extending from 25, Beckford-row, to South-st.

Trafalgar-Terrace, Stepney,—part of the N. side of Cow-lane, by Ocean-st. near the church.

Transport - Office, Dorset - Square, Cannon-

Cannon-Row, Westminster, -entrance by the third on the R. in the said row from Bridge-st.

Traveller Newspaper - Office,—at 151, Fleet-st. by Bolt-court.

Treasury, Whitehall,—a few yards on the R. from the Horse-guards towards the Abbey.

Trig-Lane, Upper Thames-Street,at 33, op. Lambeth-hill, about 1 of a mile on the R. from Black-

friars-bridge.

Trig-Stairs and Trig-Wharf, Upper Thames-Street. See the last article.

Trinity Alms-Houses, Mile-End-Road,—on the E. side the Skinners alms-houses, being a few doors on the L. below the turnpike.

Trinity-Court, Aldersgate-Street,-

at 171, op. Falcon-sq.

Trinity-Court, Little Trinity-Lane,at 28, ten doors on the R. from 199, Upper Thames-st.

Trinity - House, Trinity - Square, Great Tower-Hill, on the N. side, between Savage-Gardens and Cooper's Row.

Trinity-Lane (Great), Bread-Street, Cheapside,—at 31, the last on the L. from 46, Cheapside, extending

to Bow-lane.

Trinity-Lane (Little),—at 7, in the last, being the second on the R. in it from Bread-st. it extends to 199, Upper Thames-st.

Trinity-Square, Tower-Hill,-part of the N. side of Great Towerhill, adjoining the Trinity-house.

Trinity-Street, Rotherhithe, -- the continuation of Lower Queen-st. being parallel to the Thames, it leads to Russell-st. and Greenland-

Tripe-Yard, Petticoat-Lane,—a few doors on the R. from 41, Aldgate-

High-st.

Tripe-Yard, Petticoat-Lane,--on the N. side of Cox's square near Wentworth-st,

Trotters-Ways, Rotherhithe, --- on the E. side of Cherry-gardenstairs, about 1 of a mile above the church.

Trump-Court, Whitechapel-Road,at 43, a few doors on the L. east

from the church.

Trump-Street, King-Street, Cheapside,-six doors on the L. from 93, Cheapside, extending Honey-lane-market.

Trundley's Lane, Deptford Lower-Road, - by Midway-place, S. side

the Halfway-house.

Truss-Society, -at 10, Grocers-hall-

court, Poultry.

Tudor-Street, New Bridge-Street, Blackfriars, -at 15, the second on the L. from the bridge towards Fleet-market.

Tuerena's Rents, Upper East-Smithfield, -a few houses behind 89.

Tufton-Buildings, Poplar High-St. or Road,-nearly op. North-st. about  $\frac{1}{9}$  of a mile on the R. from the Commercial-road.

Tufton-Street, Wood-Street, West! minster,-the third street on the L. from 64, Millbank-st. extending to the Horseterry-road.

Turnmill-Turk's - Head - Court, Street, Clerkenwell,—about the middle of the E. side, op. Roe-

buck-court.

Turk's-Head-Court, Golden-Lane. St. Luke's, ---- the continuation of Bell-alley from 13, Goswell-

Turk's Row, Chelsea,-the first N. parallel to Royal Hospital-Row, extending from Lower Sloane-st.

to the Hospital.

Bethnal-Green,-the Turk-Street, of Tyson-st. op. continuation Brick-lane to Virginia-st. behind Shoreditch-church.

Turnagain-Lane, Fleet-Market,-at 36, N. end leading to Snow-hill.

Turner's Buildings, Poplar,-about i of a mile on the L. from the CommercialCommercial-road and on the W.

Turner's Court, St. Martin's Lane, Charing-cross,—at 37, about eight doors N. of Chandos-st.

Turner's Court, Church - Lane, Whitechapel,—the first on the R. from the Commercial-road towards Wellclose-sq.

Turner's Rents, Gravel-Lane, Borough,—op. George-st. from

Blackfriars-road.

Turner-Square, Whitechapel-Road,—at 219, about seven houses which stand back from the line of the pavement, near \(\frac{1}{4}\) of a mile E. of the church.

Turner-Square, Hoxton,—nearly op. the Hare, about  $\frac{1}{3}$  of a mile on the L. from Old-street-road.

Turner - Street, Cartwright - Street, Rosemary-Lane,—about ten doors on the L. from 32, in the said lane.

Turner's Wharf, Millbank - Street, Westminster,—entrance nearly op. Vine-st. about  $\frac{1}{3}$  of a mile above Westminster-bridge.

Turner's Wharf, Narrow - Street, Limehouse,—about <sup>1</sup>/<sub>6</sub> of a mile

below Ratcliffe-cross.

Turnham - Place, Curtain - Road, Shoreditch,—forms part of the R. side, near  $\frac{1}{3}$  of a mile from Old-street-road.

Turnmill-Street, Clerkenwell,—the continuation of Cow-cross, St. John-st. to Clerkenwell-green.

Turnetile (Great, High-Holborn, at 282, near † a mile on the L. from Fleet-market, leading to Lincoln's-Inn-Fields.

Turnstile [Little], High Holborn, at 240, about 4 of a mile on the R. from Broad-st. St. Giles's, lead-

ing to Gate-st.

Turnstile (New), High-Holborn, at 2.32. eight doors W. of the last ce-erabid.

Juliatile, Great Saffron Hill, --- at

130, a few doors on the L. from Field-lane, leading to Charles-st. Hatton-garden.

Turnwheel-Lane, Cannon-Street,—at 6, leading to Dowgate-hill.

Turpentine-lane, Neat-Houses, Chelsea,—the first on the R. from the bridge at Pimlico, leading to the Thames.

Turville - Street, Church - Street, Bethnal-Green,—at 37, the fourth on the L. from 65, Shoreditch.

Tuson's Buildings, Castle-Lanc, Whitechapel,—the continuation of Barns-buildings, being the first on the L. from 124, Whitechapel.

Tweezers - Alley, Water - Street, Strand,—a few doors on the L. from Arundel-st. leading to Mil-

ford-lane.

Twisdens-Buildings, Temple,—at the bottom of Inner Temple-lane, entering by 16, Fleet-st.

Twisters-Alley, Bunhill-Row, St. Luke's,—at 102, about the middle of the W. side.

Tyburn-Turnpike,—at the W. end of Oxford-st. by Edgware-road.

Tyers-Gateway, Bermondsey-St. at 210, about ten doors on the L. from Russell-st, towards Tooley. street.

Tyger - Court, Whitecross - Street, Cripplegate,—about seven doors on the R. from Beech-lane towards Wood-st,

Tylers-Buildings, Kingsland-Road, part of the L. side, about \(\frac{1}{2}\) of a mile from Shoreditch-church.

Tylers-Court, Lambeth-Hill, Upper Thames-Street,—three doors on the L. from Old Fish-st.

Tylers - Court, Wardour - Street, Soho,—at 82, six doors N. of Peter-st.

Tylers. Court, Carnaby-Market,—at the N. W. corner, leading to 27, Carnaby-st.

Tylers-Passage, King-Street, Carnabynaby-Market, -five doors on the L. from 323. Oxford-st.

Tylers-Street, King-Street, Carnaby-Market,-at 30, the third street on the L. from 323, Oxford-st.

Type-Street, Chiswell-Street, Finsbury-Square, -at 24, the second on the L. from the S. W. corner of the square.

Type-Court, Type-Street, Finsbury-Square,—the second on the R.

from 24, Chiswell-st.

Tyrell-Street, Bethnal-Green-Road,at the N. E. corner of Thorold-sq.

Tyson-Place, Kingsland-Road,part of the L. side, about 1 of a mile from Shoreditch-church, and op. the alms-houses.

Tyson-Street, Church-Street, Bethnal-Green,-at 52, op. Bricklane, about  $\frac{1}{3}$  of a mile on the L.

from 65, Shoreditch.

Tyson's Yard, Tooley-Street,-at 181, op. Mill-lane,

JNANIMOUS - ROW, Queen-Street, Mile-End New-Town,a few yards beliend 27, Church-st. entering op. King-st.

Unicorn - Court, Kent - Street, Borough,—at 298, about ten doors on the R. from St. George's

church.

Unicorn-Passage. Vine-Yard, Tooley-Street,—the third on the L. from 110, Tooley-st.

Unicorn-Yard, Oxford-Street, -- at 106, five doors W. of John-st.

Unicorn or Union-Yard, Tooley-Street,—at 100, five doors E. of Stoney-Lane.

Union-Brewery, Wapping-Street,about a of a mile below Hermi-

tage-bridge.

Union-Brewery, Lambeth-Walk,about the middle of the W. side, nearly op. Gray's Walk.

Union - Buildings, Leather - Lane,

Holborn,—at 68, six or seven doors S. of Portpool-lane.

Union - Buildings, Union - Street, Hackney-Road, -at 21, the first on the R. from the aid road.

Union-Buildings, Three Oak-Lane, Horselydown,—is facing the E.

end of Free-School- t.

Union-Buildings, Kent-Road, adjoining Union-row, about i of a mile on the R. from the Elephant and Castle.

Union-Court, Brunswick-Row, Westminster,—the first on the L. from Bridewell, and nearly op. the

Grey-coat-school.

Union-Court, Holborn-Hill, --- at 95, nearly op. St. Andrew's

church.

Union-Court (Upper),-the continuation of the last described.

Union-Court, Union-Street, Middlesex-Hospital,-five doors on the R. from Norfolk-st.

Union-Court, Old Broad-Street,at 41, or the second on the L. in Wormwood-st. from 65, Bishopsgate-within.

Union-Court, Willow-Street, Paul-Street, Finsbury-Square,—the second on the L. a few doors from

Union-Court, Hackney-Road,—the first on the R. a few doors from Shoreditch-church.

Union-Court, Green-Dragon-Alley, Wapping,-at the N. end of it, entering three doors W. of New Gravel-lane.

Union-Court, Kent-Street, Borough,at 281, about twenty doors on the R. from St. George's church.

Union-Court, Blackman-Street,at 42, being that number on the L. from St. George's church.

Union-Court, Maze, Borough,about six doors on the L. from 195, Tooley-st.

Union-Court, Gibraltar-Row, St. George's Fields,—the first on the

R. from

R. from Prospect-Place, near the Elephant and Casle.

Union-Court, Tooley-Street,—at 180, four doors W. of Bermondsey-st.

Union-Court, Rotherhithe,—on the S. side the church by the Charity-school.

Union - Crescent, Union - Street, Hackney-Road,—at 30, about the middle of the N. side.

Union-Crescent, Kent-Road,—op. the Paragon, about ½ a mile on the L. from the Elephant and Castle.

Union Fire-Office, Cornhill,—at 81, the corner of Finch-lane.

Union-Place, Orchard-Street, Westminster,—at 47, nearly op. New Tothill-st.

Union-Place, Castle-Lane, Westminster,—the first on the R. from James-st. near St. James's Park.

Union - Place, Alsop's Buildings, New-Road, Marybone,—near the turnpike, about <sup>1</sup>/<sub>8</sub> of a mile E. of Baker-st. North.

Union-Place, Curtain-Road,—a few yards N. of Bateman's Row, entering by 158, Shoreditch.

Union-Place, Stepney-Green,—the second on the R. from Mile-endroad, leading to Redman's Row.

Union-Place, Lambeth,—the W. continuation of Lambeth-terrace, extending to Church-st.

Union-Place (Little) or Court, Lambeth,—about the middle of the last.

Union-Place, Edward-Street, Blackfriars-Road,—the continuation of it, entering by 32, Great Surreystreet.

Union-Place, Cross-Street, Newington,—at the bottom of Collitchplace from the said street.

Union-Place, Swan-Lane, Rotherbithe,—the first on the R. from Rotherhithe-st. towards Adam-st. Union-Place, Back-Hill, ColdbathFields,—the first on the L. from Ray-st. towards Leather-lane.

Union - Place, Gill - Street, Limehouse,—the first on the L. from the Commercial-road.

Union-Place, Ashton-Street, Blackwall,—on the N. side, near the East-India-dock-gate.

Union-Place, Blackman-Street, Borough,—at 59, op. the King's Bench.

Union-Row, George-Street, Chelsea,—a few yards on the L. from the S. E. corner of Sloane-sq.

Union-Row, City-Road,—the W. continuation of Fountain-place opthe Shepherd and Shepherdess-walk.

Union-Row, Stepney-Green,——the first on the R. in Union-place from the Green.

Union-Row, Bethnal-Green-Road,the continuation of the W. side of Wilmot-st.

Union-Row, Fashion-Street, Spitalfields,—a few doors on the R. from 193, Brick-lane.

Union-Row, White-Bear-Gardens, Hackney - Road. See Harris's Row.

Union-Row, Union-Street, Whitechapel-Road,—the first on the L. from the said road, facing Sionchapel.

Union-Row, Minories, extends from Rosemary-lane to Little Hill-st.

Union-Row, Mile-End-Road,-forms part of the S. side, near the Plough, about two miles from Aldgate.

Union-Row, Kent-Road,-the fourth on the R. near 4 of a mile from the Elephant and Castle.

Union-Row, Snow's Fields, Bermondsey,—the fourth on the L. from 138, Bermondsey-st.

Union-Stair, Wapping-Street, at 326, about & of a mile below Hermitage-bridge.

Union-Street, Wells-Street, Oxford-Street, Street,—at the N. end of it, on the Union-Street, Cornwall-Street, R. entering by 63, Oxford-st. George's in the East,—is no

Union-Street, New Bond-Street,—at 70, ten doors on the L. from 308, Oxford-st.

Union-Street, Hill-Street, Berkeley-Square,—the third on the L. from

the said square.

Union - Street, New Bridge - Street, Blackfriars,—at 36, the third on the L. from Ludgate-hill.

Union-St. Hackney-Road,—the first on the L. from Shoreditch-church, extending to Kingsland-road.

Union-Street, Bishopsgate-Without,at 69, the fifth on the R. near 1 of a mile N. from the church.

Union-Street, Whitechapel-Road, at 281, the first on the R. below

the church.

Union-Street, Shadwell High-Street,at 227, op. New Gravel-lane, extending to Back-lane.

Union - Street, London - Road, St. George's Fields,—the third on the R. from the Obelisk towards the Elephant and Castle.

Union-Street, Lambeth,—the second street on the R. 4 of a mile from the Three Stags towards Kenning-

ton-cross.

Union - Street, Tower - Street, St. George's Fields,—the second on the l.. from Westminster-bridge-road, entering nearly opposite the Asylum.

Union-Street, Dover-Street, Blackfriars-Road,—the first on the R.

from the said read.

Union - Street, High - Street, Borough,—at 218, the first on the R. from St. Margaret's Hill towards St. George's church.

Union - Street, East - Lane, Walworth,—the third street on the L. from Walworth High-st. or road.

Union-Street, Sommers-Town,—the N. continuation of Chalton-st. and Evesham - buildings, commencing at the N. E. corner of Clarendon-sq.

Union-Street, Cornwall-Street, St. George's in the East,—is nearly op. Blue-gate-fields, being the continuation of Duke-st.

Union-Street, Bethnal-Green-Road, three doors W. of the turnpike, near ½ a mile on the L. from 65,

Shoreditch.

Union-Walk, Union-St. Hackney-Road,—at 34, the first on the L. from Kingsland-road.

Union - Yard, Tooley - Street. See

Unicorn-Yard.

Upper-Ground, Blackfriars-Road, the first on the L. a few yards from the bridge.

Upper-Ground-Street, Blackfriars-Road,—the first on the R. a few yards from the bridge, extending

to Broad-wall.

Upper-Turning, Shakespear's Walk, Shadwell,—the first street on the L. entering by 48, Shadwell High-st.

### V

VACCINE - INSTITUTION.

V See Jennerian.

Vandermeulen's Place, Newington, part of the E. side, between the Elephant & Castle and the church. Vain-Street, Glean-Alley, Tooley-

Street,—the first on the L. entering by 218, Tooley-st.

Valentine-Place, Blackfriars-Road, forms part of the W. side, about \( \frac{1}{3} \) of a mile on the R. from the bridge, and op. Bennet's Row.

Valentine-Row, Blackfriars-Road,at the S. end of the last, leading

to Webber-st.

Valentine - Row, Long - Lane, Bermondsey, ——near Pump - court, about \( \frac{1}{4} \) of a mile on the R, from Bermondsey church-yard.

Valiant-Soldier-Alley, Bermondsey-Street,—at 26, being that number on the L. from Tooley-st.

Vauxhall, Lambeth,—at the W. end S s of of Upper Kennington-lane, by the

turnpike.

Vauxhall-Gardens,—entrance about <sup>x</sup>/<sub>3</sub> of a mile on the R. in Upper Kennington-lane from Kennington-cross.

Vauxhall-Place, South Lambeth, the first row on the L. from the turnpike towards Stockwell.

Vauxhall - Row, Vauxhall,——the continuation of Princes-st. Lambeth, on the S. side, towards the turnpike.

Vauxhall-Square, Vauxhall,—at 10, in the last described, op. the Corn

Distillery.

Vauxhall-Stairs, Vauxhall,—about <sup>1</sup>/<sub>8</sub> of a mile on the L. from Vauxhall-turnpike towards Lambeth.

Vauxhall-Terrace, Vauxhall-Walk,part of the W. side, the first row from the N. side the gardens.

Vauxhall - Walk, Lambeth,——is nearly op. Lambeth - walk, extending to the N. side the gardens.

St. Vedast's Church, Foster-Lane, a door or two on the R. from 147,

Cheapside.

Vere's Crescent, James-Street, Lambeth-Marsh,—by the E. end of the said street.

Vere-Street, Oxford-Street,—at 151, about the middle of the N. side, and op. New Bond-st.

Vere - Street, Clare - Market,—the second on the R. along Princes-st.

from 123, Drury-lane.

Vernon's Buildings, St. Pancras, near the N. E. corner of the Small - Pox - Hospital, extending towards the church.

Verulam - Buildings, Gray's - Inn-Lane,—op. Portpool-lane, about of a mile on the L. from

Middle-row, Holborn.

Vicar - General's Office, Doctors-Commons,—the first house on the L. in Bell-yard, from 10, Great Carter-lane.

Victory - Row, Trafalgar - Square, Stepney,—a few yards on the R. from the N. side of it, towards Mile-end.

Victualling-Office, Somerset-Place, about the centre of the W. side the square, entering between 151

and 152, Strand.

Victualling - Office (Army), Little Thames - Street,—adjoins Lower East-Smithfield, near Burr-st.

Victualling-Office, Deptford,—about

\[ \frac{1}{3} \] of a mile on the L. along

Grove-street, from Greenlanddock.

Victualling-Office-Row, Deptford, the continuation of Grove-st. on the W. side the Victualling-office.

Victualling - Office-Square, Tower-Hill,—on the E. side by the New Mint.

Vigo - Lane, Swallow - Street,—at 149, the first on the L. from 41, Piccadilly.

Villa-Place, Walworth-Common, about  $\frac{1}{8}$  of a mile on the L. from Westmoreland-academy, towards the Camberwell-road.

Villá-Row, Walworth-Common, between the Paul's Head and the Hour-Glass, near the last.

Villa-Street, Walworth-Common, between Villa - row and Villaplace.

Villiers-Court, Piccadilly,—at 166, leading into St. James's street.

Villiers-Street, Strand,—at 31, the fourth street on the R. from Charing-cross.

Vincent's Court, Silver-Street, Falcon-Square,—a door or two on the R. from 81, Wood-st.

Vincent - Row, City-Road,—forms, part of the L. side, near a mile from Finsbury-square.

Vincent-Street, Bethnal-Green, behind Shoreditch-church, and the fourth on the R. in Cock-lane from Church-street.

Vine - Court, Golden - Lane, St. Luke's, Luke's, --- the W. end of Bellalley, near Bridgewater-gardens.

Vine - Court, Golden - Lane, St. Luke's,—the fourth on the R. from Barbican.

Vine - Court, Moor - Lane, Moorfields,—the second on the R. from

86, Fore-st.

Vine - Court, Vine - Street, Spitalfields,—at 12, the last on the R. from 23, Lamb-st.

Vine-Court, Vine-Street, Minories,on the W. side, by New-sq.

Vine-Court, Broad-St. Ratcliffe, behind 84, entrance by Vinepassage.

Vine-Court, Whitechapel-Road,at 226, about \frac{1}{2} of a mile on the

R. east of the church.

Vine-Court, Redeross-Street, Upper East-Smithfield,—the first on the L. from Nightingale-lane.

Vine-Court, Vine-Street, Lambeth,the first on the L. from Narrow-

Vine-Court, Blackman-Street, Borough,—at 115, the second on the R. from St. George's church.

Vine - Court, Tooley - Street,—the first on the L. in Vine-yard from

109, Tooley-st.

Vine-Inn, Bishopsgate-Within,-at 70, about eight doors S. of the church.

Vine - Passage, Broad - Street, Ratcliffe,—at 84, about the middle of the N. side.

Vine - Place, Vine - Street, Spitalfields, -at the N. end of it, near Little Pearl-st.

Vine-Street, Westminster,—at 43, Millbank-st. near the Horseferryroad.

Vine-Street (Little), Swallow-St.six doors on the R. from 45, Piceadilly.

Vine - Street, Piccadilly, -the continuation of the last to Brewerstreet, Goldeń-sq.

Vine-Street, Chandos-Street,

vent-Garden,-at 26, about ten doors on the R. from 27, St. Martin's lane.

Vine-Street, Broad-Street, Bloomsbury, or St. Giles's,-at 12, being that number on the R. from High-Holborn.

Vine-Street, Leather-Lane, Holborn, near the N. end of it, being the continuation of Bedford-st.

Vine-Street, Hatton-Wall,—the E. continuation of it to Mutton-lane, Clerkenwell.

Vine - Street, Lamb - Street, Spitalfields,—at 24, the second on the

L. from Spital-square.

Vine-Street, Phænix-Street, Spitalfields,—the second on the R. from 160. Brick-lane.

Vine-Street, Minories,—the first on both the R. and the L. in Georgest. from 143, in the Minories.

Vine - Street, Narrow - Wall, Lambeth,—op. College-st. the first on the R. from Westminster-bridge.

Vine - Yard, Drury - Lane. Wooburn-Street.

Vine-Yard, Tooley-Street, -at 110, about 1 of a mile on the L. from London-bridge.

Vine - Yard - Gardens, Bowling-Green - Lane, Clerkenwell, - the second on the L. from op. the Workhouse, Coppice-row.

Vine-Yard - Walk, Coppice - Row, Clerkenwell,—about ten doors on the left, S. from the turnpike, Cold-Bath-Fields.

Vinegar - Lane, Back - Lane, St. George's in the East,—leads from Sun - Tavern - Fields to White-Horse-Place, Commercial-road.

Vinegar - Yard, Red - Lion - Street, Clerkenwell,—the continuation of Eagle-court, entering by 5, St. John's lane.

Vinegar-Yard, Darby-Street, Rosemary-Lane, the S. end of it, entering by 37, in the said lane.

Vinegar-Yard, Cannon-St. Mint, the

the W. end of it and the N. end of George-st. from Great Suffolk-street.

Vinegar-Yard, Bermondsey-Street,at 240, on the N. side of Snow's

fields.

Vinegar - Yard, Broad - Street, St. Giles's,—the first on the R. in Crown-court, from 54, Broad-st.

Vintners-Alms-Houses, Mile - End-Road,—about <sup>1</sup>/<sub>8</sub> of a mile on the L. below the turnpike, and op. Mutton-lane.

Vintners - Hall, Upper Thames-Street,—at 70, on the W. side of

Queen-st. Cheapside.

Virgil-Place, Bowling-Green-Lane, New-Road, Marybone,—the first on the R. from the said road, by the Yorkshire-stingo.

Virginia-Street, Parsons-Street, Upper East-Smithfield,—at 50, near Ratcliffe-highway, extending to

the London-docks.

Virginia-Street, Bethnal-Green, the continuation of Castle-st. behind Shoreditch - church to the Eird-cage.

### W

WADE'S PLACE, Mile-End-Road,—nearly op. Bencroft's alms-houses, about 1½ of a mile on the R. from Aldgate.

Wade's Place, Poplar,—about \( \frac{1}{3} \) of a mile on the L. from the Commercial - road, and nearly op. the Green Man.

Wadham's Court, Jacob - Street, Dock-Head,—the last on the L.

from Mill-st.

Wagstaff's Buildings, Great Guildford-Street, Borough,—at the N. end of it, adjoining Maid-lane.

Wakefield's Place, Bunhill-Row, the first on the R. from Old-st.

Walbrook,—on the W. side the Mansion - house, extending to Cannon-st, and Dowgate-hill.

Walbrook-Place, Hoxton,—about 4 of a mile on the L. from Winkworth's Buildings, City-road.

Walbrook - School, Blue - Anchor-Alley, Bunhill-Row,—a few yards on the R. from 108, Bunhill-row.

Walburge-Street, St. George's in the East,—the first in Upper Chapman-st. from Cannon-st. road.

Walcot-Place, Lambeth,—part of both sides the high-road to Kennington, about  $\frac{2}{3}$  of a mile from Westminster-bridge.

Walker's Court, Berwick-Street, Oxford-street, -the S. continuation of

it to 4, Little Pulteney-st.

Waller-Place, Lambeth-Road, St. George's Fields,—part of the N. side, op. the Indigent Blind School.

Wallis's Court, Mint - Street, Borough,—the first on the L. from

op. St. George's church.

Wallis's Yard, Worship-Street, Shoreditch,—the second on the L. from 219, Shoreditch.

Walnut - Tree - Court, Nightingale-Lane, Limehouse,—the third on the L. from Ropemakers-fields.

Walnut-Tree-Walk, Walcot-Place, Lambeth,—the first on the R. near \(\frac{1}{4}\) of a mile from the Three Stags.

Walsh's Buildings, Curtain - Road, Shoreditch. See Mill's Court.

Walter's Ways, Rotherhithe,—by the entrance to the Surrey Canal.

Walton's Court, Cartwright-Street, Rosematy-Lane,—the third on the R. from 32, Rosemary-lane.

Walton-Place, Blackfriars-Road, part of the W. side adjoining the Circus, near the Obelisk.

Walton's Wharf, Battle - Bridge, Tooley-Street,——on the E. side Battle-bridge-stairs, entering by Mill-lane.

Walworth,—a large district in St. Mary's, Newington, extending from the Elephant and Castle towards Camberwell.

Walworth-

Walworth-Common,—the space on the S. side of East-lane, also the read from Surrey-square, towards

Camberwell.

Waiworth-Place, Walworth High-Street or Road,-forms part of the R. side, near 3 of a mile from the Elephant and Castle, being the continuation of Keen's Row.

Walwerth-Workhouse, --- on the S. side the entrance to the Montpelier-

Wapping-Charity-School,--adjoins Wapping-church, on the S. side.

Wapping - Dock - Stairs, --- at Wapping-st: near Old Gravel-lane, and op. Rotherhithe-church.

Wapping-Dock-Street,-op. the last, extending to Cinnamon-st.

Wapping - New - Stairs, -- at 261, Wapping-st. near Red-Lion-st. and ep. King-stairs, Rotherhithe.

Wapping-Old-Stairs,—at 200, Wapping-st. W. side the church, and nearly op. Cherry-garden-stairs.

Wapping-Street,—-is parallel to the Thames, extending from Hermitage-bridge, where the numbers begin and end, viz. 1 and 335, to New Gravel-lane, about 4 of a mile in length.

Wapping-Wall,—the continuation of the last, by the side of the Thames

to Fox's lane.

War-Office, Horse-Guards, White-Hall,—the first door on the R. from St. James's Park.

Ward's Court, Goswell-Street, --at 12, op. Wilderness-row.

Ward's Row, Pimlico,-forms part of the L. side, about ten doors from Buckingham-gate.

Ward's Row, Bethnal-Green-Road,part of the L. ide, extending from the turnpike to Pollard's Row.

Warden's Court, Clerkenwell -Close,—on the W. side the church, the first on the L. from Clerkenwell-green.

Wardour-Street, Oxford-Street,—at |

382, the fourth on the L. from St. Giles's, is continued by Princes-st.

Wardour-Mews, Portland-Street,at 30, three doors W. from 111. Wardour-st.

Wardrobe-Place, Great Carter-Lane. Dectors-Commons, two or three doors on the R. from Creed-lane.

Wardrobe-Terrace, St. Andrew's Hill, -on the S. side the church, the first on the R. from Upper Thames-st.

Warner's Row, Walbrook - Place, Hoxton Fields,—about & of a mile on the left N. from Winkworth's

Buildings, City-road.

Warner-Street (Little), Cold-Bath-Fields,—the continuation of Rayst. bearing to the R. from the N. W. corner of the Green.

Warner-Street (Great), Cold-Bath-Fields,—the continuation of the

last, to Bayne's Row.

Warnford - Court, Throgmorton -Street,-at 2, the third on the L. from the N. E. corner of the Bank of England.

Warren's Rents, Ropemakers-Fields. Limehouse, --- at 20, about the

middle of the S. side.

Warren-Row, Hoxton,-on the N.

side of Turner's square.

Warren-Square (Sir William's), Wapping-Street,—at 181, about eightteen doors W. of New Gravel-

Warren-Street, Fitzroy-Square,on the N. side, extending from 133, Tottenham-court-road, to Buckingham-place.

Warrant of Attorney's Office, Pump-Temple,-entrance, the Court, first on the L. in Middle Temple-

lane, from 5, Fleet-st.

Warwick-Court, High Holborn,—at 39, being that number on the right W. from Gray's-inn-lane.

Warwick - Court, Warwick - Lane.

See Warwick-Square.

Warwick-Lane, Newgate-Street,-

at 10, the first on the R. from Snow-hill, leading into Ave-maria-

Warwick-Place, Bedford-Row, at the N. end of Brownlow-street, entering by 49, High Holborn.

Warwick-Place, Pimlice,—the first on the R. in Princes-st. from op. Arabella-row.

Warwick-Row, Pimlico,—the second on the R. in Princes-st. from op. Arabella-row.

Warwick-Row, Blackfriars-Road, part of the L. side, about ½ a mile from the Bridge, between Bennet's Row and Higlers-Iane.

Warwick-Street, Golden-Square,—is parallel to the W. side, extending from Glasshouse-st, to Beak-st.

Warwick-Street, Cockspur-Street, about ten doors on the R. from Pall-mall, towards Charing-cross.

Waters's Court, Stoney-Street, Borough,—on the W. side the Borough-market.

Water-Lane, Fleet-Street,—at 67, the third on the L. from Fleet-market. Water-Lane, Blackfriars,—the first

on the L.in Earl et. from the bridge. Water-Lane, Great Tower-Street, at 28, op, Mark-lane, extending to 61, Lower Thames-st.

Water-Lane, Jacob-Street, Dock-Head,—the first S. parallel to it, and the first N. to London-st.

Water - Street, Arundel - Street, Strand,—the first on the L. from 188, Strand, by the Crown and Anchor tavern.

Water-Street, White-Friars,—the second W. parallel to part of Bridge-st. extending from Williamst. to Tudor-st.

Waterman's Alley, Borough,—the end of Pepper-alley by Londonbridge.

Waterman's Hall, St. Mary's Hill, at 18, three doors on the L. from op. Billingsgate.

Waterman's Row, St. George's in

the East,—at the N. end of Upper Well - alley, entering by 110, Wapping-st.

Watling-Street, St. Paul's Church-Yard,—at 35, extending to Budgerow, and is parallel to Cheapside.

Watson's Buildings, Ducking-Pond-Row, Whitechapel,—the second on the L. from North-st.

Watson's Buildings, Poplar,—behind the Silver-lion, near North-st.

Watson's Wharf, Lower East-Smithfield,—on the W. side the Army Victualling-Office,—about <sup>1</sup>/<sub>8</sub> of a mile below the Tower.

Watt's Court or Square. See Cham-

ber-square.

Waxchandler's Hall,—by the N. end of Gutter-lane, entering by 132, Cheapside.

Weatherhead's Gardens, Crabtree-Row, Bethnal-Green,—the second on the R. from Hackney-road.

Weaver's Alms-Houses, Hoxton,—at the corner of Old street-road, and op. the Curtain-road.

Weavers-Hall, Bainghall-Street, at 22, being that number on the R. from Cateaton-st.

Weavers - Lane, Tooley-Street,—at 119, the last on the L. about <sup>1</sup>/<sub>3</sub> of a mile from London-bridge.

Weavers-Street, Bethnal-Green or Spitalfields,—the second on the R. in Fleet-street-hill from St. John-st.

Webb's Buildings, St. John-Street, Bethnal-Green or Spitalfields, about twenty doors on the L. from 105, Brick-lane.

Webb's Buildings, Risby's Rope-Walk, Limehouse,—the first on the R. from behind Mr. Goodhart's Sugar-house.

Webb-Square, Shoreditch,—behind 47, about ½ of a mile S. from the

church.

Webb-Street, Borough,—at 248, Bermondsey-st., being the first on the R. from Tooley-st.

Webb - Street, Bermondsey New-Road,

Road.—the first on the L. from Star-corner or from the Grangeroad.

Webber-Row, St. George's Fields,the first on the L. from behind the Magdalen - hospital, Blackfriars-

Webber Street, Blackfriars-Road,the first on the L. from the Obelisk, leading towards Lambethmarsh, also a part of Webber-row. See the last article.

Webster's Wharf, Horselydown,at the bottom of Freeman's lane, on the W. side of Horselydown

Old-stairs.

Weigh-House-Yard,Botolph-Lane, the first on the L. from 16, Little

Eastcheap.

Welbeck-Mews. Little Welbeck-Street, Marybone, —about the middle of the N. side.

Welbeck-Street, Marybone,—the second on the R. in Henrietta-st. from Covendish-sq. extending to 42, Great Marybone-st.

Welbeck-Street (Little),—at 10, in the last, leading to 80, Wimpele-

street.

Well - Alley (Upper), Wapping-Street, at 110, about fifteen doors below the church.

Well-Alley (Lower), Wapping,the continuation of the last from

Green-bank.

Well - Alley, Ropemakers - Fields, Limehouse,—at 63, about the middle of the N. side.

Well-Alley, Tooley-Street, -behind 223, entering by Sherrards-court,

near London-bridge.

Well and Bucket-Court, Old-Street, St. Luke's. See Drapers-Buildings.

Well Court, Queen-Street, Cheapside,-ten doors on the R. from 69, Cheapside.

Well-Court, Minories,—at 22, being that number on the L. from Ald-

gate.

Well-Court, Hackney-Road,—about

! of a mile on the R. from Shoreditch-church and op. Middlesexplace.

Well-Court, Well-Street, Mile-End New-Town, -the first on the L. from High-street towards Spitalfields.

Well-Court, Well-Street, Wellclose-Square,—a few yards on the R.

from 81, Parsons-st.

Well Court, Glean-Alley, Tooley-Street,—the first on the R. from 218, Tooley-st.

Well - Court, Russell - Street, Bermondsey,-the second on the R.

east from Church-st.

Wells-Mews, Wells-Street, Oxford-Street,—at 16, being that number on the R. from 63, Oxford-st.

Pentonville - Road. Wells - Place, Cold-Bath-Fields,—a few houses in the said road near Bagniggewells.

Wells-Street, Oxford-Street, --- at 63, the sixth on the R. about 1 of a mile from St. Giles's.

Wells-Street, St. James's,—at 118, Jermyn-st. op. Eagle-st. from 212,

Piccadilly. Well-Street, Jewin-Street, Cripplegate, -about six doors on the L. from 30, Redcross-st. near the

church. Well-Street, Mile-End New-Town,the last on the L. in High-st. entering by Great Garden-st. from 50, Whitechapel-road.

Well-Yard, Bainbridge-Street, St. Giles's,—a few yards on the L. from the E. end of Oxford st.

Well-Yard, St. Bartholomew's Hos. pital,—the first on the R. from little Britain or from Duke-st.

Well-Yard, Lemon-Street, Goodman's Fields,-the second on the R. in Hooper-square from 82, Lemon-st.

Well-Yard, Rosemary-Lane, -at 28, being that number on the R. from Tower-hill.

Wellclose.

Wellclose-Place, New-Road, St. George's in the East,—about eleven doors on the L. east from the entrance to Princes-sq.

Wellclose-Square,—entrance at 25, Cable-st. and at 72, Parsons-st.

Upper East-Smithfield.

Wellers-Place, St. Pancras,—the second on the R. from the Small-Pox-Hospital, towards the church.

Wenlock-Place, City-Road,—on the N. side between Windsorterrace and Anderson's Buildings.

Wenlock-Street, Ironmongers-Row, St. Luke's,—the second on the

L. from the church.

Wentworth-Place, Mile-End-Road, part of the L. side, about \( \frac{1}{3} \) of a mile below the turnpike, adjoining Red-cow-lane.

Wentworth-Street, Spitalfields,—the first on the L. in Osborn-st. from op. the church, Whitechapel.

Welsh - Chapel, Little Guildford-Street, Borough,—a few doors on the L. from 75, Queen-st.

Welsh-Charity-School, Gray's-Inn-Lane,—about  $\frac{1}{8}$  of a mile on the R. north from Great Guilfordstreet.

Weslet's Dock, Bermondsey or Rotherhithe-Wall,—on the W. side of Fountain-stairs, and nearly op.

Farmer's Rope-walk.

West - Ham Water - Works, Mile-End-Read,—on the N. side, about 2 miles from Aldgate, and op. Ewing's Buildings.

West's Gardens, New Gravel-Lane,at 87, three doors on the R. from

22, Shadwell High-st.

West-India-Docks,—at the E. end of Limehouse, extending to Blackwall. See Commercial-Road.

West-India-Dock-Company's-Office, Billiter-Square,—at the N. W.

corner of the square.

West-Lane, Walworth High-Street or Road,—op. East-lane, about \(\frac{1}{7}\) a mile on the R, from the Elephant and Castle.

St. West-Lane, Bermondsey or Rotherbout hithe-Wall,—between Cherryrom Garden-st, and Mill-pond-bridge, about \(\frac{1}{4}\) of a mile W. of the church.

West-Place, Bethnal-Green,—the first on the L. from Patriot-square

towards the Hackney-road.

West-Place, St. George's Fields, by the Philanthropic-Reform, and op. the entrance to West-sq.

West - Place, Ratcliffe - Row, St. Luke's,—part of the N. side between Pink's Row and Nelsonstreet.

West-Square, St. George's Fields, entrance by the fifth on the L. about <sup>1</sup>/<sub>4</sub> of a mile from the Elephant and Castle towards Lambeth.

West-Street, Seven-Dials,—at the N. end of Little St. Martin's

lane on the left.

West-Street, West-Smithfield,—at 87, the N. W. corner, leading to Chick-lane.

West-Street, New-Road, Sommers-Town,—the second on the R. about ½ of a mile from the turnpike, Battle-bridge.

West-Street, Green-Street, Bethnal-Green,—on the E. side of Globest. about ½ of a mile on the R.

from the Green.

West-Street, Cri pin-Street, Spitalfields,—at 10, leading to the W. side of Spitalfields-market.

West - Street, Prospect - Place, St. George's Fields,—the fifth on the L. about \( \frac{1}{4} \) of a mile from the Elephant and Castle.

Westbourne Place, King's Road, adjoining the N. E. corner of

Sloane-sq.

Westby's Alms-Houses, Hoxton,—at the N. end of Gloucester-terrace, and op. Brett's Buildings.

Western-Passage, Marman-Street, Sr. George's in the East,—near the S. end, leading to Patriot-st.

Western-

Charles-street, Westminster, near Dukc-st.

Westminster-Abbey,—on the N. side of Old Palace-yard, about 🗦 a mile on the R. from Charingcross.

Westminster - Bridge,---the uppermost of the three bridges, near the

Abbev.

Westminster - Bridge - Road, George's Fields and Lambeth,extends from the Obelisk towards the bridge.

Westminster Fire-Office, --- at 27, King-st. Covent-garden, op. Bed-

ford-st.

Westminster General-Dispensary, at 32, Gerrard-st. Soho, about ten doors on the R. from Princesstreet.

Westminster-Hall,—on the S. side of New Palace-yard, near the bridge.

Westminster-Hospital or Public-Infirmary,—at the E. end of Jamesst. facing York-st.

Westminster-Library, -at 44, Jermyn-st. four doors W. of St.

lames's church.

Westminster - Journal - Newspaper-Office,-at 45, Old-Bailey, the

corner of Fleet-lane.

Westminster New Lying-Inn-Hospital,—about  $\frac{1}{8}$  of a mile on the L. from Westminster-bridge towards the Asylum.

Westmoreland-Academy, Walworth-Common,—about  $\frac{I}{R}$  of a mile from Surrey-sq. towards the Cam-

berwell-road.

Westmoreland - Buildings, Alders. gate-Street,—at 159, about seventeen doors N. of Little Britain.

Westmoreland-Place, City-Road,the continuation of Providence-st. entering by the fifth on the R. from Old-st. towards Islington.

Westmoreland - Place, Walworth-Common, ---- op. Westmorelandrow and Phillips's Buildings.

Western - Dispensary,—at 33, Westmoreland - Row, Walworth-Common,-by Westmoreland-Academy, about 4 of a mile from Surrey-square towards the Camberwell-road.

> Westmoreland-Street, Great Marybone-Street,—at 12, about six doors W. of 57, Wimpole-st.

> Weston-Court, Weston-Street, Borough,-the first on the R. from 35, Snow's fields.

> Weston-Place, Sommers-Tówn, part of the L. side the road by the turnpike, Battle-bridge, towards St. Paneras.

> Weston-Street, Sommers-Town,the first on the L. in Westonplace from the turnpike, Battlebridge.

Weston-Street, Pentonville,—nearly op. the chapel, leading towards Clerkenwell.

Weston-Street, Maze, Borough,the continuation of it, entering

by 195, Tooley-st.

Weymouth-Mews (Upper), Weymouth-Street, Marybone, --- at 42, the first on the L. west from 51, Portland-place.

Weymouth-Mews (Lower),—three

doors W. of the last.

Weymouth - Place, Kent - Road,—a few houses on the S. side, near the Elephant and Castle, and adjoining Weymouth-st.

Weymouth-Street, Kent-Road,-the first on the R. from the Elephant and Castle, leading to Walworth.

Weymouth-Street, Marybone,—the second on the R. in Portlandroad from the New-road, leading to 26, High-st.

Weymouth - Terrace, Hackney-Road,-by Alport's Nursery, about of a mile on the L. from

Shoreditch-church.

Whalebone - Court, Throgmorton-Street,—at 39, op. the N. E. corner of the Bank of England.

Whalebone-Court, Great Bell-Alley, Тt Coleman. Coleman-Street,—the second on the L. from 56, Coleman-st.

Wharton's Court, Holborn,—at 1.46, three doors W. of Brook-st. and nearly op. Middle-row.

Whayman's Buildings, Bermondsey-Spa,—nearly op. Augustus-row

on the W. side the Spa.

Wheatsheaf-Alley, Upper Thames-Street,—at 108, a few doors on the L. from London-bridge.

Wheatsheaf-Stone-Wharf, Wapping-Street,—at 219, on the E. side

King Edward's stairs.

Wheeler's Buildings, George-Yard, Whitechapel,—three doors on the R. from 91, Wentworth-st.

Wheeler-Street, Spitalfields,—at 31, Lamb-st. or the third on the L. from Bishopsgate-st. through Spi-

tal-square.

Wheeler's Wharf, Lower East-Smithfield,—on the W. side of Hawleywharf, about \(\frac{1}{4}\) of a mile below the Tower.

Whetstone's Park, Lincoln's-Inn-Fields,—the first on the R. in Great Turnstile from 282, High-Holbern.

Whig (Independent) Newspaper-Office,—the first door on the L. in Warwick-sq. from Warwick-lane, Newgate-st.

Whistlers-Court, Salters-Hall-Passage,—the second on the L. from

82, Cannon-st.

Whistlers - Ground, Great Peter-Street, Westminster. See Wisters.

Whitby-Wharf, Upper Thames-St.entrance by 79, on the E. side of Three-crane-stairs.

Whitcomb-Court, Whitcomb-St.—
the first on the R. from Coventryst. leading to 25, Oxendon-st.

Whitcomb Street, Charing-Cross, the first street on the R. from the Strand towards the Haymarket.

White's Alley, Chancery-Lane, about the middle of the E. side, and nearly op. 78, in the said lane.

White's Alley, Coleman-Street, -at 60, the fifth on the R. from Lothbury.

White's Alley, Long-Alley, Moorfields,—the first on the L. from Worship-st. near the Curtain-road.

White - Ball - Court, Castle-Street, Leicester-Square,—at 36, six doors on the R. from Hemming's Row.

White-Bear-Alley, Aldgate High-Street,—at 18, ten doors E. of the

church.

White-Bear-Court, Kent-Street, Borough,—at 264, about \( \frac{1}{8} \) of a mile on the R. from St. George's church.

White - Bear - Gardens, Kingsland-Road,—entrance by Union-walk,

Union-st.

White-Bear-Inn, Piccadilly,—at the E. end near the Haymarket.

White-Bear-Inn, Basinghall-Street.

See Bear.

White - Bear - Yard, Eyre - Street, Leather-Lane, Holborn,—the first on the R. from the N. end of Leather-lane.

White-Bear-Yard, Kent-Street, Borough,—at 270, about  $\frac{1}{8}$  of a mile on the R. from St. George's church.

White's Buildings, Rosemary-Lane.

See Abel's Buildings.

Whitechapel High-Street,——commences at Somerset-st. and Petticoat-lane, where the numbers begin and end, viz. 1 and 148, extending to the church.

Whitechapel-Road,—commences at the church, where the numbers begin and end, viz. 1 and 281, extending to the turnpike.

Whitechapel Workhouse, Whitechapel-Road,—at 77, about \( \frac{1}{4} \) of a mile on the L. below the church.

White's Court, Ropemakers-Street, Moorfields,—the third on the L. from the N. W. corner of Moorfields.

White's Court, Vine-Yard, Tooley-Street,—the first on the R. from

110, Tooley-st.

Whitecross-Place, Wilson-Street, Moorfields, Moorfields, --- about six doors S. from Crown-street, near Finsbury-

square.

Whitecross - Street, Cripplegate, or St. Luke's, - at 115, Fore-street, extending to nearly op. the church, Old-st. the numbers begin and end at Chiswell-street, viz. 1 and 220.

Whitecross - Street, Queen - Street, Borough, at 96, about twelve doors on the L. from Union-st.

Whitefriars, --- on the N. side the River Thames, between New Bridge-st. Blackfriars, and the Temple.

Whitefriars - Dock,—facing Waterlane, from 67, Fleet-st.

Whitefriars New Wharf,—on the E.

side the Temple-gardens.

White's Grounds, Bethnal-Green-Road,—at 95, the first on the right E. of the turnpike.

White's Grounds, Crucifix - Lane, Bermondsey,—the first on the R. from 50, Bermondsey-st. and op. Parish-street.

Whitehall, Charing-cross,—the continuation of it from the Admiralty to Parliament-st.

Whitehall-Court, Tower-Hill,about the middle of the E. side, leading to St. Catherine's lane.

Whitehall - Stairs, entrance by

Whitehall-yard.

Whitehall-Yard, Whitehall,—nearly op. the Horse-guards, extending towards the Thames.

White-Hart Coach-Office, Strand,at 296, six doors E. of the New

Church.

White-Hart-Court, Windmill-St. Tottenham-Court-Road,-at 19, six doors on the L. from 35, in the said road.

White - Hart - Court, Castle - Street, Leicester - Square,—at 31, about ten doors N. of Hemming's Row.

White - Hart - Court, Long - Lane, West - Smithfield,—the second on the R. from 119, Aldersgatestreet.

White-Hart-Court, Charter-House-Lane,—entrance by 6, the second on the R. from St. John-st.

White-Hart-Court, Lombard-St .-at 41, the last on the R. from the Mansion - house, leading to 28, Gracechurch-st.

White - Hart - Court, Bishopsgate-Without,—at 200, the second N.

of the church.

White - Hart - Court, Hoxton, -by Red-Lion-Court, op. the Britannia, about  $\frac{1}{4}$  of a mile on the R. from Old-street-road.

White-Hart-Court, Gascoigne-Place, Bethnal-Green, -the first on the L. from Castle-st. behind Shore-

ditch-church.

White - Hart - Court, or Passage, Greenfield-Street, Mile-End Old-Town,—at 10, the first on the R. from Fieldgate st.

White - Hart - Court, Green Bank, Wapping,—the second on the R.

from the church.

White-Hart-Court, Walworth High-Street, or Road,—the first on the L. about 1 of a mile from the Elephant and Castle.

White - Hart - Fields, Kennington-Lane, - behind White-Hart-Place, extending to Walcot-place.

White-Hart-Inn, St. John-Street,at 120, about  $\frac{1}{8}$  of a mile on the R. from West-Smithfield.

White-Hart-Inn, Borough,—at 62, about \( \frac{1}{4} \) of a mile on the L. from

London-bridge.

White - Hart - Place, Kennington-Lane,—forms part of the L. side, extending from Kennington cross, towards Newington.

White-Hart-Place, Robinhood-Lane, Blackwall,—three doors on the L. from the E. end of Poplar High-st.

White-Hart-Row, Gravel-Lane. Borough,-at the E. end of Georgestreet, Blackfriars-road.

White.

White - Hart - Row, Kennington-Lane,—the first on the R. from Kennington-cross, towards Newington.

White-Hart-Row, Gray's-Inn-Lane, part of the R. side, about a mile from Holborn, and adjoining

Battle-bridge.

White-Hart-Street, Warwick-Lane,the first on the R. from Paternoster-row, leading to Newgatemarket.

White-Hart-Wharf, Lambeth, op. Broad-st. about 6 of a mile

above the church.

White - Hart - Yard, Tottenham-Court-Road,—about  $\frac{3}{8}$  of a mile on the R. from Oxford-st. and op. Whitfield's chapel.

White-Hart-Yard, Drury-Lane, at 82, or the second on the R. in Catherine-st. from 312, in the

Strand.

White-Hart-Yard, Drury - Lane, the first on the L. a few yards from Holborn.

White - Hart - Yard, Brook - Street, Holborn,——at 20, op. Brook's Market.

White-Hart-Yard, London-Wall, near the S. E. corner of Moorfields.

White-Hind-Alley, Willow - Street, Bankside,——on the E. side of Brook's Wharf, leading to Pitt's place and Maid-lane.

White - Hind - Court, Bishopsgate-Without,—at 163, op. Widegate.

strect.

White-Horse-Alley, Cow-Cross, the second on the R. from St. John-st. near West-Smithfield.

White-Horse-Alley, Turnmill-St. Clerkenwell,—about the middle of the W. side, near Castle-st.

White - Horse - Alley, or Court, Sharp's Alley, West-Street, West-Smithfield,—the first on the L. from West-st.

White-Horse-Cellar (New), Coach-

Office, Piccadilly,—at 66, three doors W. of Albemarle-st.

White-Horse-Cellar (Old), Coach-Office, Piccadilly,—op. 76, two doors W. of Arlington-st.

White - Horse - Court, Whitecross-Street, St. Luke's,—at 93, leading to Cherry-tree-alley and 117, Bunhill-row.

White-Horse-Court, Long - Lane, West-Smithfield,—a few doors on the R. from 118, Aldersgate-st.

White-Horse-Court, Wheeler-Street, Spitalfields,—at 16, the second on the R. from Lamb-st.

White - Horse - Court, or Yard, Rosemary - Lane,—the third on the L. from the Minories.

White - Horse - Court, High-Street, Borough,—about eight doors on the L. from London-bridge.

White - Horse - Court, Bermondsey-Street,—at 242, leading to Snow's fields.

White - Horse - Court, Star-Corner, Bermondsey,—the first on the R. from Long - lane, towards Bermondsey-new-road.

White-Horse-Inn, Fetter-Lane,—at 88, about twelve doors on the R.

from 32, Holborn-hill.

White-Horse-Inn, Friday-Street, at 30, being that number of houses from 36, Cheapside.

White-Horse-Inn, Cripplegate,——at the N. end of Wood-st. on the R. entering by 122, Cheapside.

White-Horse-Lane, Stepney. See Commercial-Road.

White - Horse - Lane, Mile - End - Road,—op. the Old Globe, about \( \frac{1}{2} \) a mile on the R. below the turnpike, leading towards Stepney-church-yard.

White-Horse-Mews, Coleman-St.—entrance by White-horse-yard.

White - Horse - Place, Commercial-Road,—the third on the R. about of a mile E. of the halfway-house.

White-

White-Horse-Street, Piccadilly,—the first W. of Halfmoon-street, about ½ a mile on the R. from the Haymarket.

White-Horse-Street, Ratcliffe,—the continuation of Butcher-row, Ratcliffe - cross, towards Stepney

church-yard.

White-Horse-Yard, New Bond-St.at 131, eight doors S. of Grosve-

nor-street.

White - Horse - Yard, Broadway, Westminster,—about six doors on the R. from Tothill-st.

White-Horse-Yard, Diot-Street, St. Giles's, about six doors on the R.

from 25, Broad-st.

White-Horse-Yard, Drury-Lane, at 110, the fifth on the R. from Wych-st.

White-Horse-Yard, Coleman-St. at 17, being that number on the

R. from London-wall.

White - Horse - Yard, Lower East-Smithfield,—at 14, the second on the R. from Burr-street, towards Upper East-Smithfield.

White-Horse-Yard, Parsons - Street, Upper East - Smithfield,—at 36, leading to the London-docks.

White - Horse - Yard, Kent - Street, Borough,—at 124, about \(\frac{1}{3}\) of a mile on the L. from St. George's church.

Whitelands, King's Road, Chelsea,by Colvill's Nursery, op. the

Hospital.

White-Linen-Court, Bankside, Borough,—a few yards W. of Thames-st.

White-Lion-Court, Little Bell-Alley, London-Wall,—the first on the L. from Leathersellers-buildings.

White-Lion-Court, Birchin-Lane, at 21, the second on the L. from

36, Cornhilk

White - Lion - Court, Cornhill,—at 64, three doors on the R. from Bishopsgate-st.

White - Lion - Court, Throgmorton-

Street,—at 20, four doors on the L. from Broad-st.

White-Lion-Court, Bankside, Southwark,—the fourth W. of Thames-

street.

White - Lion - Court, Bermondsey-Street,—op. 52, leading to Snow's fields.

White-Lion-Court, White-Lion-St. Seven-Dials,—at 7, three doors on the L. from 21, Monmouth, street.

White-Lion-Court, White-Lion-St.

Pentonville,—the first on the L.

a few yards from Islington.

White-Lion-Court, Charterhouse-Lane,—at 6, the second on the L. from Charterhouse-sq.

White-Lion-Square, Old Bethlem,

at 17, on the N. side.

White-Lion-Street, Norton-Falgate, Shoreditch,—at 12. being that number of houses N. of Spitalsquare.

White-Lion-Street, Seven - Dials, the first on the L. in Monmouthst. from Broad-st. St. Giles's.

White-Lion-Street (Little), Seven-Dials,—the continuation of the last, also of Mercer-st. entering by 123, Long-acre.

White-Lion-Street, Pentonville, the first on the L. in High-street, Islington, from the Angel-Inn.

White - Lion - Street, Goodman's Fields, or Whitechapel,—the continuation of Lemon-st. to 76, Rosemary-lane.

White-Lion-Wharf, Upper Thames-Street,—entrance by 19, nearly

op. Bennet's Hill.

White-Lion - Yard, Tower-Street, Tower-Hill,—a few doors on the L. from Tower-hill.

White-Lion-Yard, Vauxhall, nearly op. Vauxhall stairs, leading to

Vauxhall-gardens.

White-Lion-Yard, White-Lion-St. Norton-Falgate, at 22, five doors E. from Blossom-st.

White-

White-Lion-Yard, Whitecross-Street, St. Luke's,—at 172, op. Foster's Buildings.

White-Lion-Yard, Oxford-Street,—at 73, nearly op. the Pantheon.

White's Rents, Wood-Street, Westminster,—the third on the R. from 64, Millbank-st.

White's Rents, Fore-Street, Limehouse,—the second on the left E.

of Ropemakers-fields.

White-Rose-Alley, Whitecross-St. Cripplegate,—at 58, the first on the L. from Chiswell-st. towards Fore-st.

White-Rose-Court, Coleman-St.—at 30, op. Bell-alley, leading to

Basinghall-st.

White-Rose-Court, Widegate-Street, Bishopsgate,—at 13, the second on the R. from Bishopsgatestreet.

White's Row, Baker's Row, Whitechapel-Road,—the first on the R. from 94, in the said road.

White-Street, or Row, Spitalfields,the continuation of Fashion-street, from 194, Brick-lane.

White-Street, Bethnal-Green-Road,at 72, the second on the right E.

of the turnpike.

White - Street, Cutler-St. Houndsditch,—the second on the R. from 114, Houndsditch.

White-Street, Church-Street, Borough,—the continuation of it, bearing to the L. from behind St. George's church.

White-Street, Moorfields,—the first S. parallel to Ropemakers-street, entering by the N. W. corner of

Moorfields.

White-Thorn-Court, King - Street, St. George's in the East,—the first on the L. from 29, Gravellane.

White's Yard, Great Saffron-Hill, at 23, near Charles-st. Hattongarden.

White's Yard, Whitecross - Street,

St. Luke's,—at 155, the first on the R. from Old-st.

White's Yard, Mile-End-Road,—about  $\frac{1}{6}$  of a mile on the right E. of Stepney-green, and op. the Old Globe.

White's Yard, Rosemary - Lane, at 58, E. end, leading to 97,

Upper East-Smithfield.

Whitfield - Street, Leonard - Street, Shoreditch,—the first on the L. from Paul-st. towards the Cityroad.

Whiting's Rents, Hickman's Folly, Bermondsey,—the second on the

R. from Dock-head.

Whiting's Wharf, Broad - Street, Ratcliffe,—at 43, on the E. side of Stone-stairs, and a few doors W. of Ratcliffe-cross.

Whiting's Yard, Dog and Eear-Yard, Tooley-Street,—the first on the R. from 127, E. end of Tooley-st.

Whitington's College, College-Hill, by the church, about the middle of the E. side.

Whitley's Court, Brick - Lane, St. Luke's,—at 73, the second on the R. from 113, Old-st.

Wicher's Alnis-Houses, Little Chapel-Street, Westminster,—on the E. side the Bluecoat-school, near James-st.

Wickham-Court, Wych-St. Drury-Lane,—at 23, six doors E. of

Newcastle-st.

Widegate-Street, Bishopsgate-Without,—op. 163, the rhird on the right N. from the church.

Widnal's Place, Vine-St. Hatron-Wall, about twelve doors on the L. from Little Saffron-hill.

Wiggins's Quay, Lower Thames-Street,—op. 80, a few doors E. of Billingsgate.

Wigmore-Street, Cavendish-Square, at the N. W. corner, leading towards Portman-sq.

Wild - Courr, Great Wild - Street,
Clare - Market, — about twelve
doors

doors on the L. from 48, Great Williams-Court, Queen-st. Villiams-Court, rough, -- the

Wild-Street (Great), Clare-Market,the first on the R. in Great Queenst. from 155, Drury-lane.

Wild-Street (Little),—the second on the L. in the last, from 48, Great

Queen-st.

Wilderness - Lane, Dorset - Street, Salisbury-Square,—at 59, the second on the R. from 82, Fleet-st.

Wilderness-Row, Goswell-Street, nearly op. Old-st. leading to 163,

St. John-st.

Wilderness-Row, Chelsea,—the last on the R. in Royal Hospital row,

towards Pimlico.

Wilkies - Court, Shoreditch-High-Street,—at 101, the third on the

L. from the church.

Wilks-Street, Quaker-Street, Spitalfields,—the second on the L. from 173, Brick-lane, behind Hanbury's brewery.

Wilkinson's Buildings, Edgware-Road,—at 76, forming part of the R. side, about ½ of a mile from

Tyburn turnpike.

Willis's Court, Brackley - Street, Bridgewater-Gardens,—the first on the R. from Golden-lane.

Willis's Buildings, Spa-Road, Bermondsey,—between the Spa and Printers-place, Jamaica-row.

Willis's Rents, Bermondsey-Street, at 101, about ten doors on the L. from Russell-st, towards the church.

Willis's Rooms, King-Street, St. James's,—at 22, op. Duke-st.

William's Buildings, Ycoman's Row, Brompton,—a few yards on the R. from Michael's place.

Williams-Buildings, French-Alley, Goswell-Street,—entrance by 21,

in the said street.

Williams's Buildings, Three Hammer-Alley, St. Thomas's, Southwark,—the first on the R: from the Broadway.

Williams-Court, Maid-Lane, Borough,—the second on the L. from Gravel-lane, and nearly op. Great Guildford-st.

Williams-Mews, Devonshire-Street, Marybone,—at 54, between Portland-place and Portland-road.

Williams-Place, Walworth, or Camberwell-Road,—part of the R. side from the Montpelier-gardens towards Camberwell.

William-Street, Lisson-Green, between Bell-st. and Stafford-st. about \( \frac{1}{8} \) of a mile N. of the York-

shire-stingo.

William - Street, Henry - Street, Gray's-Inn-Lane,—the first on the

R. from the said lane.

William - Street, Lant - Street, Borough,—the second on the L. from 108, Blackman-st. and the first E. of Little Suffolk-st.

William-Street, Kennington-Common,—the first on the R. from the Horns, towards Clapham.

William - Street, Pitt - Street, Kent-Road,—the first on the R. from nearly op. the Bricklayers-arms.

William-Street, Blackfriars-Road, the first on the L. in Charlotte-st. behind Surrey-chapel.

William-Street, Union-Street, Lambeth,—the first on the L. from

Walcot-place.

William - Street, Marybone - Lane, Marybone,—at 49, the third street on the L. from 158, Oxford-st.

William-Street, James-Street, Westminster,—at 30, the first on the R. from Buckingham-gate.

William-Street, Adelphi,—behind 64, in the Strand, about ¼ of a mile on the R. from Charing-cross.

William-Street, New Bridge-Street, Blackfriars,—at 21, the first on the R. from the bridge.

William-Street, Hampstead-Road,—
the fifth on the R. near ¼ of a mile
from Tottenham-court-road.

William-Street, Cannon-Street-Road,

St.

St. George's in the East, -the second on the L. from the turnpike towards Whitechapel.

William - Street, Cannon - Street-Road or Mile-End Old-Town,the first on the L. from the Commercial - road towards Whitechapel.

William-Street, Shoreditch High-Street,-at 137, the first on the R. from the church towards

Bishopsgate.

Willow-Court, Steward-Street, Goswell-Street,-the first on the L. from 80, Goswell-st.

Willow-Court, Willow-Street, Paul-· Street, · Shoreditch,—the first on the L. from Paul-st.

Willow-Row, Goswell-Street,-50, about twelve doors N. of · Old-street.

Willow-Street, Paul-Street, Shoreditch,—the second on the right, N. from Leonard-st.

Willow - Street, Bankside, Southwark,-the continuation of it to Gravel-lane, and towards Blackfriars-bridge.

Willow-Walk, Tothill-Fields, West-· minster, — near Rochester - row, leading to the Neat Houses.

Willow-Walk, Haberdashers-Walk, Hoxton,—the second on the left, N. from Haberdashers - Almshouses.

Willow-Walk, Curtain-Road, Shoreditch,-the continuation of Susannah-row, bearing to the R.

Willow-Walk, Hackney-Road,op. Middlesex-place, about 4 of a mile on the R. from Shoreditchchurch.

Willow-Walk, Grange-Road, Bermondsey,-entrance by the last on the L. in Page's walk, from the said road.

Willow-Tree-Court, Lower-Turning, Shadwell,—the second on the L. from 76, Shakespear's walk.

Willow - Tree - Court, Newmarket -

Street, Wapping,-ten doors on the L. from 157, Wapping-st.

Willsted-Street, New-Road, Sommers-Town,-the third on the R. about i of a mile from the turnpike, Battle-bridge.

Wilmot-Court, White-Street, Borough,-about ten doors on the L. from St. George's church.

Wilmot's Folly, Bethnal - Green-Road,-at the N. end of Mary's Row, entering on the E. side of Wilmot-square.

Wilmot's Grove, Bethnal - Green-Road, -on the N. side of Wilmot-

square.

Wilmot - Square, Bethnal - Green-Road,-about i of a mile on the L. from 65, Shoreditch.

Wilmot - Street, Bethnal - Green-Road,—the last on the R. near a mile from Shoreditch.

Wilmot - Street, Bernard - Street, Brunswick-Square,—at 36, the first on the R. from the square, extending to 30, Great Coram-st.

Wilson - Court, Kent - Street, Borough,—at 87, near  $\frac{1}{3}$  of a mile on the L. from St. George's church.

Wilson - Court, Maid - Lane, - Borough,—the second on the L. from Park-st. or from Clink-st.

Wilson's Place, Salmon's Lane. Limehouse,—the first on the L. from the Commercial-road.

Wilson-Street, Moorfields, --- near the middle of the N. side, extending to Paul-st.

Wiltshire - Lane, Parsons - Street. Upper East - Smithfield,-at 40, a few doors W. of Ratcliffe-highway.

Wimpole-Mews, Devonshire-Street, Marybone,-at 38, between Upper Wimpole-st. and Beaumont-st.

Wimpole-Mews, Weymouth-Street, Marybone, --- at 38, between Wimpole-st. and Harley-st.

Wimpole-Street, Cavendish-Square,-

a few

a few doors W. of it, or op. Oxford - chapel, entering by 151, Oxford-st.

Wimpole-Street (Upper),—the continuation of the last from Weymouth-st. to Devonshire-st.

Winchester - Chapel, Parliament-Court, Artillery-Lane, Bishopsgate-Without,-entrance by the second on the R. from Bishopsgate.

Winchester-Court, Monkwell-Street, Falcon-Square,—about six doors on the R. from the square.

Winchester-Winchester - Gardens, Street, Pentonville,-at 32, the first on the R. from the High-st. or road.

Winchester-Place, Pentonville High-Street or Road,—part of the R. side, about  $\frac{1}{8}$  of a mile from the Angel-Inn, Islington.

Winchester-Place, Hackney-Road,near the end of Willow walk, or

Green-gate-gardens.

Winchester-Row, Hackney-Road,a few small houses behind Wellsrow, near the last.

Winchester-Row, Edgware-Road,at 81, near  $\frac{1}{2}$  a mile on the R. from Tyburn-turnpike, extending towards the Yorkshire-stingo.

Winchester-Street, Pentonville,—the third on the R. from the chapel

towards Battle-bridge.

Winchester-Street,OldBroad-Street,at 54, nearly op. the Excise-office, leading to London-wall.

Winchester-Street(Little),-four doors on the R. in the last, from Old Broad-st.

Winchester-St. Borough-Market,on the N. side of it, by St. Saviour's church.

Winchester-Street (Little),—the first on the R. in the last from the church.

Winchester-Yard, Borough-Market,by Little Winchester-st.

Winchester - Wharf, Clink - Street, Borough, about tof a mile above London-bridge and nearly op. Stoney-street.

Winckles - Buildings, Walworth-Common, -op. Phillips's Buildings, S. end of Thurlow-place from East-lane.

Windmill-Court, Giltspur-Street,at 19, about ten doors on the R.

from Newgate-st.

Windmill Court, Rosemary-Lane,at 51, two or three doors W. of White's Yard.

Windmill - Inn, St. John - Street, West-Smithfield,—the third Inn on the R. near # of a mile from Smithfield.

Windmill-Lane, Deptford Lower-Road, -about 1 of a mile on the L. from the Halfway-house towards Deptford.

Windmill-Row, Kennington-Green,on the W. side, near the Wind-

mill-tavern.

Windmill-Street, Tottenham-Court-Road,—at 45, op. Great Store-st. about 1 of a mile on the L. from Oxford-st.

Windmill - Street (Great), Haymarket,-op. the N. end of it. extending from Coventry-street to Brewer-st.

Windmill-Street (Little),—the continuation of the last to Silver-st.

Windmill-Street, City-Road,—a few yards bearing to the R. from the N. W. corner of Finsbury-sq.

Windsor - Court, Monkwell - Street, Falcon-Square,—at 40, the first on the L. from the square.

Windsor-Court, Little Knight-Rider-Street,—at 14, the first on the R. from the Old-Change.

Windsor-Court, Strand,—near 330,

op. Somerset-Place.

Windsor-Place, City-Road,—op. Windsor-terrace, about <sup>2</sup>/<sub>3</sub> of a mile on the L. from Finsbury-sq.

Windsor - Street, Widegate - Street, Bishopsgate-Without, -- the first on the R. from Bishopsgate.st.

Uи WindsorWindsor-Terrace, City-Road. forms part of the N. side, about 2 of a mile on the R. from Finsbury-square.

Wine-Office-Court, Fleet-Street,at 145, about the middle of the

N. side.

Winford-Court, Wentworth-Street, Spitalfields,—about six doors W. of Rose-lane.

Winkworth's Buildings, City-Road, extends from Craven-buildings towards Hoxton-fields, about 1 of a mile on the R. from Finsbury-sq.

Winkworth's Wharf, Upper Thames-Street,—on the E. side of Brokenwharf, entering by 41, in the said

street.

Winsley-Street, Oxford-Street,--at 78, op. the Pantheon, about  $\frac{1}{2}$  of a mile on the R. from St. Giles's.

Winter-Court, Long-Lane, Bermondsey, -about 5 of a mile on the L. from the church and op. the King's Road.

Wise-Court, Wheeler-Street, Spitalfields,—the first on the L. from 31, Lamb-st.

Wise-Court, Castle-Street, Borough,at 45, near Potts's Vinegar-

ground.

Wister's Ground, Great Peter-Street, Westminster,—entrance about the middle of the S. side.

Wither's Court, Whitecross-Street, St. Luke's,—at 140, the first on the L. from Old-st.

Wittem's Buildings, Old - Street-Road,—forms part of the N. side, adjoining the Vinegar-ground.

Wooburn - Court, Duke - Street, Bloomsbury,—the first on the R. from 42, Great Russell-st.

Wooburn-Mews, Little Guilford-Street, Russell-Square,-the first on the L. from Bernard-st.

Wooburn-Place, Russell-Square, -extends from the E. side of the square towards Tavistock-sq.

Wooburn - Street, Great Russell-

Street, Bloomsbury,—at 39, the third on the R. from Tottenhamcourt-road.

Wooburn - Street, Brydges - Street, Covent-Garden,—at 23, on the S. side of Drury-Lane-Theatre.

Wood's Buildings, George-Street, Chelsea,—the first on the R. from Royal-Hospital-Row.

Wood's Buildings, New-Inn-Yard, Shoreditch,—the last on the L.

from 175, Shoreditch.

Wood's Buildings, Whitechapel-Road,-at 124, op. the Londonhospital, leading to Duckingpond-row.

Wood's Buildings, East-Lane, Walworth,—the first on the R. from

the Kent-road.

Wood's Close, Church-Row, Bethnal-Green, —on the S. side the

church near Hare-st.

Wood's Court, Oxford-Street,—at 81, about 3 of a mile on the R. from St. Giles's and nearly op. the Pantheon.

Wood's Court, Norton-Falgate,—at 27, nearly op. White-Lion-st.

Wood's Mews, Park-Street, Grosvenor-Square, - at 75, the fourth on the R. from 248, Oxford-st.

Wood's Place, Bowling - Green-Lane, Clerkenwell,—the first on

the R. from Coppice-row.

Wood's Rents, Chequer-Alley, Bunhill-Row,—the first on the R. from 109, Whitecross-st.

Wood-Street, Millbank-Street, Westminster,-at 64, the first on the

R. from Abingdon st.

Wood-Street, Braynes-Row, Spafields or Clerkenwell,—about six doors E. of the turnpike, near the House of Correction.

Wood-Street, Cheapside, -at 122, the third on the L. from Newgatest. it extends to London-wall.

Wood-Street, Spitalfields,—extends from the N. side of the church to 8, Brown's lane,

Wood-

Wood-Street, Bethnal-Green,—on the S. side the Church-yard, or the last on the L. in Hare-st. from 110, Brick-lane.

Wood-Street, St. Agnes-le-Clair, the last on the L. in North-st.

from the City-road.

Wood's Ways, Rotherhithe,—on the N. side of Rotherhithe-church.

Wood's Yard, Phænix-Street, Spitalfields,—the second on the R. from 38, Wheeler-st.

Wood-Yard, Redeross-Street, Borough,—at 74, the first on the R.

north from Union-st.

Woodbridge-Street, St. John-Street, Clerkenwell,—at 224, op. Compton-st. about <sup>1</sup>/<sub>3</sub> of a mile on the L. from West-Smithfield.

Wooden - Bridge - Stairs, Westminster,—at the N. E. corner of New

Palace-vard.

Wooden-World-Court, Bell-Alley, Golden-Laue,—entrance by the fifth on the L. in Golden-lane from Barbican.

Woodner - Court, Harrow - Alley, Gravel-Lane, Houndsditch,—the third on the R. in it from Gravellane.

Woodstock-Mews, Woodstock-St. Marybone,—at 5, or behind 30,

Weymouth-st.

Woodstock - Street, Weymouth-Street, Marybone, — at 30, op. Beaumont-st. about five doors W.

of 44, Wimpole-st.

Woodstock - Street, Paddington-Street, Marybone,—ten doors on the R. from 70, High-st. leading to Nottingham-place and the Newroad.

Woodstock-Street, Oxford-Street, at 303, between New Bond-st.

and South-Molton-st.

Woodwards - Court, High - Street, Marybone,—the first on the R. from the New-road.

Wooldrich's Gardens, Fleet-Street, Bethnal-Green or Spitalfields,— a number of small houses at the E. end of it.

Woolford's Ways, Wapping-Wall, on the E. side of King James's stairs, op. Star-st. Shadwell.

Woolpack - Alley, Bermondsey-Street,—at 242, near Snow's

fields.

Woolpack-Gardens, Gwyn's Buildings, Goswell-Street-Road,—entrance a few doors on the R. from the City-road.

Woolpack - Yard, Dog and Bear-Yard, Tooley-Street,—the first on

the L. from 127, Toolcy-st.

Woolpack-Yard, Kent-Street, Borough,—at 54, about ½ of a
mile on the L. side the street from
St. George's church.

Wool-Staplers Alms-Houses, Great St. Ann's Street, Westminster, about ten doors on the R. from

Great Peter-st.

Wolsingham-Place, Lambeth,—by the I hree Stags, about ½ a mile on the L. from Westminsterbridge.

Worcester-Court, Worcester-Street, Old Gravel-Lane,—the first on the L. from Old Gravel-lane towards the London-docks.

Woreester-Place, Upper Thames-Street,—at 67, nearly op. Gar-

lick-hill.

Worcester-Street, Old Gravel-Lane, St. George's in the East,—at 143, about the middle of the W. side.

Worcester-Street, Queen-Street, Borough,—at 11, the second on the R. from Union-Hall.

Works (Office of), Guildhall,—two doors on the R. from 75, Basinghall-st.

Workhouse-Alley, Limehouse. See

Green-dragon-alley.

Workhouse-Lane, Hoxton,—at the N. end of Queen's Row, about  $\frac{1}{2}$  a mile on the L. from Old-street-road.

Workhouse - Lane, Lambeth,—the continuation

continuation of Lambeth-butts, or of Broad-st. towards Kenning-

ton-cross.
World's End-Court, NewingtonCauseway,—on the N. side the

turnpike, about ¼ of a mile on the L. from the King's Bench. Worley's Court, Minories, entrance

Worley's Court, Minories, entrance by 79, op. the Crescent.

Wormwood - Street, Bishopsgate-Within,—at 65, the second on the L. north from Cornhill.

Worship - Court, Worship - Street, Shoreditch,—the fourth on the L.

from Paul-st.

Worship - Square, Worship - Street, Shoreditch,—the third on the L. from Paul-st. leading to Chapelst. Curtain-road.

Worship-Street, Shoreditch,—-the second on the R. north from the N. E. corner of Finsbury-square,

extending to 21, Norton-falgate. Wrestlers-Court, Bishopsgate-Within,—at 59, six doors S. of Camomile-st.

Wright's Buildings, West - Street, West-Smithfield,—the second on the R. from Smithfield.

Wright's Passage, 'Tothill-Street, Westminster,—about the middle of the S. side, nearly op. the Golden-fleece.

Wright's Rents, Pell-Street, Ratcliffe,—the first on the L. from

6, in the New-road.

Wright's Rents, Grange-Road, Bermondsey,—on the W. side of Page's Walk, near the Old Pitt's Head.

Wych-Street, Drury-Lane,—the first on both the R. and the L. in Newcastle-street from the New Church in the Strand.

Wycomb - Place, Kent-Street, Borough,—at 70, about ¼ of a mile on the L. side of the street, from St. George's church.

Wynyatt - Street, Goswell - Street-Road,—near 1 of a mile on the L. north of the turnpike, being the first S. parallel to Rawstone-st.

Wynyatt-Place, Wynyatt-Street, two or three doors on the R. from Goswell-street-road.

## Y

YAXLY-PLACE, Little Lant-Street, Borough,—ahout the middle of the S. side, and the first on the R. from Lombard-st.

Yeats-Court, Carey-Street, Chancery-Lane, —at 23, the third on the R. from Portugal-st. leading into

Clement's lane.

Yeats-Court, Long-Alley, Moorfields,—the second on the L. from 29, Sun-st. towards Moorfields.

Yeats-Rents, Clerkenwell-Close, at 23, a few doors N. of the church.

Yoakley's Buildings, Mile - End-Green,—nine doors E. from the London-hospital.

York-Building's, Grub-Street, Westminster,—about the middle of the E. side.

York-Buildings, Adelphi,—the S. side of Duke-st. being the second on the L. in Villiers-st. from 32, in the Strand.

York-Buildings Water-Works,—at the bottom of Villiers-st. entering by 32, in the Strand.

York-Buildings, New-Road, Marybone,—forms part of the S. side, at the N. end of Baker-st.

York-Buildings, York-Street, Pentonville,—the second on the L. from Clarence - place towards Weston-st.

York-Buildings, Bermondsey New-Road,—at the end of Kent-streetroad, and op. the Bricklayersarms.

York-

York - Buildings, Chalton - Street, Sommers-Town,—at 48, the first on the L. from the New-road.

York-Buildings, Hoxton-Fields, about ¼ of a mile on the L. from Winkworth's Buildings, City-road, towards Kingsland.

York - Court, East - Street, Manchester-Square,— at 40, about twelve doors on the L. from David-

street.

York-Court, York-Street, Pentonville,—the first on the L. from

Clarence-place.

York-Court, Paul-Street, Finsbury-Square,—about five doors S. of Castle-st.

York-Court, York-Street, London-Road, St. George's Fields,—the first on the R. from the London-road.

York - Mews South, Paddington-Street, Marybone,—at 32, the first on the L. from Baker-st.

York-Mews North, David-Street, Maryhone,—the first on the R.

from Upper Baker-st.

York-Mews (Great), Upper Baker-Street, Marybone,—the first on the L. in York-place from 10, Upper Baker-st.

York-Mews (Little),—the second on the L. from 10, Upper Baker-

street.

York-Place, Baker-Street, Portman-Square,—the continuation of it to Upper Baker-st. and the Newroad.

York-Place, Upper Baker-Street, Portman-Square,—at 10, the first on the R. from the New-road.

York - Place, Pentonville,—forms part of the S. side by the turn-pike, near ½ a mile on the L. from Islington.

York - Place, Banner - Street, St. Luke's,—at 27, the first on the L.

from 130, Whitecross-st.

York-Place, City-Road, —forms part of the N, side, nearly op.

Sidney-st. about a mile on the R. from Finsbury-sq.

York-Place, Cow-Lane, Stepney, the last on the L. from Stepney Old - square, and on the E. side the World's End public-hou.e.

York-Place, Mile-End-Road,—part of the S. side, by Saville-place, about 2½ miles from Aldgate.

York-Place, Mile-End Old-Town, the first on the L. in York-street from the Commercial-road, leading into Thomas-st.

York-Place, Lambeth,—about & of a mile on the R. from West-minster-bridge, and opposite the

Asylum.

York-Place, Borough-Road, St. George's Fields,—about the middle of the N. side, between the King's Bench and the Obelisk.

York-Place, Walworth High-Screet or Road,—part of the L. side, about \( \frac{1}{3} \) of a mile from the Elephant

and Castle.

York-Place, Arnold-Place, Walworth,—the second on the L. from Amelia-et.

York-Place, Ossulston-Street, Sommers-Town,—the first on the L.

north from Chapel-path.

York-Place, Kent-Street-Road, the last on the L. from St. George's church and near the Bricklayers-arms.

York-Place, Hoxton-Fields,—about † of a mile on the L. from Winkworth's Buildings, City-

road, towards Kingsland.

York-Row, James-Street, Westminster,—at the E. end of it, op. the Blue-coat-school.

York-Row, Hackney-Road,—forms part of the R. side, about & of a mile from Shoreditch-church.

York-Row, Kennington-Road,— forms part of the R. side, near the Plough and Harrow, † of a mile S. from Newington-church. York-Street, Hans-Place, Bromp-

ton,

ton .- the first on the L. in Exeterstreet, entering by 32, Sloane-st.

York-Street, Westminster,—the continuation of James-street, bearing to the L. extending to Queensquare.

York-Street, St. James's Square,about the middle of the N. side, leading to the S. side of St. James's church, Piccadilly.

York-Street, Covent-Garden,—the continuation of Tavistock-st. entering by 14, Southampton-st. or the second on the L. along Catherine-st. from 343, Strand.

York-Street, Baker-Street, Marybone,—the fifth street on the L. from the N. E. corner of Port-

man-square.

York-Street (Upper), Baker-Street, Marybone,—the continuation of

the last.

York-Street, Middlesex-Hospital, Marybone, -at 18, Union-st. extending to 74, Queen Ann-st. East.

York-Street, Castle-Street, Turnmill-Street, Clerkenwell,—the last on the L. from Turnmill-st. or a few yards E. from 60, Great Saffron-

York-Street, Pentonville,—the second on the L. west of the chapel towards Battle-bridge, about 3 of

a mile from Islington.

York-Street (Old), Church-Street, Bethnal-Green,—at 185, the first on the R. from 65, Shoreditch, leading to Anchor-st.

York-Street (New), Church-Street, Bethnal-Green,—at 178, the second on the R. from 65, Shoreditch.

York - Street, Commercial - Road. Mile-End Old-Town, —the second on the R. from Cannonstreet road towards Whitechapelchurch, extending to 45, Charlotte-street.

York-Street, Walworth High-Street

or Road, -op. Manor-place, near I a mile on the L. from the Elephant and Castle, leading to Lock's fields.

York-Street, Lock's Fields, Walworth,—the last on the L. in Pittst. from the Kent-Road, entering nearly opposite the Bricklayers-

York-Street, Clarence-Street, Rotherhithe, -- the first on the R. from 303, Rotherhithe-st. leading to Adam-st.

York-Street, High-Street, Borough,at 276, the first street on the R. from London-bridge, leading to

the Borough-market.

York - Street, London - Road, St. George's Fields,—the first street on the R. in the said road, from the Elephant and Castle towards the Obelisk.

York - Street (Lower), Bicknel's Row, Russell-Street, Rotherhithe,the first on the L. from Russellst. extending towards Greenlanddock.

York-Street (Upper), ---- the conti-

nuation of the last.

York-Terrace, Kent-Street-Road,part of the N. side by the Bricklayers-arms, about \frac{1}{3} a mile on the L. in the said road from St. George's church.

Yorkshire - Crop - Yard, St. Peter's Lane, West-Smithfield,—at 6, by

St. John-st.

Yorkshire - Stingo - Tavern, New-Road, Marybone,-near 1 of a mile on the R. from 82, Edgware-road.

Youl's Row, Kent - Road, ---- by Youl's Nursery, nearly opposite East - lane, about 4 of a mile on the L. below the Bricklayersarnis.

Buildings, Horse - Shoe-Young's Alley, Moorfields,—the second on the L. from Wilson-st. towards Long-alley.

Young's

Young's Buildings, Rotherhithe-Street,—near the Pageants, about  $\frac{7}{8}$  of a mile on the R. below the church.

Young's Buildings, Old-Street, St. Luke's,—nearly opposite the church, a few doors W. of White-

cross-street.

Young's Buildings, Church-Alley, Basinghall-Street,—the first on the R. from 70, in the said street, or the first on the L. from 19, Aldermanbury.

Yoxall's Wharf, Tooley-Street,—at the N. end of Mill-lane, bear-

ing to the R. from 55, in the said street.

### $\mathbf{Z}$

ZION - CHAPEL and Square. See Sion.

Zoar-Chapel, Little Ayliffe-Street, Goodman's Fields,—a few yards from Red - lion - street, Whitechapel.

Zoar - Street, Gravel - Lane, Borough,—the second street on the L. about 6 of a mile from Holland-st.

# ADDENDA.

A NCHOR - WHARF, Upper Thames-Street,—at 8, op. Addle-Hill, about \( \frac{1}{8} \) of a mile below Blackfriars-bridge.

Antigua-Place, Salmon-Lane, Limehouse,—the continuation of Wilson-place, entrance by the first on the L. from the Commercial-road,

towards Stepney.

A hby - Street (Upper), Goswell-Street-Road,—the second on the L. from Goswell-st. towards Islington.

Baltic - Court, Baltic - Street, St. Luke's,—the second on the L. from behind 20, in the said street.

Baltic - Place, Baltic - Street, St. Luke's,—the first on the L. from behind 20, in the said street.

Baltic - Street, Golden - Lane, St. Luke's,—at 99, the first on the R. from Old-st.

Bridge-Street (New), Kennington-Lanc or Vauxhall,—a few houses on the R. extending from the turnpike towards Vauxhall-gardens.

Burlington-Place, Broad-Street, Ratcliffe,—at 97, a few doors on the L. from Cock-hill.

Burbridge-Street, Lambeth-Marsh, the first on the R. from the turnpike towards Blackfriars-road.

Chamberlain's Place, Little Shire-Lane,—at the W. end of it, op. New-court, entering by 16, Careyst. Chancery-lane.

Chapel-Place, Long-Lane, Bermondsey,—at 22, about \( \frac{1}{4} \) of a mile on the R. from St. George's church.

Compton-Street, Tavistock - Place, Tavistock-Square,—the E. continuation of it, or the second on the L. in Hunter-st. from Brunswicksquare.

Crosby's Buildings, French-Alley, Shoreditch,—the first on the L. from 152, Shoreditch.

Cross-

## ADDENDA.

Cross-Street, Westmoreland - Row, City-Road,—the first on the R, from Collingwood-st. entering by Providence-st. and leading to Trafalgar-st.

Dyer's Place, Long-Alley, Moorfields,—the first on the L. from Worship-st. towards Moorfields.

Dyer's Place, Parsonage - Walk, Newington,—a few yards on the R. from the High-road towards the Church-yard.

Edward's Place, Kingsland-Road, by the turnpike, three doors N. of

the Basing-house.

Fitchets-Court, Noble-Street, Foster-Lane,—at 16, three doors on the L. from Falcon-square.

Friendly-Place, Sun-Tavern-Fields, Shadwell,—on the S. side the Rope-ground, entrance by the first on the R. in King David - lane from 198, Shadwell High-st.

George - Street, St. Giles's. See Diot-Street.

Heath-Street, Commercial - Road, Stepney,—about \( \frac{1}{3} \) of a mile on the L. below the Halfway-house and op. Stepney-causeway.

Jubilee - Place, Commercial - Road, Stepney,—near \(\frac{1}{4}\) of a mile on the L. from Whitechapel-church and on the W. side the Halfway.

house.


Juniper-Row, Sun-Tavern-Fields, Shadwell,—on the S. side the Rope-ground, entrance by the first on the R. in King David-lane from 198, Shadwell High-st.

FINIS.

Printed by Stephen Couchman, Throgmorton-Street, London.







#### University of California SOUTHERN REGIONAL LIBRARY FACILITY 405 Hilgard Avenue, Los Angeles, CA 90024-1388 Return this material to the library from which it was borrowed.

DUARTER LUAN JAN 2 3 1998 CC CG1 UF REC 1 1/1 SEP REC D 2: 10M

Form LS



O. F.

DA 483 L81t



